# OKLAHOMA TRANSPORTATION COMMISSION

At Large - Member, Michael Junk, Tulsa, (918) 615-7700

District 1 – Secretary, Bob Coburn, Muskogee, (918) 869-7495

Adair, Cherokee, Haskell, McIntosh, Muskogee, Okmulgee, Sequoyah, Wagoner

District 2 - Member, James L. Grimsley, Calera, (405) 514-7365

Atoka, Bryan, Choctaw, Latimer, LeFlore, McCurtain, Marshall, Pittsburg, Pushmataha

District 3 - Member, T.W. Shannon, Oklahoma City, (405) 521-2701

Coal, Cleveland, Garvin, Hughes, Johnston, Lincoln, McClain, Okfuskee, Pontotoc, Pottawatomie, Seminole

District 4 - Member, Don Freymiller, Oklahoma City, (405) 792-8000

Canadian, Garfield, Grant, Kay, Kingfisher, Logan, Noble, Oklahoma, Payne

District 5 - Vice-Chairman, David Dyson, Elk City, (580) 225-0450

Beckham, Blaine, Custer, Dewey, Greer, Harmon, Jackson, Kiowa, Roger Mills, Tillman, Washita

District 6 - Member, Bobby J. Alexander, Woodward, (580) 254-3232

Alfalfa, Beaver, Cimarron, Ellis, Harper, Major, Texas, Woods, Woodward

District 7 – Member, Stephen LaForge, Chickasha, (405) 222-3050

Caddo, Carter, Comanche, Cotton, Grady, Jefferson, Love, Murray, Stephens

District 8 – Chairman, Member Robert Peterson, Tulsa (918) 281-2673

Craig, Creek, Delaware, Mayes, Nowata, Osage, Ottawa, Pawnee, Rogers, Tulsa, Washington

Secretary of Transportation - Tim J. Gatz (405) 425-3602

# **Oklahoma Department of Transportation**

Tim J. Gatz	(405) 522-1800
Dawn Sullivan	(405) 521-4768
Brian Taylor	(405) 521-2701
Chelley Hilmes	(405) 521-2591
Shawn Davis	(405) 521-4675
Rick Johnson	(405) 522-6000
Sarah Penn	(405) 521-2630
Tim Tegeler	(405) 521-6916
Brenda Perry (interim)	(405) 521-6000
Justin Hernandez	(405) 521-2606
Stefani Hackney	(405) 522-7468
John Leonard	(405) 521-2561
Jennifer Hankins	(405) 521-2072
Joe Brutsche	(405) 521-3050
Ken Phillips	(405) 522-7605
Keith Sorsdal	(405) 521-3870
Mitch Surrett	(405) 522-0290
Matthew Mitchell	(405) 521-2553
Taylor Henderson	(405) 521-2557
Matt Romero	(405) 521-2677
Jared Schwennesen	(405) 521-4203
Anthony Delce	(405) 521-2625
Jamie Bleeker	(405) 521-2587
Holly Lowe	(405) 521-4708
Brad Smith	(405) 521-2451
Daniel Nguyen	(405) 522-3618
Ken Phillips	(405) 521-2661
Randy Woods	(405) 521-2695
Jeff King	(405) 521-2621
Lauren January	(405) 521-2861
Katie Brown	(405) 227-2872
	Dawn Sullivan Brian Taylor Chelley Hilmes Shawn Davis Rick Johnson Sarah Penn Tim Tegeler Brenda Perry (interim) Justin Hernandez Stefani Hackney John Leonard Jennifer Hankins Joe Brutsche Ken Phillips Keith Sorsdal Mitch Surrett Matthew Mitchell Taylor Henderson Matt Romero Jared Schwennesen Anthony Delce Jamie Bleeker Holly Lowe Brad Smith Daniel Nguyen Ken Phillips Randy Woods Jeff King Lauren January

# **ODOT Field Districts**

<u>Phone</u>	<u>Fax</u>
(918)687-5407	(918) 687-9955
(580)298-3371	(580) 298-6152
(580)332-1526	(580) 332-0261
(580)336-7340	(580) 336-7350
(580)323-1431	(580) 323-1430
(580)735-2561	(580) 735-2248
(580)255-7586	(580) 255-5064
(918)838-9933	(918) 832-9074
	(580)298-3371 (580)332-1526 (580)336-7340 (580)323-1431 (580)735-2561 (580)255-7586



# AGENDA FOR THE TRANSPORTATION COMMISSION MEETING

**DATE:** Monday, December 4, 2023

**TIME:** 11:00 a.m.

**PLACE:** Commission Meeting Room

ODOT Central Office 200 NE 21<sup>st</sup> Street

Oklahoma City, OK 73105

The Oklahoma Transportation Commission's meeting on Monday, December 4th will be held with a quorum of Commissioners present at the Oklahoma Department of Transportation Central Office. District III Commissioner Shannon will attend virtually, from outside of District III.

The Oklahoma Transportation Commission Meeting is open to the general public, but it is also available to watch through the link listed below:

#### To watch:

Public access meeting link: <a href="http://www.ustream.tv/channel/odot-monthly-commission-meeting">http://www.ustream.tv/channel/odot-monthly-commission-meeting</a> Make sure the volume on your PC (or other device) and the Ustream volume are turned up.

This meeting will be electronically recorded and livestreamed from 200 NE 21st St., Oklahoma City, OK 73105 and the phone number is 405-522-8000.

Public Access to complete Commission Packet: <a href="https://oklahoma.gov/odot/about/transportation-commission/commission-meetings.html">https://oklahoma.gov/odot/about/transportation-commission-meetings.html</a>

#### ITEMS TO BE PRESENTED BY COMMISSION CHAIRMAN

Call to Order

Roll Call - Commission Secretary

#### ANNOUNCEMENTS AND PRESENTATIONS

2023 Pharoah Award – Presented by Association of General Contractors (AOGC) to District IV, Edmond Residency for the I-235 northbound bridge to I-44 westbound ramp – Bobby Stem

2023 Clean Cities Stakeholder of the Year Award – Presented by Association of Central Oklahoma Governments (ACOG) to Jared Schwennessen – Secretary Gatz

Keep Oklahoma Beautiful (KOB) Recognition - Jeanette Nance, Executive Director - Secretary Gatz

District VI Engineer announcement, Jon Logan - Mr. Davis

# ITEM TO BE PRESENTED BY THE SECRETARY TO THE COMMISSION

176. Approval of the Minutes of the Transportation Commission Meeting of November 6, 2023

#### ITEMS TO BE PRESENTED BY DIRECTOR OF ENGINEERING - Mr. Tegeler

#### 177. Programming Item

District VIII, Tulsa County, US-64 Westbound Bridge over 177<sup>th</sup> West Avenue – Repair vehicle impact damage

#### ITEMS TO BE PRESENTED BY DIRECTOR OF ENGINEERING - Mr. Tegeler

#### 178. Engineering Contracts

a) All Districts - Statewide - Provide On-Demand Airborne LiDAR Mapping

CI-2456A Aerial Data Service, Inc.
CI-2456B CEC Corporation
CI-2456C NV5 Geospatial, Inc.

CI-2456D Technical Applications & Consulting, LLC

CI-2456E Barr Geospatial Solutions

CI-2456F Bearing Tree Land Surveying, LLC CI-2456G Carroll Surveying and Mapping, LLC

CI-2456H WGI Geospatial

Total of eight (8) contracts not to exceed \$6,000,000.00

b) All Districts - Statewide - Provide On-Demand Subsurface Utility Engineering

CI-2470A Bearing Tree Land Surveying, LLC CI-2470B Carroll Surveying and Mapping LLC

CI-2470C CEC Corporation

CI-2470D EST, Inc.

CI-2470E Guy Engineering Services, Inc.

CI-2470F Halff Associates, Inc.

CI-2470G KMCE, Inc.

CI-2470H Universal Surveying and Mapping, LLC Total of eight (8) contracts not to exceed \$4,000,000.00

c) All Districts – Statewide – Provide On-Demand Ancillary Structure Safety Inspections

CI-2471A Burgess & Niple, Inc.
CI-2471B CONSOR Engineers, LLC

d)		ntracts not to exceed \$1,500,000.00 wide – Provide On-Demand Aesthetic Design Halff Associates, Inc.	\$250,000.00
e)	District III – Lincoln	County – Provide preliminary engineering and prepare construction	on plans for
	city bridge in Chanc CI-2445B	dler CEC Corporation	\$150,159.00
•			
f)	CI-2466A	m County – Prepare construction plans for I-40 south frontage roa CP&Y, Inc. DBA STV Infrastructure	\$583,150.00
g)	District V – Custer CI-2466C	County – Prepare construction plans for I-40 south frontage road CONSOR Engineers, LLC	\$477,150.00
h)	District VII – Caddo CI-2466B	County – Prepare construction plans for I-40 south frontage road Tetra Tech, Inc.	\$396,600.00
i)		ee County – Provide preliminary engineering and prepare constru	ction plans for
	city bridges in Paw CI-2445A	nee Burgess & Niple, Inc.	\$338,107.00
En	gineering Contrac	et Supplements	
a)	District I – Cheroke CI-2399A	ee County – Supplement 1 for final construction plans for US-62 Hudson Prince Engineering & Inspection, PLLC	\$5,728.00
b)		ee County – Supplement 4 for final construction plans for US-69	
	EC-1576	Hollow, Updike and Bellen, Inc.	\$164,672.00
c)		· · · · · · · · · · · · · · · · · · ·	\$164,672.00 \$21,700.00
c) d)	District II – McCurta EC-1329	Hollow, Updike and Bellen, Inc.  ain County – Supplement 8 for final construction plans for SH-3	
ĺ	District II – McCurta EC-1329 District V – Custer EC-1843	Hollow, Updike and Bellen, Inc.  ain County – Supplement 8 for final construction plans for SH-3  H W Lochner, Inc.  County – Supplement 8 for final construction plans for SH-33	\$21,700.00
d)	District II – McCurta EC-1329 District V – Custer ( EC-1843 District VIII – Nowa CI-2377B	Hollow, Updike and Bellen, Inc.  ain County – Supplement 8 for final construction plans for SH-3 H W Lochner, Inc.  County – Supplement 8 for final construction plans for SH-33 Atkins North America, Inc  ata County – Supplement 1 for final construction plans for US-169	\$21,700.00 \$58,600.00 \$177,700.00
d) e)	District II – McCurta EC-1329  District V – Custer of EC-1843  District VIII – Nowa CI-2377B  District VIII – Tulsa CI-2123A	Hollow, Updike and Bellen, Inc.  ain County – Supplement 8 for final construction plans for SH-3 H W Lochner, Inc.  County – Supplement 8 for final construction plans for SH-33 Atkins North America, Inc  Ita County – Supplement 1 for final construction plans for US-169 C.H. Guernsey & Company  County – Supplement 5 for final construction plans for I-44/US-75	\$21,700.00 \$58,600.00 \$177,700.00 \$318,011.00
d) e) f)	District II – McCurta EC-1329  District V – Custer of EC-1843  District VIII – Nowa CI-2377B  District VIII – Tulsa CI-2123A  District VIII – Tulsa CI-2123B	Hollow, Updike and Bellen, Inc.  ain County – Supplement 8 for final construction plans for SH-3 H W Lochner, Inc.  County – Supplement 8 for final construction plans for SH-33 Atkins North America, Inc  Ita County – Supplement 1 for final construction plans for US-169 C.H. Guernsey & Company  County – Supplement 5 for final construction plans for I-44/US-75 Benham Design, LLC  County – Supplement 7 for final construction plans for I-44/US-75	\$21,700.00 \$58,600.00 \$177,700.00 \$318,011.00

179.

# **ITEMS**

#### Change Orders with Cumulative Total of \$75,000.00 or Less – Information Only 180.

- Beckham County I-40B SSR-205B(106)SR / 30405(04), #1, \$1,800.00, 0.09% a)
- b) Beckham County - I-40B - SSR-205B(106)SR / 30405(04), #2, \$7,425.00, 0.38%
- Canadian County SH-4 STP-009C(247)PM / 04757(04), \$36,731.75, 0.29% c)
- Cleveland County SH-37 STP-214B(111)PM / 31257(04), \$1,216.80, 0.10% d)
- Cleveland County City Street STPG-214B(146)AG / 36151(04), \$27,872.87, 5.58% e)

- f) Coal County SH-03 NHPP-017N(291)3P / 34346(04), \$14,906.14, 0.70%
- g) Comanche County SH-36 SBR-216B(113)SB / 35179(04), \$31,437.23, 1.54%
- h) Comanche County US-62 STP-216F(107)3B / 36013(04), \$1,184.87, 0.13%
- i) Craig County SH-10 SSR-218C(101)SR / 34296(04), \$15,580.52, 1.10%
- j) Creek County County Road STP-219D(109)CI / 30473(04), \$60,470.00, 4.78%
- k) Kay County City Street TAP-236D(095)TP / 34109(04), \$8,799.93, 5.37%
- I) Mayes County County Road STP-249C(079)CI / 28555(04), \$10,213.52, -0.39% Underrun
- m) Murray County I-35 SBR-3500(123)SB / 33888(04), \$97,963.61, -6.66% Underrun
- n) Oklahoma County I-35 NHPPI-3500-(120)PM / 20330(04), \$14,901.00, 0.30%
- o) Oklahoma County US-77 NHPP-024N(016)PM / 34987(04), \$49,562.33, 0.58%
- p) Pawnee County SH-18 STP-259B(065)PM / 29691(04), \$76,596.46, -4.15% Underrun
- **q)** Pittsburg County SH-31 SSR-261C(113)SR / 36018(04), #1, \$445.00, -0.09% Underrun
- r) Pittsburg County SH-31 SSR-261C(113)SR / 36018(04), #2, \$0.00, 0.00%
- s) Roger Mills County SH-152 STP-265C(023)PM / 29530(04), \$27,720.00, 0.23%
- t) Sequoyah County County Road STP-268C(095)CI / 33498(04), \$2.72, -0.00% Underrun
- **u)** Washita County SH-152 STP-175C(093)PM / 24352(10), \$32,943.93, 0.35%

# Total of Change Orders: \$147,331.06

# 181. Change Orders with Cumulative Total Greater than \$75,000 - Mr. Leonard

- a) Bryan County US-69 BSAP-207N(012)FM / BSAP-207C(102)FM / SSP-013N(182)PM / 25909(17), \$13,827.28, 0.08%
- b) Bryan County US-69 NHPP-207N(085)FP / 31855(04), #18, \$2,338,830.00, 1.53%
- c) Bryan County US-69 NHPP-207N(085)FP / 31855(04), #19, \$1,157,678.99, 0.76%
- d) Canadian County US-81 SBR-209N(094)SB / 33880(04), \$18,958.95, -0.44% Underrun
- e) Carter County US-70 STP-010B(306)PM / 10154(04), \$16,264.62, 0.09%
- f) Cimarron County US-287 NHPP-017N(282)PM / 13337(06), \$52,059.95, 0.24%
- g) Custer County SH-73 STP-220C(090)(089)3P / 35146(05), \$131,417.00, 2.97%
- h) Garvin County I-35 NHPPI-3500-(086)PM / 20970(08), \$29,404.47, 0.15%
- i) Garvin County I-35 NHPPI-3500-(134)PM / 30390(04), \$354,258.24, 1.16%
- j) Love County I-35 SSP-3500(126)PM / 31896(04), \$22.99, 0.00%
- k) Major County SH-8 STP-047B(111)SS / 12569(04), \$50,417.70, 0.35%
- l) Okfuskee County County Road CIRB-254C(051)RB / 30087(04), \$79,392.06, -1.43% Underrun
- m) Oklahoma County I-35 NHPPI-3500-(132)FP / 29844(04), \$234,914.94, 0.39%
- n) Pontotoc County SH-1 NHPP-262N(061)PM / 28946(04), #8, \$34,352.60, -0.38% Underrun
- o) Pontotoc County SH-1 NHPP-262N(061)PM / 28946(04), #10, \$85,050.38, 0.94%
- p) Rogers County TNPK NHPP-166N(232)PM / NHPP-266N(101)PM / WR-MC-131 / WR-MC-131A / 26242(04), \$89,561.64, 0.14%
- q) Tulsa County SH-51 NHPP-015N(034)PM / 26303(08), \$187,006.19, 1.22%
- r) Tulsa County US-75 E-SAP-014N(138)ES / 36579(04), \$19,897.20, 8.02%

- s) Washita County US-183 NHPP-009N(061)PM / 17669(04), \$195,000.00, 0.88%
- t) Woodward County City Street ACSTP-277C(043)UR / ACSTP-277D(044)UR / TAP- 277D(041)TP / 29799(04), \$665,403.14, 7.78%

Total of Change Orders: \$5,488,311.12

# ITEMS TO BE PRESENTED BY DIRECTOR OF LOCAL GOVERNMENT - Mr. Mitchell

# 182. Off-System Bridge Funding – Mr. Mitchell

All Districts – Statewide – Approval for (428) bridges to participate in Off-System Scour Mitigation Bridge Program

# ITEM TO BE PRESENTED BY THE COMPTROLLER DIVISION

# 183. Proposed Bid Openings – Ms. Bryant

- a) Final January, 2024 Proposed Bid Opening
- b) Tentative February, 2024 Proposed Bid Opening
- c) Tentative March 2024 Proposed Bid Opening

## ITEMS TO BE PRESENTED BY THE OFFICE ENGINEER

#### 184. Awards - Mr. Delce

- a) November 9, 2023 Regular Bid Opening
- b) November 16, 2023 Regular Bid Opening

#### ITEM TO BE PRESENTED BY THE DIRECTOR - Mr. Gatz

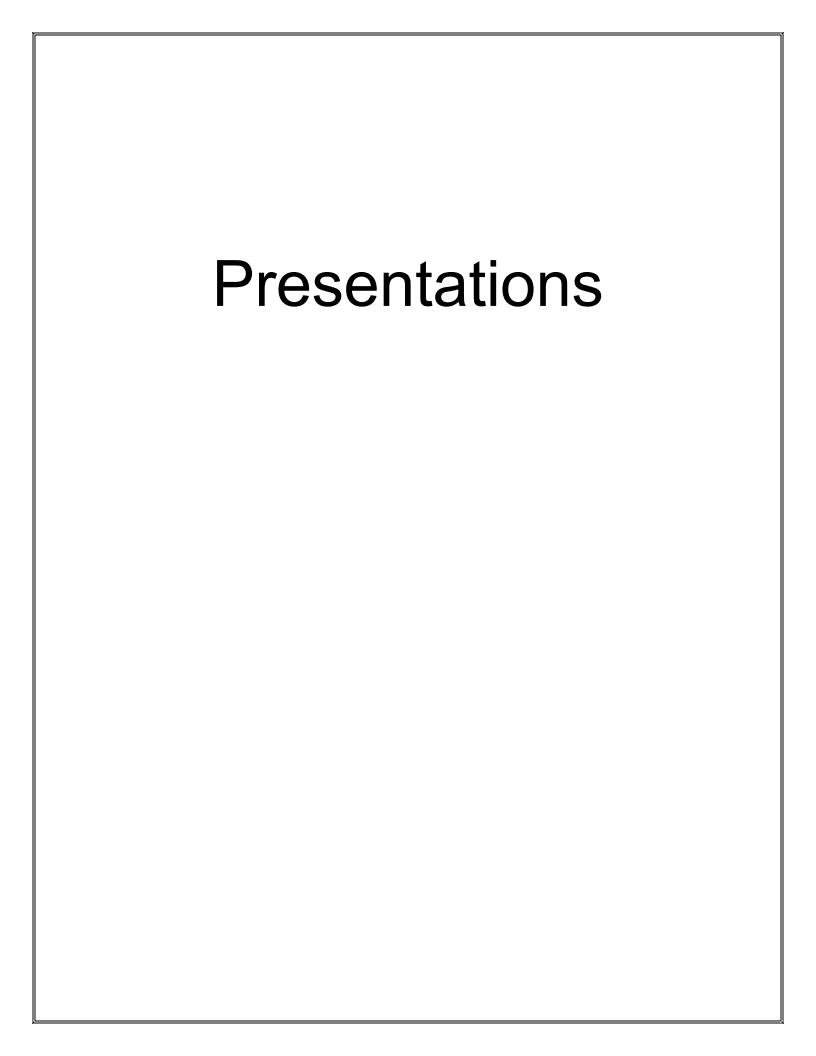
# 185. Director's Report – Information Only

No Commission action required

# ITEM TO BE PRESENTED BY COMMISSION CHAIRMAN

#### 186. Adjournment Motion

The Oklahoma Department of Transportation (ODOT) ensures that no person or groups of persons shall, on the grounds of race, color, sex, religion, national origin, age, disability, retaliation or genetic information, be excluded from participation in, be denied the benefits of, or be otherwise subjected to discrimination under any and all programs, services, or activities administered by ODOT, its recipients, sub-recipients, and contractors. To request an accommodation please contact the ADA Coordinator at 405-521-4140 or the Oklahoma Relay Service at 1-800-722-0353. If you have any ADA or Title VI questions email ODOT-ada-titlevi@odot.org.



# FOR COMMISSION MEETING PRESENTATION DECEMBER 4, 2023

SUBJECT: I-235/I-44 Flyover Bridge Wins Pharaoh Award for Edmond Residency

LOCATION: District IV – Oklahoma County – JP 09033(27)

The Association of Oklahoma General Contractors recently honored the Oklahoma Department of Transportation's District 4 Edmond Residency with the 2023 Pharaoh Award for the northbound I-235 to westbound I-44 ramp as part of the I-235/I-44 interchange improvement project in Oklahoma County. The department shares this honor with the contracting firm Allen Contracting, Inc.

The bridge is a key component of the \$111 million project that widened the I-235 corridor and completely rebuilt the I-235/I-44 interchange. I-235 was widened to six-lanes with additional auxiliary lanes and included the construction of 11 new bridges, including two new flyover ramps, making this the first four-level interchange on the ODOT highway system. The final phase of the interchange improvement is reconstructing the westbound I-44 to northbound US-77/Broadway Ext. ramp and is tentatively scheduled to be completed in Summer 2024.

The Pharaoh Award is presented for construction of the highest quality bridge structure in Oklahoma in the past year. The award is offered by AOGC as a tribute to the Pharaoh family of Henryetta, considered to be pioneers in the bridge construction industry. O.J. Pharaoh was one of the original seven board members of AOGC, chartered in 1936. J.O. Pharaoh served as association president in 1955 and 1956. Kent Pharaoh, son of J.O., served as president in 1976 and also as Oklahoma Transportation Commission representative of District 1 from 1991 to 1995.

Information Only

# MINUTES OF THE TRANSPORTATION COMMISSION MEETING November 6, 2023

MINUTES OF THE COMMISSION MEETING OF THE OKLAHOMA DEPARTMENT OF TRANSPORTATION, HELD OCTOBER 2, 2023, IN THE COMMISSION MEETING ROOM OF THE OKLAHOMA DEPARTMENT OF TRANSPORTATION, 200 NE  $21^{\rm ST}$  STREET, OKLAHOMA CITY, OK 73105

Notice of the schedule of regular meetings of the Oklahoma Department of Transportation for the calendar year 2023 having been given in writing to the Oklahoma Secretary of State, and public notice and agenda having been posted in a prominent public view on the website of the Oklahoma Department of Transportation, <a href="https://www.ok.gov/odot">www.ok.gov/odot</a>, and on the glass doors on the north side of the ODOT Building twenty-four (24) hours prior to this meeting, excluding Saturdays, Sundays and legal holidays, in accordance with Oklahoma Open Meeting Act, 25 O.S. Section 311.

### **ITEMS PRESENTED BY COMMISSION CHAIRMAN**

Absent:

**CALL TO ORDER:** Mr. Peterson called the meeting to order at 11:00 a.m.

The following items were presented and approved as written at the Transportation Commission meeting on November 6, 2023

**ROLL CALL**: Present: Bob Peterson Chairman

David Dyson Vice-Chairman Bob Coburn Secretary Don Freymiller Member Michael Junk Member **Bobby Alexander** Member James Grimsley Member TW Shannon Member Steve LaForge Member

**Presiding:** Bob Peterson

Chairman Peterson thanked everyone for coming and recognized Bobby Stem, Executive Director of Association of Oklahoma General Contractors (AOGC), former Secretary of Transportation, Mike Patterson and Representative Nicole Miller.

#### ITEMS TO BE PRESENTED BY COMMISSION CHAIRMAN

Call to Order

Roll Call – Commission Secretary

# ANNOUNCEMENTS AND PRESENTATIONS

Recognition of District VIII Engineer Randal White's retirement after 40 years of service - Mr. Davis

#### ITEM TO BE PRESENTED BY THE SECRETARY TO THE COMMISSION

# 163. Approval of the Minutes of the Transportation Commission Meeting of October 2, 2023

ACTION: Grimsley moved and Freymiller seconded that the Minutes be approved as presented.

MOTION: Carried by the following vote:

AYES: Coburn, Grimsley, Freymiller, Dyson, Alexander, Junk, Peterson

ABSTAIN:

ABSENT: Shannon, LaForge

# CONSENT DOCKET TO BE PRESENTED BY COMMISSION CHAIRMAN

#### 164. Safety Improvement Projects – Ms. January

a) District II – Atoka County – City of Atoka Traffic Signal Modifications– \$1,216,000.00

# 165. Land Sales - Mr. Phillips

- a) District II Bryan County West side of SH-78 on NW corner of SH-78 & Sand Stone Road North of Armstrong, 0.61 acres \$12,200.00
- b) District IV Oklahoma County North side of I-40 on NW corner of I-40 & S. Western Ave. in Oklahoma City, 1.96 acres \$555,000.00
- c) District VII Carter County East side of US-177, approximately 0.14 miles north of the US-177 & Dillon Court, 0.61 acres \$5,557.00
- **d)** District VIII Tulsa County North side of I-44, approximately 0.15 miles East of the NE corner of I-44 & S. Harvard Ave. in the City of Tulsa, 0.92 acres \$306,000.00

ACTION: Dyson moved and Alexander seconded that the Consent Docket be approved as presented.

MOTION: Carried by the following vote:

AYES: Coburn, Grimsley, Freymiller, Dyson, Alexander, Junk, Peterson

ABSTAIN:

ABSENT: Shannon, LaForge

#### **END OF CONSENT DOCKET**

# ITEMS TO BE PRESENTED BY DIRECTOR OF ENGINEERING - Mr. Tegeler

#### 166. Engineering Contracts

a) All Districts – Statewide – Provide On-Demand Engineering Services

CI-2455A CP&Y, Inc. DBA STV Infrastructure

CI-2455B EST, Inc.

CI-2455C Garver, LLC
CI-2455D HNTB Corporation
CI-2455E H W Lochner, Inc.
CI-2455F TEIM Design, PLLC

Total of six (6) contracts not to exceed \$15,000,000.00

b) All Districts – Statewide – Provide On-Demand Airborne LiDAR Mapping

CI-2456A Aerial Data Service, Inc.
CI-2456B CEC Corporation
CI-2356C NV5 Geospatial, Inc.

CI-2356D Technical Applications & Consulting, LLC

Total of four (4) contracts not to exceed \$3,000,000.00

c) All Districts – Statewide – Provide On-Demand Geotechnical Services

CI-2457A Arrowhead Engineering Co, LLC CI-2457B Building & Earth Sciences, Inc.

CI-2457C EST, Inc.
CI-2457D Geocal, Inc.
CI-2457E Kleinfelder, Inc.
CI-2457F Olsson, Inc.

CI-2457G Standard Testing & Engineering, LLC

CI-2457H Terracon Consultants, Inc.

Total of eight (8) contracts not to exceed \$2,000,000.00

d) All Districts - Statewide - Provide On-Demand Wetland and Stream Mitigation

CI-2459A Blackbird Environmental, LLC
CI-2459B Freese and Nichols, Inc.
CI-2459C HDR Engineering, Inc.

CI-2459D Olsson, Inc.

CI-2459E Switchgrass Consulting, Inc.

Total of five (5) contracts not to exceed \$1,000,000.00

e) District I – Muskogee County – Prepare construction plans for SH-10A

CI-2446A C.H. Guernsey & Company \$632,860.00

f) Districts I & III – Muskogee & Seminole Counties – Prepare construction plans for US-64 &

SH-56

CI-2452F Cowan Group Engineering, LLC \$3,000,000.00

j) Districts II & IV – Latimer & Noble Counties – Prepare construction plans for US-270 and US-64 CI-2452G CP&Y, Inc. DBA STV Infrastructure \$3,000,000.00

h) Districts III & VII – Johnston & Caddo Counties – Prepare construction plans for SH-22/78/48A and

SH-58

CI-2452P TEIM Design, PLLC \$3,000,000.00

i) District III – McClain County – Prepare construction plans for SH-39

CI-2452B Benham Design, LLC \$3,000,000.00

j) District III – McClain County – Prepare construction plans for SH-59

CI-2452E Consor Engineers, LLC \$1,500,000.00

k)	Districts II SH-18	II & VIII – Pottav	vatomie & Osage Counties – Prepare construction plans	for SH-270 and
	CI-2452C		Burgess & Niple, Inc.	\$3,000,000.00
I)	District IV CI-2437B	– Canadian Coเ	unty – Prepare construction plans for US-270 TEIM Design, PLLC	\$2,184,835.00
m)	District IV - CI-2452K	- Logan County	<ul> <li>Prepare construction plans for SH-105</li> <li>Halff Associates, Inc.</li> </ul>	\$1,500,000.00
n)	District V – CI-2452A	Greer County –	Prepare construction plans for US-283 Aguirre and Fields, L.P.	\$1,500,000.00
	CI-2452H	-	Prepare construction plans for US-283 and SH-9 Freese and Nichols, Inc.	\$3,000,000.00
P)	CI-2452D	Jackson County	CEC Corporation	\$3,000,000.00
q)	Districts VI CI-2452J	& VIII – Major &	Pawnee Counties – Prepare construction plans for SH-8 Guy Engineering Services, Inc.	3 and US-64 \$3,000,000.00
r)		•	<ul> <li>Provide preliminary engineering and prepare construct</li> </ul>	ion plans for city
	CI-2445E	ush Springs	MacArthur Associated Consultants, LLC	\$256,606.00
s)	District VIII CI-2452N	<ul><li>Craig County</li></ul>	<ul> <li>Prepare construction plans for SH-2</li> <li>The Schemmer Associates, Inc.</li> </ul>	\$1,500,000.00
t)	District VIII CI-2452M	– Creek & Osag	ge Counties – Prepare construction plans for SH-16 and S Professional Engineering Consultants, P.A.	SH-99 \$3,000,000.00
u)	District VIII CI-2452L	– Creek & Pawr	nee Counties – Prepare construction plans for SH-99 MacArthur Associated Consultants, LLC	\$3,000,000.00
v)	District VIII CI-2452I	– Osage Count	y – Prepare construction plans for SH-99 and SH-11 Garver, LLC	\$3,000,000.00
w)		-	nty – Provide preliminary engineering and prepare const	ruction plans for
	CI-2445C	in Chelsea	Guy Engineering Services, Inc.	\$272,759.00
x)	District VIII CI-2441A	– Tulsa County	<ul> <li>Prepare construction plans for US-169</li> <li>Poe &amp; Associates, Inc.</li> </ul>	\$2,369,900.00
MC AY	TION: DTION: ES:	Carried by the	ed and Freymiller seconded that the Item be approved as following vote: ley, Freymiller, Dyson, Alexander, Junk, Peterson	presented.
	STAIN: SENT:	Shannon, LaFo	orge	

Commissioner Grimsley inquired the significance of switching from photogrammetry and LiDAR and if LiDAR is providing a resolution. Mr. Tegeler responded in stating that LiDAR is providing a resolution and provides the necessary information and any anything additional that may be needed.

# 167. Engineering Contracts Supplements

a)	District II – Atoka County – EC-1326	Supplement 6 for final construction plans for SH-7 BKL, Inc.	\$87,730.00
b)	District III – Cleveland Cou CI-2326B	nty – Supplement 2 for final construction plans for US-77 Garver, LLC	\$200,400.00
c)	District III – Garvin County CI-2263C	<ul> <li>Supplement 1 for final construction plans for I-35</li> <li>MacArthur Associated Consultants, LLC</li> </ul>	\$100,100.00
d)	District IV – Logan County CI-2264D	<ul> <li>Supplement 3 for final construction plans for I-35</li> <li>MacArthur Associated Consultants, LLC</li> </ul>	\$992,900.00
e)	District VII – Caddo County CI-2374D	– Supplement 3 for final construction plans for SH-58 Meshek & Associates, LLC	\$47,163.00

f) District VIII – Tulsa County – Supplement 2 for final construction plans for US-75 CI-2344 Poe & Associates, Inc.

ACTION: Grimsley moved and Alexander seconded that the Item be approved as presented.

\$348.100.00

MOTION: Carried by the following vote:

AYES: Coburn, Grimsley, Freymiller, Dyson, Alexander, Junk, Peterson

ABSTAIN:

ABSENT: Shannon, LaForge

# ITEMS TO BE PRESENTED BY CONSTRUCTION DIVISION ENGINEER - Mr. Leonard

# 168. Change Orders with Cumulative Total of \$75,000.00 or Less - Information Only

- a) Atoka County SH-3 NHPP-017N(148)PM / 20307(04), \$24,881.91, 0.18%
- **b)** Blaine County US-270 SSR-017N(292)SR / 36161(04), \$1,848.00, 0.07%
- c) Bryan County US-70 SBR-207N(111)SB / 34996(04), \$49,000.00, 2.57%
- d) Canadian County City Street SBR-4000(143)SB / 33421(04), \$10,752.00, 0.85%
- e) Carter County SH-76 STP-210C(100)3P / 32827(04), \$17,608.50, -4.67% Underrun
- f) Coal County County Road CIRB-115C(075)RB / 24943(08), \$14,924.55, 0.55%
- g) Comanche County SH-17 STP-216C(112)PM / 31044(04), \$11,106.60, -0.27% Underrun
- h) Cotton County SH-5 STP-217C(049)PM / 28804(04), \$40,374.84, 0.32%
- i) Grady County SH-19 SSP-226C(100)RW / 30425(12), \$1,500.00, 2.17%
- j) Haskell County County Road STP-231D(044)CI / 31288(04), \$34,115.87, 7.62%
- k) Kay County SH-156 SBR-236C(112)SB / 28984(04), \$32,887.65, 1.51%
- I) Kingfisher County County Road CIRB-237D(091)RB / 31188(04), \$935.00, 0.06%
- m) Leflore County County Road CIRB-240C(089)RB / 32353(04), \$50,000.00, 1.81%
- n) Lincoln County I-35 SSP-262F(083)PM / 22973(21), \$14,740.80, 9.58%
- o) Lincoln County SH-66 TAP-241D(088)TP / 32997(04), \$18,554.07, 6.74%
- p) Love County County Road CIRB-243D(046)RB / 33537(04), \$22,157.28, -2.23% Underrun

- q) Major County SH-8 STP-047B(111)SS / 12569(04), \$22,407.15, 0.16%
- r) Marshall County SH-32 STP-248C(035)PM / 28006(07), \$68,756.67, 0.93%
- s) McClain County I-35 NHPPI-3500-(154)(162)FP / 19314(04), \$69.54, 0.00%
- t) McClain County SH-9 NHPP-244N(088)3P / 34348(04), \$74,679.08, 3.42%
- u) McCurtain County US-70 NHPP-245N(081)3P / 29729(04), \$39,400.20, 0.99%
- v) McIntosh County US-69 NHPP-013N(186)3P / 33834(04), \$0.94, -0.00% Underrun
- w) Murray County US-77 SSP-250N(040)PM / 35228(04), \$4,999.00, 0.36%
- x) Oklahoma County SH-66 STP-155C(610)(712)PM / 24356(04), #4, \$1.00, 0.00%
- y) Oklahoma County SH-66 STP-155C(610)(712)PM / 24356(04), #6, \$12,648.89, 0.04%
- z) Oklahoma County City Street TAP-255D(578)AG / 33281(04), \$10,201.00, 1.65%
- aa) Pottawatomie County County Road CIRB-263D(091)RB / 35006(04), \$71,797.28, 3.08%
- bb) Seminole County County Road STP-267D(096)CI / 32381(04), \$23,866.53, 2.42%
- cc) Sequoyah County I-40 SSP-249F(078)PM / 35163(04), \$0.41, -0.00% Underrun
- dd) Tulsa County City Street STP-172N(455)IG / 26308(04), \$55,334.50, 0.38%
- **ee)** Tulsa County I-444 SBR-4440(012)SB / 33800(04), \$70,175.60, 9.60% Total of Change Orders: \$697,977.40

### 169. Change Orders with Cumulative Total Greater than \$75,000 - Mr. Leonard

- a) Adair County US-59 NHPP-201N(052)PM / 34352(04), \$10,499.85, 0.45%
- b) Bryan County US-69 NHPP-207N(085)FP / 31855(04), #9, \$868,923.85, 0.57%
- c) Bryan County US-69 NHPP-207N(085)FP / 31855(04), #10, \$4,885,000.00, 3.20%
- d) Bryan County US-69 NHPP-207N(085)FP / 31855(04), #16, \$14,738.00, 0.01%
- e) Bryan County US-69 SSP-013N(203)PM / 34363(04), \$3,955.60, 0.07%
- f) Caddo County SH-9 STP-108B(166)PM / 24094(04), \$906,515.68, 4.32%
- g) Carter County SH-199 SSP-210B(096)PM / 35555(04), \$119,218.75, 2.63%
- h) Choctaw County County Road STP-112D(078)CI / 24821(04), \$42,593.57, 0.79%
- i) Custer County US-183 NHPPI-4000-(184)PM / 31696(04), \$87,560.00, 0.94%
- j) Garvin County US-77 STP-225C(085)PM / 29544(04), #4, \$2,478.17, 0.05%
- k) Garvin County US-77 STP-225C(085)PM / 29544(04), #5, \$166,617.55, 3.29%
- l) Lincoln County SH-66 STP-241C(073)PM / 27947(04), \$319,441.76, 4.56%
- m) Lincoln County County Road CIRB-241C(081)RB / 32370(04), \$12,142.00, 0.32%
- n) Love County I-35 SSP-3500(126)PM / 31896(04), \$69,440.00, 0.61%
- o) Marshall County SH-32 STP-248C(035)PM / 28006(07), \$98,546.49, 1.33%
- **p)** Mayes County US-69 NHPP-013N(206)3P / 35479(04), \$38,264.70, 1.63%
- **q)** McClain County City Street TAP-244D(083)TP / 32995(04), \$2,347.63, 0.08%
- r) McClain County County Road STP-244D(084)CI / 33482(04), \$34,648.00, 4.11%
- s) McClain County SH-59 SSR-244C(087)SR / 35097(04), \$314,520.66, 17.47%

- t) McCurtain County US-259 NHPP-016N(003)PM / 24404(04), \$73,920.00, 0.33%
- u) McCurtain County County Road STP-245C(065)CI / 31276(04), \$101,254.98, 4.19%
- v) Oklahoma County I-35 NHPPI-0035-3(125)121 / 09032(05), #4, \$37,328.90, 0.05%
- w) Oklahoma County I-35 NHPPI-0035-3(125)121 / 09032(05), #5, \$79,373.69, 0.11%
- x) Oklahoma County I-40 NHPPI-4000-(126)(156)PM / 28992(04), \$149,810.63, 0.09%
- y) Okmulgee County County Road CIRB-256C(063)(064)RB / 33962(04), \$17.26, -0.00% Underrun
- z) Osage County SH-20 NHPP-257N(073)PM / 27168(04), \$102,542.27, 1.94%
- aa) Ottawa County US-60 STP-258B(084)PM / 29687(04), #4, \$56,034.20, 1.46%
- **bb)** Ottawa County US-60 STP-258B(084)PM / 29687(04), #6, \$5,778.21, 0.15%
- cc) Ottawa County SH-125 STP-258B(079)PM / 29689(04), #7, \$135,278.54, 2.12%
- **dd)** Ottawa County SH-125 STP-258B(079)PM / 29689(04), #8, \$300,000.00, 4.71%
- ee) Pittsburg County SH-31 STP-161C(205)PM / 24331(04), \$8,960.00, 0.11%
- ff) Pontotoc County SH-1 NHPP-262N(061)PM / 28946(04), #7, \$347,601.37, 3.85%
- gg) Pontotoc County SH-1 NHPP-262N(061)PM / 28946(04), #9, \$403,628.00, 4.47%
- hh) Pottawatomie County SH-39 STP-163B(212)SS / 24240(07), \$17,316.41, 0.25%
- ii) Pottawatomie County County Road CIRB-263D(091)RB / 35006(04), \$6,596.28, 0.28%
- jj) Roger Mills County SH-30 SBR-265C(029)SB / 34330(04), \$174,000.00, 8.23%
- kk) Tulsa County I-44 SSP-4400(096)PM / SBR-4400(075)SB / 10981(05), \$15,420.33, 0.10%
- II) Tulsa County SH-20 STP-172B(360)SS / 24346(04), \$23,175.74, 0.15%
- mm) Tulsa County I-444 NHPPI-4440(009)PM / SBR-014N(112)SB / 28899(04), \$45,000.00, 0.17%
- nn) Tulsa County US-75 E-SAP-014N(138)ES / 36579(04), \$100,000.00, 40.28%
- oo) Washita County US-183 NHPP-009N(061)PM / 17669(04), \$18,069.60, 0.08%

Total of Change Orders: \$10,198,524.15

ACTION: Dyson moved and Grimsley seconded that the Item be approved as presented.

MOTION: Carried by the following vote:

AYES: Coburn, Grimsley, Freymiller, Dyson, Alexander, Junk, Peterson

ABSTAIN:

ABSENT: Shannon, LaForge

### ITEM TO BE PRESENTED BY THE OPERATIONS DIVISION

# 170. Emergency Declaration – Mr. Davis – Information Only

District VII - Cotton County, SH-36 over I-44 - Removal of Damaged Portion of Bridge Structure & Repair

#### ITEMS TO BE PRESENTED BY DIRECTOR OF LOCAL GOVERNMENT - Mr. Mitchell

#### 171. Off-System Bridge Funding – Mr. Mitchell

All Districts – Statewide – Approval for (15) bridges to participate in Structurally Deficient Bridge Program

ACTION: Grimsley moved and Freymiller seconded that the Item be approved as presented.

MOTION: Carried by the following vote:

AYES: Coburn, Grimsley, Freymiller, Dyson, Alexander, Junk, Peterson

ABSTAIN:

ABSENT: Shannon, LaForge

### ITEM TO BE PRESENTED BY THE COMPTROLLER DIVISION

#### 172. Proposed Bid Openings – Mr. Hackney

a) Tentative January, 2024 Proposed Bid Opening

b) Tentative February, 2024 Proposed Bid Opening

ACTION: Dyson moved and Alexander seconded that the Item be approved as presented.

MOTION: Carried by the following vote:

AYES: Coburn, Grimsley, Freymiller, Dyson, Alexander, Junk, Peterson

ABSTAIN:

ABSENT: Shannon, LaForge

#### ITEMS TO BE PRESENTED BY THE OFFICE ENGINEER

#### 173. Awards - Mr. Delce

a) October 12, 2023 - Regular Bid Opening

b) October 19, 2023 – Regular Bid Opening

ACTION: Dyson moved and Freymiller seconded that the Item be approved as presented.

MOTION: Carried by the following vote:

AYES: Coburn, Grimsley, Freymiller, Dyson, Alexander, Junk, Peterson

ABSTAIN:

ABSENT: Shannon, LaForge

#### ITEM TO BE PRESENTED BY THE DIRECTOR - Mr. Gatz

### 174. Director's Report – Information Only

Secretary Gatz began his report with an update on the Continued Resolution for the federal appropriations bill through November 17<sup>th</sup>. ODOT will persist in making decisions to invest the federal funds we have available until the appropriations bills are passed.

Secretary Gatz expressed his appreciation to the Chairman and Commissioners for their approval of the engineering contracts and made note of the focus on rural two-lane highways. The Construction Work Plan approved in October 2023, include more than thirty percent of the total investment towards rural two-lane highway infrastructure. Gatz mentioned there are 5,300 miles that do not have safety shoulders, and rural two-lane highways have the highest severity rates of injury and fatality accidents and thanked

the District Engineers for their exceptional job of bringing forward improvements on those types of facilities.

Secretary Gatz thanked the Chairman and Commissioners for their consideration of the Structurally Deficient Bridge Program (SDP), which includes 15 structurally deficient bridges and it is part of our commitment to local, municipal and county government to address some of the issues that exist. Gatz added there are approximately 800 bridges, off the highway system, with the majority being county bridges and commended Matt Mitchell with Local Government for a great job of identifying those bridges and maintaining strong lines of communication with our local government partners to ensure they have a clear understanding of what ODOT can, and cannot accomplish and how we intend to advance those projects. ODOT has committed up to \$28 million a year to improve those off-system bridges.

Secretary Gatz included an update from the Gary Ridley Memorial Interchange Dedication that was held on October 27<sup>th</sup>. The event was conducted in Perry at our headquarters building, the Legislature passed a bill to name the I-35 and State Highway 51 interchange in Payne County as the Honorable Secretary Gary M. Ridley Memorial Interchange. Gatz added that Gary Ridley's start was in Perry, Oklahoma, in ODOT District 4, and he certainly had a long history of doing the right things for highways across Oklahoma. At this particular interchange, Ridley had a clear perspective on what it took to manage the peak period traffic volumes that we experienced during game day. Gary's wife Eula and his family, along with several legislators, including Senator Markwayne Mullin, our own Representative Nicole Miller, Senator Jack Stewart, and former Secretary Mike Patterson, as well as many colleagues and friends were in attendance. And as you know, Secretary Ridley was passionate about ODOT, passionate about District 4 and the state of transportation in Oklahoma.

Secretary Gatz proceeded with an update on the US-68/75 Ribbon Cutting event and thanked Commissioner Grimsley for his attendance. In the past, the area had numerous access points onto Highway 69, including three signalized intersections, which created traffic congestion and serious safety concerns. Some of the worst accidents were certainly in District 2 and in the State of Oklahoma. With the help of one of the largest federal grants in the Department's history, ODOT was able to improve accessibility on and off the highway, protect those key interchange points, and create one-way frontage roads in a much-needed cross over the railroad and the highway, to help with traffic congestion and improve the safety of the traveling public from Calera south of Durant all the way through Durant. Gatz continued by noting the significance of the project was accomplished through and during the COVID-19 pandemic which had an impact from workforce to supply chain difficulties. Gatz thanked Duit Construction, and all their subcontractors and supplies for their perseverance. The participation of the local government, City of Durant, Calera, the Choctaw Nation and the support of Senator Bullard, Representative Maynard along with those and the federal level, is appreciated. Senator Inhofe along with Congressman Mullin, (now Senator Mullin) were extremely helpful in making sure Oklahoma could accomplish this major improvement.

In another project update, Secretary Gatz included the Association of Central Oklahoma Governments (ACOG) project on Midwest Boulevard in Midwest City. The \$5.5 million mill and overlay project that will cover three miles, improve drainage and build two miles of ADA-compliant sidewalks will provide better access to community resources like Midwest City Elementary School, and the Midwest City City Hall. Gatz mentioned the partnership with the City of Midwest City and ACOG through a long-range plan, Transportation Improvement Program (TIP), another great collaboration with local government entities.

Secretary Gatz thanked the Chairman and Commissioners for their approval of the I-35 wrong-way countermeasures. This project is \$4.6 million and will work on the installation of wrong-way countermeasures on I-35 south of the Oklahoma City metropolitan area to the Texas State line. Gatz added the improvements include flashing signs, sign upgrades, and pavement markings. This is one, of four parts, to a larger initiative. I-40 & Eastern is complete, West I-40 is to be completed early 2024 and Northern I-35 was completed Summer 2023.

Secretary Gatz concluded his report by addressing inclement weather in stating ODOT is responsible for maintaining more than 30,000 lane miles of highway across the state with approximately 1,500 employees in the field districts and 500 pieces of equipment that are available to manage winter weather events. In the event of inclement weather, personnel enters into a 24/7 operation until the highways are clear. Gatz addressed the traveling public to slow down during inclement weather events and allow time for field personnel to clear the highways and to know before you go. To prepare for travel in inclement weather, <a href="https://www.okroads.org">www.okroads.org</a>, Twitter: @OKDOT, and the Drive Oklahoma mobile app that is available for iPhone and Android. Gatz added that ODOT's equipment and personnel are ready, salt sheds are full and ready for winter.

Commissioner Grimsley commented on the incredibility of the Calera project, the highway was not shut down and the Contractor had limited space to work in and was a great success. Grimsley also commended Anthony Echelle and his team for being responsive to the local businesses during construction.

No Commission action required

### ITEM TO BE PRESENTED BY COMMISSION CHAIRMAN

### 175. Adjournment Motion

ACTION: Dyson moved and Freymiller seconded that the Item be approved as presented.

MOTION: Carried by the following vote:

AYES: Coburn, Grimsley, Freymiller, Dyson, Alexander, Junk, Peterson

ABSTAIN:

ABSENT: Shannon, LaForge

The Oklahoma Department of Transportation (ODOT) ensures that no person or groups of persons shall, on the grounds of race, color, sex, religion, national origin, age, disability, retaliation or genetic information, be excluded from participation in, be denied the benefits of, or be otherwise subjected to discrimination under any and all programs, services, or activities administered by ODOT, its recipients, sub-recipients, and contractors. To request an accommodation please contact the ADA Coordinator at 405-521-4140 or the Oklahoma Relay Service at 1-800-722-0353. If you have any ADA or Title VI questions email ODOT-ada-titlevi@odot.org.

Approval of the Minutes of the Transportation	on Commission Meeting November 6, 2023.
	Bob Peterson - Chairman
	David Dyson – Vice Chairman

177

# FOR COMMISSION MEETING PRESENTATION DECEMBER 4, 2023

AGENDA ITEM NO.: 177

SUBJECT: Repair Vehicle Impact Damage

LOCATION: District VIII, Tulsa County – US-64 Westbound Bridge over 177<sup>th</sup> West

Avenue - Project No. SAP-019N(167)ES

The Department requests approval to program a project to repair vehicle impact damage to US-64 westbound over 177<sup>th</sup> West Avenue located 3.6 miles southeast on the Tulsa county line. The estimated cost of this project is \$260,000.00 using State-Aid Funds and the project will be ready for March 2024 letting. The party responsible for the damage is unknown.

Approval is recommended





200 N.E. 21<sup>st</sup> Street Oklahoma City, OK 73105-3204 www.odot.org

November 9,2023

To: Director of Engineering

From: Bridge Engineer

subject: Request Project to Repair Vehicle Impact Damage to Bridge No. 7286 0365 NX, NBI 18047, US64 WB over 177th

W. Ave., located 3.6 MI SE C/L in Tulsa County

The subject bridge has been damaged by an over-height vehicle traveling south on 177th W. Avenue. This bridge consists of (30ft.-63ft.-30ft. continuous) I-Bm Spans. Damage occurred to the north beam line. The north beamline was bent over approximately 5" to 6" over a distance of approximately 30'. One diaphragm was damaged including the weld attachments. No traffic restrictions are required at this time.

Repairs will consist of flame straightening the north beam and replacing the damaged diaphragm.

It is recommended that a project be programmed to repair the impact damage to the damaged beam. The estimated cost of the project is \$260,000 which includes construction engineering costs. This project should be scheduled for a *March 2024* letting using *SAP* funds. The party responsible for the damage is *unknown*. This project has been assigned to Mark Claravall in the Bridge Division.

If you have any questions, please give me or Walt Peters a call at (405) 521-2606.

Justin Hermandez, P.E.

Bridge Engineer

JH/wp

cc: Director

Chief Engineer

**District 8** 

Ralph Nguyen, FHWA Office Engineer

General Counsel

Project Management Bridge (Claravall, Allen)

**Traffic Division** 

# FOR COMMISSION MEETING PRESENTATION DECEMBER 4, 2023

**AGENDA ITEM NO.: 178** 

**SUBJECT:** Engineering Contracts

LOCATION: Multiple Districts – Statewide

# a) All Districts - Statewide - On-Demand Airborne LiDAR Mapping

The Department has selected eight (8) firms to provide airborne LiDAR mapping services. These firms may be utilized on an as-needed basis in support of the Department's staff.

CI-2456A	Aerial Data Service, Inc.
CI-2456B	CEC Corporation
CI-2456C	NV5 Geospatial, Inc.
CI-2456D	Technical Applications & Consulting, LLC
CI-2456E	Barr Geospatial Solutions
CI-2456F	Bearing Tree Land Surveying, LLC
CI-2456G	Carroll Surveying and Mapping, LLC
CI-2456H	WGI Geospatial

The aggregate not to exceed amount for these eight (8) contracts is \$6,000,000.00 and will be task driven for the on-call services and agreed upon by the Consulting Firm and Department as needed. Contracts CI-2456A through CI-2456D were previously approved at the November 2023 Commission meeting for an aggregate not to exceed amount of \$3,000,000.00 and are presented here for continuity.

# b) All Districts - Statewide - On-Demand Subsurface Utility Engineering

The Department has selected eight (8) engineering firms to provide Subsurface Utility Engineering (SUE). These firms may be utilized on an as-needed basis in support of the Department's staff.

CI-2470A	Bearing Tree Land Surveying, LLC
CI-2470B	Carroll Surveying and Mapping LLC
CI-2470C	CEC Corporation
CI-2470D	EST, Inc.
CI-2470E	Guy Engineering Services, Inc.
CI-2470F	Halff Associates, Inc.
CI-2470G	KMCE, Inc.
CI-2470H	Universal Surveying and Mapping, LLC

The aggregate not to exceed amount for these eight (8) contracts is \$4,000,000.00 and will be task driven for the on-call services and agreed upon by the Consulting Firm and Department as needed.

#### c) All Districts - Statewide - On-Demand Ancillary Structure Safety Inspections

The Department has selected two (2) engineering firms to provide Ancillary Structure Safety Inspections. These firms may be utilized on an as-needed basis in support of the Department's staff.

CI-2471A Burgess & Niple, Inc.
CI-2471B CONSOR Engineers, LLC

The aggregate not to exceed amount for these two (2) contracts is \$1,500,000.00 and will be task driven for the on-call services and agreed upon by the Consulting Firm and Department as needed.

#### d) All Districts - Statewide - On-Demand Aesthetic Design

The Department has selected Halff Associates, Inc. to provide Aesthetic Design services. This firm may be utilized on an as-needed basis in support of the Department's staff.

CI-2473 Halff Associates, Inc.

The not to exceed amount for this contract is \$250,000.00 and will be task driven for the on-call services and agreed upon by the Consulting Firm and Department as needed.

#### e) District III - Lincoln County

The Department has selected CEC Corporation to provide preliminary engineering and prepare construction plans for city bridges in Chandler: over unnamed creek on S. Iowa Avenue, 0.1 miles south of E. 15<sup>th</sup>/SH-66, NBI 02412. Proposed project improvements: replace bridge on existing alignment. Services to include field assessment, survey, geotechnical investigations, pavement design, utilities, preliminary and final design and will culminate in the submittal of plans, specifications and estimates, (PS&E).

CI-2445B CEC Corporation Not to Exceed \$150,159.00

Project JP-37963(04) was included in the Bridge Formula Program approved at the April 3, 2023 Commission meeting. The total estimate for construction of this project is \$800,000.00

#### f) District V – Beckham County

The Department has selected CP&Y, Inc. DBA STV Infrastructure to prepare construction plans for I-40: south frontage road over Timber Creek and Overflow, 2.7 and 2.8 miles east of East I-40B junction. Proposed project improvements: replace bridge on existing alignment. Services to include survey, geotechnical investigations, pavement design, utilities, preliminary and final design and will culminate in the submittal of plans, specifications and estimates, (PS&E).

CI-2466A CP&Y, Inc. DBA STV Infrastructure Not to Exceed \$583,150.00

Project JP-36140(04) is included in the 8-year construction work plan with a scheduled let date in FFY 2030. The total estimate for construction of this project is \$2,609,000.00.

#### g) District V - Custer County

The Department has selected CONSOR Engineers, LLC to prepare construction plans for I-40: south frontage road over Bear Creek, 3.7 miles east of the I-40B East junction. Proposed project improvements: replace bridge on existing alignment. Services to include survey, geotechnical investigations, pavement design, utilities, preliminary and final design and will culminate in the submittal of plans, specifications and estimates, (PS&E).

CI-2466C CON

CONSOR Engineers, LLC

Not to Exceed \$477,150.00

Project JP-36143(04) is included in the 8-year construction work plan with a scheduled let date in FFY 2030. The total estimate for construction of this project is \$2,840,000.00.

#### h) District VII - Caddo County

The Department has selected Tetra Tech, Inc. to prepare construction plans for I-40: south frontage road over unnamed creek, 1.3 miles east of the Custer County line. Proposed project improvements: replace bridge on offset alignment. Services to include survey, geotechnical investigations, pavement design, utilities, preliminary and final design and will culminate in the submittal of plans, specifications and estimates, (PS&E).

CI-2466B

Tetra Tech, Inc.

Not to Exceed \$396,600.00

Project JP-36142(04) is included in the 8-year construction work plan with a scheduled let date in FFY 2031. The total estimate for construction of this project is \$1,940,000.00.

# i) <u>District VIII – Pawnee County</u>

The Department has selected Burgess & Niple, Inc. to provide preliminary engineering and prepare construction plans for city bridges in Pawnee: over unnamed creek on Kansas Street, 0.3 miles west of SH-18, NBI 11560, Pawnee: over unnamed creek on Black Bear Avenue, 0.3 miles west of SH-18, NBI 11901, and Pawnee: over Pawnee Creek on Denver Street, 0.7 miles east of US-64, NBI 12100. Proposed project improvements: replace bridges on existing alignment. Services to include field assessment, survey, geotechnical investigations, pavement design, utilities, preliminary and final design and will culminate in the submittal of plans, specifications and estimates, (PS&E).


CI-2445A

Burgess & Niple, Inc.

Not to Exceed \$338,107.00

Project JP-37970(04), JP-37973(04) and JP-37974(04) were included in the Bridge Formula Program approved at the April 3, 2023 Commission meeting. The total estimate for construction of these three projects is \$2,400,000.00.

Approval is recommended



#### FOR COMMISSION MEETING PRESENTATION DECEMBER 4. 2023

**AGENDA ITEM NO.: 179** 

**SUBJECT:** Engineering Contracts Supplements

LOCATION: Multiple Districts – Statewide

#### a) <u>District I – Cherokee County, Supplement 1</u>

The Department previously authorized Hudson Prince Engineering & Inspection, PLLC to prepare construction plans for US-62: junction of US-62 and SH-51. Proposed project improvements: intersection modification and add sidewalks. This supplement is for additional engineering to develop final construction plans.

CI-2399A Hudson Prince Engineering & Inspection, PLLC Not to Exceed \$5,728.00

This brings the total engineering contract cost, including this supplement to \$896,624.00.

Project JP-33805(04) is included in the 8-year construction work plan with a scheduled let date in FFY 2028. The total estimate for construction of this project is \$3,125,000.00.

#### b) <u>District I – Muskogee County, Supplement 4</u>

The Department previously authorized Holloway, Updike and Bellen, Inc. to perform preliminary engineering and prepare construction plans for US-69: beginning 0.48 miles north of US-64 East and extending north 2.5 miles. Proposed project improvements: add capacity to roadway, reconstruct/rehabilitate existing facility and replace bridge on existing alignment. This supplement is for additional engineering to develop final construction plans.

EC-1576 Hollow, Updike and Bellen, Inc. Not to Exceed \$164,672.00

This brings the total engineering contract cost, including this supplement to \$1,567,142.00.

Project JP-27108(04) is included in the 8-year construction work plan with a scheduled let date in FFY 2025. The total estimate for construction of this project is \$40,960,878.00.

#### c) District II – McCurtain County, Supplement 8

The Department previously authorized H W Lochner, Inc. to perform preliminary engineering and prepare construction plans for SH-3: from junction US-259, extending west 5.09 miles. Proposed project improvements: add shoulders to a 2-lane road and intersection modification. This supplement is for additional engineering to develop final construction plans.

EC-1329 H W Lochner, Inc. Not to Exceed \$21,700.00

This brings the total engineering contract cost, including this supplement to \$1,498,717.60.

Project JP-24219(04) is included in the 8-year construction work plan with a scheduled let date in FFY 2024. The total estimate for construction of this project is \$20,271,680.00.

#### d) District V - Custer County, Supplement 8

The Department previously authorized Atkins North America, Inc. to perform preliminary engineering and prepare construction plans for SH-33: beginning 0.37 miles east of SH-47 and extending east 0.67 miles in the City of Thomas. Proposed project improvements: reconstruct/rehabilitate existing facility. This supplement is for additional engineering to develop final construction plans.

EC-1843 Atkins North America, Inc.

Not to Exceed \$58,600.00

This brings the total engineering contract cost, including this supplement to \$623,189.00.

Project JP-30991(04) is included in the 8-year construction work plan with a scheduled let date in FFY 2027. The total estimate for construction of this project is \$10,083,276.00.

#### e) <u>District VIII - Nowata County, Supplement 1</u>

The Department previously authorized C.H. Guernsey & Company to prepare construction plans for US-169: from 1.9 miles south of US-60, north to US-60. Proposed project improvements: add shoulders to a 2-lane road. This supplement is for additional engineering to develop final construction plans.

CI-2377B

C.H. Guernsey & Company

Not to Exceed \$177,700.00

This brings the total engineering contract cost, including this supplement to \$1,154,247.00.

Project JP-33819(04) is included in the 8-year construction work plan with a scheduled let date in FFY 2027. The total estimate for construction of this project is \$6,147,333.00.

#### f) <u>District VIII – Tulsa County, Supplement 5</u>

The Department previously authorized Benham Design, LLC to prepare construction plans for I-44: at the US-75 Interchange (Work Packages #2 and #5). Proposed project improvements: add capacity to roadway, add sidewalks, geometric and access improvements and intersection modification. This supplement is for additional engineering to develop final construction plans.

CI-2123A

Benham Design, LLC

Not to Exceed \$318,011.00

This brings the total engineering contract cost, including this supplement to \$9,499,782.00.

Project JP-33788(08) and JP-33788(11) are included in the 8-year construction work plan with a scheduled let date in FFY 2024. The total estimate for construction of these two projects is \$128,180,000.00.

#### g) District VIII - Tulsa County, Supplement 7

The Department previously authorized Poe & Associates, Inc. to prepare construction plans for I-44: at the US-75 Interchange (Work Package #3). Proposed project improvements: add capacity to roadway, add traffic control devices and sidewalks, geometric improvements and replace bridge on offset alignment. This supplement is for additional engineering to develop final construction plans.

CI-2123B


Poe & Associates, Inc.

Not to Exceed \$332,587.00

This brings the total engineering contract cost, including this supplement to \$4,929,959.00.

Project JP-33788(09) is included in the 8-year construction work plan with a scheduled let date in FFY 2024. The total estimate for construction of this project is \$68,451,640.00.

Approval is recommended



#### Change Orders with Cumulative Total of \$75,000 or Less (Information Only)

#### **DECEMBER 04, 2023 Commission Meeting**

ITEM	COUNTY	PROJECT NUMBER	FED OVER	CONTRACT	JPN	CHANGE ORDER	UNDER/ OVER RUN
180A	BECKHAM	SSR-205B(106)SR		230105	3040504	001	\$1,800.00
180B	BECKHAM	SSR-205B(106)SR		230105	3040504	002	\$7,425.00
180C	CANADIAN	STP-009C(247)PM		230002	0475704	003	\$36,731.75
180D	CLEVELAND	STP-214B(111)PM		210247	3125704	006	\$1,216.80
180E	CLEVELAND	STPG-214B(146)AG		230223	3615104	001	\$27,872.87
180F	COAL	NHPP-017N(291)3P		230086	3434604	001	\$14,906.14
180G	COMANCHE	SBR-216B(113)SB		230111	3517904	001	\$31,437.23
180H	COMANCHE	STP-216F(107)3B		220286	3601304	004	\$1,184.87
180I	CRAIG	SSR-218C(101)SR		220014	3429604	001	\$15,580.52
180J	CREEK	STP-219D(109)CI		230189	3047304	001	\$60,470.00
180K	KAY	TAP-236D(095)TP		220026	3410904	003	\$8,799.93
180L	MAYES	STP-249C(079)CI		230060	2855504	001	-\$10,213.52
180M	MURRAY	SBR-3500(123)SB		220293	3388804	003	-\$97,963.61
180N	OKLAHOMA	NHPPI-3500-(120)PM		220134	2033004	004	\$14,901.00
180O	OKLAHOMA	NHPP-024N(016)PM		220349	3498704	002	\$49,562.33
180P	PAWNEE	STP-259B(065)PM		220140	2969104	001	-\$76,596.46
180Q	PITTSBURG	SSR-261C(113)SR		230185	3601804	001	-\$445.00
180R	PITTSBURG	SSR-261C(113)SR		230185	3601804	002	\$0.00
180S	ROGER MILLS	STP-265C(023)PM		230177	2953004	001	\$27,720.00
180T	SEQUOYAH	STP-268C(095)CI		220354	3349804	003	-\$2.72
180U	WASHITA	STP-175C(093)PM		230194	2435210	001	\$32,943.93

**\$147,331.06** 

Project	SSR-205B(106)SR			CO APPROVAL:	Oct. 24, 2023	AGENDA ITEM	
Number:				Contract ID:	230105	180A	
Contractor :	CASWELL CONTRACTING, INC.			Job Piece No.:	30405(04)	10071	
				Highway No.:	I-40	В	
Designer:	OKLA. DEPT. OF TRA	NSPORTATION		Div. / County.:	05 / BECKHAM		
Description:	`	LT) I-40B: FROM 0.35 N N ELK CITY. PROJECT			•	END	
Contract Amount:	\$1,951,369.50	Funds Available:	\$	1,960,594.50	Funds Paid(%):	84%	
Change Order	1	Original Time Used:		118%	Revised Time Used:	118%	

Change Order No. 1 approves a supplemental agreement and an additional appropriation in the amount of \$1,800.00.

Site Requirement: This change provides payment for the pavement marking removal pay item required to remove portions of the existing striping to shift traffic over and place them head-to-head during various phases of construction instead of milling and overlaying along side traffic due to safety concerns.

 NEW ITEM
 \$1,800.00

 Pavement Mrkng. Removal (Traf. Strp)
 4,500.00 LF
 \$0.40 /LF
 \$1,800.00

	CHANGE ORDER ACTIONS							
CHANGE ORDER NO.	(+) Overrun (-) Underrun Amount (S)	%	Appropriated Amount (S)	%	Supplemental Agreement Amount(\$)	%		
1	\$1,800.00	0.09%	\$1,800.00	0.09%	\$1,800.00	0.09%		
2	\$7,425.00	0.38%	\$7,425.00	0.38%	\$7,425.00	0.38%		
TOTAL	\$9,225.00	0.47%	\$9,225.00	0.47%	\$9,225.00	0.47%		

Project	SSR-205B(106)SR			CO APPROVAL:	Oct. 25, 2023	AGENDA ITEM	
Number:				Contract ID:	230105	180B	
Contractor :	CASWELL CONTRACTING, INC.			Job Piece No.:	30405(04)	100B	
		Highway N				В	
Designer:	OKLA. DEPT. OF TRA	NSPORTATION		Div. / County.:	05 / BECKHAM		
Description:	`	LT) I-40B: FROM 0.35 N N ELK CITY. PROJECT				END	
Contract Amount:	\$1,951,369.50	Funds Available:	1,960,594.50	Funds Paid(%):	84%		
Change Order	2	Original Time Used:		118%	Revised Time Used:	118%	

Change Order No. 2 approves a supplemental agreement and an additional appropriation in the amount of \$7,425.00.

Engineering: This change provides payment for the multi-polymer arrows pay item required to replace the existing arrows on the turn lanes that were removed or covered up during milling and paving operations due to this work not being included in the plans.

 NEW ITEM
 \$7,425.00

 Traffic Stripe (Multi-Poly.)(Arrows)
 30.00 EA
 \$247.50 /EA
 \$7,425.00

	CHANGE ORDER ACTIONS							
CHANGE ORDER NO.	(+) Overrun (-) Underrun Amount (S)	%	Appropriated Amount (S)	%	Supplemental Agreement Amount(\$)	%		
1	\$1,800.00	0.09%	\$1,800.00	0.09%	\$1,800.00	0.09%		
2	\$7,425.00	0.38%	\$7,425.00	0.38%	\$7,425.00	0.38%		
TOTAL	\$9,225.00	0.47%	\$9,225.00	0.47%	\$9,225.00	0.47%		

Project	STP-009C(247)PM		CO APPROVAL:	Oct. 27, 2023	AGENDA ITEM		
Number:			Contract ID:	230002	180C		
Contractor :	SCHWARZ PAVING CC	O., INC.	Job Piece No.:	04757(04)	1000		
			Highway No.:	SH-4 / CITY	STREET		
Designer:	TRIAD DESIGN GROU	TP .	Div. / County.:	04 / CAN	ADIAN		
Description:	FROM THE SH-66 JUN	GRADE, DRAIN, SURFACE, AND BRIDGE SH-4/CITY STREET (WAGNER ROAD): SH-4, FROM THE SH-66 JUNCTION EXTEND NORTH IN YUKON. WAGNER ROAD, FROM 0.1 MILES WEST OF THE SH-4 JUNCTION EXTEND EAST IN YUKON. PROJECT LENGTH = 1.944 MILES					
Contract Amount:	\$12,628,932.55	6%					
Change Order	3	Original Time Used:	4%	Revised Time Used:	4%		

Change Order No. 3 approves a supplemental agreement and an additional appropriation in the amount of \$36,731.75.

Site Requirement: This change provides payment the riprap pay item required to provide adequate permanent erosion control at the outlets of multiple structures due to erosion concerns; and for the additional work required to adjust the drainage near the intersection of SH-66 and SH-4 due to the discovery of additional drainage structures during construction. This change extends the contract time seven days to complete this additional work.

NEW ITEMS			\$46,817.7 <u>5</u>
Class A Concrete, Small Structures	4.00 CY	\$1,750.00 /CY	\$7,000.00
Type I Plain Riprap	427.00 TON	\$93.25 /TON	\$39,817.75
UNDERRUN ITEM			-\$10,086.00
24" R. C. Pipe Class III	-82.00 LF	\$123.00 /LF	-\$10.086.00

	CHANGE ORDER ACTIONS							
CHANGE ORDER NO.	(+) Overrun (-) Underrun Amount (\$)	%	Appropriated Amount (\$)	%	Supplemental Agreement Amount(\$)	%		
1	\$12,400.00	0.10%	\$12,400.00	0.10%	\$12,400.00	0.10%		
2	\$0.00	0.00%	\$0.00	0.00%	\$0.00	0.00%		
3	\$36,731.75	0.29%	\$36,731.75	0.29%	\$36,731.75	0.29%		
TOTAL	\$49,131.75	0.39%	\$49,131.75	0.39%	\$49,131.75	0.39%		

Project	STP-214B(111)PM			CO APPROVAL:	Oct. 26, 2023	AGENDA ITEM	
Number:				Contract ID:	210247	180D	
Contractor :	SAC SERVICES, INC. SAC SERVICES, INC			Job Piece No.:	31257(04)	100D	
				Highway No.:	SH-3	37	
Designer:	OKLA. DEPT. OF TRA	NSPORTATION		Div. / County.:	03 / CLEVELAND		
Description:	BRIDGE AND APPROA MOORE. PROJECT LE	ACHES SH-37: OVER U NGTH = 0.029 MILE	NNAM	ED CREEK, 0.4 I	MILES WEST OF I-3	5 IN	
Contract Amount:	\$1,166,689.42	\$1,166,689.42 Funds Available: \$1,167,906.22 Funds Paid(%):					
Change Order	6	Original Time Used:		110%	Revised Time Used:	100%	

Change Order No. 6 approves an additional appropriation in the amount of \$1,216.80.

Site Requirement: This change provides payment for the final estimate due to an administrative error made on Change Order No. 5, the original final quantity change order, which requires compensation for additional quantities of the removable payment marking tape pay item.

OVERRUN ITEM \$1,216.80

Removable Pavement Marking Tape (4" Wide) 468.00 LF \$2.60 /LF \$1,216.80

	CHANGE ORDER ACTIONS							
CHANGE ORDER NO.	(+) Overrun (-) Underrun Amount (S)	%	Appropriated Amount (\$)	%	Supplemental Agreement Amount(\$)	0/0		
1	\$0.00	0.00%	\$0.00	0.00%	\$0.00	0.00%		
2	-\$41,316.00	-3.54%	\$0.00	0.00%	\$0.00	0.00%		
3	\$0.00	0.00%	\$0.00	0.00%	\$0.00	0.00%		
4	\$0.00	0.00%	\$0.00	0.00%	\$0.00	0.00%		
5	-\$10,588.33	-0.91%	\$0.00	0.00%	\$0.00	0.00%		
6	\$1,216.80	0.10%	\$1,216.80	0.10%	\$0.00	0.00%		
TOTAL	-\$50,687.53	-4.34%	\$1,216.80	0.10%	\$0.00	0.00%		

Project	STPG-214B(146)AG			CO APPROVAL:	Oct. 26, 2023	AGENDA ITEM
Number:				Contract ID:	230223	180E
Contractor :	TRANS-TEL CENTRAL, LLC		Job Piece No.:	36151(04)	TOOL	
				Highway No.:	CITY STREET	
Designer:	CITY OF NORMAN			Div. / County.:	03 / CLEVELAND	
Description:	AVENUE NW): FROM	TRAFFIC SIGNALS (FIBER OPTIC INTERCONNECT UPGRADE) CITY STREET (36TH AVENUE NW): FROM ROBINSON STREET, EXTEND NORTH IN NORMAN. PROJECT LENGTH = 0.00 MILES				
Contract Amount:	\$499,588.27	Funds Available:		\$527,461.14	Funds Paid(%):	0%
Change Order	1	Original Time Used:		0%	Revised Time Used:	0%

Change Order No. 1 approves a supplemental agreement and an additional appropriation in the amount of \$27,872.87.

Site Requirement: This change provides payment for the additional work required to replace portions of the existing fiber optic equipment due to them no longer functioning.

NEW ITEM \$27,872.87

Fiber Optic & Communication Equip.  $1.00\,LS$ \$27,872.87 /LS \$27,872.87 **CHANGE ORDER ACTIONS** CHANGE Supplemental (+) Overrun ORDER (-) Underrun Appropriated NO. Amount (\$) **%** Amount (\$) % Amount(\$) % 5.58% 5.58% 5.58% \$27,872.87 \$27,872.87 \$27,872.87 1

\$27,872.87

5.58%

\$27,872.87

5.58%

TOTAL

\$27,872.87

5.58%

Project	NHPP-017N(291)3P			CO APPROVAL:	Nov. 06, 2023	AGENDA ITEM
Number:				Contract ID:	230086	180F
Contractor :	OVERLAND CORPORATION J		Job Piece No.:	34346(04)	1001	
				Highway No.:	SH-03	
Designer:	OKLA. DEPT. OF TRA	OKLA. DEPT. OF TRANSPORTATION			03 / COAL	
Description:	`	RESURFACE (ASPHALT) SH-03: FROM THE PONTOTOC COUNTY LINE, EXTEND SOUTHEAST NEAR TUPELO. PROJECT LENGTH = 7.30 MILES				
Contract Amount:	\$2,143,807.80 Funds Available:			2,158,713.94	Funds Paid(%):	96%
Change Order	1	Original Time Used:		77%	Revised Time Used:	77%

Change Order No. 1 approves an additional appropriation in the amount of \$14,906.14.

Site Requirement: This change provides payment for the pavement smoothness incentive earned by the contractor for exceptionally smooth asphalt pavement as defined in the contract.

 NEW ITEM
 \$14,906.14

 Pavement / Bridge Smoothness Adjustment
 14,906.14 EA
 \$1.00 /EA
 \$14,906.14

	CHANGE ORDER ACTIONS							
CHANGE ORDER NO.	(+) Overrun (-) Underrun Amount (\$)	%	Appropriated Amount (\$)	%	Supplemental Agreement Amount(\$)	%		
1	\$14,906.14	0.70%	\$14,906.14	0.70%	\$0.00	0.00%		
TOTAL	TOTAL \$14,906.14 0.70% \$14,906.14 0.70% \$0.00 0.00%							

Project	SBR-216B(113)SB			CO APPROVAL:	Nov. 03, 2023	AGENDA ITEM
Number:				Contract ID:	230111	180G
Contractor :	K & R BUILDERS, INC.		Job Piece No.:	35179(04)	1000	
				Highway No.:	SH-3	36
Designer:	MKEC ENGINEERING CONSULTANTS			Div. / County.:	07 / COMANCHE	
Description:	CREEK, 3.6 MILES AN	BRIDGE REHABILITATION SH-36: OVER PERSIMMON CREEK AND EAST PERSIMMON CREEK, 3.6 MILES AND 4.2 MILES NORTHEAST OF THE TILLMAN COUNTY LINE NEAR CHATTANOOGA. PROJECT LENGTH = 0.000 MILE				
Contract Amount:	\$2,046,424.49	\$2,046,424.49 Funds Available: \$2,077,861.72 Funds Paid(%):				33%
Change Order	1	Original Time Used:		31%	Revised Time Used:	31%

Change Order No. 1 approves a supplemental agreement and an additional appropriation in the amount of \$31,437.23.

Site Requirement: This change provides payment for the additional work required to replace the bearing angles and anchor bolts due to various unforeseen site conditions experienced by the contractor during the bridge repairs; and for the additional work required to remove trees and other vegetation throughout the project due to conflicts with the proposed fence installation.

NEW ITEMS			\$31,437.23
Selective Clearing	1.00 LS	\$14,621.39 /LS	\$14,621.39
Const. Misc. (Bearing Angle & Anchor Bolt Replacement)	16.00 EA	\$1,050.99 /EA	\$16,815.84

	CHANGE ORDER ACTIONS							
CHANGE ORDER NO.	(+) Overrun (-) Underrun Amount (\$)	%	Appropriated Amount (\$)	%	Supplemental Agreement Amount(\$)	%		
1	\$31,437.23	1.54%	\$31,437.23	1.54%	\$31,437.23	1.54%		
TOTAL	TOTAL \$31,437.23 1.54% \$31,437.23 1.54% \$31,437.23 1.54%							

Project	STP-216F(107)3B			CO APPROVAL:	Oct. 23, 2023	AGENDA ITEM
Number:				Contract ID:	220286	180H
Contractor:	B & B CONSTRUCTION SERVICE J.T., INC.		Job Piece No.:	36013(04)	10011	
				Highway No.:	US-62 / US-277	
Designer:	OKLA. DEPT. OF TRA	OKLA. DEPT. OF TRANSPORTATION			07 / COMANCHE	
Description:	WEST OF I-44 IN LAW	US-62/US-277: US-62, O /TON. US-277, OVER E AR ELGIN. PROJECT LI	ACHE CREEK 1.2			
Contract Amount:	\$877,816.28	Funds Available:		\$922,686.35	Funds Paid(%):	89%
Change Order	4	Original Time Used:		107%	Revised Time Used:	107%

Change Order No. 4 approves an additional appropriation in the amount of \$1,184.87.

Site Requirement: This change provides payment for the final estimate due to an administrative error made on Change Order No. 3, the original final quantity change order, which requires compensation for additional quantities of the corrosion inhibitor pay item.

 OVERRUN ITEM
 \$1,184.87

 Corrosion Inhibitor (Surface Applied)
 25.21 SY
 \$47.00 /SY
 \$1,184.87

CHANGE ORDER ACTIONS								
CHANGE ORDER NO.	(+) Overrun (-) Underrun Amount (\$)	%	Appropriated Amount (\$)	%	Supplemental Agreement Amount(\$)	%		
1	\$28,956.20	3.30%	\$28,956.20	3.30%	\$28,956.20	3.30%		
2	\$14,729.00	1.68%	\$14,729.00	1.68%	\$14,729.00	1.68%		
3	-\$100,775.80	-11.48%	\$0.00	0.00%	\$0.00	0.00%		
4	\$1,184.87	0.13%	\$1,184.87	0.13%	\$0.00	0.00%		
TOTAL	-\$55 905 73	6 370/-	\$44 870 07	5 11%	\$43,685,20	4 98%		

Project	SSR-218C(101)SR	SSR-218C(101)SR		CO APPROVAL:	Oct. 17, 2023	AGENDA ITEM
Number:				Contract ID:	220014	180I
Contractor :	APAC-CENTRAL, INC.		Job Piece No.:	34296(04)	1001	
	I			Highway No.:	SH-10	
Designer:	OKLA. DEPT. OF TRA	OKLA. DEPT. OF TRANSPORTATION			08 / CRAIG	
Description:	· ·	RESURFACE (ASPHALT) SH-10: FROM 13.7 MILES WEST OF THE SH-2 JUNCTION, EXTEND WEST NEAR WELCH. PROJECT LENGTH = 4.98 MILES				
Contract Amount:	\$1,415,000.00 Funds Available:			1,430,580.52	Funds Paid(%):	86%
Change Order	1	Original Time Used:		50%	Revised Time Used:	50%

Change Order No. 1 approves an additional appropriation in the amount of \$15,580.52.

Site Requirement: This change provides payment for the pavement smoothness incentive earned by the contractor for exceptionally smooth asphalt pavement as defined in the contract.

 NEW ITEM
 \$15,580.52

 Pavement / Bridge Smoothness Adjustment
 1.00 LS
 \$15,580.52 /LS
 \$15,580.52

	CHANGE ORDER ACTIONS						
CHANGE ORDER NO.	(+) Overrun (-) Underrun Amount (\$)	%	Appropriated Amount (\$)	%	Supplemental Agreement Amount(\$)	°⁄ <sub>0</sub>	
1	\$15,580.52	1.10%	\$15,580.52	1.10%	\$0.00	0.00%	
TOTAL	TOTAL \$15,580.52 1.10% \$15,580.52 1.10% \$0.00 0.00%						

Project	STP-219D(109)CI			CO APPROVAL:	Nov. 01, 2023	AGENDA ITEM	
Number:				Contract ID:	230189	180J	
Contractor :			Job Piece No.:	30473(04)	1003		
	ENGINEERING, INC			Highway No.:	COUNTY ROAD		
Designer:	GUY ENGINEERING SERVICES, INC.			Div. / County.:	08 / CREEK		
Description:		BRIDGE AND APPROACHES COUNTY ROAD (WEST 73RD STREET): OVER LITTLE SALT CREEK, 0.1 MILES EAST OF THE SH-48 JUNCTION NEAR MANNFORD. PROJECT LENGTH = 0.147 MILES					
Contract Amount:	\$1,264,726.00	\$1,264,726.00 Funds Available: \$1,325,196.00 Funds Paid(%):				0%	
Change Order	1	Original Time Used:		0%	Revised Time Used:	0%	

Change Order No. 1 approves an additional appropriation in the amount of \$60,470.00.

Engineering: This change provides payment for the overrun of the select backfill and rock filled retaining wall pay items required to construct the MSE walls as specified due to an underestimation of the contract amount. This change extends the contract time twenty-eight days to complete this additional work.

OVERRUN ITEMS			\$60,470.00
Select Backfill	674.00 CY	\$55.00 /CY	\$37,070.00
Rock Filled Retaining Wall	52.00 SY	\$450.00 /SY	\$23,400.00

	CHANGE ORDER ACTIONS							
CHANGE ORDER NO.	(+) Overrun (-) Underrun Amount (S)	%	Appropriated Amount (\$)	%	Supplemental Agreement Amount(\$)	%		
1	\$60,470.00	4.78%	\$60,470.00	4.78%	\$0.00	0.00%		
TOTAL	TOTAL \$60,470.00 4.78% \$60,470.00 4.78% \$0.00 0.00%							

Project	TAP-236D(095)TP			CO APPROVAL:	Nov. 01, 2023	AGENDA ITEM
Number:				Contract ID:	220026	180K
Contractor :	TOM HUDSON PAVING, INC.			Job Piece No.:	34109(04)	1001
				Highway No.:	CITY STI	REETS
Designer:	PARKHILL	PARKHILL			04 / KAY	
Description:		VEMENTS (SIDEWALK HUNGA DRIVE AND EA				
Contract Amount:	\$163,803.25	Funds Available:	;	\$234,885.18	Funds Paid(%):	84%
Change Order	3	Original Time Used:		93%	Revised Time Used:	93%

Change Order No. 3 approves a supplemental agreement and an additional appropriation in the amount of \$8,799.93.

Site Requirement: This change provides payment for the additional work required to install Flexamat erosion control sheets at the outlet of a parking lot due to erosion concerns.

NEW ITEM \$8,799.93

 $1.00\,LS$ 

\$8,799.93 /LS

\$8,799.93

Construction Miscellaneous (Flexamat)

	CHANGE ORDER ACTIONS							
CHANGE ORDER NO.	(+) Overrun (-) Underrun Amount (\$)	%	Appropriated Amount (\$)	%	Supplemental Agreement Amount(\$)	%		
1	\$6,768.61	4.13%	\$6,768.61	4.13%	\$6,768.61	4.13%		
2	\$55,513.39	33.89%	\$55,513.39	33.89%	\$0.00	0.00%		
3	\$8,799.93	5.37%	\$8,799.93	5.37%	\$8,799.93	5.37%		
ТОТАІ	¢71 091 03	42 200/	\$71 081 93	43 30%	\$15 568 54	9.50%		

Project	STP-249C(079)CI			CO APPROVAL:	Nov. 03, 2023	AGENDA ITEM
Number:				Contract ID:	230060	180L
Contractor :				Job Piece No.:	28555(04)	100L
	ENGINEERING, INC			Highway No.:	COUNTY ROAD	
Designer:	GUY ENGINEERING SERVICES INC.			Div. / County.:	08 / MAYES	
Description:	TRIBUTARY TO WICK	ACHES COUNTY ROAI LIFFE CREEK, 0.5 MI VINAW. PROJECT LEN	LÈS AN	D 1.9 MILES EA		D
Contract Amount:	\$2,644,621.50	Funds Available:	\$:	2,644,621.50	Funds Paid(%):	0%
Change Order	1	Original Time Used:		0%	Revised Time Used:	0%

Change Order No. 1 approves a supplemental agreement resulting in an underrun to the contract in the amount of \$10,213.52.

Scope: This change provides for the value engineering proposal submitted by the contractor to utilize the Fast Cast Bridge system in lieu of the more conventional precast construction method specified in the contract. This change will provide an equivalent finished product while resulting in an estimated cost savings to the contract in the amount of \$10,213.52.

NEW ITEMS			\$1,650,213.51
Construction Miscellaneous (Value Engineering Proposal)	1.00 LS	\$10,213.51 /LS	\$10,213.51
Construction Miscellaneous (Bridge A Construction)	1.00 LS	\$1,090,387.31 /LS	\$1,090,387.31
Construction Miscellaneous (Bridge B Construction)	1.00 LS	\$549,612.69 /LS	\$549,612.69
OVERRUN ITEMS			\$12,800.92
Superpave, Type S3 (PG 64-22 OK)	28.32 TON	\$125.00 /TON	\$3,540.13
Superpave, Type S4 (PG 64-22 OK)	14.16 TON	\$154.00 /TON	\$2,180.79
Beam Guardrail W-Beam Single	59.00 LF	\$120.00 /LF	\$7,080.00
UNDERRUN ITEMS			-\$1,673,227.94
Subgrade, Method B	-213.33 SY	\$4.25 /SY	-\$906.65
Separator Fabric	-213.33 SY	\$3.00 /SY	-\$639.99
Superpave, Type S3 (PG 64-22 OK)	-47.79 TON	\$113.00 /TON	-\$5,400.27
Superpave, Type S4 (PG 64-22 OK)	-23.89 TON	\$144.00 /TON	-\$3,440.59
Concrete Rail (TR4)	-281.00 LF	\$112.00 /LF	-\$31,472.00
Precast Arch Culvert	-35.00 LF	\$30,500.00 /LF	-\$1,067,500.00
Aggregate Base Type A	-20.74 CY	\$47.50 /CY	-\$985.15
Subgrade, Method B	-124.44 SY	\$4.25 /SY	-\$528.87
Separator Fabric	-124.44 SY	\$3.00 /SY	-\$373.32
Dowel Jointed P. C. C. Pavt. (Placement)	-266.00 SY	\$40.00 /SY	-\$10,640.00
P. C. Concrete for Pavement	-45.00 CY	\$250.00 /CY	-\$11,250.00
Concrete Rail (TR4)	-171.00 LF	\$112.00 /LF	-\$19,152.00
Precast Arch Culvert	-31.00 LF	\$16,750.00 /LF	-\$519,250.00
Aggregate Base Type A	-35.56 CY	\$47.50 /CY	-\$1,689.10

	CHANGE ORDER ACTIONS							
CHANGE ORDER NO.	(+) Overrun (-) Underrun Amount (\$)	%	Appropriated Amount (\$)	%	Supplemental Agreement Amount(\$)	%		
1	-\$10,213.52	-0.39%	\$0.00	0.00%	\$0.00	0.00%		
TOTAL								

Project	SBR-3500(123)SB			CO APPROVAL:	Oct. 24, 2023	AGENDA ITEM
Number:				Contract ID:	220293	180M
Contractor :	MCGILL RESTORATION			Job Piece No.:	33888(04)	1001
				Highway No.:	I-35	5
Designer:	CP&Y	CP&Y			07 / MURRAY	
<b>Description:</b>	BRIDGE REHABILITA	TION I-35: OVER US-7	7, 1.6 M	ILES NORTH OI	THE CARTER CO	UNTY
	LINE NEAR TURNER	FALLS PARK. PROJEC	T LENG	STH = 0.00 MILE		
Contract Amount:	\$1,471,189.42	Funds Available:	\$	1,531,352.30	Funds Paid(%):	73%
Change Order	3	Original Time Used:		163%	Revised Time Used:	134%

Change Order No. 3 approves a supplemental agreement resulting in an underrun to the contract in the amount of \$97,963.61.

Site Requirement: This change provides for the unrecoverable expenses and lost overhead incurred by the contractor due to the significant underrun of the asphalt surfacing pay items. This change documents the underrun of the asphalt surfacing pay items due to less material being needed to provide a smooth transition with the existing payement than estimated.

NEW ITEMS			\$10,884.59
Superpave, Type S4 (PG 76-28 OK) (Lost Overhead)	429.40 TON	\$18.65 /TON	\$8,008.31
Superpave, Type S4 (PG 64-22 OK) (Lost Overhead)	156.66 TON	\$18.36 /TON	\$2,876.28
UNDERRUN ITEMS			-\$108,848.20
Superpave, Type S4 (PG 76-28 OK)	-429.40 TON	\$186.52 /TON	-\$80,091.69
Superpave, Type S4 (PG 64-22 OK)	-156.66 TON	\$183.56 /TON	-\$28,756.51

	CHANGE ORDER ACTIONS							
CHANGE ORDER NO.	(+) Overrun (-) Underrun Amount (\$)	%	Appropriated Amount (\$)	%	Supplemental Agreement Amount(S)	%		
1	\$60,162.88	4.09%	\$60,162.88	4.09%	\$60,162.88	4.09%		
2	\$0.00	0.00%	\$0.00	0.00%	\$0.00	0.00%		
3	-\$97,963.61	-6.66%	\$0.00	0.00%	\$0.00	0.00%		
TOTAL	-\$37,800.73	-2.57%	\$60,162.88	4.09%	\$60,162.88	4.09%		

Project	NHPPI-3500-(120)PM			CO APPROVAL:	Oct. 16, 2023	AGENDA ITEM
Number:					220134	180N
Contractor :	HASKELL LEMON CONSTRUCTION CO.			Job Piece No.:	20330(04)	10011
				Highway No.:	I-35	5
Designer:	OKLA. DEPT. OF TRA	OKLA. DEPT. OF TRANSPORTATION			04 / OKLAHOMA	
Description:	`	LT) I-35: FROM 0.23 MI MA CITY. PROJECT LEN			TH STREET, EXTENI	)
Contract Amount:	\$4,917,823.50	Funds Available:	\$	4,972,658.90	Funds Paid(%):	98%
Change Order	4	Original Time Used:		55%	Revised Time Used:	55%

Change Order No. 4 approves an additional appropriation in the amount of \$14,901.00.

Site Requirement: This change provides payment for the additional expense incurred by the contractor due to the increase of the asphalt binder price index as provided for in the contract.

 NEW ITEM
 \$14,901.00

 Asphalt Binder Price Adjustment
 1.00 LS
 \$14,901.00 /LS
 \$14,901.00

	CHANGE ORDER ACTIONS							
CHANGE ORDER NO.	(+) Overrun (-) Underrun Amount (\$)	%	Appropriated Amount (\$)	%	Supplemental Agreement Amount(\$)	0/0		
1	\$37,454.15	0.76%	\$37,454.15	0.76%	\$37,454.15	0.76%		
2	\$2,480.25	0.05%	\$2,480.25	0.05%	\$0.00	0.00%		
3	-\$161,046.90	-3.27%	\$0.00	0.00%	\$0.00	0.00%		
4	\$14,901.00	0.30%	\$14,901.00	0.30%	\$0.00	0.00%		
TOTAL	-\$106,211.50	-2.16%	\$54,835.40	1.12%	\$37,454.15	0.76%		

Project	NHPP-024N(016)PM			CO APPROVAL:	Oct. 27, 2023	AGENDA ITEM	
Number:				Contract ID:	220349	180O	
Contractor:	HASKELL LEMON CONSTRUCTION CO.			Job Piece No.:	34987(04)	1000	
				Highway No.:	US-7	7	
Designer:	OKLA. DEPT. OF TRANSPORTATION			Div. / County.:	04 / OKLAHOMA		
<b>Description:</b>	`	LT) US-77: FROM 0.62 I AY THEN EAST ON 2N			· · · · · · · · · · · · · · · · · · ·		
Contract Amount:	\$8,599,958.00	\$8,599,958.00 Funds Available: \$8,657,238.67 Funds Paid(%): 97%					
Change Order	2	Original Time Used:		73%	Revised Time Used:	73%	

Change Order No. 2 approves a supplemental agreement and an additional appropriation in the amount of \$49,562.33.

Site Requirement: This change provides payment for the overrun of the diamond grinding pay item required to grind the entire intersection of 2nd Street and Bryant Avenue due to a request made by the Department. This change imposes a unit price reduction for that portion of the diamond grinding pay item in excess of 125% of the contract amount due to the significant overrun of this major item. This change documents the underrun of the loop detector wire pay item due to revisions made by the City of Edmond.

NEW ITEM			-\$16,835.18
Const. Misc. (Unit Price Reduction) (Diamond Grinding)	11,223.45 SY	-\$1.50 /SY	-\$16,835.18
OVERRUN ITEM			\$377,953.50
Diamond Grinding Concrete Pavement	12,598.45 SY	\$30.00 /SY	\$377,953.50
UNDERRUN ITEM			-\$311,556.00
Loop Detector Wire	-25,963.00 LF	\$12.00 /LF	-\$311,556.00

	CHANGE ORDER ACTIONS										
CHANGE ORDER NO.	(+) Overrun (-) Underrun Amount (\$)	%	Appropriated Amount (\$)	%	Supplemental Agreement Amount(\$)	%					
NO.	Amount (3)	70	Amount (3)	/0	Amount(5)	/0					
1	\$7,718.34	0.09%	\$7,718.34	0.09%	\$7,718.34	0.09%					
2	\$49,562.33	0.58%	\$49,562.33	0.58%	\$0.00	0.00%					
TOTAL	\$57,280.67	0.67%	\$57,280.67	0.67%	\$7,718.34	0.09%					

Project	STP-259B(065)PM			CO APPROVAL:	Oct. 31, 2023	AGENDA ITEM
Number:				Contract ID:	220140	180P
Contractor :	WYATT CONTRACTING, INC.			Job Piece No.:	29691(04)	1001
				Highway No.:	SH-1	.8
Designer:	OKLA. DEPT. OF TRANSPORTATION			Div. / County.:	08 / PAWNEE	
Description:		ACHES SH-18: OVER C VNEE. PROJECT LENG			S NORTH OF THE S	H-15
Contract Amount:	\$1,845,588.80	Funds Available:	\$	1,845,588.80	Funds Paid(%):	90%
Change Order	1	Original Time Used:		134%	Revised Time Used:	134%

Change Order No. 1 approves a supplemental agreement resulting in an underrun to the contract in the amount of \$76,596.46.

Site Requirement: This change provides for the riprap pay item required to place riprap near all four wingwalls of Bridge A due to erosion concerns; for the utilization of the painted traffic stripe pay item required to delineate the temporary detour in lieu of multi-polymer stripe as planned due to the short duration it was needed; and for the unrecoverable expenses and lost overhead incurred by the contractor due to the significant underrun of the unclassified borrow pay item caused by an adjustment to the construction phasing. This change extends the contract time forty days (thirty-five days due to plan measurements for Structure No. 2 conflicting with field measurements which delayed critical path work, and five days due to additional work caused by quantity errors in the mainline typical section).

NEW ITEMS			\$18,202.25
Type I Plain Riprap	112.25 TON	\$68.11 /TON	\$7,645.35
Unclassified Borrow (Lost Overhead)	9,533.19 CY	\$0.90 /CY	\$8,579.87
Traffic Stripe (Paint)(4" Wide)	1,997.00 LF	\$0.99 /LF	\$1,977.03
UNDERRUN ITEMS			-\$94,798.71
Unclassified Borrow	-9,533.19 CY	\$9.00 /CY	-\$85,798.71
Traffic Stripe (Multi-Poly.)(4" Wide)	-1,800.00 LF	\$5.00 /LF	-\$9,000.00

	CHANGE ORDER ACTIONS										
CHANGE         (+) Overrun         Supplemental           ORDER         (-) Underrun         Appropriated         Agreement           NO.         Amount (S)         %         Amount (S)         %											
1	-\$76,596.46	-4.15%	\$0.00	0.00%	\$0.00	0.00%					
TOTAL	-\$76,596.46	-4.15%	\$0.00	0.00%	\$0.00	0.00%					

Project	SSR-261C(113)SR			CO APPROVAL:	Oct. 23, 2023	AGENDA ITEM
Number:				Contract ID:	230185	180Q
Contractor :	ROBINSON CONSTRUCTION, LLC			Job Piece No.:	36018(04)	1000
				Highway No.:	SH-3	1
Designer:	OKLA. DEPT. OF TRANSPORTATION			Div. / County.:	02 / PITTS	BURG
Description:	`	LT) SH-31: FROM 0.3 M INTON. PROJECT LEN			I-71 JUNCTION,	
Contract Amount:	\$479,231.15	Funds Available:	9	\$479,231.15	Funds Paid(%):	0%
Change Order	1	Original Time Used:		0%	Revised Time Used:	0%

Change Order No. 1 approves a supplemental agreement resulting in an underrun to the contract in the amount of \$445.00.

Scope: This change provides payment for the utilization of regular tack coat emulsion in lieu of trackless tack as specified due to concerns it would bleed through the thin layer of S4 asphalt.

NEW ITEM			\$9,523.00
Tack Coat	$1{,}780.00\mathrm{GAL}$	\$5.35 /GAL	\$9,523.00
UNDERRUN ITEM			-\$9,968.00
NT Tack Material	-1,780.00 GAL	\$5.60 /GAL	-\$9,968.00

	CHANGE ORDER ACTIONS									
CHANGE ORDER NO.	(+) Overrun (-) Underrun Amount (S)	%	Appropriated Amount (S)	%	Supplemental Agreement Amount(\$)	%				
1	-\$445.00	-0.09%	\$0.00	0.00%	\$0.00	0.00%				
2	\$0.00	0.00%	\$0.00	0.00%	\$0.00	0.00%				
TOTAL	-\$445.00	-0.09%	\$0.00	0.00%	\$0.00	0.00%				

Project	SSR-261C(113)SR			CO APPROVAL:	Oct. 18, 2023	AGENDA ITEM
Number:				Contract ID:	230185	180R
Contractor :	ROBINSON CONSTRUCTION, LLC			Job Piece No.:	36018(04)	1001
				Highway No.:	SH-3	31
Designer:	OKLA. DEPT. OF TRANSPORTATION			Div. / County.:	02 / PITTS	SBURG
Description:	`	LT) SH-31: FROM 0.3 M INTON. PROJECT LEN			I-71 JUNCTION,	
Contract Amount:	\$479,231.15	Funds Available:		\$479,231.15	Funds Paid(%):	0%
Change Order	2	Original Time Used:		0%	Revised Time Used:	0%

Change Order No. 2 approves a supplemental agreement resulting in no additional cost to the contract.

Site Requirement: This change provides for the utilization of S4(76-28) asphalt material in lieu of S4(70-28) as originally planned due to a request made by the contractor to utilize the better mix that they are already producing for another project at the same cost.

NEW ITEM			\$329,175.00
Superpave, Type S4 (PG 76-28 OK)	1,995.00 TON	\$165.00 /TON	\$329,175.00
UNDERRUN ITEM			-\$329,175.00
Superpave, Type S4 (PG 70-28 OK)	-1,995.00 TON	\$165.00 /TON	-\$329,175.00

	CHANGE ORDER ACTIONS									
CHANGE ORDER NO.	(+) Overrun (-) Underrun Amount (S)	%	Appropriated Amount (\$)	%	Supplemental Agreement Amount(\$)	°/ <sub>0</sub>				
1	-\$445.00	-0.09%	\$0.00	0.00%	\$0.00	0.00%				
2	\$0.00	0.00%	\$0.00	0.00%	\$0.00	0.00%				
TOTAL	-\$445.00	-0.09%	\$0.00	0.00%	\$0.00	0.00%				

Project	STP-265C(023)PM			CO APPROVAL:	Oct. 25, 2023	AGENDA ITEM
Number:				Contract ID:	230177	180S
Contractor :	CASWELL CONTRACTING, INC.			Job Piece No.:	29530(04)	1005
				Highway No.:	SH-1	52
Designer:	OLSSON ASSOCIATES			Div. / County.:	05 / ROGER MILLS	
Description:		FACE, AND BRIDGE SI /ATER. PROJECT LENG			AS STATE LINE, EX	ΓEND
Contract Amount:	\$12,124,833.35	Funds Available:	\$1	12,152,553.35	Funds Paid(%):	2%
Change Order	1	Original Time Used:		6%	Revised Time Used:	6%

Change Order No. 1 approves a supplemental agreement and an additional appropriation in the amount of \$27,720.00.

Site Requirement: This change provides payment for the construction zone impact attenuator pay item required to provide protection to the traveling public against the blunt end of the portable barrier wall in lieu of truck mounted attenuators as originally planned due to insufficient width.

 NEW ITEM
 \$27,720.00

 Const. Zone Impact Atten.
 840.00 SD
 \$33.00 /SD
 \$27,720.00

	CHANGE ORDER ACTIONS								
CHANGE ORDER NO.	(+) Overrun (-) Underrun Amount (\$)	%	Appropriated Amount (\$)	%	Supplemental Agreement Amount(\$)	%			
1	\$27,720.00	0.23%	\$27,720.00	0.23%	\$27,720.00	0.23%			
TOTAL	\$27,720.00	0.23%	\$27,720.00	0.23%	\$27,720.00	0.23%			

Project	STP-268C(095)CI			CO APPROVAL:	Nov. 02, 2023	AGENDA ITEM		
Number:				Contract ID:	220354	180T		
Contractor :	PARADIGM CONSTRU	JCTION &	Job Piece No.:	33498(04)	1001			
	ENGINEERING, INC			Highway No.:	COUNTY	ROAD		
Designer:	CED #8			Div. / County.:	01 / SEQUOYAH			
Description:		GRADE, DRAIN, SURFACE, AND BRIDGE COUNTY ROAD (NS-467/CENTRAL HIGH ROAD): FROM 1.1 MILES NORTH OF I-40, EXTEND NORTH NEAR SALLISAW. PROJECT LENGTH = 0.850 MILE						
Contract Amount:	\$1,884,169.93	\$1,884,169.93 Funds Available: \$1,950,844.22 Funds Paid(%): 93%						
Change Order	3	Original Time Used:		93%	Revised Time Used:	93%		

Change Order No. 3 approves a supplemental agreement resulting in an underrun to the contract in the amount of \$2.72.

Scope: This change provides for receiving 48-inch high-density polyethylene pipe into Sequoyah County warehouse stock due to a request made by the County Commissioner to take possession of the removed existing pipe in lieu of the contractor as specified; and for the additional work required to extend the newly installed side drain located at Station 54+28 Rt. by 10-feet due to a request made by the property owner to match the same length as the existing pipe. This change documents the underrun of the solid slab sodding pay item due to an overestimation of the contract amount. Funding for the warehouse stock pay item will be non-participating in nature.

NEW ITEM			\$2,836.58
Construction Miscellaneous (Extend Side Drain)	1.00 LS	\$2,836.58 /LS	\$2,836.58
NEW ITEM (NON-PARTICIPATING)			\$15,459.20
48" HDPE Pipe (Warehouse Stock)	160.00 LF	\$96.62 /LF	\$15,459.20
UNDERRUN ITEM			-\$18,298.50
Solid Slab Sodding	-6,654.00 SY	\$2.75 /SY	-\$18,298.50

	CHANGE ORDER ACTIONS									
CHANGE ORDER NO.	(+) Overrun (-) Underrun Amount (S)	%	Appropriated Amount (\$)	%	Supplemental Agreement Amount(\$)	%				
1	\$57,208.05	3.04%	\$57,208.05	3.04%	\$19,703.55	1.05%				
2	\$9,466.24	0.50%	\$9,466.24	0.50%	\$9,466.24	0.50%				
3	-\$2.72	0.00%	\$0.00	0.00%	\$0.00	0.00%				
TOTAL	\$66,671.57	3.54%	\$66,674.29	3.54%	\$29,169.79	1.55%				

Project	STP-175C(093)PM			CO APPROVAL:	Nov. 03, 2023	AGENDA ITEM	
Number:				Contract ID:	230194	180U	
Contractor :	CASWELL CONTRACTING, INC.			Job Piece No.:	24352(10)	1000	
		Highway No.: SH-152					
Designer:	MKEC ENGINEERING	MKEC ENGINEERING CONSULTANTS  Div./County.: 05/WASHITA					
<b>Description:</b>	WIDEN, RESURFACE,	AND BRIDGE SH-152:	FROM	SH-44, EXTEND	WEST NEAR BURN	NS	
	FLAT. PROJECT LENG	STH = 4.808 MILES					
Contract Amount:	\$9,504,892.64	Funds Available: \$9,537,836.57 Funds Paid(%): 18%					
Change Order	1	Original Time Used:		32%	Revised Time Used:	32%	

Change Order No. 1 approves a supplemental agreement and an additional appropriation in the amount of \$32,943.93.

Engineering: This change provides payment for the pavement marking removal pay item required to remove the existing striping due to this work being omitted from the plans; and for a rejected truck-load of concrete due to the inspector inadvertently hitting a switch that added forty gallons of water to the mix.

NEW ITEMS			\$32,943.93
Pavement Mrkng. Removal (Traf. Strp)	80,000.00 LF	\$0.39 /LF	\$31,200.00
Construction Miscellaneous (Damaged Concrete Mix)	1.00 LS	\$1,743.93 /LS	\$1,743.93

	CHANGE ORDER ACTIONS								
CHANGE ORDER NO.	(+) Overrun (-) Underrun Amount (S)	%	Appropriated Amount (S)	%	Supplemental Agreement Amount(\$)	%			
1	\$32,943.93	0.35%	\$32,943.93	0.35%	\$32,943.93	0.35%			
TOTAL	\$32,943.93	0.35%	\$32,943.93	0.35%	\$32,943.93	0.35%			

#### Change Orders with Cumulative Total Greater than \$75,000

#### **DECEMBER 04, 2023 Commission Meeting**

181B         BRYAN           181C         BRYAN           181D         CANADIAN           181E         CARTER           181F         CIMARRON           181G         CUSTER           181H         GARVIN           181I         GARVIN           181J         LOVE           181K         MAJOR           181L         OKFUSKEE           181M         OKLAHOMA           181N         PONTOTOC           181P         ROGERS           181Q         TULSA           181R         TULSA			_			
181B         BRYAN           181C         BRYAN           181D         CANADIAN           181E         CARTER           181F         CIMARRON           181G         CUSTER           181H         GARVIN           181I         GARVIN           181J         LOVE           181K         MAJOR           181L         OKFUSKEE           181M         OKLAHOMA           181N         PONTOTOC           181P         ROGERS           181Q         TULSA           181R         TULSA	PROJECT NUMBER	FED OVER	CONTRACT	JPN	CHANGE ORDER	UNDER/ OVER RUN
181C         BRYAN           181D         CANADIAN           181E         CARTER           181F         CIMARRON           181G         CUSTER           181H         GARVIN           181I         GARVIN           181J         LOVE           181K         MAJOR           181L         OKFUSKEE           181M         OKLAHOMA           181N         PONTOTOC           181O         PONTOTOC           181P         ROGERS           181R         TULSA           181R         TULSA	BSAP-207N(012)FM / BSAP-207C(102)FM / SSP-013N(182)PM		200340	2590917	013	\$13,827.28
181D         CANADIAN           181E         CARTER           181F         CIMARRON           181G         CUSTER           181H         GARVIN           181I         GARVIN           181J         LOVE           181K         MAJOR           181L         OKFUSKEE           181M         OKLAHOMA           181N         PONTOTOC           181O         PONTOTOC           181P         ROGERS           181R         TULSA           181R         TULSA	NHPP-207N(085)FP		190145	3185504	018	\$2,338,830.00
181E         CARTER           181F         CIMARRON           181G         CUSTER           181H         GARVIN           181I         GARVIN           181J         LOVE           181K         MAJOR           181L         OKFUSKEE           181M         OKLAHOMA           181N         PONTOTOC           181O         PONTOTOC           181P         ROGERS           181Q         TULSA           181R         TULSA	NHPP-207N(085)FP		190145	3185504	019	\$1,157,678.99
181F         CIMARRON           181G         CUSTER           181H         GARVIN           181I         GARVIN           181J         LOVE           181K         MAJOR           181L         OKFUSKEE           181M         OKLAHOMA           181N         PONTOTOC           181O         PONTOTOC           181P         ROGERS           181Q         TULSA           181R         TULSA	SBR-209N(094)SB		220183	3388004	004	-\$18,958.95
181G         CUSTER           181H         GARVIN           181I         GARVIN           181J         LOVE           181K         MAJOR           181L         OKFUSKEE           181M         OKLAHOMA           181N         PONTOTOC           181O         PONTOTOC           181P         ROGERS           181Q         TULSA           181R         TULSA	STP-010B(306)PM		220054	1015404	006	\$16,264.62
181H         GARVIN           181I         GARVIN           181J         LOVE           181K         MAJOR           181L         OKFUSKEE           181M         OKLAHOMA           181N         PONTOTOC           181O         PONTOTOC           181P         ROGERS           181Q         TULSA           181R         TULSA	NHPP-017N(282)PM		220285	1333706	004	\$52,059.95
181I         GARVIN           181J         LOVE           181K         MAJOR           181L         OKFUSKEE           181M         OKLAHOMA           181N         PONTOTOC           181O         PONTOTOC           181P         ROGERS           181Q         TULSA           181R         TULSA	STP-220C(090)3P / STP-220C(089)3P		230054	3514605	001	\$131,417.00
181J         LOVE           181K         MAJOR           181L         OKFUSKEE           181M         OKLAHOMA           181N         PONTOTOC           181O         PONTOTOC           181P         ROGERS           181Q         TULSA           181R         TULSA	NHPPI-3500-(086)PM		210077	2097008	005	\$29,404.47
181K MAJOR  181L OKFUSKEE  181M OKLAHOMA  181N PONTOTOC  181O PONTOTOC  181P ROGERS  181Q TULSA  181R TULSA	NHPPI-3500-(134)PM		220316	3039004	004	\$354,258.24
181L OKFUSKEE  181M OKLAHOMA  181N PONTOTOC  181O PONTOTOC  181P ROGERS  181Q TULSA  181R TULSA	SSP-3500(126)PM		220129	3189604	006	\$22.99
181M OKLAHOMA  181N PONTOTOC  181O PONTOTOC  181P ROGERS  181Q TULSA  181R TULSA	STP-047B(111)SS		220199	1256904	005	\$50,417.70
181N PONTOTOC  1810 PONTOTOC  181P ROGERS  181Q TULSA  181R TULSA	CIRB-254C(051)RB		210199	3008704	006	-\$79,392.06
1810 PONTOTOC  181P ROGERS  181Q TULSA  181R TULSA	NHPPI-3500-(132)FP		220228	2984404	010	\$234,914.94
181P ROGERS  181Q TULSA  181R TULSA	NHPP-262N(061)PM		210035	2894604	008	-\$34,352.60
181Q TULSA 181R TULSA	NHPP-262N(061)PM		210035	2894604	010	\$85,050.38
181R TULSA	NHPP-166N(232)PM / NHPP-266N(101)PM / WR-MC-131 / WR-MC-131A		220107	2624204	004	\$89,561.64
101G WA GINTA	NHPP-015N(034)PM		220235	2630308	007	\$187,006.19
181S WASHITA	E-SAP-014N(138)ES		230319	3657904	002	\$19,897.20
1015 WASIIITA	NHPP-009N(061)PM		220074	1766904	004	\$195,000.00
	ACSTP-277C(043)UR / ACSTP-277D(044)UR / TAP-277D(041)TP		180122	2979904	010	\$665,403.14

\$5,488,311.12

Project	BSAP-207N(012)FM / BSAP-207C(102)FM /					AGENDA ITEM		
Number:	SSP-013N(182)PM			Contract ID:	200340	181A		
Contractor :	OVERLAND CORPORA	ATION	Job Piece No.:	25909(17)	10171			
				Highway No.:	US-6	59		
Designer:	CEC			Div. / County.:	02 / BRYAN			
Description:		PORT OF ENTRY, GRADE, DRAIN, SURFACE AND RESURFACE US-69: FROM 0.2 MILES SOUTH OF THE SH-91 INTERCHANGE, EXTEND NORTH IN COLBERT. PROJECT LENGTH = 2.496 MILES						
Contract Amount:	\$17,981,741.76	\$17,981,741.76 Funds Available: \$18,553,539.79 Funds Paid(%): 92%						
Change Order	13	Original Time Used:		173%	Revised Time Used:	152%		

Request approval of Change Order No. 13 for a supplemental agreement and an additional appropriation in the amount of \$13,827.28.

Site Requirement: This change provides payment for the additional work required to repair and improve the ditch to the northeast of the SH-91 and US-69 intersection due to erosion occurring during heavy rainfall.

NEW ITEM \$13,827.28

Construction Mis	scellaneous (Erosion Repair)		1.00	)LS	\$13,827.28 /LS	\$13,827.2			
CHANGE ORDER ACTIONS									
CHANGE ORDER NO.	(+) Overrun (-) Underrun Amount (\$)	%	Appropriated Amount (\$)	%	Supplemental Agreement Amount(\$)	0/0			
1	\$12,784.07	0.07%	\$12,784.07	0.07%	\$12,784.07	0.07%			
2	-\$66,218.40	-0.37%	\$0.00	0.00%	\$0.00	0.00%			
3	\$5,461.33	0.03%	\$5,461.33	0.03%	\$5,461.33	0.03%			
4	\$153,035.66	0.85%	\$153,035.66	0.85%	\$153,035.66	0.85%			
5	\$41,273.89	0.23%	\$41,273.89	0.23%	\$41,273.89	0.23%			
6	-\$23,474.48	-0.13%	\$0.00	0.00%	\$0.00	0.00%			
7	\$144,524.37	0.80%	\$144,524.37	0.80%	\$0.00	0.00%			
8	\$0.00	0.00%	\$0.00	0.00%	\$0.00	0.00%			
9	\$50,220.42	0.28%	\$50,220.42	0.28%	\$50,220.42	0.28%			
10	\$4,050.00	0.02%	\$4,050.00	0.02%	\$4,050.00	0.02%			
11	\$104,000.00	0.58%	\$104,000.00	0.58%	\$0.00	0.00%			
12	\$56,448.29	0.31%	\$56,448.29	0.31%	\$56,448.29	0.31%			
13	\$13,827.28	0.08%	\$13,827.28	0.08%	\$13,827.28	0.08%			
TOTAL	\$495,932.43	2.76%	\$585,625.31	3.26%	\$337,100.94	1.87%			

Project	NHPP-207N(085)FP					AGENDA ITEM		
Number:				Contract ID:	190145	181B		
Contractor :	DUIT CONSTRUCTION	N COMPANY, INC.	Job Piece No.:	31855(04)	101 <b>D</b>			
				Highway No.:	US-6	59		
Designer:	CEC CORPORATION	02 / BR	YAN					
Description:		GRADE, DRAIN, SURFACE, AND BRIDGE US-69: FROM 4.5 MILES SOUTHWEST OF THE US-70 INTERCHANGE, EXTEND NORTHEAST NEAR CALERA. PROJECT LENGTH = 4.086 MILES						
Contract Amount:	\$152,700,219.12	Funds Available: \$158,742,471.76 Funds Paid(%): 96%						
Change Order	18	Original Time Used:		96%	Revised Time Used:	89%		

Request approval of Change Order No. 18 for a supplemental agreement and an additional appropriation in the amount of \$2,338,830.00.

Site Requirement: This change provides payment for the early completion incentive earned by the contractor for achieving substantial completion on East Main Street prior to the B Time allowed in the contract; for the standard bedding material pay item required to backfill over drainage pipes all the way up to the top of the subgrade in lieu of utilizing native soil as specified due to a request by the Department; for the additional work required to install lateral trunk lines to provide outlets for the perforated drainage pipe behind MSE Walls NB2 and NB3 due to this work being omitted from approved shop drawings; for the rock excavation pay item required to remove an area of rock encountered near Structure RFCD 1; and for the concrete curb and unclassified excavation pay items required to construct a curb along the outside curve of B Street due to safety concerns during icy or wet conditions. This change extends the B Time bid fifty-nine days due to delays experienced by the contractor during the construction of East Main Street which required significantly more phases of construction to complete than anticipated.

**NEW ITEMS** 

Conc. Curb (8" Barrier-Integral)	1,000.00 LF	\$8.91 /LF	\$8,910.00
Rock Excavation	300.00 CY	\$38.48 /CY	\$11,544.00
Standard Bedding Material, Class B	$2,100.00\mathrm{CY}$	\$109.00 /CY	\$228,900.00
Const. Misc. (MSE Wall Drainage)	1.00 LS	\$23,306.00 /LS	\$23,306.00
OVERRUN ITEM			\$1,170.00
OVERRUN ITEM Unclassified Excavation	120.00 CY	\$9.75 /CY	<b>\$1,170.00</b> \$1,170.00
	120.00 CY	\$9.75 /CY	

\$272,660.00

CHANGE ORDER ACTIONS						
CHANGE ORDER NO.	(+) Overrun (-) Underrun Amount (\$)	%	Appropriated Amount (\$)	%	Supplemental Agreement Amount(\$)	%
1	\$0.00	0.00%	\$0.00	0.00%	\$0.00	0.00%
2	\$0.00	0.00%	\$0.00	0.00%	\$0.00	0.00%
3	\$0.00	0.00%	\$0.00	0.00%	\$0.00	0.00%
4	-\$83,693.49	-0.05%	\$0.00	0.00%	\$0.00	0.00%
5	\$60,602.66	0.04%	\$60,602.66	0.04%	\$6,863.08	0.00%
6	-\$102,783.45	-0.07%	\$0.00	0.00%	\$0.00	0.00%
7	\$100,000.00	0.07%	\$100,000.00	0.07%	\$0.00	0.00%
8	\$0.00	0.00%	\$0.00	0.00%	\$0.00	0.00%
9	\$868,923.85	0.57%	\$868,923.85	0.57%	\$32,621.57	0.02%

Project		NHPP-207N(085)FP					
Number:					Contract ID:	190145	
CHANGE ORDER NO.	(-)	r) Overrun ) Underrun Amount (\$)	%	Appropriated Amount (\$)	%	Supplemental Agreement Amount(\$)	%
10		\$4,885,000.00	3.20%	\$4,885,000.00	3.20%	\$0.00	0.00%
11		\$0.00	0.00%	\$0.00	0.00%	\$0.00	0.00%
12		\$92,786.13	0.06%	\$92,786.13	0.06%	\$57,808.53	0.04%
13		\$20,202.00	0.01%	\$20,202.00	0.01%	\$20,202.00	0.01%
14		\$0.00	0.00%	\$0.00	0.00%	\$0.00	0.00%
16		\$14,738.00	0.01%	\$14,738.00	0.01%	\$14,738.00	0.01%
18		\$2,338,830.00	1.53%	\$2,338,830.00	1.53%	\$272,660.00	0.18%
19		\$1,157,678.99	0.76%	\$1,157,678.99	0.76%	\$1,157,678.99	0.76%
TOTAL		\$9,352,284.69	6.12%	\$9,538,761.63	6.25%	\$1,562,572.17	1.02%

Project	NHPP-207N(085)FP				AGENDA ITEM			
Number:				Contract ID:	190145	181C		
Contractor :	DUIT CONSTRUCTION	N COMPANY, INC.	Job Piece No.:	31855(04)	1010			
				Highway No.:	US-6	59		
Designer:	CEC CORPORATION			Div. / County.:	02 / BRYAN			
Description:	GRADE, DRAIN, SURFACE, AND BRIDGE US-69: FROM 4.5 MILES SOUTHWEST OF THE US-70 INTERCHANGE, EXTEND NORTHEAST NEAR CALERA. PROJECT LENGTH = 4.086 MILES							
Contract Amount:	\$152,700,219.12	Funds Available:	\$1	58,742,471.76	Funds Paid(%):	96%		
Change Order	19	Original Time Used:		96%	Revised Time Used:	89%		

Request approval of Change Order No. 19 for a supplemental agreement and an additional appropriation in the amount of \$1,157,678.99.

Engineering: This change provides payment for the negotiated settlement of a claim submitted by the contractor for the unrecoverable expenses and lost overhead incurred as a result of unforeseen delays experienced during construction due to design errors on the top of wall elevations for MSE Walls SB1 and SB2; and for the negotiated settlement of a claim submitted by the contractor for the additional work associated with this design error.

 NEW ITEMS
 \$1,157,678.99

 Negotiated Settlement of Contr's Claim (Lost Overhead)
 1.00 LS
 \$429,396.85 /LS
 \$429,396.85

 Negotiated Settlement of Contr's Claim (Additional Work)
 1.00 LS
 \$728,282.14 /LS
 \$728,282.14

	CHANGE ORDER ACTIONS							
CHANGE ORDER NO.	(+) Overrun (-) Underrun Amount (\$)	%	Appropriated Amount (\$)	%	Supplemental Agreement Amount(\$)	%		
1	\$0.00	0.00%	\$0.00	0.00%	\$0.00	0.00%		
2	\$0.00	0.00%	\$0.00	0.00%	\$0.00	0.00%		
3	\$0.00	0.00%	\$0.00	0.00%	\$0.00	0.00%		
4	-\$83,693.49	-0.05%	\$0.00	0.00%	\$0.00	0.00%		
5	\$60,602.66	0.04%	\$60,602.66	0.04%	\$6,863.08	0.00%		
6	-\$102,783.45	-0.07%	\$0.00	0.00%	\$0.00	0.00%		
7	\$100,000.00	0.07%	\$100,000.00	0.07%	\$0.00	0.00%		
8	\$0.00	0.00%	\$0.00	0.00%	\$0.00	0.00%		
9	\$868,923.85	0.57%	\$868,923.85	0.57%	\$32,621.57	0.02%		
10	\$4,885,000.00	3.20%	\$4,885,000.00	3.20%	\$0.00	0.00%		
11	\$0.00	0.00%	\$0.00	0.00%	\$0.00	0.00%		
12	\$92,786.13	0.06%	\$92,786.13	0.06%	\$57,808.53	0.04%		
13	\$20,202.00	0.01%	\$20,202.00	0.01%	\$20,202.00	0.01%		
14	\$0.00	0.00%	\$0.00	0.00%	\$0.00	0.00%		
16	\$14,738.00	0.01%	\$14,738.00	0.01%	\$14,738.00	0.01%		
18	\$2,338,830.00	1.53%	\$2,338,830.00	1.53%	\$272,660.00	0.18%		
19	\$1,157,678.99	0.76%	\$1,157,678.99	0.76%	\$1,157,678.99	0.76%		
OTAL	\$9,352,284.69	6.12%	\$9,538,761.63	6.25%	\$1,562,572.17	1.02%		

Project	SBR-209N(094)SB				AGENDA ITEM		
Number:				Contract ID:	220183	181D	
Contractor :	MANHATTAN ROAD &	& BRIDGE COMPANY	Job Piece No.:	33880(04)	101D		
				Highway No.:	US-81 /	SH-3	
Designer:	CONSOR ENGINEERS	, LLC.		Div. / County.:	04 / CAN	ADIAN	
Description:	BRIDGE REHABILITATION US-81/SH-3: OVER UNION PACIFIC RAILROAD, 0.6 MILES SOUTH OF THE KINGFISHER COUNTY LINE NEAR OKARCHE. PROJECT LENGTH = 0.358 MILE						
Contract Amount:	\$4,276,800.00	Funds Available:	\$	4,692,345.84	Funds Paid(%):	98%	
Change Order	4	Original Time Used:		138%	Revised Time Used:	104%	

Request approval of Change Order No. 4 for a supplemental agreement resulting in an underrun to the contract in the amount of \$18,958.95.

Site Requirement: This change provides for the additional work required to remove the existing deck on Bridge A due to requirements imposed by the Union Pacific Railroad after construction began that the existing bridge deck be removed in pieces by crane in lieu of rubblization as originally planned. This change documents the underrun of various pay items due to the contract amount not being required. This change extends the contract time five days due to delays associated with the bridge deck removal.

NEW ITEM			\$211,445.85
Removal of Bridge Items (Additional) (Bridge A)	1.00 LS	\$211,445.85 /LS	\$211,445.85
UNDERRUN ITEMS			-\$230,404.80
Superpave, Type S4 (PG 64-22 OK)	-702.54 TON	\$120.00 /TON	-\$84,304.80
Replace Bridge Item (Type A)	-6.00 EA	\$6,000.00 /EA	-\$36,000.00
Replace Bridge Item (Type A)	-8.00 EA	\$6,000.00 /EA	-\$48,000.00
Traffic Surveillance, OHP (Non-Bid)	-900.00 HOUR	\$69.00 /HOUR	-\$62,100.00

	CHANGE ORDER ACTIONS							
CHANGE ORDER NO.	(+) Overrun (-) Underrun Amount (S)	%	Appropriated Amount (\$)	%	Supplemental Agreement Amount(\$)	%		
1	\$0.00	0.00%	\$0.00	0.00%	\$0.00	0.00%		
2	\$362,164.05	8.47%	\$362,164.05	8.47%	\$362,164.05	8.47%		
3	\$53,381.79	1.25%	\$53,381.79	1.25%	\$53,381.79	1.25%		
4	-\$18,958.95	-0.44%	\$0.00	0.00%	\$0.00	0.00%		
TOTAL	\$396,586.89	9.27%	\$415,545.84	9.72%	\$415,545.84	9.72%		

Project	STP-010B(306)PM					AGENDA ITEM	
Number:				Contract ID:	220054	181E	
Contractor :	OVERLAND CORPORATION			Job Piece No.:	10154(04)	TOTE	
				Highway No.:	US-7	70	
Designer:	OKLA. DEPT. OF TRA	NSPORTATION		Div. / County.:	07 / CARTER		
Description:		FACE, AND BRIDGE U EAST NEAR LONE GR				5	
Contract Amount:	\$18,362,841.92	Funds Available:	\$1	18,529,034.69	Funds Paid(%):	87%	
Change Order	6	Original Time Used:		141%	Revised Time Used:	141%	

Request approval of Change Order No. 6 for a supplemental agreement and an additional appropriation in the amount of \$16,264.62.

Site Requirement: This change provides payment for the additional work required for the contractor to remobilize to the project and extend Structures No. 72 and 85 as well as adjust the adjacent ditch liners due to concerns over the steep slopes discovered during the final inspection.

NEW ITEM \$16,264.62

Const. Misc. (Drainage & Slope Improvements)	1.00 LS	\$16,264.62 /LS	\$16,264.62

	CHANGE ORDER ACTIONS									
CHANGE ORDER NO.	(+) Overrun (-) Underrun Amount (\$)	%	Appropriated Amount (\$)	%	Supplemental Agreement Amount(\$)	%				
1	\$34,953.18	0.19%	\$34,953.18	0.19%	\$0.00	0.00%				
2	\$14,853.73	0.08%	\$14,853.73	0.08%	\$14,853.73	0.08%				
3	\$52,267.98	0.28%	\$52,267.98	0.28%	\$0.00	0.00%				
4	\$8,431.50	0.05%	\$8,431.50	0.05%	\$8,431.50	0.05%				
5	\$55,686.38	0.30%	\$55,686.38	0.30%	\$0.00	0.00%				
6	\$16,264.62	0.09%	\$16,264.62	0.09%	\$16,264.62	0.09%				
TOTAL	\$182,457.39	0.99%	\$182,457.39	0.99%	\$39,549.85	0.22%				

Project	NHPP-017N(282)PM					AGENDA ITEM
Number:				Contract ID:	220285	181F
Contractor :	J & R SAND COMPANY, INC.		Job Piece No.:	13337(06)	1011	
				Highway No.:	US-2	87
Designer:	COWAN GROUP ENGI	NEERING, LLC.		Div. / County.:	06 / CIMARRON	
Description:		FACE, AND BRIDGE U NORTH NEAR BOISE O				JS-412
Contract Amount:	\$22,131,173.11	Funds Available:	nds Available: \$22,201,639.03 Funds Paid(%):		28%	
Change Order	4	Original Time Used:		48%	Revised Time Used:	47%

Request approval of Change Order No. 4 for a supplemental agreement and an additional appropriation in the amount of \$52,059.95.

Site Requirement: This change provides payment for cyclic and continuous rumble strip pay items required to construct permanent rumble strip along the edge lines and centerline to provide increased safety for the traveling public; and for the cyclic group rumble strip pay item required to install temporary rumble strips in advance of a temporary traffic signal being utilized during construction due to safety concerns. This change extends the contract time ten days to complete this additional work.

NEW ITEMS			\$52,059. <u>9</u> 5
Rumble Strip-Centerline HMA-Con	19,272.00 LF	\$0.86 /LF	\$16,535.38
Rumble Strip-Method HMA-Cyc	38,544.00 LF	\$0.37 /LF	\$14,415.46
Rumble Strip-Method HMA-Cyc Group	8.00 EAGP	\$2,638.64 /EAGP	\$21,109.12

	CHANGE ORDER ACTIONS								
CHANGE ORDER NO.	(+) Overrun (-) Underrun Amount (S)	%	Appropriated Amount (\$)	%	Supplemental Agreement Amount(\$)	%			
1	\$28,350.00	0.13%	\$28,350.00	0.13%	\$28,350.00	0.13%			
2	\$0.00	0.00%	\$0.00	0.00%	\$0.00	0.00%			
3	\$42,115.92	0.19%	\$42,115.92	0.19%	\$42,115.92	0.19%			
4	\$52,059.95	0.24%	\$52,059.95	0.24%	\$52,059.95	0.24%			
TOTAL	\$122,525.87	0.55%	\$122,525.87	0.55%	\$122,525.87	0.55%			

Project	STP-220C(090)3P / STP-	-220C(089)3P				AGENDA ITEM	
Number:				Contract ID:	230054	181G	
Contractor :	CORNELL CONSTRUCTION COMPANY, INC.		Job Piece No.:	35146(05)	1010		
				Highway No.:	SH-7	73	
Designer:	OKLA. DEPT. OF TRA	OKLA. DEPT. OF TRANSPORTATION			05 / CUSTER		
Description:	,	LT) SH-73: FROM THE LENGTH = 10.120 MILE		UNCTION, EXT	END EAST NEAR		
Contract Amount:	\$4,425,067.23	Funds Available:	\$	4,425,067.23	Funds Paid(%):	96%	
Change Order	1	Original Time Used:		50%	Revised Time Used:	50%	

Request approval of Change Order No. 1 for an additional appropriation in the amount of \$131,417.00.

Site Requirement: This change provides payment for the overrun of the asphalt surfacing pay items required to construct these projects as specified due to the variable cross slope and profile of the existing payement.

OVERRUN ITEMS			\$131,417.00
Superpave, Type S4 (PG 76-28 OK) JP# 35146(04)	700.00 TON	\$131.84 /TON	\$92,288.00
Superpave, Type S4 (PG 76-28 OK) JP# 35146(05)	300.00 TON	\$130.43 /TON	\$39,129.00

	CHANGE ORDER ACTIONS								
CHANGE ORDER NO.	(+) Overrun (-) Underrun Amount (\$)	%	Appropriated Amount (S)	%	Supplemental Agreement Amount(\$)	%			
1	\$131,417.00	2.97%	\$131,417.00	2.97%	\$0.00	0.00%			
TOTAL	\$131,417.00	2.97%	\$131,417.00	2.97%	\$0.00	0.00%			

Project	NHPPI-3500-(086)PM					AGENDA ITEM
Number:				Contract ID:	210077	181H
Contractor :	IHC SCOTT, INC.			Job Piece No.:	20970(08)	10111
				Highway No.:	I-35	j
Designer:	OKLA. DEPT. OF TRA	OKLA. DEPT. OF TRANSPORTATION			03 / GARVIN	
Description:	GRADE, DRAIN, AND VALLEY. PROJECT LI	SURFACE I-35: FROM	I SH-19	, EXTEND NORT	TH NEAR PAULS	
			0.0	20,113,580.06		
Contract Amount:	\$19,747,076.01	\$19,747,076.01 <b>Funds Available:</b> \$2			Funds Paid(%):	97%
Change Order	5	Original Time Used:		157%	Revised Time Used:	142%

Request approval of Change Order No. 5 for a supplemental agreement and an additional appropriation in the amount of \$29,404.47.

Site Requirement: This change provides payment for the additional work required to relocate a high mast tower due to being in conflict with proposed construction; and for the additional work required to replace two pull boxes necessary to provide power to the highway lighting in the median of I-35 due to the existing pull boxes conflicting with earthwork operations. This change alters the method of measurement for the TBSC pay item from measured to plan quantity. This change extends the contract time two days to replace the pull boxes and rewire them.

NEW ITEMS			\$29,404.47
Mobilization (Remobilization)	1.00 LS	\$5,720.00 /LS	\$5,720.00
Reset of High Mast Tower	1.00 EA	\$14,884.47 /EA	\$14,884.47
2" PVC Sch. 40 Plastic Conduit Trenched	$120.00\mathrm{LF}$	\$11.00 /LF	\$1,320.00
2" PVC Sch. 40 Plastic Conduit Bored	65.00 LF	\$44.00 /LF	\$2,860.00
Pull Box (Size I)	2.00 EA	\$990.00 /EA	\$1,980.00
2/C No. 4 Electrical Conductor	$200.00\mathrm{LF}$	\$13.20 /LF	\$2,640.00

	CHANGE ORDER ACTIONS									
CHANGE ORDER NO.	(+) Overrun (-) Underrun Amount (\$)	%	Appropriated Amount (\$)	%	Supplemental Agreement Amount(\$)	%				
1	\$43,170.40	0.22%	\$43,170.40	0.22%	\$43,170.40	0.22%				
2	\$79,465.39	0.40%	\$79,465.39	0.40%	\$79,465.39	0.40%				
3	\$189,357.03	0.96%	\$189,357.03	0.96%	\$189,357.03	0.96%				
4	\$54,511.23	0.28%	\$54,511.23	0.28%	\$54,511.23	0.28%				
5	\$29,404.47	0.15%	\$29,404.47	0.15%	\$29,404.47	0.15%				
TOTAL	\$395,908.52	2.00%	\$395,908.52	2.00%	\$395,908.52	2.00%				

Project	NHPPI-3500-(134)PM					AGENDA ITEM
Number:				Contract ID:	220316	181I
Contractor :	DUIT CONSTRUCTION COMPANY, INC.			Job Piece No.:	30390(04)	1011
				Highway No.:	I-35	5
Designer:	HOLLOWAY - UPDIKE	E - BELLEN		Div. / County.:	03 / GARVIN	
Description:		SURFACE I-35: FROM ECT LENGTH = 5.658 N		H-29 JUNCTION	, EXTEND SOUTH 1	NEAR
Contract Amount:	\$30,603,078.93 Funds Available:			30,717,134.13	Funds Paid(%):	52%
Change Order	4	Original Time Used:		57%	Revised Time Used:	57%

Request approval of Change Order No. 4 for a supplemental agreement and an additional appropriation in the amount of \$354,258.24.

Engineering: This change provides payment for the overrun of the TBSC pay item required to protect a dropoff between Phases 1 and 2 due to this work not being included in the plans; and for the reclassification of the TBSC pay item required to truck in additional material in lieu of rubblizing the existing pavement due to needing more than the existing pavement can provide, and for the additional work required to remove the material after it is no longer needed. This change extends the contract time and Milestone No. 1 time eight days to complete this additional work.

NEW ITEM			\$218,700.24
Traffic Bound Surface Course Type E (Reclassified)	7,531.00 TON	\$29.04 /TON	\$218,700.24
OVERRUN ITEM			\$135,558.00
Traffic Bound Surface Course Type E	7,531.00 TON	\$18.00 /TON	\$135,558.00

	CHANGE ORDER ACTIONS									
CHANGE ORDER NO.	(+) Overrun (-) Underrun Amount (\$)	%	Appropriated Amount (\$)	%	Supplemental Agreement Amount(\$)	%				
1	\$0.00	0.00%	\$0.00	0.00%	\$0.00	0.00%				
2	\$25,555.20	0.08%	\$25,555.20	0.08%	\$25,555.20	0.08%				
3	\$88,500.00	0.29%	\$88,500.00	0.29%	\$88,500.00	0.29%				
4	\$354,258.24	1.16%	\$354,258.24	1.16%	\$218,700.24	0.71%				
TOTAL	\$468,313.44	1.53%	\$468,313.44	1.53%	\$332,755.44	1.09%				

Project	SSP-3500(126)PM					AGENDA ITEM	
Number:				Contract ID:	220129	181J	
Contractor :	C3 CONSTRUCTION, INC.			Job Piece No.:	31896(04)	1013	
				Highway No.:	I-35	5	
Designer:	OKLA. DEPT. OF TRA	NSPORTATION		Div. / County.:	07 / LOVE		
Description:		GRADE, DRAIN, AND SURFACE I-35: FROM 1.0 MILE NORTH OF THE TEXAS STATE LINE, EXTEND NORTH NEAR THACKERVILLE. PROJECT LENGTH = 2.274 MILES					
Contract Amount:	\$11,419,963.83 Funds Available:			11,568,948.83	Funds Paid(%):	96%	
Change Order	6	Original Time Used:		120%	Revised Time Used:	105%	

Request approval of Change Order No. 6 for an additional appropriation in the amount of \$22.99.

Site Requirement: This change provides payment for the pavement smoothness incentive earned by the contractor for concrete pavement as defined in the contract.

 NEW ITEM
 \$22.99

 Pavement / Bridge Smoothness Adjustment
 1.00 LS
 \$22.99 /LS
 \$22.99

	CHANGE ORDER ACTIONS									
CHANGE ORDER NO.	(+) Overrun (-) Underrun Amount (\$)	%	Appropriated Amount (\$)	%	Supplemental Agreement Amount(\$)	%				
1	\$34,186.00	0.30%	\$34,186.00	0.30%	\$22,626.00	0.20%				
2	-\$379.56	0.00%	\$0.00	0.00%	\$0.00	0.00%				
3	\$45,359.00	0.40%	\$45,359.00	0.40%	\$45,359.00	0.40%				
4	\$69,440.00	0.61%	\$69,440.00	0.61%	\$69,440.00	0.61%				
5	-\$72,116.72	-0.63%	\$0.00	0.00%	\$0.00	0.00%				
6	\$22.99	0.00%	\$22.99	0.00%	\$0.00	0.00%				
TOTAL	\$76,511.71	0.67%	\$149,007.99	1.30%	\$137,425.00	1.20%				

Project	STP-047B(111)SS					AGENDA ITEM	
Number:				Contract ID:	220199	181K	
Contractor :	THE CUMMINS CONSTRUCTION CO., INC.			Job Piece No.:	12569(04)	1011	
	I			Highway No.:	SH-8		
Designer:	OKLA. DEPT. OF TRA	NSPORTATION		Div. / County.:	06 / MAJOR		
Description:		ACE SH-8: FROM THE ECT LENGTH = 5.305 N		JUNCTION, EX	TEND NORTH NEAL	₹	
Contract Amount:	\$14,362,735.98 Funds Available: \$			14,409,812.03	Funds Paid(%):	62%	
Change Order	5	Original Time Used:		80%	Revised Time Used:	73%	

Request approval of Change Order No. 5 for a supplemental agreement and an additional appropriation in the amount of \$50,417.70.

Site Requirement: This change provides payment for the additional work required to install perforated pipe underdrain due to areas of high groundwater being discovered during construction. This change extends the contract time thirty-five days to complete this additional work.

<u>NEW ITEM</u> \$50,417.70

Construction Miscellaneous (Perforated Pipe Underdrain) 410.00 LF \$122.97 /LF \$50,417.70

	CHANGE ORDER ACTIONS									
CHANGE ORDER NO.	(+) Overrun (-) Underrun Amount (\$)	%	Appropriated Amount (\$)	0/0	Supplemental Agreement Amount(\$)	%				
1	\$17,793.90	0.12%	\$17,793.90	0.12%	\$17,793.90	0.12%				
2	\$6,875.00	0.05%	\$6,875.00	0.05%	\$6,875.00	0.05%				
3	-\$1.00	0.00%	\$0.00	0.00%	\$0.00	0.00%				
4	\$22,407.15	0.16%	\$22,407.15	0.16%	\$22,407.15	0.16%				
5	\$50,417.70	0.35%	\$50,417.70	0.35%	\$50,417.70	0.35%				
TOTAL	\$97,492.75	0.68%	\$97,493.75	0.68%	\$97,493.75	0.68%				

Project	CIRB-254C(051)RB					AGENDA ITEM	
Number:				Contract ID:	210199	181L	
Contractor :	HASKELL LEMON CONSTRUCTION CO. Je		Job Piece No.:	30087(04)	TOTE		
				Highway No.:	COUNTY	ROAD	
Designer:	CED #4	CED #4			03 / OKFUSKEE		
Description:		FACE, AND BRIDGE CO O, EXTEND SOUTHEA ES		,	, , , , , , , , , , , , , , , , , , ,	1	
Contract Amount:	\$5,566,997.75	\$5,566,997.75 Funds Available: \$6,209,963.54 Funds Paid(%):					
Change Order	6	Original Time Used:		115%	Revised Time Used:	93%	

Request approval of Change Order No. 6 for a supplemental agreement resulting in an underrun to the contract in the amount of \$79,392.06.

Site Requirement: This change provides for the negotiated settlement of a claim submitted by the contractor for the unrecoverable expenses and lost overhead incurred as a result of delays caused by utility conflicts and saturated soils. This change documents the underrun of several pay items due to the contract amount not being required to complete the project.

NEW ITEM			\$712,577.63
Negotiated Settlement of Contr's Claim	1.00 LS	\$712,577.63 /LS	\$712,577.63
UNDERRUN ITEMS			-\$791,969.69
Temporary Silt Dike	-1,193.00 LF	\$13.80 /LF	-\$16,463.40
Vegetative Mulching	-31.80 AC	\$1,094.00 /AC	-\$34,789.20
Traffic Bound Surface Course Type E	-2,199.20 TON	\$35.40 /TON	-\$77,851.68
Prime Coat	-35,687.00 GAL	\$4.00 /GAL	-\$142,748.00
Superpave, Type S3 (PG 64-22 OK)	-339.53 TON	\$81.50 /TON	-\$27,671.70
Class C Concrete	-345.68 CY	\$365.00 /CY	-\$126,173.20
Type I-A Plain Riprap	-390.94 TON	\$49.50 /TON	-\$19,351.53
Stabilized Subgrade	-48,862.11 SY	\$7.10 /SY	-\$346,920.98

	CHANGE ORDER ACTIONS									
CHANGE ORDER NO.	(+) Overrun         Supplemental           (-) Underrun         Appropriated         Agreement           Amount (\$)         %         Amount (\$)         %         Amount(\$)         9									
1	\$38,782.17	0.70%	\$38,782.17	0.70%	\$8,500.00	0.15%				
2	\$362,185.20	6.51%	\$362,185.20	6.51%	\$0.00	0.00%				
3	\$5,532.80	0.10%	\$5,532.80	0.10%	\$0.00	0.00%				
4	\$200,273.05	3.60%	\$200,273.05	3.60%	\$0.00	0.00%				
5	\$36,192.57	0.65%	\$36,192.57	0.65%	\$10,721.15	0.19%				
6	-\$79,392.06	-1.43%	\$0.00	0.00%	\$0.00	0.00%				
TOTAL	\$563,573.73	10.12%	\$642,965.79	11.55%	\$19,221.15	0.35%				

Project	NHPPI-3500-(132)FP					AGENDA ITEM
Number:				Contract ID:	220228	181M
Contractor :	MANHATTAN ROAD & BRIDGE COMPANY			Job Piece No.:	29844(04)	101141
	i i			Highway No.:	I-35	5
Designer:	OLSSON ASSOCIATES	OLSSON ASSOCIATES			04 / OKLAHOMA	
<b>Description:</b>	BRIDGE AND APPROA	ACHES I-35: OVER 63R	D STRI	EET, AT THE I-44	4 INTERCHANGE IN	THE
	CITY OF OKLAHOMA	CITY. PROJECT LENC	5TH = 1	.872 MILES		
Contract Amount:	\$60,356,411.00 Funds Available: \$			63,195,596.60	Funds Paid(%):	45%
Change Order	10	Original Time Used:		32%	Revised Time Used:	28%

Request approval of Change Order No. 10 for an additional appropriation in the amount of \$234,914.94.

Engineering: This change provides payment for the overrun of the unclassified excavation and unclassified borrow pay items due to plan errors, and due to replacing an area of unsuitable subgrade material discovered during construction; and for the overrun of the stabilized subgrade and asphalt surfacing material pay items required to construct the temporary detour along Bryant Avenue due to this work being omitted from the plans.

OVERRUN ITEMS			\$234,914.94
Stabilized Subgrade	692.00 SY	\$5.50 /SY	\$3,806.00
Superpave, Type S3 (PG 64-22 OK)	195.62 TON	\$121.00 /TON	\$23,670.02
Superpave, Type S4 (PG 64-22 OK)	112.91 TON	\$127.00 /TON	\$14,339.57
Unclassified Excavation	28,038.34 CY	\$6.50 /CY	\$182,249.21
Unclassified Borrow	3,444.49 CY	\$3.15 /CY	\$10,850.14

	CHANGE ORDER ACTIONS							
CHANGE ORDER NO.	(+) Overrun (-) Underrun Amount (\$)	%	Appropriated Amount (\$)	%	Supplemental Agreement Amount(\$)	%		
1	-\$21.37	0.00%	\$0.00	0.00%	\$0.00	0.00%		
2	-\$139,215.00	-0.23%	\$0.00	0.00%	\$0.00	0.00%		
3	-\$66,834.86	-0.11%	\$0.00	0.00%	\$0.00	0.00%		
4	\$511,023.20	0.85%	\$511,023.20	0.85%	\$511,023.20	0.85%		
5	\$64,310.05	0.11%	\$64,310.05	0.11%	\$64,310.05	0.11%		
6	\$190,567.16	0.32%	\$190,567.16	0.32%	\$171,426.66	0.28%		
7	\$686,563.22	1.14%	\$686,563.22	1.14%	\$686,563.22	1.14%		
8	\$524,875.61	0.87%	\$524,875.61	0.87%	\$69,820.71	0.12%		
9	\$861,846.36	1.43%	\$861,846.36	1.43%	\$834,828.16	1.38%		
10	\$234,914.94	0.39%	\$234,914.94	0.39%	\$0.00	0.00%		
11	\$0.00	0.00%	\$0.00	0.00%	\$0.00	0.00%		
TOTAL	\$2,868,029.31	4.75%	\$3,074,100.54	5.09%	\$2,337,972.00	3.87%		

Project	NHPP-262N(061)PM					AGENDA ITEM
Number:			Contract ID:	210035	181N	
Contractor :	THE CUMMINS CONSTRUCTION CO., INC.			Job Piece No.:	28946(04)	10111
				Highway No.:	SH-	1
Designer:	TETRA TECH	TETRA TECH			03 / PONTOTOC	
<b>Description:</b>	GRADE, DRAIN, AND	SURFACE SH-1: FROM	M 1.3 M	IILES SOUTH O	F THE SH-3	
	INTERCHANGE, EXT	END NORTH NEAR AL	OA. PRO	DJECT LENGTH	= 1.483 MILES	
Contract Amount:	\$9,022,082.99 Funds Available: \$			11,032,838.44	Funds Paid(%):	93%
Change Order	8	Original Time Used:		155%	Revised Time Used:	99%

Request approval of Change Order No. 8 for a supplemental agreement resulting in an underrun to the contract in the amount of \$34,352.60.

Site Requirement: This change provides for the overrun of the rock excavation pay item required to blast away areas of rock encountered throughout the project as outlined on Change Order No. 4; and for various other pay items required to complete the project due to this work not being included in the plans. This change documents the underrun of multiple pay items due to these quantities not being required to complete the project. This change imposes a unit price reduction for the rock excavation pay item due to the significant overrun of this major item of work.

NEW ITEMS			\$48,347.70
Permanent Barricade Unit	1.00 EA	\$605.00 /EA	\$605.00
Sawing Pavement	2,248.00 LF	\$3.79 /LF	\$8,519.92
Rock Excavation (Unit Price Reduction)	1,417.00 CY	-\$0.53 /CY	-\$751.01
Removal of Concrete Pavement	371.00 SY	\$13.84 /SY	\$5,134.64
Temporary Silt Dike	$665.00\mathrm{LF}$	\$14.91 /LF	\$9,915.15
Mailbox	14.00 EA	\$40.00 /EA	\$560.00
Mailbox Installation-Single	11.00 EA	\$207.50 /EA	\$2,282.50
Mailbox Installation-Multiple	1.00 EA	\$251.50 /EA	\$251.50
Beam Guardrail W-Beam Single	188.00 LF	\$35.00 /LF	\$6,580.00
Guardrail Trail End Turndown (31")	1.00 EA	\$3,250.00 /EA	\$3,250.00
Guardrail End Treatment (get)	3.00 EA	\$4,000.00 /EA	\$12,000.00
UNDERRUN ITEMS			-\$262,163.35
Temporary Rock Filter Dam Type 2	-11.00 CY	\$1,236.00 /CY	-\$13,596.00
Temporary Fiber Log	-3,878.00 LF	\$5.10 /LF	-\$19,777.80
Vegetative Mulching	-15.00 AC	\$818.85 /AC	-\$12,282.75
Prime Coat	-36,936.00 GAL	\$4.95 /GAL	-\$182,833.20
Cold Milling Pavement	-2,600.00 SY	\$6.25 /SY	-\$16,250.00
Unclassified Borrow	-1,036.00 CY	\$11.35 /CY	-\$11,758.60
Temporary Sediment Filter	-11.00 EA	\$515.00 /EA	-\$5,665.00
OVERRUN OF PREVIOUSLY ESTABLISHED C/O ITEM			\$179,463.05
Rock Excavation	1,417.00 CY	\$126.65 /CY	\$179,463.05

	CHANGE ORDER ACTIONS								
CHANGE ORDER NO.	(+) Overrun (-) Underrun Amount (\$)	%	Appropriated Amount (S)	%	Supplemental Agreement Amount(\$)	%			
1	\$0.00	0.00%	\$0.00	0.00%	\$0.00	0.00%			
2	\$69,000.00	0.76%	\$69,000.00	0.76%	\$0.00	0.00%			

Project		NHPP-262N(061)	NHPP-262N(061)PM				
Number:					Contract ID:	210035	
CHANGE ORDER NO.	(-	+) Overrun -) Underrun Amount (\$)	%	Appropriated Amount (\$)	%	Supplemental Agreement Amount(\$)	%
3		\$990.00	0.01%	\$990.00	0.01%	\$990.00	0.01%
4		\$884,101.00	9.80%	\$884,101.00	9.80%	\$884,101.00	9.80%
5		\$268,777.64	2.98%	\$268,777.64	2.98%	\$0.00	0.00%
6		\$36,657.44	0.41%	\$36,657.44	0.41%	\$0.00	0.00%
7		\$347,601.37	3.85%	\$347,601.37	3.85%	\$0.00	0.00%
8		-\$34,352.60	-0.38%	\$0.00	0.00%	\$0.00	0.00%
9		\$403,628.00	4.47%	\$403,628.00	4.47%	\$0.00	0.00%
10		\$85,050.38	0.94%	\$85,050.38	0.94%	\$0.00	0.00%
TOTAL		\$2,061,453.23	22.85%	\$2,095,805.83	23.23%	\$885,091.00	9.81%

Project	NHPP-262N(061)PM					AGENDA ITEM
Number:			Contract ID:	210035	1810	
Contractor :	THE CUMMINS CONSTRUCTION CO., INC.			Job Piece No.:	28946(04)	1010
				Highway No.:	SH-	1
Designer:	TETRA TECH	TETRA TECH			03 / PONTOTOC	
Description:		SURFACE SH-1: FROM END NORTH NEAR AL				
Contract Amount:	\$9,022,082.99 Funds Available: \$			11,032,838.44	Funds Paid(%):	93%
Change Order	10	Original Time Used:		155%	Revised Time Used:	99%

Request approval of Change Order No. 10 for an additional appropriation in the amount of \$85,050.38.

Site Requirement: This change provides payment for the pavement smoothness incentive earned by the contractor for exceptionally smooth asphalt pavement as defined in the contract.

 NEW ITEM
 \$85,050.38

 Pavement / Bridge Smoothness Adjustment
 1.00 EA
 \$85,050.38 /EA
 \$85,050.38

		(	CHANGE ORDER ACT	IONS		
CHANGE ORDER NO.	(+) Overrun (-) Underrun Amount (\$)	%	Appropriated Amount (\$)	%	Supplemental Agreement Amount(\$)	%
1	\$0.00	0.00%	\$0.00	0.00%	\$0.00	0.00%
2	\$69,000.00	0.76%	\$69,000.00	0.76%	\$0.00	0.00%
3	\$990.00	0.01%	\$990.00	0.01%	\$990.00	0.01%
4	\$884,101.00	9.80%	\$884,101.00	9.80%	\$884,101.00	9.80%
5	\$268,777.64	2.98%	\$268,777.64	2.98%	\$0.00	0.00%
6	\$36,657.44	0.41%	\$36,657.44	0.41%	\$0.00	0.00%
7	\$347,601.37	3.85%	\$347,601.37	3.85%	\$0.00	0.00%
8	-\$34,352.60	-0.38%	\$0.00	0.00%	\$0.00	0.00%
9	\$403,628.00	4.47%	\$403,628.00	4.47%	\$0.00	0.00%
10	\$85,050.38	0.94%	\$85,050.38	0.94%	\$0.00	0.00%
TOTAL	\$2,061,453.23	22.85%	\$2,095,805.83	23.23%	\$885,091.00	9.81%

Project	NHPP-166N(232)PM / N	NHPP-266N(101)PM /				AGENDA ITEM		
Number:	WR-MC-131 / WR-MC-	131A		Contract ID:	220107	181P		
Contractor :	SHERWOOD CONSTRU	UCTION CO., INC.		Job Piece No.:	26242(04)	1011		
				Highway No.:	TNPK / SH-2	0 / CO RD		
Designer:	GARVER		Div. / County.:	08 / RO	GERS			
Description:	GRADE DRAIN SURFACE AND BRIDGE WILL ROGERS TURNPIKE/SH-20/COUNTY ROAD							
	(FLINT ROAD): WILL	ROGERS TURNPIKE A	AT THE	FLINT ROAD IN	TERCHANGE NEA	R		
	CLAREMORE. SH-20 I	FROM 0.5 MILES EAST	OF SH	-66 EXTEND NO	ORTHWEST. FLINT			
	ROAD FROM 0.1 MILI	ES EAST OF THE WILL	ROGE	RS TURNPIKE E	EXTEND EAST. PRO	JECT		
	LENGTH = 7.038 MILE	ES	_			_		
Contract Amount:	\$64,197,060.52	Funds Available:	\$6	54,272,185.98	Funds Paid(%):	44%		
Change Order	4	Original Time Used:		25%	Revised Time Used:	25%		

Request approval of Change Order No. 4 for a supplemental agreement and an additional appropriation in the amount of \$89,561.64.

Engineering: This change provides payment for the concrete pipe and end section pay items required to complete Structures No. 8 and 212 as specified due to these pay items being omitted from the plans; for the pedestrian traffic signal pole and electrical cable pay items required to install two pedestrian signals as planned due to this work being omitted from the plans; for the filter blanket pay item required to provide a suitable base for a section of ditch liner due to an area of unsuitable subgrade material discovered during construction; and for the overrun of the epoxy coated reinforcing steel pay item required to construct the deck of Bridge C as specified due to the haunches being thicker than planned. This change provides for the utilization of open-graded portland cement base in lieu of open-graded bituminous base due to more favorable weather restrictions. This change documents the SMD inlet pay item switching from JP#26242(04) to JP#26242(07) to reflect the location of this structure more accurately.

NEW ITEMS			\$466,929.58
Type I-A Filter Blanket	110.59 TON	\$74.33 /TON	\$8,220.15
15' Mtg. Ht. TS Ped. Pole (G. Stl.)	2.00 EA	\$2,337.50 /EA	\$4,675.00
21/c Traffic Signal Electrical Cable	819.00 LF	\$16.78 /LF	\$13,742.82
30" R. C. Pipe Class III	56.00 LF	\$137.10 /LF	\$7,677.60
30" Prefab. Culvert End Sec., Rd	1.00 EA	\$1,756.33 /EA	\$1,756.33
Inlet (SMD-Type 2)	1.00 EA	\$4,544.26 /EA	\$4,544.26
48" R. C. Pipe Class III	$60.00\mathrm{LF}$	\$402.94 /LF	\$24,176.40
48" Prefab. Culvert End Sec., Round	2.00 EA	\$3,520.67 /EA	\$7,041.34
Open-Graded Portland Cement Base	34,416.00 SY	\$11.48 /SY	\$395,095.68
OVERRUN ITEM			\$22,272.00
Epoxy Coated Reinforcing Steel	$12,\!800.00\mathrm{LB}$	\$1.74 /LB	\$22,272.00
UNDERRUN ITEMS			-\$399,639.94
Inlet (SMD-Type 2)	-1.00 EA	\$4,544.26 /EA	-\$4,544.26
Open-Graded Bituminous Base	-34,416.00 SY	\$11.48 /SY	-\$395,095.68

	CHANGE ORDER ACTIONS								
CHANGE ORDER	(+) Overrun (-) Underrun		Appropriated		Supplemental Agreement				
NO.	Amount (\$)	%	Amount (\$)	%	Amount(\$)	%			
1	\$0.00	0.00%	\$0.00	0.00%	\$0.00	0.00%			
2	\$65,625.46	0.10%	\$65,625.46	0.10%	\$65,625.46	0.10%			

Project	` ′	NHPP-166N(232)PM / NHPP-266N(101)PM /				
Number:	WR-MC-131 / W	WR-MC-131 / WR-MC-131A			220107	
CHANGE ORDER NO.	(+) Overrun (-) Underrun Amount (\$)	%	Appropriated Amount (\$)	0/0	Supplemental Agreement Amount(\$)	%
3	\$9,500.00	0.01%	\$9,500.00	0.01%	\$9,500.00	0.01%
4	\$89,561.64	0.14%	\$89,561.64	0.14%	\$89,561.64	0.14%
TOTAL	\$164,687.10	0.26%	\$164,687.10	0.26%	\$164,687.10	0.26%

Project	NHPP-015N(034)PM					AGENDA ITEM
Number:				Contract ID:	220235	181Q
Contractor :	SHERWOOD CONSTRUCTION CO., INC.			Job Piece No.:	26303(08)	1010
				Highway No.:	SH-5	51
Designer:	OKLA. DEPT. OF TRA	OKLA. DEPT. OF TRANSPORTATION			08 / TULSA	
<b>Description:</b>	PAVEMENT REHABIL	ITATION (P.C. CONCR)	ETE) SI	H-51: FROM 0.2 I	MILES EAST OF TH	E
	I-444 INTERCHANGE,	EXTEND EAST IN TU	LSA. P	ROJECT LENGT	H = 0.984  MILE	
Contract Amount:	\$15,308,697.68 Funds Available:			15,746,325.18	Funds Paid(%):	71%
Change Order	7	Original Time Used:		38%	Revised Time Used:	38%

Request approval of Change Order No. 7 for a supplemental agreement and an additional appropriation in the amount of \$187,006.19.

Site Requirement: This change provides payment for the additional work required to repair the existing asphalt pavement due to rapidly deteriorating during construction; for the additional work required to remove areas of continuously reinforced concrete pavement in lieu of regular concrete pavement as planned; and for the 6-inch concrete dividing strip pay item required to replace the existing dividing strip as specified due to this pay item being omitted from the plans. This change extends the Milestone No. 1 time twenty days to complete this additional work.

NEW ITEMS			\$210,308.21
Construction Miscellaneous (Asphalt Patching)	999.10 SY	\$84.43 /SY	\$84,354.01
Removal of Concrete Pavement (Reclassified) (CRCP)	3,563.00 SY	\$26.02 /SY	\$92,709.26
6" Concrete Dividing Strip	311.72 SY	\$106.65 /SY	\$33,244.94
UNDERRUN ITEM			-\$23,302.02
Removal of Concrete Pavement	-3,563.00 SY	\$6.54 /SY	-\$23,302.02

	CHANGE ORDER ACTIONS									
CHANGE ORDER NO.	(+) Overrun (-) Underrun Amount (\$)	%	Supplemental Agreement Amount(\$)	%						
1	\$0.00	0.00%	\$0.00	0.00%	\$0.00	0.00%				
2	\$218,627.50	1.43%	\$218,627.50	1.43%	\$218,627.50	1.43%				
3	\$24,000.00	0.16%	\$24,000.00	0.16%	\$24,000.00	0.16%				
4	-\$138,022.11	-0.90%	\$0.00	0.00%	\$0.00	0.00%				
5	\$0.00	0.00%	\$0.00	0.00%	\$0.00	0.00%				
6	\$195,000.00	1.27%	\$195,000.00	1.27%	\$0.00	0.00%				
7	\$187,006.19	1.22%	\$187,006.19	1.22%	\$187,006.19	1.22%				
TOTAL	\$486,611.58	3.18%	\$624,633.69	4.08%	\$429,633.69	2.81%				

Project	E-SAP-014N(138)ES	E-SAP-014N(138)ES				AGENDA ITEM
Number:				Contract ID:	230319	181R
Contractor :	LOGOS CONSTRUCTI	OGOS CONSTRUCTION CO., LLC			36579(04)	1011
				Highway No.:	US-7	75
Designer:	ODOT			Div. / County.:	08 / TULSA	
Description:		75: EMERGENCY BRID EK TURNPIKE (SH-364)			,	
Contract Amount:	\$248,246.80	Funds Available:	9	\$348,246.80	Funds Paid(%):	60%
Change Order	2	Original Time Used:		30%	Revised Time Used:	30%

Request approval of Change Order No. 2 for a supplemental agreement and an additional appropriation in the amount of \$19,897.20.

Site Requirement: This change provides payment for the Type C bridge repair pay item required to complete the repairs to the existing steel beams as specified due to discovering during construction that the areas needing to be repaired are much larger than anticipated.

 NEW ITEM
 \$19,897.20

 Repair Bridge Item (Type C)
 1.00 EA
 \$19,897.20 /EA
 \$19,897.20

	CHANGE ORDER ACTIONS								
CHANGE ORDER NO.	(+) Overrun (-) Underrun Amount (\$)	%	Appropriated Amount (\$)	%	Supplemental Agreement Amount(\$)	%			
1	\$100,000.00	40.28%	\$100,000.00	40.28%	\$0.00	0.00%			
2	\$19,897.20	8.02%	\$19,897.20	8.02%	\$19,897.20	8.02%			
TOTAL	TOTAL \$119,897.20 48.30% \$119,897.20 48.30% \$19,897.20 8.02%								

Project	NHPP-009N(061)PM	NHPP-009N(061)PM				AGENDA ITEM
Number:				Contract ID:	220074	181S
Contractor :	CASWELL CONTRACT	CASWELL CONTRACTING, INC.			17669(04)	1015
				Highway No.:	US-1	83
Designer:	TETRA TECH			Div. / County.:	05 / WASHITA	
Description:		FACE, AND EROSION U Y. PROJECT LENGTH =			55 JUNCTION, EXT	END
Contract Amount:	\$22,127,352.53	Funds Available:	\$2	23,391,160.63	Funds Paid(%):	67%
Change Order	4	Original Time Used:		120%	Revised Time Used:	120%

Request approval of Change Order No. 4 for an additional appropriation in the amount of \$195,000.00.

Site Requirement: This change provides payment for the estimated overrun of the solid slab sodding pay item required to provide adequate permanent erosion control on all disturbed areas of the project due to more areas being disturbed than estimated.

OVERRUN ITEM \$195,000.00

Solid Slab Sodding (Estimated) 100,000.00 SY \$1.95 /SY \$195,000.00

	CHANGE ORDER ACTIONS								
CHANGE ORDER NO.	(+) Overrun (-) Underrun Amount (S)	%	Appropriated Amount (\$)	%	Supplemental Agreement Amount(\$)	%			
1	\$1,180,000.00	5.33%	\$1,180,000.00	5.33%	\$0.00	0.00%			
2	\$65,738.50	0.30%	\$65,738.50	0.30%	\$65,738.50	0.30%			
3	\$18,069.60	0.08%	\$18,069.60	0.08%	\$18,069.60	0.08%			
4	\$195,000.00	0.88%	\$195,000.00	0.88%	\$0.00	0.00%			
TOTAL	\$1,458,808.10	6.59%	\$1,458,808.10	6.59%	\$83,808.10	0.38%			

Project	ACSTP-277C(043)UR /	ACSTP-277C(043)UR / ACSTP-277D(044)UR /				AGENDA ITEM
Number:	TAP-277D(041)TP			Contract ID:	180122	181T
Contractor :	THE CUMMINS CONS	THE CUMMINS CONSTRUCTION CO., INC.			29799(04)	1011
				Highway No.:	CITY ST	REET
Designer:	GARVER ENGINEERII	NG		Div. / County.:	06 / WOODWARD	
Description:		FACE, AND BRIDGE CI KTEND SOUTH IN WOO		`	· · · · · · · · · · · · · · · · · · ·	ES
Contract Amount:	\$8,553,070.73	Funds Available:	\$	9,030,448.75	Funds Paid(%):	97%
Change Order	10	Original Time Used:		176%	Revised Time Used:	102%

Request approval of Change Order No. 10 for a supplemental agreement and an additional appropriation in the amount of \$665,403.14.

Site Requirement: This change provides payment for the negotiated settlement of a claim submitted by the contractor for the unrecoverable expenses and lost overhead incurred as a result of numerous utility related delays experienced during construction. Funding for this change will be non-participating in nature.

#### NEW ITEM (NON-PARTICIPATING)

\$665,403.14

Negotiated Settlement of Contr's Claim

1.00 LS \$665,403.14 /LS \$665,403.14

	CHANGE ORDER ACTIONS							
CHANGE ORDER NO.	(+) Overrun (-) Underrun Amount (\$)	%	Appropriated Amount (\$)	%	Supplemental Agreement Amount(\$)	%		
1	-\$15,932.25	-0.19%	\$0.00	0.00%	\$0.00	0.00%		
2	-\$1,302.50	-0.02%	\$0.00	0.00%	\$0.00	0.00%		
3	\$0.00	0.00%	\$0.00	0.00%	\$0.00	0.00%		
4	\$29,061.18	0.34%	\$29,061.18	0.34%	\$0.00	0.00%		
5	\$46,153.71	0.54%	\$46,153.71	0.54%	\$0.00	0.00%		
6	\$69,748.20	0.82%	\$69,748.20	0.82%	\$0.00	0.00%		
7	\$329,914.93	3.86%	\$329,914.93	3.86%	\$127,323.68	1.49%		
8	\$2,500.00	0.03%	\$2,500.00	0.03%	\$2,500.00	0.03%		
10	\$665,403.14	7.78%	\$665,403.14	7.78%	\$665,403.14	7.78%		
TOTAL	\$1,125,546.41	13.16%	\$1,142,781.16	13.36%	\$795,226.82	9.30%		

## STATEMENT OF OVERRUNS AND UNDERRUNS ON PROJECTS APPROVED BY THE CONSTRUCTION DIVISION FOR FINAL PAYMENT THE MONTH OF OCTOBER, 2023

Project	County Name	Contract Amount		Overrun		Percent Overrun	Explanation of Overrun or 10% or more Underrun
CIRB-267C(080)RB	SEMINOLE	\$3,921,365.94	\$4,507,480.07	\$586,114.13	\$0.00		Overrun excavation and paving
E-SAP-4000(179)ES	POTTAWATOMIE	\$157,506.88	\$108,953.92	\$0.00	(\$48,552.96)	0.00%	Underrun traffic control
HSIPG-4000(148)TR	OKMULGEE	\$2,337,500.00	\$2,197,928.07	\$0.00	(\$139,571.93)	0.00%	
NHPP-013N(178)PM/NHPPI- 4000(093)PM	MCINTOSH	\$6,372,213.91	\$6,331,804.36	\$0.00	(\$40,409.55)	0.00%	
NHPP-017N(063)	WOODWARD	\$12,326,684.39	\$11,891,291.72	\$0.00	(\$435,392.67)	0.00%	
NHPP-030N(079)PM	NOWATA	\$5,277,000.00	\$5,617,569.98	\$340,569.98	\$0.00	6.45%	Asphalt binder adjustment
NHPP-CRRS(009)(008)PM	DELAWARE	\$5,987,000.00	\$6,100,106.84	\$113,106.84	\$0.00	1.89%	Smoothness bonus and asphalt binder adjustment
SBR-020N(051)SB	JACKSON	\$1,763,596.68	\$1,417,636.21	\$0.00	(\$345,960.47)	0.00%	Underrun bridge repair and erosion control
SBR-225C(103)SB	GARVIN	\$644,995.56	\$758,015.03	\$113,019.47	\$0.00	17.52%	Overrun bridge repair and traffic control
SBR-239C(039)SB	LATIMER	\$228,415.00	\$212,293.50	\$0.00	(\$16,121.50)	0.00%	
SBR-263N(081)SB	POTTAWATOMIE	\$738,798.35	\$650,173.57	\$0.00	(\$88,624.78)	0.00%	Underrun paving and traffic control
SSP-211C(080)RW	CHEROKEE	\$415,400.00	\$408,000.00	\$0.00	(\$7,400.00)	0.00%	
SSR-219N(095)SR	CREEK	\$2,530,020.83	\$2,560,685.10	\$30,664.27	\$0.00	1.21%	Smoothness bonus and overrun paving and traffic control
SSR-231B(048)SR	HASKELL	\$1,483,852.29	\$1,353,838.61	\$0.00	(\$130,013.68)	0.00%	
SSR-236B(111)SR	KAY	\$1,384,720.00	\$1,342,852.72	\$0.00	(\$41,867.28)	0.00%	
STP-102B(025)SS	ALFALFA	\$9,764,596.36	\$9,716,532.38	\$0.00	(\$48,063.98)	0.00%	
STP-215D(031)CI	COAL	\$1,017,103.91	\$1,264,263.00	\$247,159.09	\$0.00	24.30%	Standby compensaton, overrun borrow and steel
STP-229C(017)PM	HARMON	\$1,939,045.70	\$2,115,114.71	\$176,069.01	\$0.00	9.08%	Overrun paving and erosion control
STP-272N(358)IG	TULSA	\$479,000.00	\$643,914.71	\$164,914.71	\$0.00	34.43%	Overrun paving and asphalt binder adjustment
STP-277B(049)PM	WOODWARD	\$4,704,817.66	\$4,836,629.77	\$131,812.11	\$0.00	2.80%	Fuel and asphalt binder adjustments
TAP-206D(071)TP	BLAINE	\$681,904.20	\$708,153.70	\$26,249.50	\$0.00	3.85%	Overrun sodding, drainage and traffic control
Grand Total		\$64,155,537.66	\$64,743,237.97	\$1,929,679.11	(\$1,341,978.80)		

### FOR COMMISSION MEETING PRESENTATION December 4, 2023

AGENDA ITEM NO.: 182

SUBJECT: Off-System Bridge Funding

LOCATION: All Districts – Statewide – Approve (428) Bridges to Participate in Off-

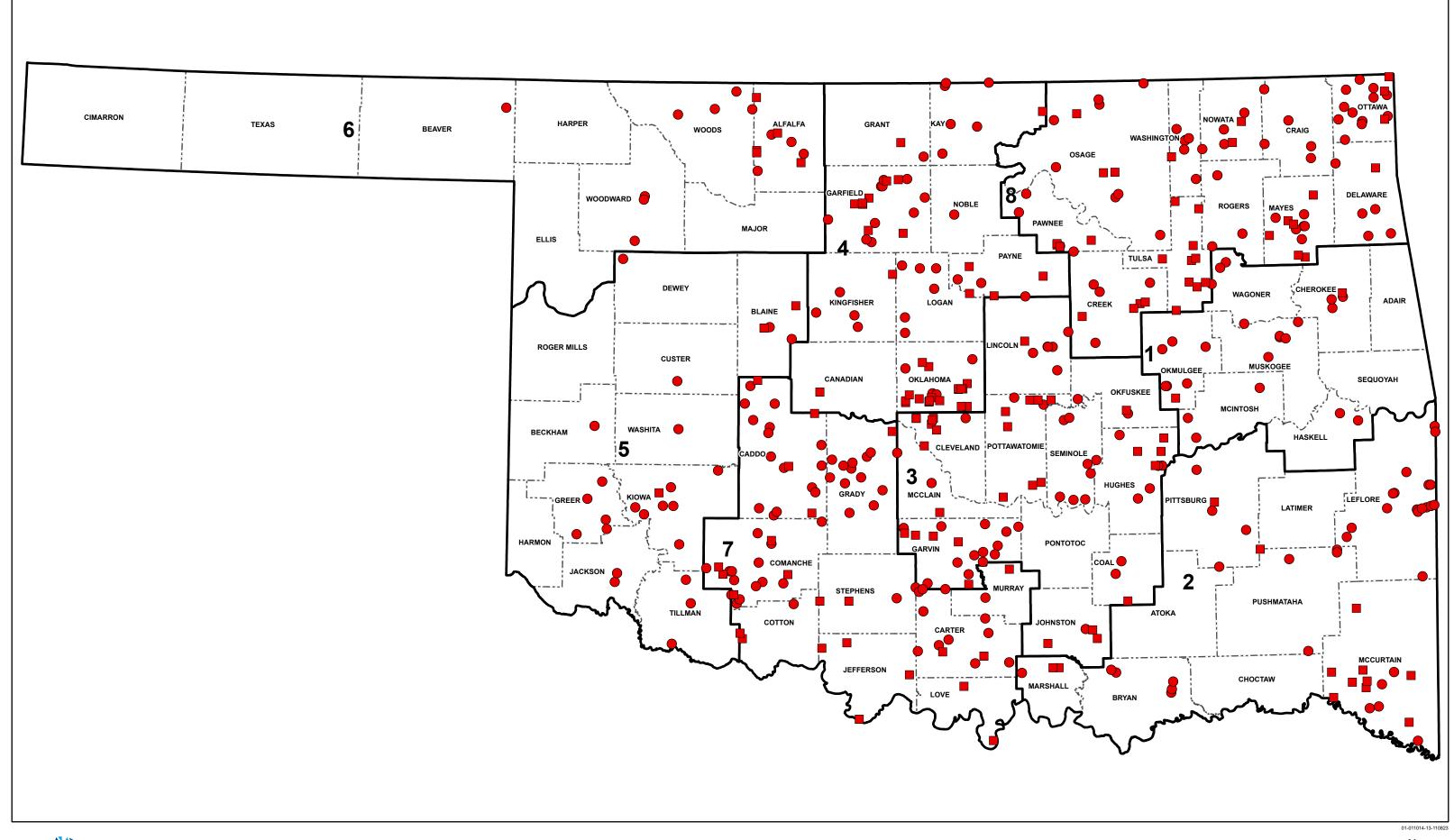
**System Scour Mitigation Bridge Program** 

Recognizing the importance of decreasing the number of Structurally Deficient (SD) bridges and improving the safety on county roads and city streets, the Department implemented the Scour Mitigation Program to address SD bridges located on Off-System. Using a portion of the Bridge Formula Program funding, the Department has established the Scour Mitigation Program with the goal of correcting deficiencies due to scour and remove them from the SD category.

With the goal of reducing the number of SD bridges on Off-System, under this program, all bridges with an SD rating associated with scour were considered. Of these bridges, 428 were identified with only scour related deficiencies. These bridges were grouped based on geographical regions. The estimated cost is \$13,723,881.50.

<b>ODOT District</b>	# of Bridges	Estimate Cost	
1	24	\$	633,345.00
2	50	\$	1,245,390.00
3	71	\$	2,710,495.00
4	70	\$	2,503,675.00
5	26	\$	427,455.00
6	16	\$	526,600.00
7	79	\$	2,636,499.00
8	92	\$	3,040,422.50
Total	428	\$ '	13,723,881.50

Approval is recommended





Leg

dge ( lvert (

Maintenance Di



COUNTY	NBI	Repair Estimate	ODOT District
ALFALFA	25600	\$2,500.00	6
ALFALFA	28237	\$16,600.00	6
ALFALFA	10257	\$28,300.00	6
ALFALFA	20634	\$70,090.00	6
ALFALFA	06779	\$16,300.00	6
ALFALFA	10640	\$44,160.00	6
ALFALFA	20632	\$74,660.00	6
ALFALFA	20633	\$77,940.00	6
ALFALFA	21159	\$32,100.00	6
BEAVER	07363	\$10,500.00	6
BECKHAM	06103	\$25,500.00	5
BLAINE	10972	\$17,000.00	5
BLAINE	18616	\$12,250.00	5
BLAINE	20988	\$47,510.00	5
BLAINE	05177	\$4,500.00	5
BRYAN	20262	\$59,540.00	2
BRYAN	01185	\$11,990.00	2
BRYAN	05209	\$22,470.00	2
BRYAN	05308	\$10,010.00	2
BRYAN	06474	\$30,180.00	2
CADDO	06123	\$9,525.00	7
CADDO	08302	\$17,235.00	7
CADDO	08374	\$36,504.00	7
CADDO	17422	\$24,750.00	7
CADDO	20435	\$16,130.00	7
CADDO	20489	\$18,710.00	7
CADDO	20987	\$63,700.00	7
CADDO	21026	\$30,580.00	7
CADDO	21284	\$9,705.00	7
CADDO	21331	\$163,600.00	7
CADDO	24256	\$6,750.00	7
CADDO	24805	\$33,350.00	7
CADDO	25229	\$20,650.00	7
CADDO	27099	\$30,730.00	7
CADDO	27827	\$261,000.00	7
CADDO	28319	\$23,000.00	7
CADDO	30359	\$8,100.00	7
CADDO	02521	\$29,625.00	
CADDO	02777	\$14,400.00	
CANADIAN	18951	\$34,450.00	
CARTER	20407	\$30,850.00	
CARTER	21047	\$18,650.00	
CARTER	21582	\$66,580.00	7
CARTER	21873	\$16,000.00	
CARTER	21903	\$8,287.00	
CARTER	22991	\$2,250.00	
CARTER	23003	\$15,403.00	7

CARTER	23203	\$970.00	7
CARTER	23347	\$581,640.00	7
CARTER	23973	\$9,425.00	7
CARTER	25691	\$13,600.00	7
CARTER	05739	\$7,250.00	7
CARTER	09748	\$15,561.00	7
CHEROKEE	09765	\$104,250.00	1
CHEROKEE	06088	\$33,625.00	1
CHEROKEE	27490	\$32,850.00	1
CHEROKEE	12120	\$25,450.00	1
CLEVELAND	20966	\$131,620.00	4
CLEVELAND	19572	\$35,000.00	4
CLEVELAND	19573	\$27,000.00	4
CLEVELAND	11519	\$12,930.00	3
CLEVELAND	14930	\$66,650.00	3
CLEVELAND	19418	\$25,730.00	3
CLEVELAND	28167	\$72,270.00	3
CLEVELAND	09754	\$18,930.00	3
COAL	19283	\$33,560.00	3
COAL	06140	\$13,250.00	3
COAL	07655	\$8,450.00	3
COMANCHE	17162	\$8,500.00	7
COMANCHE	19142	\$6,125.00	7
COMANCHE	20443	\$11,750.00	7
COMANCHE	21812	\$3,200.00	7
COMANCHE	22126	\$8,130.00	7
COMANCHE	24020	\$24,430.00	7
COMANCHE	24052	\$5,154.00	7
COMANCHE	24054	\$5,750.00	7
COMANCHE	24085	\$8,750.00	7
COMANCHE	25092	\$1,050.00	7
COMANCHE	25093	\$1,950.00	7
COMANCHE	25099	\$3,600.00	7
COMANCHE	25838	\$5,900.00	7
COMANCHE	26684	\$17,675.00	7
COMANCHE	26690	\$11,750.00	7
COMANCHE	01457	\$21,950.00	7
COMANCHE	05804	\$3,650.00	7
COMANCHE	06722	\$12,250.00	7
COMANCHE	07840	\$7,825.00	7
COTTON	12670	\$26,750.00	7
COTTON	07701	\$10,750.00	7
COTTON	07787	\$4,500.00	7
CRAIG	09027	\$51,000.00	8
CRAIG	20293	\$46,600.00	8
CRAIG	02605	\$24,275.00	8
CRAIG	01715	\$59,250.00	8
CRAIG	07187	\$28,000.00	8

CREEK	28406	\$8,000.00	8
CREEK	20822	\$96,350.00	8
CREEK	06640	\$24,375.00	8
CREEK	10924	\$9,000.00	8
CREEK	20776	\$42,200.00	8
CREEK	08031	\$29,000.00	8
CREEK	15394	\$39,125.00	8
CREEK	25015	\$47,625.00	8
CREEK	28410	\$27,625.00	8
CUSTER	20281	\$77,230.00	5
DELAWARE	06891	\$24,375.00	8
DELAWARE	31650	\$7,550.00	8
DELAWARE	01536	\$18,800.00	8
DELAWARE	30886	\$29,250.00	8
DELAWARE	16613	\$24,300.00	8
DELAWARE	20153	\$22,365.00	8
DEWEY	19641	\$12,250.00	5
GARFIELD	01966	\$22,900.00	4
GARFIELD	20107	\$21,900.00	4
GARFIELD	13966	\$12,200.00	4
GARFIELD	13965	\$16,420.00	4
GARFIELD	17059	\$7,900.00	4
GARFIELD	05542	\$48,200.00	4
GARFIELD	10078	\$15,600.00	4
GARFIELD	26051	\$3,150.00	4
GARFIELD	13333	\$15,000.00	4
GARFIELD	13773	\$12,700.00	4
GARFIELD	14044	\$12,750.00	4
GARFIELD	14267	\$17,050.00	4
GARFIELD	17167	\$67,900.00	4
GARFIELD	19165	\$19,340.00	4
GARFIELD	20701	\$31,400.00	4
GARFIELD	23746	\$2,610.00	4
GARFIELD	23754	\$4,010.00	4
GARVIN	18415	\$13,780.00	3
GARVIN	19402	\$12,580.00	3
GARVIN	19586	\$8,190.00	3
GARVIN	19712	\$62,550.00	3
GARVIN	19750	\$19,590.00	3
GARVIN	19927	\$28,360.00	3
GARVIN	21517	\$11,850.00	3
GARVIN	23476	\$15,030.00	3
GARVIN	24143	\$24,860.00	3
GARVIN	24146	\$21,820.00	3
GARVIN	24208	\$21,940.00	3
GARVIN	24404	\$15,540.00	3
GARVIN	25937	\$14,400.00	3
GARVIN	05185	\$84,220.00	3

GARVIN	06999	\$19,230.00	3
GARVIN	07933	\$14,300.00	3
GARVIN	08393	\$24,430.00	3
GARVIN	09595	\$5,000.00	3
GRADY	11096	\$41,405.00	7
GRADY	12269	\$31,025.00	7
GRADY	17842	\$14,900.00	7
GRADY	20446	\$20,120.00	7
GRADY	20927	\$16,750.00	7
GRADY	21279	\$30,710.00	7
GRADY	21416	\$10,800.00	7
GRADY	21653	\$262,760.00	7
GRADY	22189	\$40,180.00	7
GRADY	23886	\$6,500.00	7
GRADY	32085	\$57,750.00	7
GRADY	08515	\$11,750.00	7
GRADY	09579	\$47,910.00	7
GRANT	04830	\$14,700.00	4
GRANT	22469	\$55,400.00	4
GREER	05134	\$5,750.00	5
GREER	08383	\$22,875.00	5
GREER	08842	\$16,950.00	5
GREER	09603	\$3,250.00	5
GREER	09003	\$5,750.00	5
HASKELL	20225	\$44,475.00	
HASKELL	05622	\$25,225.00	1
		\$80,085.00	<u>1</u> 3
HUGHES	20258	\$250,220.00	
HUGHES HUGHES	20795 22967	\$20,610.00	3
HUGHES		\$20,010.00	3
HUGHES	27707 04096	\$21,930.00	3
HUGHES	04097	\$17,470.00	3
		\$40,805.00	3
HUGHES	04098	\$15,050.00	3
HUGHES	05942	\$15,550.00	3
HUGHES JACKSON	07063	\$13,300.00	<u> </u>
	07728	\$2,625.00	
JACKSON	07730	\$11,350.00	5 7
JEFFERSON	06790	\$11,550.00	7
JEFFERSON JEFFERSON	23221 23294	\$3,750.00	7
JEFFERSON	23294	\$11,125.00	7
JOHNSTON	10808	\$29,950.00	3
JOHNSTON	20597	\$13,280.00	3
		\$13,280.00	
JOHNSTON JOHNSTON	20598	\$20,660.00	3
	08642	\$20,000.00	
KAY	01465	\$10,000.00	4
KAY	11870	\$6,720.00	4
KAY	26311	φυ,720.00	4

KAY	09979	\$37,900.00	4
KAY	16268	\$157,400.00	4
KINGFISHER	19709	\$29,200.00	4
KINGFISHER	15131	\$82,900.00	4
KINGFISHER	20825	\$77,465.00	4
KINGFISHER	00466	\$5,450.00	4
KINGFISHER	15410	\$8,700.00	4
KIOWA	11044	\$10,000.00	5
KIOWA	21562	\$11,130.00	5
KIOWA	22215	\$3,375.00	5
KIOWA	22244	\$9,250.00	5
KIOWA	26756	\$10,750.00	5
KIOWA	29694	\$12,850.00	5
KIOWA	06771	\$10,250.00	5
KIOWA	06122	\$18,000.00	5
LEFLORE	12970	\$10,340.00	2
LEFLORE	23984	\$7,950.00	2
LEFLORE	29590	\$24,900.00	2
LEFLORE	04816	\$39,860.00	2
LEFLORE	04853	\$43,950.00	2
LEFLORE	05690	\$8,100.00	2
LEFLORE	06011	\$36,060.00	2
LEFLORE	06027	\$31,400.00	2
LEFLORE	06028	\$9,560.00	2
LEFLORE	06029	\$30,960.00	2
LEFLORE	06030	\$10,600.00	2
LEFLORE	06279	\$53,945.00	2
LEFLORE	06392	\$32,370.00	2
LEFLORE	06517	\$36,850.00	2
LEFLORE	06908	\$22,690.00	2
LEFLORE	07095	\$26,680.00	2
LEFLORE	07199	\$22,250.00	2
LEFLORE	08168	\$6,800.00	2
LINCOLN	17671	\$47,450.00	3
LINCOLN	19942	\$74,880.00	3
LINCOLN	21321	\$66,825.00	3
LINCOLN	02575	\$8,420.00	3
LINCOLN	02824	\$13,300.00	3
LINCOLN	09571	\$13,250.00	3
LINCOLN	09620	\$33,960.00	3
LOGAN	26052	\$19,400.00	4
LOGAN	15161	\$124,920.00	4
LOGAN	02788	\$11,000.00	4
LOGAN	15044	\$71,400.00	4
LOGAN	12394	\$34,000.00	4
LOGAN	21791	\$14,750.00	4
LOGAN	13190	\$31,900.00	4
LOVE	21212	\$19,125.00	7

LOVE	06795	\$18,750.00	7
MARSHALL	21427	\$4,000.00	2
MARSHALL	21947	\$51,625.00	2
MARSHALL	04729	\$1,250.00	2
MAYES	03133	\$9,850.00	8
MAYES	08125	\$48,890.00	8
MAYES	06886	\$21,375.00	8
MAYES	07232	\$42,500.00	8
MAYES	21931	\$16,075.00	8
MAYES	05551	\$22,950.00	8
MAYES	07189	\$40,800.00	8
MAYES	10262	\$5,170.00	8
MAYES	10836	\$8,805.00	8
MAYES	23875	\$15,105.00	8
MAYES	11587	\$6,775.00	8
MAYES	23354	\$16,425.00	8
MCCLAIN	21045	\$67,380.00	3
MCCLAIN	21874	\$21,620.00	3
MCCLAIN	22798	\$84,495.00	3
MCCURTAIN	15223	\$13,100.00	2
MCCURTAIN	17136	\$31,760.00	2
MCCURTAIN	20599	\$14,480.00	2
MCCURTAIN	23430	\$12,750.00	2
MCCURTAIN	30249	\$58,660.00	2
MCCURTAIN	04850	\$34,060.00	2
MCCURTAIN	04963	\$45,190.00	2
MCCURTAIN	05228	\$2,550.00	2
MCCURTAIN	05772	\$12,350.00	2
MCCURTAIN	06004	\$36,350.00	2
MCCURTAIN	06265	\$20,550.00	2
MCCURTAIN	06273	\$19,460.00	2
MCCURTAIN	09466	\$21,250.00	2
MCCURTAIN	09699	\$15,750.00	2
MCINTOSH	20163	\$24,900.00	1
MCINTOSH	08329	\$29,600.00	1
MCINTOSH	06861	\$23,545.00	1
MURRAY	20767	\$34,500.00	7
MURRAY	06143	\$41,500.00	7
MUSKOGEE	10929	\$26,500.00	1
MUSKOGEE	15136	\$15,550.00	1
MUSKOGEE	11984	\$23,450.00	1
MUSKOGEE	20189	\$17,600.00	1
MUSKOGEE	30501	\$23,250.00	1
NOBLE	20834	\$111,000.00	4
NOWATA	20250	\$15,200.00	8
NOWATA	24981	\$8,790.00	8
NOWATA	20159	\$4,860.00	8
NOWATA	32730	\$26,200.00	8

NOWATA	23357	\$42,800.00	8
NOWATA	32711	\$19,775.00	8
OKFUSKEE	14228	\$26,700.00	3
OKFUSKEE	21589	\$64,230.00	3
OKFUSKEE	05611	\$30,840.00	3
OKLAHOMA	19783	\$44,300.00	4
OKLAHOMA	13533	\$12,750.00	4
OKLAHOMA	19192	\$144,700.00	4
OKLAHOMA	08938	\$13,700.00	4
OKLAHOMA	05081	\$41,450.00	4
OKLAHOMA	07482	\$36,900.00	4
OKLAHOMA	09957	\$14,120.00	4
OKLAHOMA	11879	\$40,800.00	4
OKLAHOMA	12089	\$26,700.00	4
OKLAHOMA	12206	\$18,300.00	4
OKLAHOMA	13136	\$28,700.00	4
OKLAHOMA	14997	\$73,150.00	4
OKLAHOMA	18197	\$33,370.00	4
OKLAHOMA	18872	\$13,740.00	4
OKLAHOMA	19409	\$54,750.00	4
OKLAHOMA	20202	\$74,400.00	4
OKLAHOMA	23443	\$4,300.00	4
OKLAHOMA	26203	\$35,700.00	4
OKLAHOMA	28456	\$37,400.00	4
OKLAHOMA	08286	\$8,100.00	4
OKLAHOMA	20724	\$2,500.00	4
OKLAHOMA	24369	\$73,600.00	4
OKMULGEE	16428	\$41,750.00	1
OKMULGEE	09008	\$13,750.00	1
OKMULGEE	16462	\$26,675.00	1
OKMULGEE	13294	\$12,875.00	1
OKMULGEE	22073	\$11,850.00	1
OKMULGEE	20295	\$13,200.00	1
OKMULGEE	11699	\$26,975.00	1
OSAGE	08238	\$12,375.00	8
OSAGE	02820	\$26,375.00	8
OSAGE	06822	\$5,625.00	8
OSAGE	24392	\$11,250.00	8
OSAGE	21295	\$2,870.00	8
OSAGE	03691	\$27,500.00	8
OSAGE	09557	\$8,460.00	8
OSAGE	02051	\$10,500.00	8
OSAGE	02369	\$7,285.00	8
OSAGE	14693	\$6,480.00	8
OSAGE	14743	\$5,440.00	8
OTTAWA	21030	\$67,375.00	8
OTTAWA	06903	\$16,600.00	8
OTTAWA	07234	\$44,220.00	8

OTT AVAIA	07000	Ф7.4E0.00	
OTTAWA	07238	\$7,150.00	8
OTTAWA	06604	\$20,500.00 \$9,000.00	8
OTTAWA	05527		8
OTTAWA	06007	\$43,750.00	8
OTTAWA	07361	\$19,100.00	8
OTTAWA	06896	\$29,500.00	8
OTTAWA	09275	\$140,000.00	8
OTTAWA	19756	\$14,600.00	8
OTTAWA	20972	\$31,250.00	8
OTTAWA	11597	\$21,250.00	8
OTTAWA	08699	\$48,800.00	8
OTTAWA	29899	\$18,250.00	8
OTTAWA	19012	\$276,137.50	8
PAWNEE	21282	\$57,325.00	8
PAWNEE	03694	\$58,000.00	8
PAWNEE	23949	\$18,420.00	8
PAWNEE	19882	\$44,750.00	8
PAWNEE	23286	\$51,125.00	8
PAWNEE	19909	\$7,550.00	8
PAWNEE	22747	\$7,500.00	8
PAYNE	04805	\$14,320.00	4
PAYNE	22168	\$34,000.00	4
PAYNE	06083	\$20,100.00	4
PAYNE	10805	\$39,380.00	4
PAYNE	11187	\$45,600.00	4
PAYNE	26183	\$25,640.00	4
PITTSBURG	26122	\$11,600.00	2
PITTSBURG	05674	\$11,500.00	2
PITTSBURG	06139	\$18,160.00	2
PITTSBURG	06686	\$15,710.00	2
PITTSBURG	07230	\$4,000.00	2
POTTAWATOMIE	13367	\$17,970.00	3
POTTAWATOMIE	15442	\$22,760.00	3
POTTAWATOMIE	18831	\$90,650.00	3
POTTAWATOMIE	19915	\$46,570.00	3
POTTAWATOMIE	21683	\$404,155.00	3
POTTAWATOMIE	23526	\$33,640.00	3
POTTAWATOMIE	23529	\$30,110.00	3
POTTAWATOMIE	24235	\$75,210.00	3
POTTAWATOMIE	06660	\$14,150.00	3
POTTAWATOMIE	06810	\$15,820.00	3
POTTAWATOMIE	09619	\$17,450.00	3
PUSHMATAHA	29867	\$98,580.00	2
PUSHMATAHA	03820	\$26,240.00	2
PUSHMATAHA	04287	\$23,960.00	2
PUSHMATAHA	08139	\$33,100.00	2
PUSHMATAHA	09024	\$17,950.00	2
ROGERS	07136	\$7,500.00	8
	1000	\$1,000.00	<u>~</u>

ROGERS	09640	\$10,700.00	8
ROGERS	31198	\$16,600.00	8
SEMINOLE	01782	\$28,990.00	3
SEMINOLE	01954	\$18,030.00	3
SEMINOLE	05894	\$17,580.00	3
SEMINOLE	06687	\$12,800.00	3
SEMINOLE	06701	\$16,300.00	3
SEMINOLE	06995	\$12,400.00	3
SEMINOLE	07241	\$24,940.00	3
		\$18,010.00	3
SEMINOLE	09953	\$22,500.00	<u> </u>
STEPHENS	24591	\$5,250.00	
STEPHENS	24905		7
STEPHENS	25435	\$29,190.00	7
STEPHENS	01697	\$16,500.00	7
TILLMAN	20236	\$13,900.00	5
TILLMAN	21804	\$40,975.00	5
TILLMAN	07023	\$750.00	5
TULSA	18471	\$44,250.00	8
TULSA	05378	\$52,700.00	8
TULSA	06624	\$30,250.00	8
TULSA	06639	\$26,050.00	8
TULSA	09005	\$33,875.00	8
TULSA	11577	\$31,100.00	8
TULSA	13337	\$44,850.00	8
TULSA	16274	\$27,925.00	8
TULSA	18991	\$40,500.00	8
TULSA	19665	\$33,125.00	8
TULSA	20112	\$63,875.00	8
WAGONER	21013	\$5,300.00	1
WAGONER	21011	\$4,800.00	1
WAGONER	11075	\$25,900.00	1
WASHINGTON	02671	\$33,550.00	8
WASHINGTON	21083	\$134,650.00	8
WASHINGTON	19944	\$45,900.00	8
WASHINGTON	21108	\$54,900.00	8
WASHINGTON	20187	\$91,800.00	8
WASHINGTON	19426	\$3,500.00	8
WASHINGTON	06618	\$5,100.00	8
WASHITA	07543	\$21,485.00	5
WOODS	19304	\$29,700.00	6
WOODS	22184	\$7,900.00	6
WOODS	23394	\$64,750.00	6
WOODS	14808	\$37,700.00	6
WOODWARD	26132	\$6,900.00	6
WOODWARD	20409	\$6,500.00	6

## FOR COMMISSION MEETING PRESENTATION DECEMBER 4, 2023

AGENDA ITEM NO.: 183

SUBJECT: Proposed Bid Openings

LOCATION: Statewide

This item consists of the final January 2024 bid opening for \$109,815,274, the tentative February 2024 bid opening for \$101,021,042, and the tentative March 2024 bid opening for \$102,068,767.

PROJECTS AWARDED		PROJECTS AWARDED						
LETTING MON	NTH		TOTAL	LETTING MO	NTH		TOTAL	
NOVEMBER	2021	\$	115,159,093	NOVEMBER	2022	\$	82,714,369	
DECEMBER	2021	\$	-	DECEMBER	2022	\$	193,065,639	
JANUARY	2022	\$	105,912,002	JANUARY	2023	\$	70,369,376	
FEBRUARY	2022	\$	101,892,375	FEBRUARY	2023	\$	101,494,245	
MARCH	2022	\$	138,078,068	MARCH	2023	\$	96,206,607	
APRIL	2022	\$	75,343,267	APRIL	2023	\$	162,985,989	
MAY	2022	\$	70,083,891	MAY	2023	\$	117,028,015	
JUNE	2022	\$	115,014,901	JUNE	2023	\$	60,732,220	
JULY	2022	\$	175,682,771	JULY	2023	\$	156,033,869	
AUGUST	2022	\$	227,040,779	AUGUST	2023	\$	73,717,976	
SEPTEMBER	2022	\$	279,553,047	SEPTEMBER	2023	\$	106,437,341	
OCTOBER	2022	\$	203,822,994	OCTOBER	2023	\$	100,048,475	
TOTAL		\$	1,607,583,188	TOTAL		\$	1,320,834,122	

Approval is recommended

#### FINAL JANUARY 2024 BID OPENING

JobPiece	CD Highway	MILES	Adv Con	Federal		Other	Tota
32985 (04)	5 ENHAN	0.000	0.00	1,227.00	0.00	1,747,773.00 (B)	1,749,000.0
BECKHAM	PEDESTRIAN / BI	IKE IMPROVEMENTS ETSCAPE PHASE 1				(1)	
34258 (04)	5 SH006 GRADE, DRAIN &	0.330 SURFACE	6,397,752.20	0.00	1,599,438.05	0.00	7,997,190.2
BECKHAM		MILE SOUTH OF 7TH	ST AND EXTD NORTH				
		-40B IN ELK CITY (111) PM					
38008 (04)	5 SH006	0.150	377,106.45	0.00	0.00	94,276.61	471,383.0
	· ·	IKE IMPROVEMENTS		mo 7mm cmpmm		(B)	
BECKHAM	INTERSECTION.	ETSCAPE ON S MAIN S	TREET FROM 5TH STREET	TO 7TH STREET			
- — — —							
34331 (04)	5 ISO40	0.010	0.00	0.00	2,544,945.46	0.00	2,544,945.4
CADDO	BRIDGE REHABILI I-40 OVER UNNAM	MED CREEK, 11.7 MI.	E. OF JCT SH-58				
	SBR -4000	(162) SB					
	4 CT ST	0.000	800,000.00	0.00	0.00	311,911.55	 1,111,911.5
37303(04)	RESURFACE	0.000	300,000.00	0.00	0.00	(B)	1,111,311.3
CANADIAN	PIEDMONT: 164TH PIEDMONT RD TO		ROM CEMETERY RD. TO P	EDMONT RD AND FR	OM		
		(106) AG					
32945 (04)	7 US070A	0.350	274,297.20	0.00	0.00	0.00	274,297.2
CARTER		FOR COMPLIANCE	AST.35 MI. TO HEWITT S	CM (MII CON)			
CARIER	US-70A: FROM UC	21. SH-76S/US-70A E	ASI.33 MI. 10 HEWIII S	SI. (WILSON)			
- — — –	STP -210C	(075) AD					
33535 (04)	7 COBRGE BRIDGE & APPROA	0.000	307,201.00	0.00	0.00	924,494.85 (A)	1,231,695.8
CARTER			AYOU CREEK, 2.5 MILES	NORTH			
	& 4.0 MILES EAS STP -210C	ST OF JCT US-70/SH- (107) CI	76				
	7 US077				537,339.00	0.00	2,686,695.0
	GRADE, DRAIN &						
CARTER		E IMPROVEMENTS ON E OF SH-142, EXTEND N	AST SIDE OF NB EXPWY I . 0.25 MIS.	IN ARDMORE, FROM			
	NHPP -210N	(108) PM					
34811 (04)	2 US271	7.000	0.00	0.00	12,073,085.78	0.00	12,073,085.7
CHOCTAW	RESURFACE US-271: BEGIN A	AT THE STATE LINE,	EXTEND NORTH 7.0 MI				
	0141	(100)					
34812 (04)	2 US271 RESURFACE	2.130	0.00	0.00	5,978,144.28	0.00	5,978,144.2
CHOCTAW	US-271: BEGIN 7	7.0 MI NORTH OF STA	TE LINE, EXTEND NORTH	2.13 MI			
	SSP -014N	(125) PM					
24826(04)	6 CO RD	3.000	0.00	100,000.00	0.00		1,990,036.1
	RESURFACE					(A)	
CIMARRON	CO RD EW-31 FRO	OM TEXAS C/L, EXTE	ND 2.0 MILES WEST TO 1	NS-53 THEN 1.0 MI	LE		
	STP	<u>(060)</u> <u>CI</u>					
34241 (04)	6 US056	11.370	0.00	0.00	3,675,242.60	0.00	3,675,242.6
CIMARRON	RESURFACE US-56: BEGIN 11	L MILES EAST OF JCT	US-64E, EXTEND EAST 1	11.37 MILES			
	ggp 212p	(034) 07					
	SSR -213B				1,070,492.15		1 070 402 1
36465 (04)	3 IS035 RESURFACE	1.100	0.00	0.00	1,0/0,492.15	0.00	1,0/0,492.1
CLEVELAND	I-35: FROM 1.8	MILES NORTH OF THE	MCCLAIN COUNTY LINE,	EXTEND NORTH 1.1			
	MILES SSR -3500	(159) SR					
31803(04)	7 COBRGE	0.080	287,305.00	0.00	0.00	3,088,290.10	3,375,595.1
	BRIDGE & APPROA					(A)	
GRADY	BRIDGE AND APPE MILES EAST OF 3		ER WASHITA RIVER, 1.7	MILES SOUTH AND	4.5		
		(119) CI					

#### Page 2 of 3 OKLAHOMA DEPARTMENT OF TRANSPORTATION JBP\_LETTEMP\_BID.rpt

#### FINAL JANUARY 2024 BID OPENING

JobPiece	CD Highway	MILES	Adv_Con	Federal	State	Other	Tota
36163(04)	5 US062	8.000	0.00	0.00	7,073,750.63	0.00	7,073,750.6
	RESURFACE						
JACKSON	US-62, BEGIN 2.	.36 MI EAST C	OF THE US-283 JCT AND EXTENT	EAST 8.00 MI			
	SSR020N	(059)	BR				
32944 (04)	7 SH032	0.500	379,076.94	0.00	0.00	0.00	379,076.9
	A.D.A. PROJECTS						
JEFFERSON	SH-32: FROM US-	-81, EXT. EAS	T 0.50 MILES (RYAN)				
	STP -234C	(052)	ND.				
29945 (04)	2 COBRGE	0.040	400,000.00	0.00	0.00	783,549.32	1,183,549.3
	BRIDGE & APPROA					(A)	
LATIMER			CREEK ON NS-446 (ROLLING HILI ·1. LN 111. NBI 12017	S ROAD), 2.5 MI V	V OF		
			ri				
32965 (04)	2 SH063	10.000	0.00	0.00	796,669.50	0.00	796,669.50
	RESURFACE						
LEFLORE	SH-63: BEGIN 5.	.0 MI EAST OF	US-271 JCT, EXTEND EAST 10.	0 MI			
	SSR -240C	(106)	SR				
26343 (04)	2 US259	7.200	15,794,522.99	0.00	6,769,081.28	0.00	22,563,604.2
	GRADE, DRAIN, BRI	DGE & SURFAC	Œ				
MCCURTAIN	US-259: BEG API	PROX 8.0 MILE	NORTH OF TEXAS S/L & EXT NO	ORTH APPROX 7.2 MI	ILE		
	NHPP -016N	(018) E	'P				
31894 (04)	7 SH110	0.200		0.00	235,414.65	0.00	1,177,073.23
	BRIDGE & APPROF						
MURRAY	SH 110: OVER UN	INAMED CREEK	2.3 MIS. NE. OF DOUGHERTY				
	STP -250C	(045)	PM				
33428 (04)	4 SH108	5.050	661,387.00	0.00	0.00	0.00	661,387.00
33120(01)	RESURFACE	0.000	552,251151				552,55115
PAYNE	SH-108: FROM E	SETH ST (MEHA	N RD) NORTH TO SH-51				
	STP -260C	(053) 3	3P				
	4 SH108	7.500		0.00	776,630.20	0.00	776,630.20
31333 (31,	RESURFACE	,,,,,,			,,,,,,,,,,,,,,,,,,,,,,,,,,,,,,,,,,,,,,,		,,,,,,,,,,,,,,,,,,,,,,,,,,,,,,,,,,,,,,,
PAYNE	SH-108: FROM SF	i-51 NORTH TO	E BURKHART STREET IN GLENCO	Œ			
	SSR -260C	(077)	SR.				
35168 (04)	4 US177	6.800		0.00	4,069,945.05	0.00	4,069,945.0
,	RESURFACE				, ,		, ,
PAYNE	US-177: FROM SE	I-33 JCT NORT	H APPROX 6.8 MILES TO MAIN S	ST			
	SSR -260B	(097)	SR.				
32989 (04)	2 ENHAN	0.000		0.00		366,372.99	1,013,108.99
3_303 (01,	PEDESTRIAN / BI		· ·			(B)	, , , , , , , , , , , , , , , , , , , ,
PITTSBURG	MCALESTER: WATE	ERWAY TRAIL					
	TAP -261E	(093)	פי				
	3 CTBRGE	0.000	1,000,000.00	0.00		1,074,867.28	2,074,867.28
36455 (04)			_,,,,,,,,,,,,,,,,,,,,,,,,,,,,,,,,,,,,,,			(B)	_,,
36455 (04)	BRIDGE & APPROF	TCIIIIO		F EAST MAIN AND			
	BRIDGE & APPROA	ROACHES OVER	SHAWNEE CREEK AT THE JCT. OF				
	BRIDGE & APPROA BRIDGE AND APPR TUCKER STREET 1	ROACHES OVER IN SHAWNEE (N	IBI 02810)				
POTTAWATOMIE	BRIDGE & APPROA BRIDGE AND APPR TUCKER STREET I BRO	ROACHES OVER IN SHAWNEE (N	B				 1.392.336.50
	BRIDGE & APPROA BRIDGE AND APPR TUCKER STREET 1	ROACHES OVER IN SHAWNEE (N	IBI 02810)		1,392,336.50	0.00	1,392,336.50
POTTAWATOMIE	BRIDGE & APPROF BRIDGE AND APPR TUCKER STREET I BRO263B 1 US064 RESURFACE	ROACHES OVER IN SHAWNEE (N (100) C	B	0.00	1,392,336.50	0.00	1,392,336.50
POTTAWATOMIE	BRIDGE & APPROPER BRIDGE AND APPROPER STREET IN BRO 264 RESURFACE US-64: BEGIN AT	ROACHES OVER IN SHAWNEE (N	BEI 02810) BB	0.00	1,392,336.50	0.00	1,392,336.50
POTTAWATOMIE  35631(04)  SEQUOYAH	BRIDGE & APPROF BRIDGE AND APPE TUCKER STREET I BRO263B  1    US064 RESURFACE US-64: BEGIN AT SSR268C	ROACHES OVER IN SHAWNEE (N	EBI 02810)  EB				
POTTAWATOMIE	BRIDGE & APPROPER BRIDGE AND APPROPER STREET IN BRO 264 RESURFACE US-64: BEGIN AT	ROACHES OVER IN SHAWNEE (N	BEI 02810) BB		1,392,336.50		
POTTAWATOMIE  35631 (04)  SEQUOYAH  35604 (04)	BRIDGE & APPROPER STREET IN STREET IN SERVICE STREET SERVICE SERVICE STREET SERVICE STREET SERVICE STREET SERVICE SERVICE STREET SER	ROACHES OVER IN SHAWNEE (N	EBI 02810)  EB	0.00			
POTTAWATOMIE  35631(04)  SEQUOYAH	BRIDGE & APPROPERIUM AND APPRO	ROACHES OVER IN SHAWNEE (N	BEI 02810)  BE	0.00			
POTTAWATOMIE  35631(04)  SEQUOYAH  35604(04)  STEPHENS	BRIDGE & APPROPERIUM AND APPRO	ROACHES OVER IN SHAWNEE (N	EBI 02810)  EB	0.00 O BEECH AVE IN	1,960,802.84	0.00	1,960,802.84
POTTAWATOMIE  35631 (04)  SEQUOYAH  35604 (04)	BRIDGE & APPROPERIUM AND APPRO	ROACHES OVER IN SHAWNEE (N	BEI 02810)  BE	0.00 O BEECH AVE IN		0.00	

-019N (165)

SB

11/16/2023 8:52.22

### OKLAHOMA DEPARTMENT OF TRANSPORTATION FINAL JANUARY 2024 BID OPENING

Page 3 of 3 JBP\_LETTEMP\_BID.rpt

JobPiece	CD Highway	MILES	Adv_Con	Federal		Other	
34307(04) TULSA	8 US064 BRIDGE REHABILI US-64: 81ST W A		0.00 LES SE OSAGE COUNTY	0.00	3,510,204.00	0.00	3,510,204.00
	SBR -019N	(166) SB					
36612 (04)	8 ISO44 BRIDGE REPAIR	0.000	0.00	0.00	56,508.60	0.00	56,508.60
TULSA	BRIDGE NO. 7208	HT VEHICLE IMPAC 0056 X, NBI 194 (129) ES	F REPAIR AT I-44/49TH W #	AVE IN TULSA			
34313 (04)	8 US075 BRIDGE REHABILI	0.500	0.00	0.00	1,006,188.57	0.00	1,006,188.57
WASHINGTON			JUNCTION US 60 EAST				
	SBR -014N	(140) SB					
28460 (04)	6 COBRGE GRADE, DRAIN &	5.020 SURFACE	0.00	0.00	0.00	7,531,822.58 (A)	7,531,822.58
WOODWARD	CO RD ON EW-51, TO NS-201		AND EXTEND 5.0 MILES WES	ST			
35416(06)	9	0.000	1,736,558.32	0.00	434,139.58	0.00	2,170,697.90
STATEWIDE	ITS CONSTRUCTION ODOT CCTV PROJE VARIOUS LOCATION STP -299S	CT 2023 ONS					
33 PRO	JECTS	GRAND-TOTALS	32,152,957.68	101,227.00	59,747,694.72	17,813,394.41	109,815,273.81

OTHER FUNDING CATEGORIES:

(A) CO. IMPROVE. ROAD & BRIDGE

(B) LOCAL /CITY MATCHING FUNDS

PREPARED BY PROGRAMS DIVISION

8:52.22		JBP_LETTEMP_BID.rpt				
JobPiece	CD Highway MILES	Adv Con	Federal	State	Other	
36348 (04)	2 US069 1.810 RESURFACE	0.00	0.00	1,342,853.00	0.00	1,342,853.00
ATOKA	US-69: BEGIN 0.66 MILES SOUTH OF JC	T SH-3/SH-7, EXTEN	D NORTH 1.81 MILES			
	SSR -013N (228) SR					
35417 (04)	6 CO RD 7.000	0.00	500,000.00	0.00	4,300,000.00 (A)	4,800,000.0
BEAVER	RESURFACE EW 10 START AT SH23 EXT 7 MI WEST T	O NS132			, ,	
	STP -204C (042) CI					
29656 (04) CADDO	7 US281 0.650 PAVEMENT REHABILITATION US-281: FROM WILSON STREET IN HINTO	0.00 N N. 0.65 MILES TO		617,343.00	0.00	3,086,715.00
	STP -208B (110) PM					
32707 (04)	7 SH199 0.400	0.00	2,960,161.60	740,040.40	0.00	3,700,202.0
CARTER	BRIDGE & APPROACHES SH 199: OVER AN UNNAMED CREEK 9.8 M	IS. E. OF US 77				
	STP -210B (099) PM					
34287 (04)	3 SH003 7.880 RESURFACE	0.00	0.00	1,800,000.00	0.00	1,800,000.0
COAL	SH-3: FROM 7.4 MILES EAST OF PONTOT	OC COUNTY LINE, EA	ST 7.89 MILES			
	SSR -215N (049) SR					
19144 (04)	7 CT ST 0.000	0.00	6,826,000.00	0.00	4,705,359.22 (B)	11,531,359.2
COMANCHE	GRADE, DRAIN & SURFACE GORE BOULEVARD FROM 67TH STREET TO (S-31)	82ND STREET IN LAW	TON			
	STP -116B (059) MS		2,560,960.00		0.00	3,201,200.0
COMANCHE	SAFETY IMPROVEMENT US-62: FROM 82ND ST. IN LAWTON E. T		2,300,300.00	010/210.00	0.00	3,201,200.0
	NHPP -020N (058) PM					
36289 (04)	7 IS044 0.100 BRIDGE REHABILITATION	0.00	0.00	475,900.00	0.00	475,900.0
COMANCHE	I-44 OVER UNNAMED CREEK, 0.2 MIS. N SBR -4400 (128) SB	. OF JCT I-44/SH-4	9			
	_ — — — — — — — — —	0.00	11,222,050.99	15,305,512.49	0.00	26,527,563.4
DEWEY	GRADE, DRAIN & SURFACE US 270: BEGIN 8.4 MI SE OF THE SH-5			, ,		, ,
	NHPP -017N (078) FP					
17671 (35)	5 US270 3.250	0.00	14,984,000.00	3,746,000.00	0.00	18,730,000.00
DEWEY	GRADE, DRAIN & SURFACE US-270: BEGIN 6.35 MILES NW OF THE	SH-58 JCT AND EXT	SE 3.25 MILES			
	NHPP -017N (301) FP					
33513 (04)	5 COBRGE 0.040 BRIDGE & APPROACHES		350,000.00	0.00	253,597.45 (A)	603,597.45
DEWEY	CO BR OVER TEEPEE CR ON D0705 2.3 M STP -222C (043) CI	I S & 1.8 MI E OF	CAMARGO			
 31136(04)	6 COBRGE 0.070	0.00	640,000.00		160,000.00	800,000.0
ELLIS	BRIDGE & APPROACHES BRIDGE & APPROACHES ON EW-56 OVER W 1.8 MILES EAST OF SHATTUCK CN 048	ILLOW CREEK, 5.0 M	ILES SOUTH &		(A)	
26374(04) GARFIELD	4 US060 4.380  PAVEMENT REHABILITATION  US 60: FROM CHESTNUT AVE. IN ENID N	0.00 . APPROX. 4.4 MILE	, ,	1,200,000.00	0.00	6,000,000.0
	STP -224B (056) PM					
 37910(04)	7 CT ST 0.000	0.00	500,000.00		0.00	500,000.00
GRADY	RESURFACE TUTTLE: CIMARRON ROAD RESURFACE FRO	M PINE STREET NORT	H TO TYLER DRIVE			
	CMD -226G (115) AG					

-226C (115) AG

OKLAHOMA DEPARTMENT OF TRANSPORTATION TENTATIVE FEBRUARY 2024 BID OPENING

Page 2 of 2 JBP\_LETTEMP\_BID.rpt

JobPiece	CD Highway	MILES	Adv_Con	Federal	State	Other	Total
30469(04)	7 COBRGE	0.200	0.00	720,103.00	0.00	348,168.00	1,068,271.00
	BRIDGE & APPRO	DACHES				(A)	
JEFFERSON			6) OVER TRIBUTARY TO BEAVE	ER CREEK, 2.3 MILE	S		
		MILES SOUTH OF					
	_ STP	O (060) CI				- — — — -	
34359(04)	4 US177	7.400	0.00	0.00	3,000,000.00	0.00	3,000,000.00
	RESURFACE						
KAY	US-177: FROM I	ORY CREEK NORTH	TO I-35				
	SSR2360	C (124) SR	- — — — — — -				
31857 (04)	4 COBRGE	0.060	0.00	1,000,344.00	0.00	1,312,500.00	2,312,844.00
	BRIDGE & APPRO	DACHES				(A)	
KINGFISHER	BRIDGE AND API	PROACHES ON EW	79.5 OVER UNCLE JOHN CREEK	, 0.2 MILES NORT	н		
	AND 0.7 MILES	EAST OF JCT SH	-33/US-81 CN 79 D1				
	STP -237I	O (095) CI					
34279 (04)	2 US059	0.400	0.00	0.00	1,350,548.00	0.00	1,350,548.00
34273(04)	BRIDGE REHABII		0.00	0.00	2,000,010.00	0.00	2,550,515.00
LEFLORE		EEK, 1.92 W OF	TCT US-259				
	00 00 01211 012		301 00 203				
	SBR -2401	N (116) SB					
22467704	1 770060	6 000	0.00	5,098,131.20	1 274 522 90	0.00	6,372,664.00
33467 (04)	1 US069	6.880	0.00	5,096,131.20	1,274,532.60	0.00	6,372,664.00
MCINTOSH	RESURFACE	44 MT C OF TOR	CH 150 N 6 00 MT				
MCINTOSH	US-69: FROM U.	.44 MI S OF JCT	SH-150, N. 6.88 MI.				
	NHPP -013N	N (234) PM					
		·					
31810(04)	6 COBRGE	0.260	0.00	800,000.00	0.00	275,069.00 (A)	1,075,069.00
	BRIDGE & APPRO					(/	
MAJOR			266 OVER INDIAN CREEK, 1.0	) MILES WEST AND 2	.5		
		F JCT. SH-58/US D (047) CI					
						- — — — -	
32826(04)	1	0.100	0.00	0.00	350,000.00	0.00	350,000.00
	BRIDGE WATER I	PROOF SEAL					
MUSKOGEE	DISTRICT 1 BR	DGE WATER PROOF	F SEAL				
	_ SSP251E	F (166) PM	- — — — — — -			- — — — -	
30571 (09)	1 US075	0.700	0.00	301,804.00	75,451.00	0.00	377,255.00
	RIGHT OF WAY	CLEARANCE					
OKMULGEE	US-75: US-75 A	AT PRESTON RD.	INTERSECTION, 7.00 MILES 1	NORTH OF US-62			
	EAST JCT. (RW	CLEARANCE)					
	NHPP -014N	N (141) RW					
34376(04)	1 US062	4.980	0.00	0.00	1,505,000.00	0.00	1,505,000.00
: - ( • - /	RESURFACE				, ,		, , 0
OKMULGEE		2.0 MI WEST OF	THE MUSKOGEE C/L, EXT EAST	5.0 MI TO SH-72	JCT		
			MUSKOGEE C/L. EXT E 5.75 M				
		C (062) SR					
					<u> </u>		
36624 (04)	8 US064	0.000	0.00	0.00	510,000.00	0.00	510,000.00
MITT CA	BRIDGE REPAIR		TANDAGE AE INITON 3155 /1555				
TULSA			IMPACT AT UNION AVE/US64	IN TULSA COUNTY			
		36 1448 X, NBI : N (164) ES	10074				
		(104) ES					

0.00 55,732,926.79 33,933,420.69 11,354,693.67 101,021,041.15

OTHER FUNDING CATEGORIES:

(A) CO. IMPROVE. ROAD & BRIDGE

24 PROJECTS GRAND-TOTALS

(B) LOCAL /CITY MATCHING FUNDS

PREPARED BY PROGRAMS DIVISION

11/16/2023		OKLAHOMA DEPAR	TMENT OF TRANSPORTATI	ON		Page 1 of 3
8:52.22		TENTATIVE MA	ARCH 2024 BID OPENING		JBP_	_LETTEMP_BID.rpt
JobPiece	CD Highway MILES	Adv Con	Federal	State	Other	Total
31208 (04)	4 COBRGE 0.070	0.00	360,000.00	0.00	90,000.00 (A)	450,000.00
CANADIAN		C ON EW-1050 (JENSEN RD) & S LINE AND 2.75 MI S OF I-40 CI	WALBAUM RD		ν,	
31036(04)	7 US077 0.200	0.00	1,081,038.67	270,259.67	0.00	1,351,298.34
CARTER	BRIDGE & APPROACHES US 77: OVER UNNAMED CREE  STP -210C (104)	CK 0.5 MIS. N. OF THE LOVE C	/L			
31037 (04)	7 SH053A 0.200		1,655,846.60	413,961.65	0.00	2,069,808.25
CARTER	GRADE, DRAIN & SURFACE SH 53A: OVER BIG BRANCH STP -210C (102)	CREEK O'FLOW 0.11 MIS. S. O	F SH 53			
35579 (04)	7 US070 0.200	0.00	1,274,077.44	318,519.36	0.00	1,592,596.80
CARTER	INTERSECTION SAFETY IMPF US-70: AT THE US-70/SH-7 STP -210B (105)	ROVEMENT 6 JUNCTION, 3.3 MIS. W. OF 1	US-70A JCT			
33745 (04)	2 CO RD 3.540		0.00	0.00	1,300,000.00 (A)	1,300,000.00
CHOCTAW		MI TO US-271 NEAR GRANT, O	K (OLD PARIS HIGHWAY)		()	
	CIRB -212D (054) -6 SH325 9.480	<del>RB</del>	2,853,100.00		0.00	2,853,100.00
CIMARRON	RESURFACE	NM S/L AND EXTEND E 9.48 M	I TO BOISE CITY			
	STP -213C (038)	3P				
30030 (04)	5 COBRGE 0.160 BRIDGE & APPROACHES	0.00	0.00	0.00	550,000.00 (A)	550,000.00
CUSTER	BRIDGE AND APPROACHES (E	W-094) OVER CROOKED CREEK, : R (E094&N210.1) [XTOWN BEAMS] RB				
30265 (04)	5 COBRGE 0.060	0.00	0.00	0.00	550,000.00 (A)	550,000.00
CUSTER	BRIDGE & APPROACHES CO RD(EW-103) OVER SOLDI STAFFORD (E106&N210.6) CIRB -220D (018)		ST & 1.0 MILE SOUTH O	F	<b>,</b> ,	
35800 (04)	5 US183 3.000 RESURFACE	0.00	800,000.00	0.00	0.00	800,000.00
CUSTER		STER C/L AND EXTEND NORTH 3.0	00 MILES.			
33846 (04)	3 SH145 1.000		4,404,078.98	1,101,019.75	0.00	5,505,098.73
GARVIN	BRIDGE & APPROACHES SH-145: OVER I-35					
		_ — — — — — —			- — — — -	
35188 (04)	7 US062 4.980 RESURFACE		2,585,820.00	0.00	0.00	2,585,820.00
GRADY		CAST OF I-44, EXTEND EAST 4.	98 MILES			
	_ <u>STP</u>		1,575,000.00		0.00	1,575,000.00
GRANT	RESURFACE SH-11A: FROM SH-11 EXTEN	ID NORTH 4.96 MILES TO WAKIT	A			
	STP -227C (034)	<u>3P</u>	- — — — — -		- — — — -	
34324(04) GRANT	4 US064 10.010 RESURFACE US-64: FROM SH-132, EXTE	767,148.50 CND EAST 10 MILES TO US-81	0.00	0.00	0.00	767,148.50
	STP -227C (066)	3P				
36309(04)	4 US060 4.100 RESURFACE	0.00	2,000,000.00	0.00	0.00	2,000,000.00
GRANT		END EAST 3.75 MILES TO POND	CREEK			

8:52.22				CH 2024 BID OPENING		JВР	_LETTEMP_BID.rp
JobPiece	CD Highway —	MILES	Adv_Con	Federal			Total
35798 (04)	5 SH030 RESURFACE	7.090	0.00	2,318,581.00	0.00	0.00	2,318,581.00
HARMON		MILES NORTH OF	US-62 AND EXT NORTH 7	.1 MILES.			
	STP -229C (0	020) 3P					
30399(04)	6 US183	4.300	0.00	8,570,645.40	2,142,661.35	0.00	10,713,306.75
	WIDEN, RESURFACE &						
HARPER	US-183: BEGIN 8.6	MILES N OF TH	E WOODWARD C/L, EXTEND	NORTH 4.3 MILES			
	STP	)3 <u>6)</u> <u>PM</u>					
34906(04)	5 CO RD STORM WATER QUALIT	0.000	0.00	0.00	0.00	650,000.00 (A)	650,000.00
JACKSON			PROJECT [JP30085(04	)]			
	CIRB -233B (0	050) RB					
 35177 (04)	5 SH006	0.500		493,800.00		0.00	493,800.00
	A.D.A. PROJECTS FO	OR COMPLIANCE					
JACKSON	SH-6: BEGIN 8.09 N	II. EAST OF JC	r. sh-34, extend east	0.50 MI. (IN OLUST	EE)		
	STP	056) <u>AD</u>					
31053(04)	3 SH048	0.890	0.00	4,083,050.08	1,020,762.52	0.00	5,103,812.60
JOHNSTON	BRIDGE & APPROACHE SH-48: OVER DELAWA		REEKS, 2.2 & 2.8 MILES	NORTH OF SH-7			
	STP -235C (0	067) PM					
 34618(04)	4 CO RD	0.000		3,200,000.00		800,000.00	4,000,000.00
34010(04)	EMERGENCY RELIEF			-,,		(A)	-,,
KINGFISHER			E REPAIR. E 76 RD AT N DK2019-01 DDIR:0612-3				
	ERSTP -237C (C						
34896 (04)	4 CO RD	0.000	0.00	200,000.00	0.00	50,000.00 (A)	250,000.00
KINGFISHER	EMERGENCY RELIEF ( CO RD: EMERGENCY F		NG DAMAGE REPAIRS (N 2	97 RD AT E 71.8)		(/	
	OK2019-01 DDIR 061						
 29518 (04)	ERSTP -237C (0	079) RB 0.500					4,479,098.85
29310(04)	BRIDGE & APPROACHE		0.00	3,303,273.00	033,013.77	0.00	4,473,030.03
KIOWA			MTN CRK AND ONE OVER S. .2 MILES NW OF THE COM				
	STP -238C (0						
29521 (04)	5 SH049		0.00	653,145.12	163,286.28	0.00	816,431.40
KIOWA	GRADE, DRAIN & SUF SH-49: AT AN UNNAM		FED 1.2 EAST OF THE SH	-54 JCT.			
	STP -238C (0	085) PM					
 34347 (04)	3 SH066						
34347(04)	RESURFACE	3.970	0.00	030,000.00	0.00	0.00	030,000.00
LINCOLN	SH-66: BEGIN AT JO	CT SH-102, EXT	END EAST 3.97				
	STP	091) 3P					
35601 (04)	3 ѕн066		0.00	0.00	1,000,000.00	0.00	1,000,000.00
LINCOLN	BRIDGE REHABILITAT SH-66 OVER SALT CF		AST OF JCT SH-99.				
	SBR			2,080,000.00			2,080,000.00
35081 (04)	1 US062 RESURFACE	5.800	0.00	2,080,000.00	0.00	0.00	2,080,000.00
	US-62: BEGIN 5.00	MI EAST OF SH	-72 JCT, EXT EAST 5.80	MI			
MUSKOGEE		L64) 3P					
MUSKOGEE	STP -251B (1			<del>-</del>		2 22	1,000,000.00
MUSKOGEE	4 OTA	<u> </u>	0.00	0.00	1,000,000.00	0.00	1,000,000.00
	4 OTA ITS CONSTRUCTION	0.000	0.00	0.00	1,000,000.00	0.00	1,000,000.00
	4 OTA ITS CONSTRUCTION OTA CCTV PROJECT 2 TURNPIKE VARIOUS I	0.000 2024 LOCATIONS	0.00	0.00	1,000,000.00	0.00	1,000,000.00
35386 (07) OKLAHOMA	4 OTA ITS CONSTRUCTION OTA CCTV PROJECT 2 TURNPIKE VARIOUS I SSP -255F (6	0.000 2024 COCATIONS 536) IT					
	4 OTA ITS CONSTRUCTION OTA CCTV PROJECT 2 TURNPIKE VARIOUS I SSP -255F (6	0.000 2024 LOCATIONS 636) IT 1.000			1,000,000.00 — — — — — — 369,452.00		

NHPPI -3500- (173) MS

#### OKLAHOMA DEPARTMENT OF TRANSPORTATION TENTATIVE MARCH 2024 BID OPENING

Page 3 of 3 JBP\_LETTEMP\_BID.rpt

POTTAWATOMIE SH-  SBR  33389(04) 2 RESI PUSHMATAHA SH-  NHP  35128(04) 8 RESI ROGERS SH-  SSR  33323(04) 6 BRII TEXAS SH-  29307(04) 8 GRAI TULSA SANI  STP  35120(08) 8 TULSA US-  NHP  36661(04) 8 BRII TULSA US-	-263B SH003 URFACE 3: BEGIN 7.4 P	(105) 7.100 MI WEST O (304) 6.320 3 MILES NO (127) 1.000 CHES BEAVER RI (049) 0.400 SURFACE 1.113TH WE (400) 0.400 DGE & SURF	SB S	0.00  ATION TNPK JCT, EX  0.00  28A, EXTEND NORTH  0.00  ILES NORTH OF JCT  0.00  ROM 3300 BLOCK NO	0.00 6.32 MILES 4,800,000.00 SH-3 1,306,185.00 ORTH TO SH51 (PHASE	1,200,000.00	0.00  0.00  0.00  435,395.00 (B)	3,946,045.0
POTTAWATOMIE SH-  SBR  333389(04) 2 RESI PUSHMATAHA SH-  MHP  35128(04) 8 RESI ROGERS SH-  SSR  33323(04) 6 BRII TEXAS SH-  29307(04) 8 GRAI TULSA SANI  STP  35120(08) 8 GRAI TULSA US-  NHP  36661(04) 8 BRII TULSA US-  NHP  36661(04) 8 BRII TULSA US-  NHP  36661(04) 8 BRII TULSA US-  NHP	39 OVER CAT  -263B SH003 URFACE 3: BEGIN 7.4  -017N SH066 URFACE 66: FROM 2.6  -266C SH094 DGE & APPROA 94: OVER THE -270C CT ST DE, DRAIN & D SPRINGS: S -272C US075 DE,DRAIN,BRI 75: AT 141ST	(105) 7.100 MI WEST O (304) 6.320 3 MILES NO (127) 1.000 CHES BEAVER RI (049) 0.400 SURFACE 1.113TH WE (400) 0.400 DGE & SURF	SB S	0.00  ATION TNPK JCT, EX  0.00  28A, EXTEND NORTH  0.00  ILES NORTH OF JCT  0.00  ROM 3300 BLOCK NO	0.00 6.32 MILES 4,800,000.00 SH-3 1,306,185.00 ORTH TO SH51 (PHASE	2,600,000.00	0.00 0.00 0.00 435,395.00 (B)	2,600,000.0 6,000,000.0 1,741,580.0
33389(04) 2 RESI PUSHMATAHA SH-  NHP  35128(04) 8 RESSI ROGERS SH-  SSR  33323(04) 6 BRII TEXAS SH-  29307(04) 8 GRAI TULSA SANI  STP  35120(08) 8 GRAI TULSA US-  NHP  36661(04) 8 BRII TULSA US-  NHP  36661(04) 8 BRII TULSA US-  NHP	SH003 URFACE 3: BEGIN 7.4 P	7.100  MI WEST O  (304)  6.320  3 MILES NO  (127)  1.000  CHES BEAVER RI  (049)  0.400  SURFACE 113TH WE  (400)  0.400  DGE & SURF STREET 1  (131)	OF INDIAN NO.  3P ORTH OF SH- SR OVER, 3.1 M PM EST AVE - FI IG FACE MILE NORTH	28A, EXTEND NORTH  0.00  28A, EXTEND NORTH  0.00  ILES NORTH OF JCT  0.00  ROM 3300 BLOCK NO	0.00 6.32 MILES 4,800,000.00 SH-3 1,306,185.00 ORTH TO SH51 (PHASE	2,600,000.00	0.00 0.00 0.00 435,395.00 (B)	2,600,000. 6,000,000.
33389 (04) 2 RESI PUSHMATAHA SH-  NHP 35128 (04) 8 ROGERS SH-  SSR 33323 (04) 6 BRII TEXAS SH-  29307 (04) 8 GRAI TULSA SANI  STP 35120 (08) 8 GRAI TULSA US-  NHP 36661 (04) 8 BRII TULSA US-  NHP 36661 (04) 8 BRII TULSA US-  NHP	SH003 URFACE 3: BEGIN 7.4 P	7.100  MI WEST O  (304)  6.320  3 MILES NO  (127)  1.000  CHES BEAVER RI  (049)  0.400  SURFACE 113TH WE  (400)  0.400  DGE & SURF STREET 1  (131)	OF INDIAN NO.  3P ORTH OF SH- SR OVER, 3.1 M PM EST AVE - FI IG FACE MILE NORTH	28A, EXTEND NORTH  0.00  28A, EXTEND NORTH  0.00  ILES NORTH OF JCT  0.00  ROM 3300 BLOCK NO	0.00 6.32 MILES 4,800,000.00 SH-3 1,306,185.00 ORTH TO SH51 (PHASE	2,600,000.00	0.00 0.00 0.00 435,395.00 (B)	2,600,000. 6,000,000. 1,741,580.
RESI	URFACE 3: BEGIN 7.4  P	(304) (304) (304) (304) (304) (304) (127) 1.000 (CHES BEAVER RI (049) 0.400 SURFACE (131) 0.400 DGE & SURF STREET 1 (131)	SR SR ST AVE - FI	28A, EXTEND NORTH  0.00  28A, EXTEND NORTH  0.00  ILES NORTH OF JCT  0.00  ROM 3300 BLOCK NO	0.00 6.32 MILES 4,800,000.00 SH-3 1,306,185.00 ORTH TO SH51 (PHASE	2,600,000.00	0.00 0.00 0.00 435,395.00 (B)	2,600,000. 6,000,000.
NHP: 35128 (04) 8 RES: ROGERS SH- SSR 33323 (04) 6 BRII TEXAS SH- STP 29307 (04) 8 GRAI TULSA SANI STP 35120 (08) 8 GRAI TULSA US- NHP: 36661 (04) 8 BRII TULSA US- NHP: 36661 (04) 8	P -017N SH066 UNFFACE 66: FROM 2.6 SH094 DGE & APPROA 94: OVER THE CT ST DE, DRAIN & D SPRINGS: S D -272C US075 DE,DRAIN,BRI 75: AT 141ST DP -014N US064	(304) 6.320 3 MILES NO (127) 1.000 CHES BEAVER RI (049) 0.400 SURFACE 1.113TH WE (400) 0.400 DGE & SURF	SR SR ST AVE - FI	0.00  28A, EXTEND NORTH  0.00  ILES NORTH OF JCT  0.00  ROM 3300 BLOCK NO	0.00 6.32 MILES 4,800,000.00 SH-3 1,306,185.00 ORTH TO SH51 (PHASE	1,200,000.00	0.00 435,395.00 (B)	1,741,580.
35128 (04) 8 RESI ROGERS SH- SSR 33323 (04) 6 BRII TEXAS SH- STP 29307 (04) 8 GRAI TULSA SANI  35120 (08) 8 GRAI TULSA US- NHP 36661 (04) 8 BRII TULSA US- NHP	SH0 66 URFACE 66: FROM 2.6  -266C SH0 94 DGE & APPROA 94: OVER THE CT ST DE, DRAIN & D SPRINGS: S -272C US075 DE, DRAIN, BRI 75: AT 141ST	6.320 3 MILES NO (127) 1.000 CHES BEAVER RI (049) 0.400 SURFACE 1.13TH WE (400) 0.400 DGE & SURF	SR SR ST	28A, EXTEND NORTH  0.00  ILES NORTH OF JCT  0.00  ROM 3300 BLOCK NO	6.32 MILES  4,800,000.00  SH-3  1,306,185.00  ORTH TO SH51 (PHASE	1,200,000.00	0.00 435,395.00 (B)	1,741,580.
RESI ROGERS SH- SSR  33323 (04) 6 BRII TEXAS SH- STP  29307 (04) 8 GRAI TULSA SANI STP  35120 (08) 8 GRAI TULSA US- NHP  36661 (04) 8 BRII TULSA US- NBI SAP	URFACE 66: FROM 2.6 SH094 DGE & APPROA 94: OVER THE CT ST DE, DRAIN & D SPRINGS: S US075 DE,DRAIN,BRI 75: AT 141ST DE014N US064	(127)  1.000  CHES BEAVER RI  (049)  0.400  SURFACE 1.113TH WE  (400)  0.400  DGE & SURF STREET 1  (131)	SR	28A, EXTEND NORTH  0.00  ILES NORTH OF JCT  0.00  ROM 3300 BLOCK NO	6.32 MILES  4,800,000.00  SH-3  1,306,185.00  ORTH TO SH51 (PHASE	1,200,000.00	0.00 435,395.00 (B)	1,741,580.
ROGERS SH-  SSR  33323(04) 6 BRII  TEXAS SH-  STP  29307(04) 8 GRAI  TULSA SANI  TULSA US-  NHP  36661(04) 8 BRII  TULSA US- NHP  36661(04) 8 BRII  TULSA US- NBII SAP	66: FROM 2.6  -266C SH094 DGE & APPROA 94: OVER THE CT ST DE, DRAIN & D SPRINGS: S -272C US075 DE,DRAIN,BRI 75: AT 141ST DE _014N US064	(127)  1.000 CHES BEAVER RI  (049)  0.400 SURFACE 1.113TH WE  (400)  0.400 DGE & SURF STREET 1  (131)	SR	0.00  ILES NORTH OF JCT  0.00  ROM 3300 BLOCK NO	4,800,000.00  SH-3  1,306,185.00  ORTH TO SH51 (PHASE	0.00	435,395.00 (B)	1,741,580.
SSR 33323(04) 6 BRII TEXAS SH-  29307(04) 8 GRAI TULSA SANI  35120(08) 8 GRAI TULSA US-  NHP 36661(04) 8 BRII TULSA US- NBI SAP	-266C SH094 DGE & APPROA 94: OVER THE CT ST DE, DRAIN & D SPRINGS: S -272C US075 DE,DRAIN,BRI 75: AT 141ST DE -014N US064	(127)  1.000 CHES BEAVER RI  (049)  0.400 SURFACE 1.113TH WE  (400)  0.400 DGE & SURF STREET 1  (131)	SR	0.00  ILES NORTH OF JCT  0.00  ROM 3300 BLOCK NO	4,800,000.00  SH-3  1,306,185.00  ORTH TO SH51 (PHASE	0.00	435,395.00 (B)	1,741,580.
33323 (04) 6 BRII TEXAS SH- STP 29307 (04) 8 GRAI TULSA SANI STP 35120 (08) 8 GRAI TULSA US- NHP 36661 (04) 8 BRII TULSA US- NHP SAP	SH094 DGE & APPROA 94: OVER THE CT ST DE, DRAIN & D SPRINGS: S C272C US075 DE,DRAIN,BRI 75: AT 141ST	1.000 CHES BEAVER RI (049) 0.400 SURFACE 113TH WE (400) 0.400 DGE & SURF STREET 1	PM P	0.00  ROM 3300 BLOCK NO	SH-3  1,306,185.00  ORTH TO SH51 (PHASE	0.00	435,395.00 (B)	1,741,580.
BRII TEXAS SH- STP 29307 (04) 8 GRAI TULSA SANI  35120 (08) 8 GRAI TULSA US- NHP 36661 (04) 8 BRII TULSA US- NBI SAP	DGE & APPROA 94: OVER THE 270C CT ST DE, DRAIN & D SPRINGS: S 2 272C US075 DE,DRAIN,BRI 75: AT 141ST P -014N US064	(049) 0.400 SURFACE 1.113TH WE (400) 0.400 DGE & SURF STREET 1 (131)	PM	0.00  ROM 3300 BLOCK NO	SH-3  1,306,185.00  ORTH TO SH51 (PHASE	0.00	435,395.00 (B)	1,741,580.
TEXAS SH-  STP  29307 (04) 8  GRA  TULSA SANI  STP  35120 (08) 8  GRA  TULSA US-  NHP  36661 (04) 8  BRI  TULSA US-  NHP  SAP	94: OVER THE  -270C CT ST DE, DRAIN & D SPRINGS: S -272C US075 DE, DRAIN, BRI 75: AT 141ST P -014N US064	(049) 0.400 SURFACE 113TH WE (400) 0.400 DGE & SURF STREET 1 (131)	PM	0.00  ROM 3300 BLOCK NO			(B)	
STP 29307 (04) 8 GRA TULSA SAN  STP 35120 (08) 8 GRA TULSA US- NHP 36661 (04) 8 BRI TULSA US- NBI SAP	-270C CT ST DE, DRAIN & D SPRINGS: S -272C US075 DE, DRAIN, BRI 75: AT 141ST P -014N US064	(049) 0.400 SURFACE 1.113TH WE (400) 0.400 DGE & SURF STREET 1 (131)	PM	0.00  ROM 3300 BLOCK NO			(B)	
29307 (04) 8 GRA: TULSA SAN: STP 35120 (08) 8 GRA: TULSA US- NHP: 36661 (04) 8 BRI: TULSA US- NBI SAP	CT ST DE, DRAIN & D SPRINGS: S -272C US075 DE, DRAIN, BRI 75: AT 141ST P -014N US064	0.400 SURFACE . 113TH WE (400) 0.400 DGE & SURF STREET 1 (131)	EST AVE - FI  IG  FACE MILE NORTH	ROM 3300 BLOCK NO	ORTH TO SH51 (PHASE		(B)	
GRA: STP  35120 (08) 8 GRA: TULSA US- NHP. 36661 (04) 8 BRI: TULSA US- NBI SAP	DE, DRAIN & D SPRINGS: S272C US075 DE, DRAIN, BRI 75: AT 141ST014N US064	SURFACE (400) 0.400 DGE & SURF STREET 1	IG	ROM 3300 BLOCK NO	ORTH TO SH51 (PHASE		(B)	
TULSA SANI STP 35120 (08) 8 GRA TULSA US- NHP 36661 (04) 8 BRI TULSA US- NBI SAP	D SPRINGS: S272C US075 DE,DRAIN,BRI 75: AT 141ST - 014N US064	(400) 0.400 DGE & SURF STREET 1	IG	0.00			0.00	20,000,000.
35120 (08) 8 GRA: TULSA US- NHP: 36661 (04) 8 BRI: TULSA US- NBI SAP	US075 DE,DRAIN,BRI 75: AT 141ST P014N US064	0.400 DGE & SURF STREET 1	FACE		4,000,000.00	16,000,000.00	0.00	20,000,000.
35120 (08) 8 GRA: TULSA US- NHP: 36661 (04) 8 BRI: TULSA US- NBI SAP	US075 DE,DRAIN,BRI 75: AT 141ST P014N US064	0.400 DGE & SURF STREET 1	FACE		4,000,000.00	16,000,000.00	0.00	20,000,000.
GRAI TULSA US-  NHP  36661 (04) 8 BRI  TULSA US- NBI SAP	DE, DRAIN, BRI 75: AT 141ST P	DGE & SURF STREET 1	MILE NORTH		4,000,000.00	16,000,000.00	0.00	20,000,000.
TULSA US-	75: AT 141ST P	(131)	MILE NORTH	OF SH-67.				
36661 (04) 8 BRI TULSA US- NBI SAP	US064		<u>PM</u>					
36661 (04) 8 BRI TULSA US- NBI SAP	US064							
TULSA US- NBI SAP				0.00		260,000.00	0.00	
NBI						200,000.00	0.00	200,000.
<u>SAP</u>	64: VEHICLE 18047; 7286		MAGE TO US6	4 WB OVER 177TH W.	AVE., TULSA COUNT	Y		
30648(04) 1		(167)	ES					
	SH051	0.300		0.00	261,396.20	1,045,584.80	0.00	1,306,981.
	ERSECT MODIF							
WAGONER SH-	51: AT MP 2.	20 (91ST S	ST S)					
NHP	P -273N	(105)	FP					
35328 (07) 9	OTA	0.000		0.00	0.00	1,000,000.00	0.00	1,000,000.
	CONSTRUCTION DMS PROJECT							
TUR	NPIKE VARIOU	S LOCATION	is					
<u></u>			_ <u>IT</u>					
35336(06) 9	CONSTRUCTIO	0.000		0.00	1,600,000.00	400,000.00	0.00	2,000,000.
	T DMS PROJEC							
DMS STP	AT VARIOUS	LOCATIONS (331)	IT					
				0.00	1,600,000.00	400,000.00	0.00	2,000,000.
35336(07) 9 ITS	CONSTRUCTIO	0.000 N		0.00	1,600,000.00	400,000.00	0.00	2,000,000.
	T DMS PROJEC							
DMS STP	AT VARIOUS -299S	LOCATIONS (403)	IT					
35416(07) 9		0.000		0.00	1,600,000.00	400,000.00	0.00	2,000,000.
	CONSTRUCTIO				, , , , , , , , , ,	,		,,
	T CCTV PROJE							
STP		(404)	IT					
40 PROJECTS			TALS	767,148.50	64,574,895.57	32,301,327.15	4,425,395.00	102,068,766.

OTHER FUNDING CATEGORIES:

- (A) CO. IMPROVE. ROAD & BRIDGE
- (B) LOCAL /CITY MATCHING FUNDS

PREPARED BY PROGRAMS DIVISION