OKLAHOMA TRANSPORTATION COMMISSION

At Large - Member, Michael Junk, Tulsa, (918) 615-7700

District 1 – Secretary, Bob Coburn, Muskogee, (918) 869-7495

Adair, Cherokee, Haskell, McIntosh, Muskogee, Okmulgee, Seguoyah, Wagoner

District 2 - Member, James L. Grimsley, Calera, (405) 514-7365

Atoka, Bryan, Choctaw, Latimer, LeFlore, McCurtain, Marshall, Pittsburg, Pushmataha

District 3 – Member, T.W. Shannon, Oklahoma City, (405) 521-2701

Coal, Cleveland, Garvin, Hughes, Johnston, Lincoln, McClain, Okfuskee, Pontotoc, Pottawatomie, Seminole

District 4 - Member, Don Freymiller, Oklahoma City, (405) 792-8000

Canadian, Garfield, Grant, Kay, Kingfisher, Logan, Noble, Oklahoma, Payne

District 5 - Vice-Chairman, David Dyson, Elk City, (580) 225-0450

Beckham, Blaine, Custer, Dewey, Greer, Harmon, Jackson, Kiowa, Roger Mills, Tillman, Washita

District 6 - Member, Bobby J. Alexander, Woodward, (580) 254-3232

Alfalfa, Beaver, Cimarron, Ellis, Harper, Major, Texas, Woods, Woodward

District 7 – Member, Stephen LaForge, Chickasha, (405) 222-3050

Caddo, Carter, Comanche, Cotton, Grady, Jefferson, Love, Murray, Stephens

District 8 – Chairman, Member Robert Peterson, Tulsa (918) 281-2673

Craig, Creek, Delaware, Mayes, Nowata, Osage, Ottawa, Pawnee, Rogers, Tulsa, Washington

Secretary of Transportation - Tim J. Gatz (405) 425-3602

Oklahoma Department of Transportation

Contract Compliance Division Environmental Programs Division Facilities Management Division Human Resources Division Lake/Industrial Access Programs Local Government Division Maintenance Division Multi-Modal Division Office Engineer Operations Review & Evaluation Division Procurement Project Management Division Right-of-Way Division Survey Division Environmental Programs Division Environmental Programs Division Facilities Management Division Keith Sorsdal (405) 521-3870 Keith Sorsdal (405) 521-3870 Keith Sorsdal (405) 521-2630 Under Wheeler (405) 521-2630 Under Wheeler (405) 521-2553 Maintenance Division Matt Romero Matt Romero (405) 521-2557 Materials Division Matt Romero (405) 521-2677 Multi-Modal Division Jared Schwennesen (405) 521-2625 Jamie Bleeker (405) 521-2625 Jamie Bleeker (405) 521-2587 Under Way Division Holly Lowe (405) 521-2451 Project Management Division Daniel Nguyen (405) 521-2661 Roadway Design Robert Blackwell Roadway Design Survey Division Jeff King (405) 521-2621 Traffic Engineering Division Lauren January (405) 521-2861 Transportation Quality Engineer

ODOT Field Districts

<u>Phone</u>	<u>Fax</u>
(918)687-5407	(918) 687-9955
(580)298-3371	(580) 298-6152
(580)332-1526	(580) 332-0261
(580)336-7340	(580) 336-7350
(580)323-1431	(580) 323-1430
(580)735-2561	(580) 735-2248
(580)255-7586	(580) 255-5064
(918)838-9933	(918) 832-9074
	(918)687-5407 (580)298-3371 (580)332-1526 (580)336-7340 (580)323-1431 (580)735-2561 (580)255-7586



AGENDA FOR THE TRANSPORTATION COMMISSION MEETING

DATE: Monday, July 10, 2023

TIME: 11:00 a.m.

PLACE: Commission Meeting Room

ODOT Central Office 200 NE 21st Street

Oklahoma City, OK 73105

The Oklahoma Transportation Commission's meeting on Monday, July 10th will be held with a quorum of Commissioners present at the Oklahoma Department of Transportation Central Office.

The Oklahoma Transportation Commission Meeting is open to the general public, but it is also available to watch through the link listed below:

• To watch:

Public access meeting link: http://www.ustream.tv/channel/odot-monthly-commission-meeting Make sure the volume on your PC (or other device) and the Ustream volume are turned up.

This meeting will be electronically recorded and livestreamed from 200 NE 21st St., Oklahoma City, OK 73105 and the phone number is 405-522-8000.

Public Access to complete Commission Packet: https://oklahoma.gov/odot/about/transportation-commission/commission-meetings.html

ITEMS TO BE PRESENTED BY COMMISSION CHAIRMAN

Call to Order

Roll Call – Commission Secretary

ANNOUNCEMENTS AND PRESENTATIONS

ITEMS TO BE PRESENTED BY THE SECRETARY TO THE COMMISSION

98. Approval of the Minutes of the Transportation Commission Meeting of June 5, 2023

CONSENT DOCKET TO BE PRESENTED BY COMMISSION CHAIRMAN

- 99. Modification of Federal Railroad Crossing Safety Funds Section 130 Title 23 Funds Mr. Schwennesen
 - a) Comanche County Cache JP34640(27) SLWC \$192,276.51 45.15%
 - **b)** Garfield County Covington JP35932(16) BNSF- \$120,550.00 20.56%
- 100. Programming of Federal Railroad Crossing Safety Funds Section 130 Title 23 Funds Mr. Schwennesen

Item(s) below qualify for safety improvements in Oklahoma under Section 130 of the Highway Safety Act. These railroad crossing improvements could include signal installations, signal preemption improvements, surface installation, concrete median installation, crossing elimination by closure, lens upgrades, crossbucks, advance warning signs, pavement markings and clearing of sight obstructions at grade crossings.

a) Cleveland County - Commission District III

In Moore, construction funding for a signal replacement and surface project which includes replacement of cantilever and pedestal mounted flashing lights with gates, and installation of a 96' concrete crossing surface at the intersection of 12th St. with BNSF's mainline. Total cost is \$1,149,011.00. 90% Federal-aid grade crossing funds and 10% Railroad funds.

b) Marshall County - Commission District II

Near Madill, construction funding for a signal/surface project which includes the installation of pedestal mounted flashing lights and gates and 32' concrete crossing surface at the intersection of EW Archard Rd/Hwy 106 and the BNSF's mainline. Total cost is \$546,842.00. 90% Federal-aid grade crossing funds and 10% Railroad funds.

c) Creek County - Commission District VIII

Near Mannford, construction funding for a median, signal replacement, and surface project which includes installation of 110' of raised concrete median, replacement of pedestal mounted flashing lights and gates, and 40' concrete crossing surface at the intersection of SH-48 with the BNSF's mainline. Total cost is \$519,233.00. 90% Federal-aid grade crossing funds and 10% Railroad funds.

d) Okmulgee County - Commission District I

Near Okmulgee, construction funding for a signal project that includes the installation of pedestal mounted flashing lights with gates at the intersection of Gun Club Road and the BNSF's mainline. Total cost is \$332,010.00. 90% Federal-aid grade crossing funds and 10% Railroad funds.

e) <u>Creek County – Commission District VIII</u>

Near Mannford, construction funding for a signal/surface project that includes the installation of pedestal mounted flashing lights and gates and a 32' concrete crossing surface at the intersection of Salt Creek Road with the BNSF's mainline. Total cost is \$439,717.00. 90% Federal-aid grade crossing funds and 10% Railroad funds.

f) Alfalfa County - Commission District VI

Near Goltry, construction funding for signal/surface project that includes the installation of pedestal mounted flashing lights and gates and a 32' concrete crossing surface at the intersection of CR N2729/Newell Ave. with the BNSF's mainline. Total cost is \$810,926.00. 90% Federal-aid grade crossing funds and 10% Railroad funds.

g) Ottawa County - Commission District VIII

In Afton, construction funding for signal/surface project that includes the installation of two pedestal mounted flashing lights with gates, installation of crossing control house and a full depth 40' concrete crossing surface at the intersection of CR E0210 and the BNSF's mainline. Total cost is \$541,938.00. 90% Federal-aid grade crossing funds and 10% Railroad funds.

h) Logan County - Commission District IV

Near Guthrie, construction funding for a signal project that includes the installation of pedestal mounted flashing lights with gates at the intersection of CR E0680 and the BNSF's mainline. Total cost is \$376,506.00. 90% Federal-aid grade crossing funds and 10% Railroad funds.

101. Speed Zone Revisions – Mr. Dawley

a) Two Locations - Commission District I

1. Along SH-51 in Cherokee County including the Town of Hulbert

Length

55 MPH ZONE

Beginning at the Wagoner and Cherokee county line, extending easterly 0.71 miles to a point 0.20 miles east of Woodland Hills Ln. PRESENTLY NOT ZONED PRESENTLY POSTED 55 MPH (ZONING CHANGE)

0.71 miles

65 MPH ZONE

Beginning at a point 0.20 miles east of Woodland Hills Ln, extending easterly 5.77 miles to a point 0.26 miles west of Wilson Ln.

PRESENTLY NOT ZONED, 55, 50 MPH

PRESENTLY POSTED 65 MPH (ZONING CHANGE)

5.77 miles

60 MPH ZONE

Beginning at a point 0.26 miles west of Wilson Ln, extending easterly 0.17 miles to a point 0.09 miles west of Wilson Ln.

PRESENTLY ZONED 50 MPH

PRESENTLY POSTED 60 MPH (ZONING CHANGE)

0.17 miles

50 MPH ZONE

Beginning at a point 0.09 miles west of Wilson Ln, extending easterly 0.28 miles to a point 0.20 miles east of Wilson Ln.

PRESENTLY NOT ZONED

PRESENTLY POSTED 50 MPH (ZONING CHANGE)

0.28 miles

40 MPH ZONE

Beginning at a point 0.20 miles east of Wilson Ln, extending easterly 0.24 miles to a point 0.14 miles east of Wilson Ln.

PRESENTLY ZONED 40 MPH

PRESENTLY POSTED 40 MPH (NO CHANGE)

0.24 miles

30 MPH ZONE CONTAINING A 25 MPH SCHOOL ZONE

Beginning at a point 0.14 miles west of the SH-51 & SH-80 intersection, extending easterly 0.38 miles to a point 0.10 miles east of Birch St.

SCHOOL ZONE (0.20 Mile)

Beginning at a point 0.10 miles west of the SH-51 & SH-80 intersection, extending easterly 0.20 miles to a point 0.04 miles west of Birch St.

Effective only on regular school days, From 7:30 AM to 8:15 AM and

From 2:45 PM to 3:30 PM

PRESENTLY ZONED 25, 40 MPH

SCHOOL ZONE PRESENTLY NOT ZONED

POSTED 35 & 25 SZ MPH (ZONING CHANGE)

0.38 miles

40 MPH ZONE

Beginning at a point 0.10 miles east of Birch St, extending easterly 0.14 miles to a point 0.04 miles west of Lake Region Rd.

PRESENTLY NOT ZONED, 40, 50 MPH

PRESENTLY POSTED 40 MPH (ZONING CHANGE)

0.14 miles

50 MPH ZONE

Beginning at a point 0.04 miles west of Region Lake Rd, extending easterly 0.15 miles to a point 0.11 miles east of Lake Region Rd.

PRESENTLY NOT ZONED

PRESENTLY POSTED 50 MPH (ZONING CHANGE)

0.15 miles

60 MPH ZONE

Beginning at a point 0.11 miles east of Region Lake Rd, extending easterly 0.19 miles to a point 0.30 miles east of Lake Region Rd.

PRESENTLY NOT ZONED, 35 MPH

PRESENTLY POSTED 60 MPH (ZONING CHANGE)

0.19 miles

65 MPH ZONE

Beginning at a point 0.30 miles east of Region Lake Rd, extending southeasterly 7.47 miles to a point 0.68 miles west of the SH-51 & SH-51S intersection.

PRESENTLY NOT ZONED, 35 MPH

PRESENTLY POSTED 65 MPH (ZONING CHANGE)

7.47 miles

55 MPH ZONE

Beginning at a point 0.68 miles west of the SH-51 & SH-51S intersection, extending easterly 0.34 miles to a point 0.34 miles west of the SH-51 & SH-51S intersection.

PRESENTLY NOT ZONED

PRESENTLY POSTED 55 MPH (ZONING CHANGE)

0.34 miles

45 MPH ZONE

Beginning at a point 0.34 miles west of the SH-51 & SH-51S intersection, extending easterly 0.18 miles to a point 0.16 miles west of the SH-51 & SH-51S intersection.

PRESENTLY NOT ZONED

PRESENTLY POSTED 45 MPH (ZONING CHANGE)

0.18 miles

35 MPH ZONE

Beginning at a point 0.16 miles west of the SH-51 & SH-51S intersection, extending easterly 0.16 miles to the SH-51 & SH-51S intersection.

PRESENTLY NOT ZONED

PRESENTLY POSTED 35 MPH (ZONING CHANGE)

0.16 miles

=======

TOTAL APPROXIMATE LENGTH ZONED

16.18 miles

2. Along SH-80 in Cherokee County including the Town of Hulbert

Length

35 MPH ZONE

Beginning at the SH-80 & SH-251A intersection, extending southerly 0.39 miles to a point 0.39 miles south of the SH-80 & SH-251A intersection.

PRESENTLY NOT ZONED

PRESENTLY POSTED 35 MPH (ZONING CHANGE)

0.39 miles

45 MPH ZONE

Beginning at a point 0.39 miles south of the SH-80 & SH-251A intersection, extending easterly 0.37 miles to a point 0.76 miles southeast of the SH-80 & SH-251A intersection.

PRESENTLY NOT ZONED

PRESENTLY POSTED 45 MPH (ZONING CHANGE)

0.37 miles

55 MPH ZONE

Beginning at a point 0.76 miles southeast of the SH-80 & SH-251A intersection, extending northeasterly 1.40 miles to the SH-80 & W 790 Rd intersection.

PRESENTLY NOT ZONED

PRESENTLY POSTED 55 MPH (ZONING CHANGE)

1.40 miles

45 MPH ZONE

Beginning at the SH-80 & W 790 Rd intersection, extending northwesterly then easterly 10.50 miles to a point 0.07 miles south of Wilson Ln.

PRESENTLY NOT ZONED

PRESENTLY POSTED 55, 50 MPH (CHANGE)

10.50 miles

40 MPH ZONE

Beginning a point 0.07 miles south of Wilson Ln, extending northeasterly 0.40 miles to a point 0.30 miles west of the Broadway & 6th St intersection. PRESENTLY NOT ZONED, 40, 50 MPH

PRESENTLY POSTED 40 MPH (ZONING CHANGE)

0.40 miles

30 MPH ZONE CONTAINING A 25 MPH SCHOOL ZONE

Beginning at a point 0.30 miles west of the Broadway & 6th St intersection, extending easterly then northerly 0.51 miles to the SH-51 & SH-80 intersection.

SCHOOL ZONE (0.40 Mile)

Beginning at a point 0.20 miles west of the Broadway & 6th St intersection, extending easterly then northerly 0.40 miles to the SH-51 & SH-80 intersection.

Effective only on regular school days, From 7:30 AM to 8:15 AM and From 2:45 PM to 3:30 PM

PRESENTLY ZONED 40, 35 MPH SCHOOL ZONE PRESENTLY NOT ZONED POSTED 40, 30 MPH (CHANGE)

0.51 miles

TOTAL APPROXIMATE LENGTH ZONED

13.57 miles

b) One Location - Commission District II

3. Along SH-78 in Bryan County including the City of Durant 45 MPH ZONE CONTAINING A 35 MPH SCHOOL ZONE

Length

Beginning at a point 0.70 miles north of University Blvd, extending 1.10 miles north to a point 0.32 miles north of E2060 RD (Gerlach Dr).

SCHOOL ZONE (0.16 Mile)

Beginning at a point 0.07 miles north of E2060 RD (Gerlach Dr), extending north 0.16 miles to a point 0.23 mile north of E2060 Rd.

Effective only on regular school days, From 7:15 AM to 8:00 AM and From 2:15 PM to 3:00 PM

PRESENTLY ZONED 45, 55 MPH SCHOOL ZONE PRESENTLY NOT ZONED POSTED 45, 55 MPH (CHANGE)

1.10 miles

55 MPH ZONE

Beginning at a point 0.32 mile north of E2060 RD, extending north 0.48 miles to the junction of SH-78 and US-69.

PRESENTLY ZONED 55 MPH

PRESENTLY POSTED 55 MPH (NO CHANGE)

0.48 miles

TOTAL APPROXIMATE LENGTH ZONED

1.58 miles

c) Three Locations - Commission District III

4. Along US-270 in Pottawatomie County including the City of Tecumseh Length

65 MPH ZONE

Beginning at a point 0.52 miles north of Benson Park Rd, extending southerly 2.84 miles to the south side of the US-270, US-177, & SH-9 junction's bridge.

PRESENTLY ZONED 55 MPH

PRESENTLY POSTED 65 MPH (ZONING CHANGE)

2.84 miles

55 MPH ZONE

Beginning at the US-270, US-177, & SH-9 junction's east bridge, extending easterly 0.14 miles to a point 0.14 miles east of the east bridge.

PRESENTLY NOT ZONED

PRESENTLY POSTED 55 MPH (ZONING CHANGE)

0.14 miles

65 MPH ZONE

Beginning at a point 0.14 miles east of the US-270, US-177, & SH-9 junction's east bridge, extending easterly 8.19 miles to the Pottawatomie & Seminole county line.

PRESENTLY NOT ZONED

POSTED 65 MPH (ZONING CHANGE)

8.19 miles

TOTAL APPROXIMATE LENGTH ZONED

5.43 miles

5. Along SH-9 in Pottawatomie County including the City of Tecumseh

Length

65 MPH ZONE

Beginning at the SH-9 & SH-102 junction, extending easterly 5.39 miles to a point 0.03 miles east of Mitchell Rd.

PRESENTLY NOT ZONED

POSTED 65 MPH (ZONING CHANGE)

5.39 miles

55 MPH ZONE

Beginning at a point 0.03 miles east of Mitchell Rd, extending easterly 0.18 miles to a point 0.21 miles east of Mitchell Rd.

PRESENTLY NOT ZONED

POSTED 65 MPH (CHANGE)

0.18 miles

45 MPH ZONE

Beginning at a point 0.21 miles east of Mitchell Rd, extending easterly 0.16 miles to a point 0.25 miles west of N 13th St.

PRESENTLY NOT ZONED

POSTED 55 MPH (CHANGE)

0.16 miles

35 MPH ZONE CONTAINING A 30 MPH SCHOOL ZONE

Beginning at a point 0.25 miles west of N 13th St, extending easterly 0.80 miles to a point 0.10 miles west of N Broadway St.

SCHOOL ZONE (0.51 miles)

Beginning at a point 0.09 miles west of N 13th St, extending easterly 0.51 miles to a point 0.22 miles west of N Broadway St.

Effective only on regular school days,

From 7:15 am to 8:15 am and from 3:00 pm to 4:00 pm

PRESENTLY ZONED 45, 35 MPH SCHOOL ZONE PRESENTLY NOT ZONED PRESENTLY POSTED 45, 35, 25 SZ MPH (CHANGE)

0.80 miles

25 MPH ZONE

Beginning at a point 0.10 miles west of N Broadway St, extending easterly 0.23 miles to a point 0.13 miles west of N Broadway St.

PRESENTLY ZONED 25 MPH POSTED 25 MPH (NO CHANGE)

0.23 miles

35 MPH ZONE

Beginning at a point 0.13 miles east of N Broadway St, extending easterly 0.38 miles to a point 0.31 miles west of the US-270, US-177, & SH-9 junction's east bridge.

PRESENTLY ZONED 35, 45 MPH

POSTED 35 MPH (ZONING CHANGE)

0.38 miles

45 MPH ZONE

Beginning at a point 0.31 miles west of the US-270, US-177, & SH-9 junction's east bridge, extending easterly 0.20 miles to a point 0.31 miles west of the US-170, US-277, & SH-9 junction's east bridge.

PRESENTLY ZONED 45 MPH POSTED 45 MPH (NO CHANGE)

0.23 miles

55 MPH ZONE

Beginning at a point 0.31 miles west of the US-270, US-177, & SH-9 junction's east bridge, extending easterly 0.11 miles to the US-270, US-177, & SH-9 junction's east bridge.

PRESENTLY ZONED 45 MPH POSTED 55 MPH (ZONING CHANGE)

0.11 miles

TOTAL APPROXIMATE LENGTH ZONED

7.48 miles

6. Along US-177 in Pottawatomie County including the City of Tecumseh

Length

65 MPH ZONE

Beginning at a point 0.52 miles north of the US-270 & SH-39 junction, extending northerly 18.48 miles to the south side of the US-270, US-177, & SH-9 junction's bridge.

PRESENTLY NOT ZONED

POSTED 65 MPH (ZONING CHANGE)

18.48 miles

TOTAL APPROXIMATE LENGTH ZONED

18.48 miles

d) One Location - Commission District VI

7. Along SH-95 in Texas County

Length

65 MPH ZONE

Beginning at US-64, extending northerly 15.65 miles to a point 0.28 miles south of US-56.

PRESENTLY ZONED 70 DAY / 60 NIGHT

PRESENTLY POSTED 65 MPH (ZONING CHANGE)

15.65 miles

60 MPH ZONE

Beginning at a point 0.28 miles south of US-56, extending north 0.15 miles to a point 0.13 miles south of US-56.

PRESENTLY ZONED 70 DAY / 60 NIGHT

PRESENTLY POSTED 65 MPH (CHANGE)

0.15 miles

50 MPH ZONE

Beginning at a point 0.13 miles south of US-56, extending north 0.13 miles to US-56.

PRESENTLY ZONED 70 DAY / 60 NIGHT

PRESENTLY POSTED 65 MPH (CHANGE)

0.13 miles

40 MPH ZONE

Beginning at US-56, extending north 0.12 miles to the Kansas State Line.

PRESENTLY ZONED 70 DAY / 60 NIGHT

PRESENTLY NOT POSTED (CHANGE)

0.12 miles

TOTAL APPROXIMATE LENGTH ZONED

16.05 miles

102. Land Sales - Mr. Phillips

- a) Kingfisher County District IV located on the north side of SH-51 and the Cimarron River, Hennessey, OK \$3,411.11
- **b)** Garfield County District IV located along the north side of US-64/US-412 and east of N. 66th Street, Enid, OK \$7,460.00

103. State Highway System Revision - Mr. Planteen

Removal of SH-37 between I-44 and Sunnylane Ave in Oklahoma City and Moore.

END OF CONSENT DOCKET

ITEMS TO BE PRESENTED BY DIRECTOR OF ENGINEERING - Mr. Tegeler

104. Engineering Contracts

a) Statewide - All Districts - On-Demand Transportation Alternatives Project Design (CI-2442)

The Department has selected six (6) firms to provide Transportation Alternatives Project Design. These firms may be utilized on an as-needed basis in support of the Department's staff.

CI-2442A	Cowan Group Engineering, LLC
CI-2442B	Guy Engineering Services, Inc.
CI-2442C	Halff Associates, Inc.
CI-2442D	LandPlan Consultants, Inc.
CI-2442E	Native Strategies, LLC
CI-2442F	R. L. Shears Company, PC

The aggregate not to exceed amount for these six (6) contracts is \$1,500,000.00

b) <u>Statewide – All Districts – On-Demand Cultural Resources Inventories, NRHP Evaluations & Mitigation Proposals (CI-2443)</u>

The Department has selected seven (7) firms to provide Cultural Resources Inventories, NRHP Evaluations & Mitigation Proposals. These firms may be utilized on an as-needed basis in support of the Department's staff.

CI-2443A	Alpine Archaeological Consultants, Inc.
CI-2443B	AmaTerra Environmental, Inc.
CI-2443C	Blanton and Associates, Inc.
CI-2443D	Integrated Environmental Solutions, LLC
CI-2443E	Mead and Hunt, Inc.
CI-2443F	Stantec Consulting Services, Inc.
CI-2443G	WSP USA Environment & Infrastructure, Inc.

The aggregate not to exceed amount for these seven (7) contracts is \$2,100,000.00

c) Okmulgee County – District I (CI-2419C)

The Department has selected Halff Associates, Inc. to prepare construction plans for I-40: from approximately 0.5 miles west of Indian Nation Turnpike, extending east 6.0 miles to McIntosh County line. Proposed project improvements: reconstruct/rehabilitate existing facility.

CI-2419C Halff Associates, Inc.

Total Not to Exceed Amount \$507,500.00

d) Canadian County - District IV (CI-2437A)

The Department has selected Freese and Nichols, Inc. to prepare construction plans for US-270: from the Kingfisher County line in Geary, extending east approximately 8 miles to N. Maple, approximately 3 miles west of Calumet. Proposed project improvements: add traffic control devices, reconstruct/rehabilitate existing facility, replace bridge on existing alignment, safety improvements and add shoulders to a 2-lane road.

CI-2437A Freese and Nichols, Inc.

Total Not to Exceed Amount \$1,383,300.00

e) Oklahoma County - District IV (CI-2435)

The Department has selected H W Lochner, Inc. to prepare construction plans for I-235: northbound over 16th Street, 23rd Street, BNSF Railroad and southbound I-235 ramp and I-235 ramp bridge exit to 23rd Street. Proposed project improvements: bridge repair.

CI-2435 H W Lochner, Inc.

Total Not to Exceed Amount \$1,117,700.00

f) Cimarron County - District VI (CI-2438)

The Department has selected MKEC Engineering, Inc. to prepare construction plans for SH-325: over S. Carrizo Creek, 9.8 miles east of the New Mexico State line. Proposed project improvements: replace bridge on existing alignment and add shoulders to a 2-lane road.

CI-2438 MKEC Engineering, Inc.

Total Not to Exceed Amount \$459,400.00

g) Woods County – District VI (CI-2439A)

The Department has selected MKEC Engineering, Inc. to prepare construction plans for US-281: beginning 0.07 miles north of the junction of US-64, extending north 6.93 miles. Proposed project improvements: add shoulders to a 2-lane road.

CI-2439A MKEC Engineering, Inc.

Total Not to Exceed Amount \$1,435,350.00

h) Comanche County – District VII (CI-2439B)

The Department has selected TEIM Design, PLLC to provide preliminary engineering and prepare construction plans for SH-17: from Cypress Lane on the east side of Elgin, extending east 6.47 miles to SH-65. Proposed project improvements: reconstruct/rehabilitate existing facility, geometric and safety improvements, replace bridge on existing alignment and add shoulders to a 2-lane road.

CI-2439B TEIM Design, PLLC

Total Not to Exceed Amount \$401,600.00

i) Grady County - District VII (CI-2423A)

The Department has selected CP&Y, Inc. DBA STV Infrastructure to prepare construction plans for US-81: at SH-37 West junction, 1.4 miles north of the SH-37 East junction in Minco. Proposed project improvements: intersection modification.

CI-2423A CP&Y, Inc. DBA STV Infrastructure

Total Not to Exceed Amount \$916,556.00

j) Murray County - District VII (CI-2439C)

The Department has selected Garver, LLC to provide preliminary engineering and prepare construction plans for US-177: from 8.9 miles north of the Carter County line, north 2.3 miles. Proposed project improvements: alignment study, geometric improvements and add shoulders to a 2-lane road.

CI-2439C Garver, LLC

Total Not to Exceed Amount \$605,000.00

k) Craig County - District VIII (CI-2385B)

The Department has selected Smith Roberts Baldischwiler, LLC to prepare construction plans for US-60: from 0.67 miles east of SH-2, extending east 7.23 miles. Proposed project improvements: add shoulders to a 2-lane road.

CI-2385B Smith Roberts Baldischwiler, LLC

Total Not to Exceed Amount \$1,838,000.00

I) <u>Delaware County – District VIII (CI-2385C)</u>

The Department has selected MacArthur Associated Consultants, LLC to prepare construction plans for SH-10: from junction of US-59, extending east to SH-25. Proposed project improvements: add capacity to roadway.

CI-2385C MacArthur Associated Consultants, LLC

Total Not to Exceed Amount \$1,068,900.00

m) Mayes County - District VIII (CI-2424B)

The Department has selected Olsson, Inc. to prepare construction plans for US-69: southbound from 8.0 miles north of SH-20, extending north 8.0 miles. Proposed project improvements: reconstruct/rehabilitate existing facility.

CI-2424B Olsson Inc.

Total Not to Exceed Amount \$1,521,400.00

n) Rogers County - District VIII (CI-2425)

The Department has selected Grossman and Keith Engineering Co. to prepare construction plans for SH-266; from 0.45 miles east of Tulsa County line, east to junction SH-266/SH-167. Proposed project improvements: add capacity to roadway.

CI-2425 Grossman and Keith Engineering Co.

Total Not to Exceed Amount \$181,800.00

o) Rogers County - District VIII (CI-2427B)

The Department has selected Garver, LLC to provide preliminary engineering and prepare construction plans for US-412: at 4170 Road. Proposed project improvements: access improvements and intersection modification.

CI-2427B Garver, LLC

Total Not to Exceed Amount \$2,001,550.00

105. Engineering Contracts/Supplements

a) <u>Statewide - All Districts - On-Demand Project Reconnaissance Data Collection (CI-2351, Supplement)</u>

The Department previously selected ten (10) consulting firms to provide Project Reconnaissance Data Collection services.

CI-2351A	Supplement 3	BKL, Inc.
CI-2351B	Supplement 3	Garver, LLC
CI-2351C	Supplement 4	Halff Associates, Inc.
CI-2351D	Supplement 3	Native Strategies, LLC
CI-2351E	Supplement 3	Parkhill, Smith & Cooper, Inc.
CI-2351F	Supplement 3	Poe & Associates, Inc.
CI-2351G	Supplement 3	Professional Engineering Consultants, P.A.
CI-2351H	Supplement 3	The Schemmer Associates, Inc.
CI-2351I	Supplement 3	Walter P. Moore and Associates, Inc.
CI-2351J	Supplement 3	White Hawk Engineering & Design, LLC

The total aggregate increase for these Contract supplements is \$2,500,000.00

b) <u>Statewide – All Districts – On-Demand Engineering Services for Strategic Asset & Performance</u> Management (SAPM)

The Department previously selected six (6) consulting firms to provide Engineering services for Strategic Asset & Performance Management (SAPM).

CI-2382A	Supplement 1	Garver, LLC
CI-2382B	Supplement 1	HNTB Corporation
CI-2382C	Supplement 1	High Street Consulting Group, LLC
CI-2382D	Supplement 1	Jacobs Engineering Group, Inc.
CI-2382E	Supplement 1	Mbroh Engineering, Inc.
CI-2382F	Supplement 1	Olsson, Inc.

The total aggregate increase for these Contract supplements is \$2,500,000.00.

c) Statewide - All Districts - On-Demand Bridge Rehabilitation 8 Year CWP

The Department previously selected six (6) consulting firms to provide Bridge Rehabilitation services.

CI-2394A	Supplement 1	Burgess & Niple, Inc.
CI-2394B	Supplement 1	EST, Inc.
CI-2394C	Supplement 1	Garver, LLC
CI-2394D	Supplement 1	H W Lochner, Inc.
CI-2394E	Supplement 1	Jacobs Engineering Group, Inc.
CI-2394F	Supplement 1	NEO Design, LLC

The total aggregate increase for these Contract supplements is \$1,500,000.00.

d) Statewide - All Districts - On-Demand Traffic Engineering Services

The Department previously selected six (6) consulting firms to provide Traffic Engineering services.

CI-2411B Supplement 1 Freese and Nichols, Inc.

The total aggregate increase for this Contract supplement is \$250,000.00.

e) McClain County - District III

The Department previously authorized TEIM Design, PLLC to perform preliminary engineering and prepare construction plans for SH-74: at I-35, 2.8 miles south of the Cleveland County line. Proposed project improvements: replace bridge on offset alignment, safety improvements and add shoulders to a 2-lane road. This supplement is for additional engineering to develop final construction plans.

CI-2327 Supplement 1 TEIM Design, PLLC
Supplement Not to Exceed Amount \$1,262,950.00

f) Pottawatomie County – District III

The Department previously authorized CEC Corporation to prepare construction plans for US-270: from 2.6 miles south of I-40, southeast 2.3 miles. Proposed project improvements: reconstruct/rehabilitate existing facility and safety improvements. This supplement is for additional engineering to develop final construction plans.

CI-2145 Supplement 2 CEC Corporation

Supplement Not to Exceed Amount \$149,200.00

g) Seminole County - District III

The Department previously authorized Benham Design, LLC to prepare construction plans for SH-99: from 3.1 miles south of US-270, south 4.1 miles and SH-99: from 7.2 miles south of US-270, south 4.0 miles. Proposed project improvements: reconstruct/rehabilitate existing facility. This supplement is for additional engineering to develop final construction plans.

CI-2070 Supplement 7 Benham Design, LLC

Supplement Not to Exceed Amount \$172,880.00

h) Grady County - District VII

The Department previously authorized CEC Corporation to provide preliminary engineering and prepare construction plans for SH-4: at Fox Lane (EW 122), 2.24 miles north of I-44. Proposed project improvements: access improvements. This supplement is for additional engineering to develop final construction plans.

CI-2270A Supplement 2 CEC Corporation

Supplement Not to Exceed Amount \$18,070.00

ITEMS TO BE PRESENTED BY CONSTRUCTION DIVISION ENGINEER - Mr. Leonard

106. Change Orders with Cumulative Total of \$75,000.00 or Less - Information Only

- a) Adair County SH-100 SSR-201C(044)SR / 33831(04), \$15,196.02, 3.28%
- **b)** Bryan County US-69 SSP-013N(203)PM / 34363(04), \$75,000.00, 1.27%
- c) Choctaw County SH-109 STP-212C(064)PM / 27982(07), \$7,016.40, 0.14%
- d) Custer County I-40 NHPPI-4000-(150)PM / 30999(04), \$16,000.00, -0.99% Underrun
- e) Garvin County SH-29 STP-225C(082)AD / 32922(04), \$16,753.86, 3.42%
- f) Garvin County SH-74 SBR-225C(103)SB / 34231(04), \$36,459.51, 5.65%
- g) Grady County SH-19 STP-226C(098)PM / 30426(04), \$10,553.03, 0.06%
- h) Hughes County County Road STP-232C(070)CI / 32973(04), \$3,000.00, 0.57%
- i) Jefferson County SH-89 STP-234C(053)AD / 32946(04), \$343.11, 0.13%
- j) Kay County I-35 NHPPI-3500-(125)PM / 24432(15), \$39,299.44, 0.64%
- k) Kiowa County US-62B STP-238C(081)PM / 29522(04), \$56,127.50, 1.17%
- I) Leflore County Bryan SSP-264F(086)PM / 23145(15), \$12,052.81, 2.01%
- m) Major County SH-8 STP-047B(111)SS / 12569(04), #2, \$6,875.00, 0.05%
- n) Major County SH-8 STP-047B(111)SS / 12569(04), #3, \$1.00, -0.00% Underrun
- o) McIntosh County US-69 NHPP-019N(175)PM / 30572(04), \$24.67, -0.00% Underrun
- p) Murray County I-35 SBR-3500(123)SB / 33888(04), \$60,162.88, 4.09%
- q) Muskogee County County Road STP-251D(108)CI / 33051(04), \$3,400.74, 0.28%
- r) Oklahoma County I-35 NHPPI-3500-(120)PM / 20330(04), \$2,480.25, 0.05%
- s) Oklahoma County I-35 NHPPI-3500-(132)FP / 29844(04), #2, \$139,215.00, -0.23% Underrun
- t) Oklahoma County I-35 NHPPI-3500-(132)FP / 29844(04), #3, \$66,834.86, -0.11% Underrun
- u) Oklahoma County County Road STP-255D(570)CO / 34581(04), \$16,060.98, 1.76%
- v) Okmulgee County US-75 NHPP-256N(059)PM / 29699(04), \$42,172.38, 0.37%
- w) Osage County County Road STP-257C(042)CI / 30499(04), \$1,017.92, -0.02% Underrun
- x) Sequoyah County US-64 MC-268B(089)MD / 35978(04), \$4,125.00, 0.37%
- y) Texas County US-54 NHPP-008N(108)FP / 14971(42), \$5,784.00, 0.04%
- z) Washington County SH-123 STP-274B(025)(036)PM / 24348(10), \$1,925.00, 0.01%
- aa) Woods County City Street TAP-276D(037)TP / 33003(04), \$21,110.40, 1.64%

Total of Change Orders: \$212,804.86

107. Change Orders with Cumulative Total Greater than \$75,000.00

- a) Bryan County US-69 SSP-013N(203)PM / 34363(04), \$205,028.00, 3.48%
- b) Canadian County US-81 SBR-209N(094)SB / 33880(04), \$362,164.05, 8.47%
- c) Dewey County US-270 NHPP-017N(258)PM / 17671(41), \$179,469.19, 0.85%
- d) Dewey County SH-34 STP-222B(039)PM / 30333(04), \$8,776.27, 0.06%
- e) Kingfisher County SH-51 STP-237C(034)PM / 27945(04), \$1.038.966.70, 8.30%
- f) Kiowa County US-62B STP-238C(081)PM / 29522(04), \$58,801.93, 1.23%
- g) Kiowa County SH-9 SSR-238B(035)(054)(079)SR / 29638(04), \$287,477.42, 5.42%

- h) McIntosh County I-40 NHPPI-4000-(093)PM / NHPP-013N(178)PM / 31202(04), \$31.329.06. 0.49%
- Okfuskee County US-75 STP-254B(055)PM / 12972(08), \$388,571.10, 3.47%
- j) Oklahoma County I-40 NHPPI-0040-5(394)129SS / NHPPI-4000-(095)PM / 23310(04), \$154,766.16, 0.21%
- k) Osage County SH-99 STP-257B(090)PM / 29686(04), \$20,149.56, 0.49%
- l) Payne County US-177 STP-260B(056)PM / 29860(04), \$5,845.70, 0.03%
- m) Tulsa County I-44 SSP-4400(096)PM / SBR-4400(075)SB / 10981(05), \$61,235.25, 0.38%
- n) Tulsa County I-444 NHPPI-4440(009)PM / SBR-014N(112)SB / 28899(04), \$14,276.38, 0.05%
- o) Tulsa County County Road CIRB-272D(303)CO / 33566(04), \$119.65, 0.01%
- p) Washington County SH-123 STP-274B(025)(036)PM / 24348(10), \$300,000.00, 2.31%
- q) Washita County US-183 NHPP-009N(061)PM / 17669(04), #1, \$1,180,000.00, 5.33%
- r) Washita County US-183 NHPP-009N(061)PM / 17669(04), #2, \$65,738.50, 0.30%
- s) Washita County SH-152 STP-175C(090)SS / 24352(07), \$90,336.24, 1.78%
- t) Washita County SH-115 SBR-275C(076)SB / 34332(04), \$135,000.00, 12.53%
- u) Woods County US-64 STP-CRRS(011)PM / 31766(04), \$4,500.00, 0.26%
- v) Woodward County US-183 NHPP-017N(206)(256)PM / 17457(54), \$65,410.49, 0.31%

Total of Change Orders: \$4,657,961.65

ITEMS TO BE PRESENTED BY THE COMPTROLLER DIVISION

108. Proposed Bid Openings – Mr. Hackney, Project Funding Manager

- a) Final August, 2023 Proposed Bid Opening
- b) Tentative September, 2023 Proposed Bid Opening
- c) Tentative October, 2023 Proposed Bid Opening

ITEMS TO BE PRESENTED BY THE DIRECTOR OF OPERATIONS - Mr. Davis

109. Suspension of Prequalification

The suspension of Commission Rule 730:25-3-1(o)

ITEMS TO BE PRESENTED BY THE OFFICE ENGINEER - Mr. Delce

110. Awards

- a) June 8, 2023 Regular Bid Opening
- **b)** June 15, 2023 Regular Bid Opening

ITEM TO BE PRESENTED BY THE DIRECTOR - Mr. Gatz

111. Director's Report

Information Only: No Commission action required.

ITEM TO BE PRESENTED BY COMMISSION CHAIRMAN

112. Adjournment Motion

The Oklahoma Department of Transportation (ODOT) ensures that no person or groups of persons shall, on the grounds of race, color, sex, religion, national origin, age, disability, retaliation or genetic information, be excluded from participation in, be denied the benefits of, or be otherwise subjected to discrimination under any and all programs, services, or activities administered by ODOT, its recipients, sub-recipients, and contractors. To request an accommodation please contact the ADA Coordinator at 405-521-4140 or the Oklahoma Relay Service at 1-800-722-0353. If you have any ADA or Title VI questions email ODOT-ada-titlevi@odot.org.

FOR PRESENTATION AT COMMISSION MEETING OF JULY 10, 2023

99 **AGENDA ITEM NO.:**

Modification of Federal Railroad Crossing Safety Funds-Section 130 Title **SUBJECT:**

23 Funds

COUNTIES: Comanche

COMMISSIONER DISTRICTS: VII

Item(s) below qualify for safety improvements in Oklahoma under Section 130 of the Highway Safety Act. These railroad crossing improvements could include signal installations, signal preemption improvements, surface installation, concrete median installation, crossing elimination by closure, lens upgrades, crossbucks, advance warning signs, pavement markings and clearing of sight obstructions at grade crossings.

a) Comanche County - In Cache - 8th Street - JP 34640(27) - SLWC- \$192,276.51 - 45.15%

In Cache, at the crossing of 8th Street with Stillwater Central mainline, additional funding to add to a surface, cover the increased signal cost, and to fund the project with 100% federal funds. The project was originally commissioned on June 1, 2020. The additional authorization is being requested to add in a 32' concrete crossing surface to the original signal only project, to cover the cost increase of the signal portion of the project, and to cover the portion of the project that was previously designated as a local match at a total of \$192,276.51. The revised total cost of the project is \$425,897.51.

b) Garfield County - Covington - 6th St. - JP35932(16) - BNSF- \$120,550.00 - 20.56%

In Covington, at the crossing of 6th St. with the BNSF mainline, additional funding to add a surface to the signal project, which was originally commissioned on June 6, 2022, and Sept 6, 2022. The additional authorization is being requested due to increased costs, drainage, and paving on this signal/surface project at a total of \$120,550.00. The revised total cost of the project is \$586,315.00.

COMMISSION APPROVAL IS RECOMMENDED.

	PROJECT LIST									
FEDERAL AT-GRADE RAILROAD CROSSING SAFETY FUNDS SECTION 130 TITLE 23 FUNDS										
STATE OF OKLAHOMA RAILROAD MAINTENANCE REVOLVING FUNDS										
PART NO	COUNTY	C D	HIGHWAY/ ROADWAY	DESCRIPTION	DOT ID NUMBER	FEDERAL FUNDS	STATE FUNDS	RAILROAD COMPANY FUNDS	CITY/ COUNTY FUNDS	TOTAL FUNDS
a	Comanche	7	8th Street	SLWC	669229H	\$192,276.51	\$0.00	\$0.00	\$0.00	\$192,276.51
ь	Garfield	4	6th Street	BNSF	673805D	\$108,495.00	\$0.00	\$12,055.00	\$0.00	\$120,550.00
			Grand Totals			\$300,771.51	\$0.00	\$12,055.00	\$0.00	\$312,826.51

FOR PRESENTATION AT COMMISSION MEETING OF JULY 10, 2023

AGENDA ITEM NO.: 100

SUBJECT: Programming of Federal Railroad Crossing Safety Funds-Section 130

Title 23 Funds

COUNTIES: Cleveland, Marshall, Creek, Okmulgee, Alfalfa, Ottawa, & Logan

COMMISSIONER DISTRICTS: I, II, III, IV, VI, VIII

Item(s) below qualify for safety improvements in Oklahoma under Section 130 of the Highway Safety Act. These railroad crossing improvements could include signal installations, signal preemption improvements, surface installation, concrete median installation, crossing elimination by closure, lens upgrades, crossbucks, advance warning signs, pavement markings and clearing of sight obstructions at grade crossings.

a) Cleveland County - Commission District III

In Moore, construction funding for a signal replacement and surface project which includes replacement of cantilever and pedestal mounted flashing lights with gates, and installation of a 96' concrete crossing surface at the intersection of 12th St. with BNSF's mainline. Total cost is \$1,149,011.00. 90% Federal-aid grade crossing funds and 10% Railroad funds.

b) Marshall County - Commission District II

Near Madill, construction funding for a signal/surface project which includes the installation of pedestal mounted flashing lights and gates and 32' concrete crossing surface at the intersection of EW Archard Rd/Hwy 106 and the BNSF's mainline. Total cost is \$546,842.00. 90% Federal-aid grade crossing funds and 10% Railroad funds.

c) Creek County – Commission District VIII

Near Mannford, construction funding for a median, signal replacement, and surface project which includes installation of 110' of raised concrete median, replacement of pedestal mounted flashing lights and gates, and 40' concrete crossing surface at the intersection of SH-48 with the BNSF's mainline. Total cost is \$519,233.00. 90% Federal-aid grade crossing funds and 10% Railroad funds.

d) Okmulgee County - Commission District I

Near Okmulgee, construction funding for a signal project that includes the installation of pedestal mounted flashing lights with gates at the intersection of Gun Club Road and the BNSF's mainline. Total cost is \$332,010.00. 90% Federal-aid grade crossing funds and 10% Railroad funds.

e) Creek County - Commission District VIII

Near Mannford, construction funding for a signal/surface project that includes the installation of pedestal mounted flashing lights and gates and a 32' concrete crossing surface at the intersection of Salt Creek Road with the BNSF's mainline. Total cost is \$439,717.00. 90% Federal-aid grade crossing funds and 10% Railroad funds.

f) Alfalfa County – Commission District VI

Near Goltry, construction funding for signal/surface project that includes the installation of pedestal mounted flashing lights and gates and a 32' concrete crossing surface at the intersection of CR N2729/Newell Ave. with the BNSF's mainline. Total cost is \$810,926.00. 90% Federal-aid grade crossing funds and 10% Railroad funds.

g) Ottawa County - Commission District VIII

In Afton, construction funding for signal/surface project that includes the installation of two pedestal mounted flashing lights with gates, installation of crossing control house and a full depth 40' concrete crossing surface at the intersection of CR E0210 and the BNSF's mainline. Total cost is \$541,938.00. 90% Federal-aid grade crossing funds and 10% Railroad funds.

h) <u>Logan County – Commission District IV</u>

Near Guthrie, construction funding for a signal project that includes the installation of pedestal mounted flashing lights with gates at the intersection of CR E0680 and the BNSF's mainline. Total cost is \$376,506.00. 90% Federal-aid grade crossing funds and 10% Railroad funds.

COMMISSION APPROVAL IS RECOMMENDED.

PROJECT LIST

FEDERAL AT-GRADE RAILROAD CROSSING SAFETY FUNDS SECTION 130 TITLE 23 FUNDS

STATE OF OKLAHOMA RAILROAD MAINTENANCE REVOLVING FUNDS

PART NO	COUNTY	C D	HIGHWAY/ ROADWAY	DESCRIPTION	DOT ID NUMBER	FEDERAL FUNDS	STATE FUNDS	RAILROAD COMPANY FUNDS	CITY/ COUNTY FUNDS	TOTAL FUNDS
a	Cleveland	III	NE 12th St.	BNSF	012187G	\$1,034,109.90	\$0.00	\$114,901.10	\$0.00	\$1,149,011.00
b	Marshall	II	EW Archard Rd	BNSF	672989C	\$492,157.80	\$0.00	\$54,684.20	\$0.00	\$546,842.00
c	Creek	VIII	SH-48	BNSF	673655X	\$467,309.70	\$0.00	\$51,923.30	\$0.00	\$519,233.00
d	Okmulgee	I	Gun Club Rd	BNSF	671826P	\$298,809.00	\$0.00	\$33,201.00	\$0.00	\$332,010.00
e	Creek	VIII	Salt Creek Rd	BNSF	673650N	\$395,745.30	\$0.00	\$43,971.70	\$0.00	\$439,717.00
f	Alfalfa	VI	Newell Ave	BNSF	673872X	\$729,833.40	\$0.00	\$81,092.60	\$0.00	\$810,926.00
g	Ottawa	VIII	CR E0210	BNSF	668436Y	\$487,744.20	\$0.00	\$54,193.80	\$0.00	\$541,938.00
h	Logan	IV	CR E0680	BNSF	012021C	\$338,855.40	\$0.00	\$37,650.60	\$0.00	\$376,506.00
			Grand Totals	-		\$4,244,564.70	\$0.00	\$471,618.30	\$0.00	\$4,716,183.00

FOR PRESENTATION AT COMMISSION MEETING OF JULY 10, 2023

AGENDA ITEM NO: 101

SUBJECT: Speed Zone Revisions

a) Two Locations - Commission District I

Along SH-51 in Cherokee County including the Town of Hulbert

Length

55 MPH ZONE

Beginning at the Wagoner and Cherokee county line, extending easterly 0.71 miles to a point 0.20 miles east of Woodland Hills Ln.

PRESENTLY NOT ZONED

PRESENTLY POSTED 55 MPH (ZONING CHANGE)

0.71 miles

65 MPH ZONE

Beginning at a point 0.20 miles east of Woodland Hills Ln, extending easterly 5.77 miles to a point 0.26 miles west of Wilson Ln.

PRESENTLY NOT ZONED, 55, 50 MPH

PRESENTLY POSTED 65 MPH (ZONING CHANGE)

5.77 miles

60 MPH ZONE

Beginning at a point 0.26 miles west of Wilson Ln, extending easterly 0.17 miles to a point 0.09 miles west of Wilson Ln.

PRESENTLY ZONED 50 MPH

PRESENTLY POSTED 60 MPH (ZONING CHANGE)

0.17 miles

50 MPH ZONE

Beginning at a point 0.09 miles west of Wilson Ln, extending easterly 0.28 miles to a point 0.20 miles east of Wilson Ln.

PRESENTLY NOT ZONED

PRESENTLY POSTED 50 MPH (ZONING CHANGE)

0.28 miles

40 MPH ZONE

Beginning at a point 0.20 miles east of Wilson Ln, extending easterly 0.24 miles to a point 0.14 miles east of Wilson Ln.

PRESENTLY ZONED 40 MPH

PRESENTLY POSTED 40 MPH (NO CHANGE)

0.24 miles

30 MPH ZONE CONTAINING A 25 MPH SCHOOL ZONE

Beginning at a point 0.14 miles west of the SH-51 & SH-80 intersection, extending easterly 0.38 miles to a point 0.10 miles east of Birch St.

SCHOOL ZONE (0.20 Mile)

Beginning at a point 0.10 miles west of the SH-51 & SH-80 intersection, extending easterly 0.20 miles to a point 0.04 miles west of Birch St.

Effective only on regular school days, From 7:30 AM to 8:15 AM and From 2:45 PM to 3:30 PM

PRESENTLY ZONED 25, 40 MPH SCHOOL ZONE PRESENTLY NOT ZONED POSTED 35 & 25 SZ MPH (ZONING CHANGE)

0.38 miles

40 MPH ZONE

Beginning at a point 0.10 miles east of Birch St, extending easterly 0.14 miles to a point 0.04 miles west of Lake Region Rd.

PRESENTLY NOT ZONED, 40, 50 MPH
PRESENTLY POSTED 40 MPH (ZONING CHANGE)

0.14 miles

50 MPH ZONE

Beginning at a point 0.04 miles west of Region Lake Rd, extending easterly 0.15 miles to a point 0.11 miles east of Lake Region Rd.

PRESENTLY NOT ZONED
PRESENTLY POSTED 50 MPH (ZONING CHANGE)

0.15 miles

60 MPH ZONE

Beginning at a point 0.11 miles east of Region Lake Rd, extending easterly 0.19 miles to a point 0.30 miles east of Lake Region Rd.

PRESENTLY NOT ZONED, 35 MPH
PRESENTLY POSTED 60 MPH (ZONING CHANGE)

0.19 miles

65 MPH ZONE

Beginning at a point 0.30 miles east of Region Lake Rd, extending southeasterly 7.47 miles to a point 0.68 miles west of the SH-51 & SH-51S intersection.

PRESENTLY NOT ZONED, 35 MPH
PRESENTLY POSTED 65 MPH (ZONING CHANGE)

7.47 miles

55 MPH ZONE

Beginning at a point 0.68 miles west of the SH-51 & SH-51S intersection, extending easterly 0.34 miles to a point 0.34 miles west of the SH-51 & SH-51S intersection.

PRESENTLY NOT ZONED

PRESENTLY POSTED 55 MPH (ZONING CHANGE)

0.34 miles

45 MPH ZONE

Beginning at a point 0.34 miles west of the SH-51 & SH-51S intersection, extending easterly 0.18 miles to a point 0.16 miles west of the SH-51 & SH-51S intersection.

PRESENTLY NOT ZONED

PRESENTLY POSTED 45 MPH (ZONING CHANGE)

0.18 miles

35 MPH ZONE

Beginning at a point 0.16 miles west of the SH-51 & SH-51S intersection, extending easterly 0.16 miles to the SH-51 & SH-51S intersection.

PRESENTLY NOT ZONED

PRESENTLY POSTED 35 MPH (ZONING CHANGE)

0.16 miles

=======

TOTAL APPROXIMATE LENGTH ZONED

16.18 miles

2. Along SH-80 in Cherokee County including the Town of Hulbert

Length

35 MPH ZONE

Beginning at the SH-80 & SH-251A intersection, extending southerly 0.39 miles to a point 0.39 miles south of the SH-80 & SH-251A intersection.

PRESENTLY NOT ZONED

PRESENTLY POSTED 35 MPH (ZONING CHANGE)

0.39 miles

45 MPH ZONE

Beginning at a point 0.39 miles south of the SH-80 & SH-251A intersection, extending easterly 0.37 miles to a point 0.76 miles southeast of the SH-80 & SH-251A intersection.

PRESENTLY NOT ZONED

PRESENTLY POSTED 45 MPH (ZONING CHANGE)

0.37 miles

55 MPH ZONE

Beginning at a point 0.76 miles southeast of the SH-80 & SH-251A intersection, extending northeasterly 1.40 miles to the SH-80 & W 790 Rd intersection.

PRESENTLY NOT ZONED
PRESENTLY POSTED 55 MPH (ZONING CHANGE)

1.40 miles

45 MPH ZONE

Beginning at the SH-80 & W 790 Rd intersection, extending northwesterly then easterly 10.50 miles to a point 0.07 miles south of Wilson Ln.

PRESENTLY NOT ZONED PRESENTLY POSTED 55, 50 MPH (CHANGE)

10.50 miles

40 MPH ZONE

Beginning a point 0.07 miles south of Wilson Ln, extending northeasterly 0.40 miles to a point 0.30 miles west of the Broadway & 6th St intersection.

PRESENTLY NOT ZONED, 40, 50 MPH PRESENTLY POSTED 40 MPH (ZONING CHANGE)

0.40 miles

30 MPH ZONE CONTAINING A 25 MPH SCHOOL ZONE

Beginning at a point 0.30 miles west of the Broadway & 6th St intersection, extending easterly then northerly 0.51 miles to the SH-51 & SH-80 intersection.

SCHOOL ZONE (0.40 Mile)

Beginning at a point 0.20 miles west of the Broadway & 6th St intersection, extending easterly then northerly 0.40 miles to the SH-51 & SH-80 intersection.

Effective only on regular school days, From 7:30 AM to 8:15 AM and From 2:45 PM to 3:30 PM

PRESENTLY ZONED 40, 35 MPH SCHOOL ZONE PRESENTLY NOT ZONED POSTED 40, 30 MPH (CHANGE)

0.51 miles

=======

TOTAL APPROXIMATE LENGTH ZONED

13.57 miles

b) One Location - Commission District II

1. Along SH-78 in Bryan County including the City of Durant

Length

45 MPH ZONE CONTAINING A 35 MPH SCHOOL ZONE

Beginning at a point 0.70 miles north of University Blvd, extending 1.10 miles north to a point 0.32 miles north of E2060 RD (Gerlach Dr).

SCHOOL ZONE (0.16 Mile)

Beginning at a point 0.07 miles north of E2060 RD (Gerlach Dr), extending north 0.16 miles to a point 0.23 mile north of E2060 Rd.

Effective only on regular school days, From 7:15 AM to 8:00 AM and From 2:15 PM to 3:00 PM

PRESENTLY ZONED 45, 55 MPH SCHOOL ZONE PRESENTLY NOT ZONED POSTED 45, 55 MPH (CHANGE)

1.10 miles

55 MPH ZONE

Beginning at a point 0.32 mile north of E2060 RD, extending north 0.48 miles to the junction of SH-78 and US-69.

PRESENTLY ZONED 55 MPH
PRESENTLY POSTED 55 MPH (NO CHANGE)

0.48 miles

=======

TOTAL APPROXIMATE LENGTH ZONED

1.58 miles

c) Three Locations - Commission District III

1. Along US-270 in Pottawatomie County including the City of Tahleguah

Length

65 MPH ZONE

Beginning at a point 0.52 miles north of Benson Park Rd, extending southerly 2.84 miles to the south side of the US-270, US-177, & SH-9 junction's bridge.

PRESENTLY ZONED 55 MPH
PRESENTLY POSTED 65 MPH (ZONING CHANGE)

2.84 miles

55 MPH ZONE

Beginning at the US-270, US-177, & SH-9 junction's east bridge, extending easterly 0.14 miles to a point 0.14 miles east of the east bridge.

PRESENTLY NOT ZONED
PRESENTLY POSTED 55 MPH (ZONING CHANGE)

0.14 miles

65 MPH ZONE

Beginning at a point 0.14 miles east of the US-270, US-177, & SH-9 junction's east bridge, extending easterly 8.19 miles to the Pottawatomie & Seminole county line.

PRESENTLY NOT ZONED POSTED 65 MPH (ZONING CHANGE)

8.19 miles

=======

TOTAL APPROXIMATE LENGTH ZONED

5.43 miles

2. Along SH-9 in Pottawatomie County including the City of Tahlequah

Length

65 MPH ZONE

Beginning at the SH-9 & SH-102 junction, extending easterly 5.39 miles to a point 0.03 miles east of Mitchell Rd.

PRESENTLY NOT ZONED
POSTED 65 MPH (ZONING CHANGE)

5.39 miles

55 MPH ZONE

Beginning at a point 0.03 miles east of Mitchell Rd, extending easterly 0.18 miles to a point 0.21 miles east of Mitchell Rd.

PRESENTLY NOT ZONED POSTED 65 MPH (CHANGE)

0.18 miles

45 MPH ZONE

Beginning at a point 0.21 miles east of Mitchell Rd, extending easterly 0.16 miles to a point 0.25 miles west of N 13th St.

PRESENTLY NOT ZONED POSTED 55 MPH (CHANGE)

0.16 miles

35 MPH ZONE CONTAINING A 30 MPH SCHOOL ZONE

Beginning at a point 0.25 miles west of N 13th St, extending easterly 0.80 miles to a point 0.10 miles west of N Broadway St.

SCHOOL ZONE (0.51 miles)

Beginning at a point 0.09 miles west of N 13th St, extending easterly 0.51 miles to a point 0.22 miles west of N Broadway St.

Effective only on regular school days, From 7:15 am to 8:15 am and from 3:00 pm to 4:00 pm

PRESENTLY ZONED 45, 35 MPH SCHOOL ZONE PRESENTLY NOT ZONED PRESENTLY POSTED 45, 35, 25 SZ MPH (CHANGE)

0.80 miles

25 MPH ZONE

Beginning at a point 0.10 miles west of N Broadway St, extending easterly 0.23 miles to a point 0.13 miles west of N Broadway St.

PRESENTLY ZONED 25 MPH POSTED 25 MPH (NO CHANGE)

0.23 miles

35 MPH ZONE

Beginning at a point 0.13 miles east of N Broadway St, extending easterly 0.38 miles to a point 0.31 miles west of the US-270, US-177, & SH-9 junction's east bridge.

PRESENTLY ZONED 35, 45 MPH POSTED 35 MPH (ZONING CHANGE)

0.38 miles

45 MPH ZONE

Beginning at a point 0.31 miles west of the US-270, US-177, & SH-9 junction's east bridge, extending easterly 0.20 miles to a point 0.31 miles west of the US-170, US-277, & SH-9 junction's east bridge.

PRESENTLY ZONED 45 MPH POSTED 45 MPH (NO CHANGE)

0.23 miles

55 MPH ZONE

Beginning at a point 0.31 miles west of the US-270, US-177, & SH-9 junction's east bridge, extending easterly 0.11 miles to the US-270, US-177, & SH-9 junction's east bridge.

PRESENTLY ZONED 45 MPH POSTED 55 MPH (ZONING CHANGE)

0.11 miles

=======

TOTAL APPROXIMATE LENGTH ZONED

7.48 miles

3. Along US-177 in Pottawatomie County including the City of Tahlequah

Length

65 MPH ZONE

Beginning at a point 0.52 miles north of the US-270 & SH-39 junction, extending northerly 18.48 miles to the south side of the US-270, US-177, & SH-9 junction's bridge.

PRESENTLY NOT ZONED POSTED 65 MPH (ZONING CHANGE)

18.48 miles

=======

TOTAL APPROXIMATE LENGTH ZONED

18.48 miles

d) One Location - Commission District VI

1. Along SH-95 in Texas County

Length

65 MPH ZONE

Beginning at US-64, extending northerly 15.65 miles to a point 0.28 miles south of US-56.

PRESENTLY ZONED 70 DAY / 60 NIGHT PRESENTLY POSTED 65 MPH (ZONING CHANGE)

15.65 miles

60 MPH ZONE

Beginning at a point 0.28 miles south of US-56, extending north 0.15 miles to a point 0.13 miles south of US-56.

PRESENTLY ZONED 70 DAY / 60 NIGHT PRESENTLY POSTED 65 MPH (CHANGE)

0.15 miles

50 MPH ZONE

Beginning at a point 0.13 miles south of US-56, extending north 0.13 miles to US-56.

PRESENTLY ZONED 70 DAY / 60 NIGHT PRESENTLY POSTED 65 MPH (CHANGE)

0.13 miles

40 MPH ZONE

Beginning at US-56, extending north 0.12 miles to the Kansas State Line.

PRESENTLY ZONED 70 DAY / 60 NIGHT PRESENTLY NOT POSTED (CHANGE)

0.12 miles

=======

TOTAL APPROXIMATE LENGTH ZONED

16.05 miles

Engineering studies have been conducted at these locations in accordance with current Department of Transportation Rules, Regulations, and Policies.

Commission Approval is Recommended

Commission Action

RESOLUTION NO. 23-06

A RESOLUTION APPROVING STATE OF OKLAHOMA DEPARTMENT OF TRANSPORTATION SCHOOL ZONE SPEED LIMIT MODIFICATION

WHEREAS, the <u>Town of Hulbert</u> has been requested by the Oklahoma Department of Transportation (hereafter referred to as "the Department") to amend and change the school zone speed limits and/or the permanent speed zone limits on <u>SH-51 & SH-80</u> near the school; and,

WHEREAS, the <u>Town of Hulbert</u> agrees that the school zone speed limit will be reduced to <u>25 MPH</u> only during regular school days, from <u>7:30 A.M.</u> to <u>8:15 A.M.</u> and from <u>2:45 P.M.</u> to <u>3:30 P.M.</u>; and agrees to program the flashers as such; and,

WHEREAS, if at a future time the hours of operation of the school change, the boundaries of the school change, or other circumstances change, the SPEED LIMIT(S) and/or the DISPLAY TIMES can only be altered through another approved commission action; and the Town of Hulbert will notify the Department to investigate, concur, and start the process; and,

NOW, THEREFORE, BE IT RESOLVED that the <u>Town of Hulbert</u> concurs with the school zone speed limits and/or the permanent speed zone limits proposed by the Department.

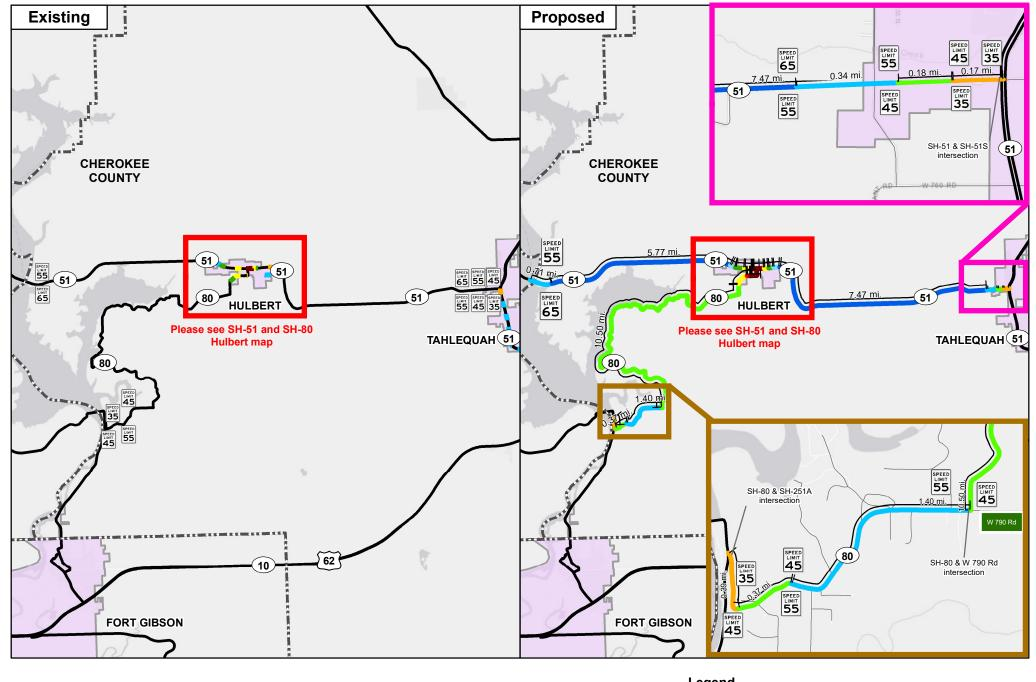
PASSED AND APPROVED at a regular meeting of the <u>Town of Hulbert</u> and duly signed by the Mayor this day of July 2022.

TOWN of HULBERT

Mayor or City Manager

ATTEST:

(SEAL)



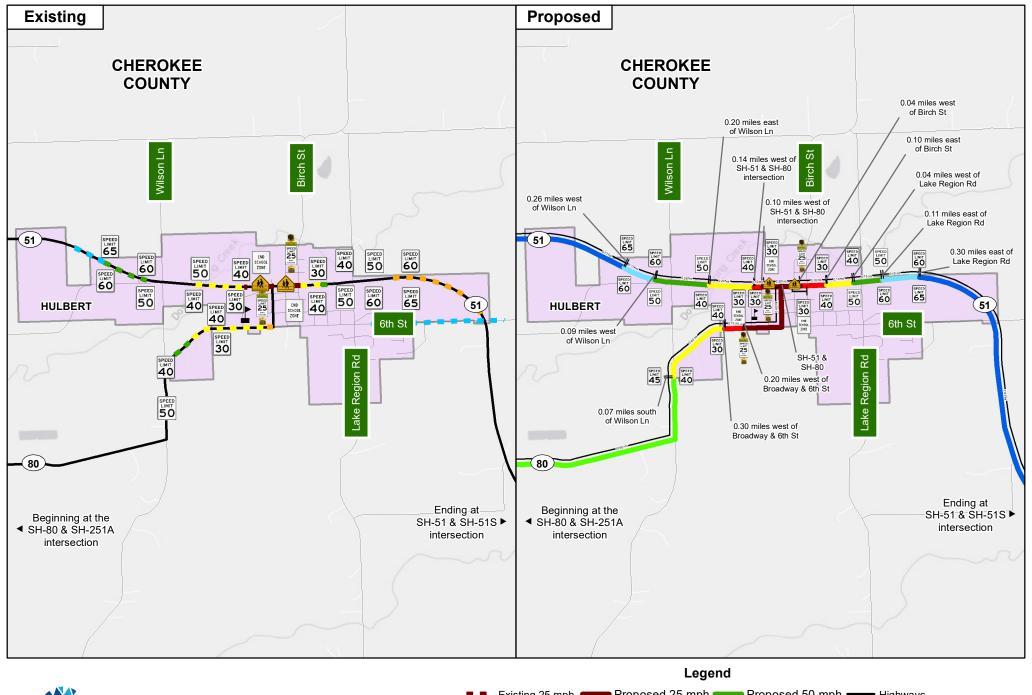


SH-51 and SH-80 Speed Zone Revision

Legend








Existing 55 mph —



SH-51 and SH-80 Hulbert Speed Zone Revision



Proposed 45 mph



School

RESOLUTION NO.: R-2023-11

A RESOLUTION APPROVING STATE OF OKLAHOMA DEPARTMENT OF TRANSPORTATION SCHOOL ZONE SPEED LIMIT MODIFICATION

WHEREAS, the City of Durant has been requested by the Oklahoma Department of Transportation (hereafter referred to as "the Department") to amend and change the school zone speed limits and/or the permanent speed zone limits on SH-78 near the school; and,

WHEREAS, the City of Durant agrees that the school zone speed limit will be reduced to 35 MPH only during regular school days, from 7:15 A.M. to 8:00 A.M. and from 2:15 P.M. to 3:00 P.M.; and agrees to program the flashers as such; and,

WHEREAS, if at a future time the hours of operation of the school change, the boundaries of the school change, or other circumstances change, the SPEED LIMIT(S) and/or the DISPLAY TIMES can only be altered through another approved commission action; and the City of Durant will notify the Department to investigate, concur, and start the process; and,

NOW, THEREFORE, BE IT RESOLVED that the City of Durant concurs with the school zone speed limits and/or the permanent speed zone limits proposed by the Department.

PASSED AND APPROVED at a regular meeting of the City of Durant and duly signed by the Mayor this 9th day of May, 2023.

CITY OF DURANT

: 1 W Work

ATTEST:

(SEAL)

OF DUARTING OF OKLAHIMINA OF OKLAHIMINA

FOR PRESENTATION AT THE JULY 10, 2023 COMMISSION MEETING

AGENDA ITEM NO.: 102(a)

SUBJECT: Land Sale, District IV, 11474(05), Part of Parcel 10,

Part of the NE/4, Section 21, T19N, R9W,

Kingfisher County.

LOCATION: Located on the north side of SH-51 and the Cimmaron

River, approximately 14.38 miles west of the Jct. of US-81

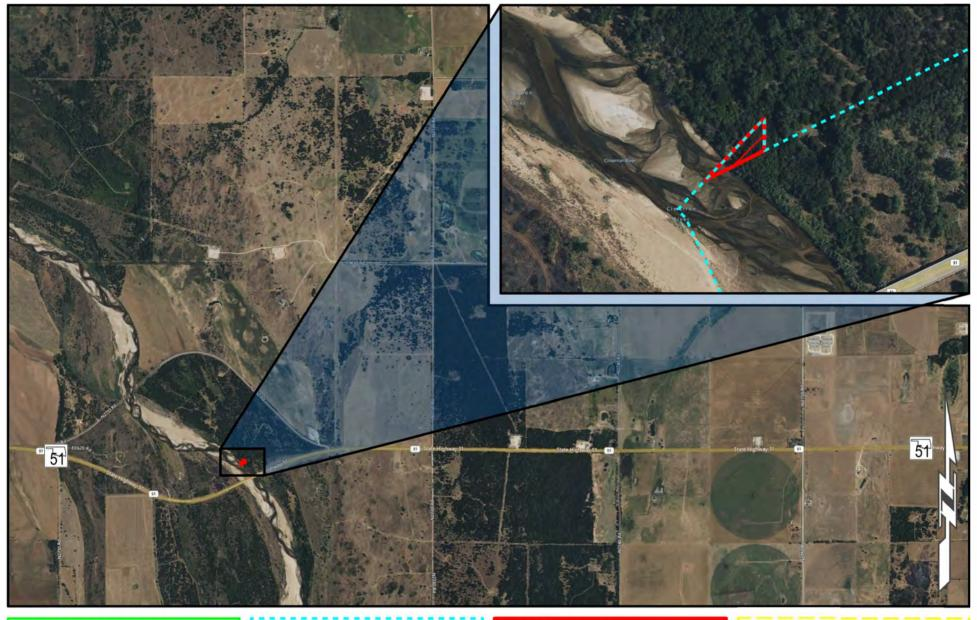
in Hennessey, OK.

In 2001, the Oklahoma Department of Transportation acquired in fee as a partial taking of 0.91 acres of right-of-way on the above referenced project.

The Department received a request from Sloan Smith, asking the Department to dispose of any excess portion of Parcel 10 on the above-referenced project. Sloan Smith is requesting the property his personal use. The Department has determined that 0.16 acres of Parcel 10 is surplus to the Department's needs.

Bid packets were prepared and sent out with the minimum bid based on the current fair market value of \$331.00 for the 0.16 acres of property. On June 8, 2023 the Department received and opened two (2) bids. The Department accepted the high bid of \$3,411.11 for the 0.16 acres from Two Twelve Development, LLC.

Approval of this sale is recommended.



Limits of No Access

Existing Right-of-Way

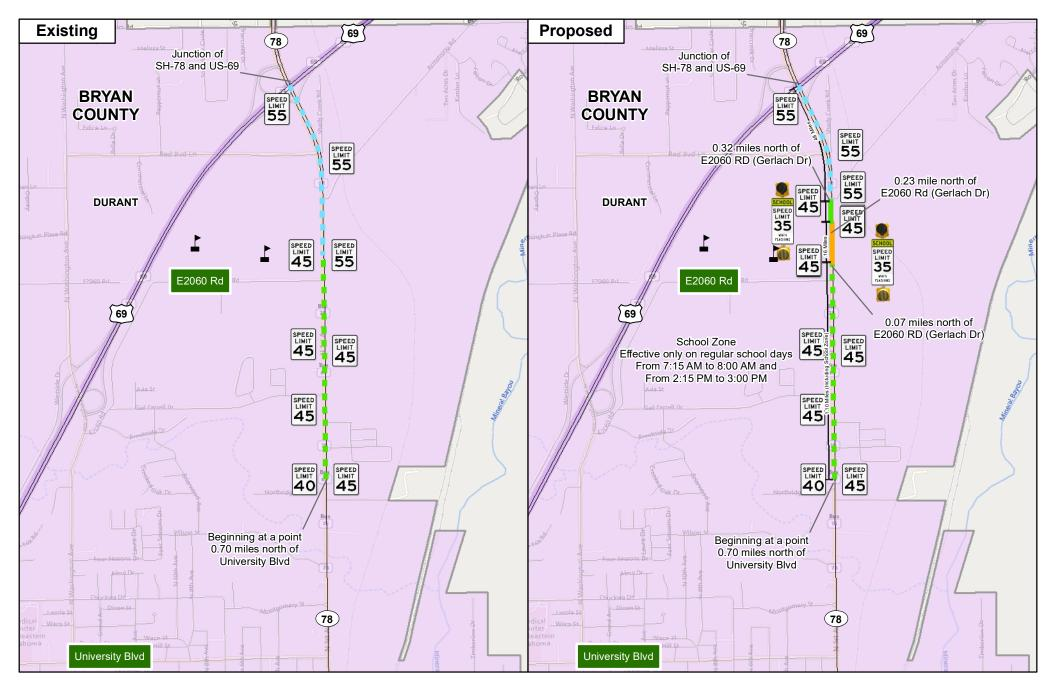
Requested Area

Easement



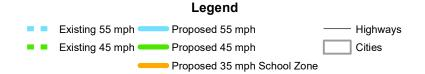
OKLAHOMA Transportation SH-51 | 11474(05) | Kingfisher County

Part of Parcel(s): 10 \$3,411.11 ≈ 0.16 ac. (6,978.32 sq. ft.) Price: Size:





SH-78 Durant Speed Zone Revision





RESOLUTION NO. <u>2023-05</u>

A RESOLUTION APPROVING STATE OF OKLAHOMA DEPARTMENT OF TRANSPORTATION SCHOOL ZONE SPEED LIMIT MODIFICATION

WHEREAS, the <u>City of Tecumseh</u> has been requested by the Oklahoma Department of Transportation (hereafter referred to as "the Department") to amend and change the school zone speed limits and/or the permanent speed zone limits on <u>US-177</u>, <u>US-270 & SH-9</u> near the school; and,

WHEREAS, the <u>City of Tecumseh</u> agrees that the school zone speed limit will be reduced to <u>30</u> MPH only during regular school days, from <u>7:15 A.M.</u> to <u>8:15 A.M.</u> and from <u>3:00 P.M.</u> to <u>4:00 P.M.</u>; and agrees to program the flashers as such; and,

WHEREAS, if at a future time the hours of operation of the school change, the boundaries of the school change, or other circumstances change, the SPEED LIMIT(S) and/or the DISPLAY TIMES can only be altered through another approved commission action; and the City of Tecumseh will notify the Department to investigate, concur, and start the process; and,

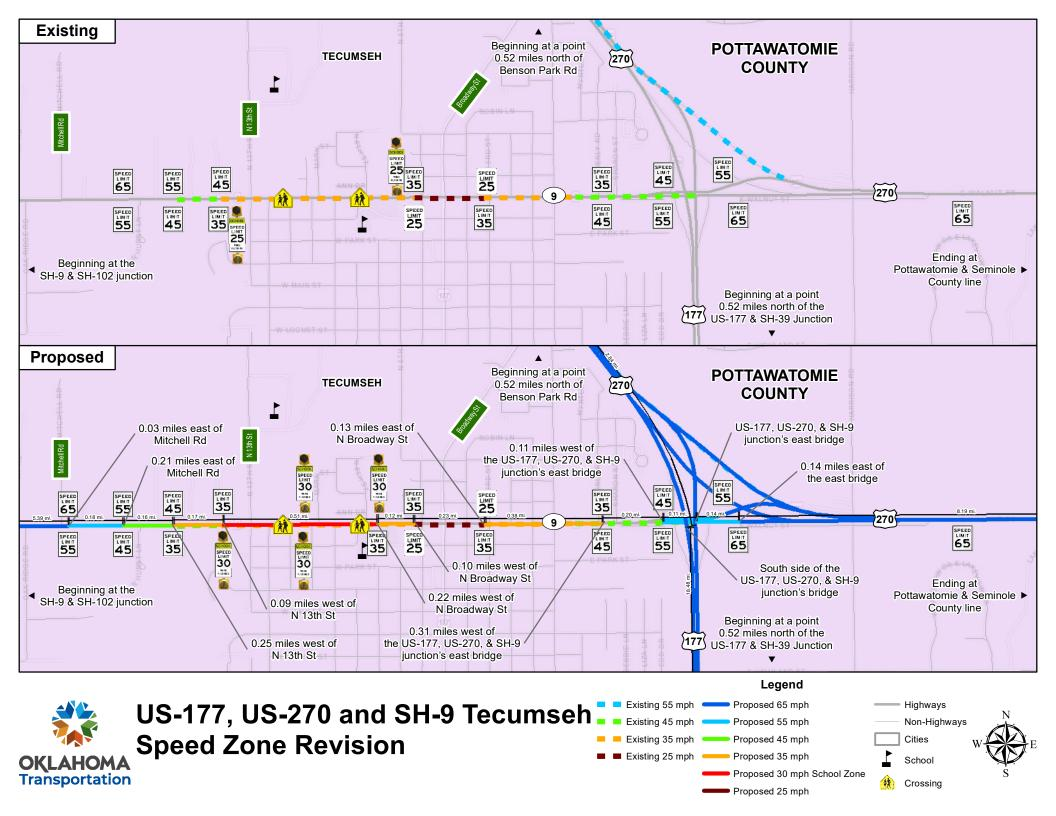
NOW, THEREFORE, BE IT RESOLVED that the <u>City of Tecumseh</u> concurs with the school zone speed limits and/or the permanent speed zone limits proposed by the Department.

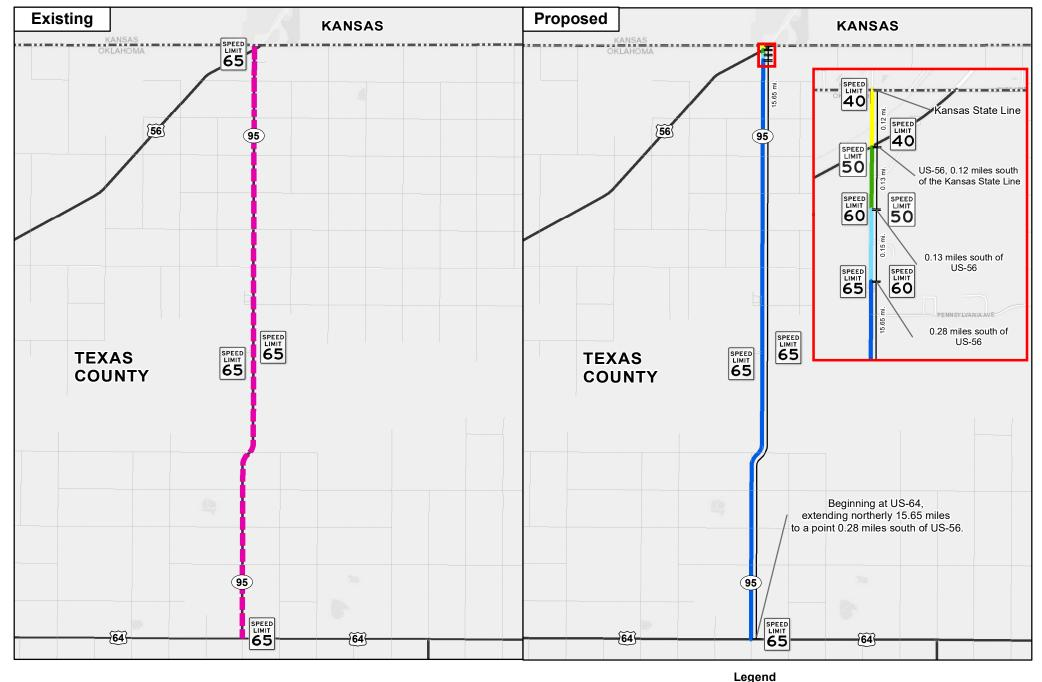
PASSED AND APPROVED at a regular meeting of the <u>City of Tecumseh</u> and duly signed by the Mayor or City Manager this <u>300</u> day of <u>April</u>, 2023.

City of Tecumseh

By

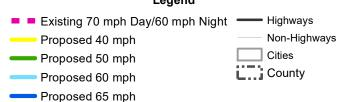
Mayor or City Manage







SH-95 Texas County Speed Zone Modification





FOR PRESENTATION AT THE JULY 10, 2023 COMMISSION MEETING

AGENDA ITEM NO.: 102(b)

SUBJECT: Land Sale, District IV, FAP-F-396(10), Part of Parcel 8,

Part of the NW/4, Section 7, T22N, R5W,

Garfield County

LOCATION: Located along the north side of US-64 / US-412 and east of

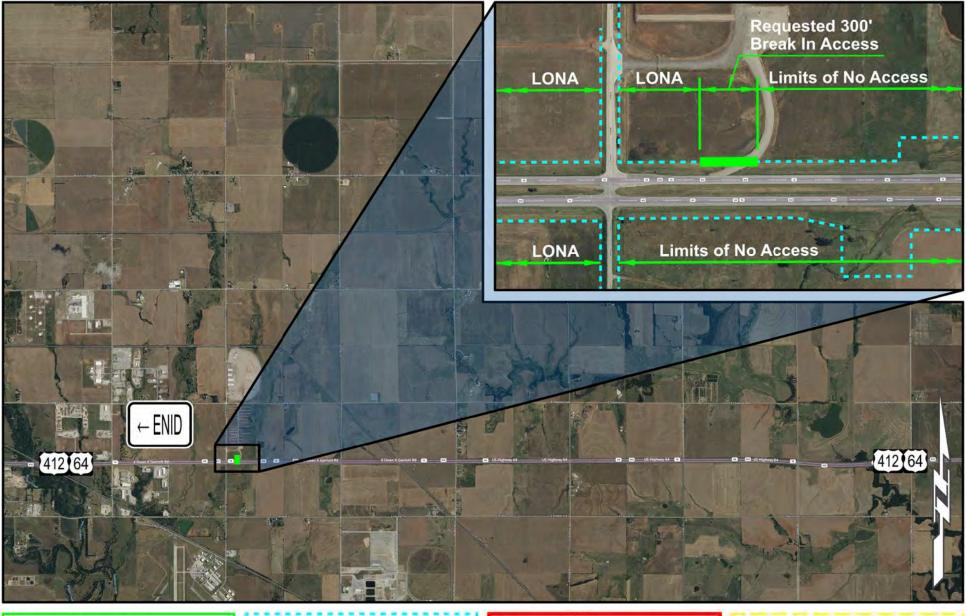
N. 66th Street, in Enid, OK.

In 1962, the Department acquired by easement, 2.38 acres of right-of-way and access rights as a partial taking on the above referenced project.

This office has received a written request from Paul Masters of Transportation Partners & Logistics, LLC, asking the Department to dispose of any portion of the access rights on the above-referenced project. Transportation Partners & Logistics, LLC is requesting the Access Rights to incorporate into their abutting land for better access to US -64 / US-412.

Transportation Partners & Logistics, LLC has accepted the Department's individual offer for the 300 linear feet of access rights, based on the current fair market value, of \$7,460.00.

Approval of this sale is recommended.



Limits of No Access

Existing Right-of-Way

Requested Area

Easement



SURPLUS LOCATION MAP OKLAHOMA Transportation US-64 / US-412 | FAP-F-396(10) | Garfield County

Part of Parcel(s):

08

Price:

\$7,460.00

Size:

≈ 300 liner feet of Access

FOR PRESENTION AT THE COMMISSION MEETING ON JULY 10th, 2023

AGENDA ITEM NO.: 103

SUBJECT: State Highway System Revision

Removal of SH-37 between I-44 and Sunnylane

Ave. in Oklahoma City and Moore

COUNTY: Cleveland

This item is necessitated by the City of Oklahoma City's and the City of Moore's request for removal of SH-37 in Cleveland County.

Remove from the State Highway System, a total of approximately 4.00 miles of SH-37, between Santa Fe Ave. and extending East to Sunnylane Ave. in Moore. Also, to remove from the State Highway System, a total of approximately 4.55 miles of SH-37, between the junction of SH-37 and I-44, extending East to Santa Fe Ave. in Oklahoma City. The entire route of SH-37, including right-of-way, will be transferred to the appropriate local jurisdictions for further maintenance. The total length of the entire route being removed from the State Highway system is 8.55 miles.

In accordance with state law, a Public Removal Hearing was held June 1, 2023 at ODOT Headquarters in Oklahoma City, OK.

This revision will become effective upon approval by the State Transportation Commission, completion of new construction and completion of certification by the District III Engineer that the proposed removed roadways meet mandated criteria.

The Department recommends approval of this item.

FOR PRESENTATION AT THE COMMISSION MEETING ON JULY 10, 2023

AGENDA ITEM NO: 104

.

SUBJECT: Engineering Contracts

a) <u>Statewide – All Districts – On-Demand Transportation Alternatives Project Design (Cl-2442)</u>

The Department has selected six (6) firms to provide Transportation Alternatives Project Design. These firms may be utilized on an as-needed basis in support of the Department's staff.

CI-2442A	Cowan Group Engineering, LLC
CI-2442B	Guy Engineering Services, Inc.
CI-2442C	Halff Associates, Inc.
CI-2442D	LandPlan Consultants, Inc.
CI-2442E	Native Strategies, LLC
CI-2442F	R. L. Shears Company, PC

The aggregate not to exceed amount for these six (6) contracts is \$1,500,000.00 and will be task driven for the on-call services and agreed upon by the Consulting Firm and Department as needed.

b) <u>Statewide – All Districts – On-Demand Cultural Resources Inventories, NRHP</u> Evaluations & Mitigation Proposals (CI-2443)

The Department has selected seven (7) firms to provide Cultural Resources Inventories, NRHP Evaluations & Mitigation Proposals. These firms may be utilized on an as-needed basis in support of the Department's staff.

CI-2443A	Alpine Archaeological Consultants, Inc.
CI-2443B	AmaTerra Environmental, Inc.
CI-2443C	Blanton and Associates, Inc.
CI-2443D	Integrated Environmental Solutions, LLC
CI-2443E	Mead and Hunt, Inc.
CI-2443F	Stantec Consulting Services, Inc.
CI-2443G	WSP USA Environment & Infrastructure, Inc.

The aggregate not to exceed amount for these seven (7) contracts is \$2,100,000.00 and will be task driven for the on-call services and agreed upon by the Consulting Firm and Department as needed.

c) Okmulgee County - District I (CI-2419C)

The Department has selected Halff Associates, Inc. to prepare construction plans for I-40: from approximately 0.5 miles west of Indian Nation Turnpike, extending east 6.0 miles to McIntosh County line. Proposed project improvements: reconstruct/rehabilitate existing facility. Services to include survey, geotechnical investigations, pavement design, utilities, preliminary and final design and will culminate in the submittal of plans, specifications and estimates, (PS&E).

CI-2419C Halff Associates, Inc.

Total Not to Exceed Amount \$507,500.00

Project JP-35848(04) is included in the 8-year construction work plan with a scheduled let date in FFY 2030. The total estimate for construction of this project is \$4,000,000.00.

d) Canadian County - District IV (CI-2437A)

The Department has selected Freese and Nichols, Inc. to prepare construction plans for US-270: from the Kingfisher County line in Geary, extending east approximately 8 miles to N. Maple, approximately 3 miles west of Calumet. Proposed project improvements: add traffic control devices, reconstruct/rehabilitate existing facility, replace bridge on existing alignment, safety improvements and add shoulders to a 2-lane road. Services to include environmental, geotechnical investigations, utilities, preliminary and final design and will culminate in the submittal of plans, specifications and estimates, (PS&E).

CI-2437A Freese and Nichols, Inc.

Total Not to Exceed Amount \$1,383,300.00

Project JP-35851(04) is included in the 8-year construction work plan with a scheduled let date in FFY 2029. The total estimate for construction of this project is \$12,817,500.00.

e) Oklahoma County - District IV (CI-2435)

The Department has selected H W Lochner, Inc. to prepare construction plans for I-235: northbound over 16th Street, 23rd Street, BNSF Railroad and southbound I-235 ramp and I-235 ramp bridge exit to 23rd Street. Proposed project improvements: bridge repair. Services to include bridge assessment, including post-tension tendon borescope inspection and corrosion evaluation, preliminary and final design and will culminate in the submittal of plans, specifications and estimates, (PS&E).

CI-2435 H W Lochner, Inc.

Total Not to Exceed Amount \$1,117,700.00

Project JP-30422(05) is not included in the 8-year construction work plan. The total estimate for construction of this project is \$5,000,000.00.

f) <u>Cimarron County – District VI (CI-2438)</u>

The Department has selected MKEC Engineering, Inc. to prepare construction plans for SH-325: over S. Carrizo Creek, 9.8 miles east of the New Mexico State line. Proposed project improvements: replace bridge on existing alignment and add shoulders to a 2-lane road. Services to include survey, geotechnical investigations, utilities, preliminary and final design and will culminate in the submittal of plans, specifications and estimates, (PS&E).

CI-2438 MKEC Engineering, Inc.

Total Not to Exceed Amount \$459,400.00

Project JP-35773(04) is included in the 8-year construction work plan with a scheduled let date in FFY 2027. The total estimate for construction of this project is \$3,350,000.00.

g) Woods County - District VI (CI-2439A)

The Department has selected MKEC Engineering, Inc. to prepare construction plans for US-281: beginning 0.07 miles north of the junction of US-64, extending north 6.93 miles. Proposed project improvements: add shoulders to a 2-lane road. Services to include survey, environmental, geotechnical investigations, pavement design, utilities, preliminary and final design and will culminate in the submittal of plans, specifications and estimates, (PS&E).

CI-2439A MKEC Engineering, Inc.

Total Not to Exceed Amount \$1,435,350.00

Project JP-35840(04) is included in the 8-year construction work plan with a scheduled let date in FFY 2029. The total estimate for construction of this project is \$17,700,000.00.

h) Comanche County – District VII (CI-2439B)

The Department has selected TEIM Design, PLLC to provide preliminary engineering and prepare construction plans for SH-17: from Cypress Lane on the east side of Elgin, extending east 6.47 miles to SH-65. Proposed project improvements: reconstruct/rehabilitate existing facility, geometric and safety improvements, replace bridge on existing alignment and add shoulders to a 2-lane road. Services to include preliminary engineering, environmental, geotechnical investigations, pavement design, utilities, preliminary and final design and will culminate in the submittal of plans, specifications and estimates, (PS&E).

CI-2439B TEIM Design, PLLC

Total Not to Exceed Amount \$401,600.00

Project JP-35176(04) is included in the 8-year construction work plan with a scheduled let date in FFY 2029. The total estimate for construction of this project is \$23,861,835.00.

i) Grady County - District VII (CI-2423A)

The Department has selected CP&Y, Inc. DBA STV Infrastructure to prepare construction plans for US-81: at SH-37 West junction, 1.4 miles north of the SH-37 East junction in Minco. Proposed project improvements: intersection modification. Services to include environmental, geotechnical investigations, pavement design, utilities, preliminary and final design and will culminate in the submittal of plans, specifications and estimates, (PS&E).

CI-2423A CP&Y, Inc. DBA STV Infrastructure

Total Not to Exceed Amount \$916,556.00

Project JP-35172(05)(06) is included in the 8-year construction work plan with a scheduled let date in FFY 2026. The total estimate for construction of this project is \$3,125,000.00.

j) Murray County - District VII (CI-2439C)

The Department has selected Garver, LLC to provide preliminary engineering and prepare construction plans for US-177: from 8.9 miles north of the Carter County line, north 2.3 miles. Proposed project improvements: alignment study, geometric improvements and add shoulders to a 2-lane road. Services to include preliminary engineering, environmental, geotechnical investigations, pavement design, utilities, preliminary and final design and will culminate in the submittal of plans, specifications and estimates, (PS&E).

CI-2439C Garver, LLC

Total Not to Exceed Amount \$605,000.00

Project JP-35162(04) is included in the 8-year construction work plan with a scheduled let date in FFY 2030. The total estimate for construction of this project is \$9,900,917.00.

k) Craig County - District VIII (CI-2385B)

The Department has selected Smith Roberts Baldischwiler, LLC to prepare construction plans for US-60: from 0.67 miles east of SH-2, extending east 7.23 miles. Proposed project improvements: add shoulders to a 2-lane road. Services to include environmental, geotechnical investigations, pavement design, utilities, preliminary and final design and will culminate in the submittal of plans, specifications and estimates, (PS&E).

CI-2385B Smith Roberts Baldischwiler, LLC

Total Not to Exceed Amount \$1,838,000.00

Project JP-33828(04) is included in the 8-year construction work plan with a scheduled let date in FFY 2027. The total estimate for construction of this project is \$18,676,950.00.

I) <u>Delaware County – District VIII (CI-2385C)</u>

The Department has selected MacArthur Associated Consultants, LLC to prepare construction plans for SH-10: from junction of US-59, extending east to SH-25. Proposed project improvements: add capacity to roadway. Services to include environmental, geotechnical investigations, pavement design, utilities, preliminary and final design and will culminate in the submittal of plans, specifications and estimates, (PS&E).

CI-2385C MacArthur Associated Consultants, LLC

Total Not to Exceed Amount \$1,068,900.00

Project JP-33827(04) is included in the 8-year construction work plan with a scheduled let date in FFY 2027. The total estimate for construction of this project is \$9,430,243.00.

m) Mayes County - District VIII (CI-2424B)

The Department has selected Olsson, Inc. to prepare construction plans for US-69: southbound from 8.0 miles north of SH-20, extending north 8.0 miles. Proposed project improvements: reconstruct/rehabilitate existing facility. Services to include survey, environmental, geotechnical investigations, pavement design, utilities, preliminary and final design and will culminate in the submittal of plans, specifications and estimates, (PS&E).

CI-2424B Olsson Inc.

Total Not to Exceed Amount \$1,521,400.00

Project JP-32693(04) is included in the 8-year construction work plan with a scheduled let date in FFY 2026. The total estimate for construction of this project is \$19,019,000.00.

n) Rogers County – District VIII (CI-2425)

The Department has selected Grossman and Keith Engineering Co. to prepare construction plans for SH-266; from 0.45 miles east of Tulsa County line, east to junction SH-266/SH-167. Proposed project improvements: add capacity to roadway. Services to include pavement design, preliminary and final design and will culminate in the submittal of plans, specifications and estimates, (PS&E).

CI-2425 Grossman and Keith Engineering Co.

Total Not to Exceed Amount \$181,800.00

Project JP-30323(06) is included in the 8-year construction work plan with a scheduled let date in FFY 2027. The total estimate for construction of this project is \$9,500,000.00.

o) Rogers County - District VIII (CI-2427B)

The Department has selected Garver, LLC to provide preliminary engineering and prepare construction plans for US-412: at 4170 Road. Proposed project improvements: access improvements and intersection modification. Services to include preliminary engineering, survey, geotechnical investigations, pavement design, utilities, preliminary and final design and will culminate in the submittal of plans, specifications and estimates, (PS&E).

CI-2427B Garver, LLC

Total Not to Exceed Amount \$2,001,550.00

Project JP-35510(07) is included in the 8-year construction work plan with a scheduled let date in FFY 2024. The total estimate for construction of this project is \$11,742,000.00.

APPROVAL IS RECOMMENDED

FOR PRESENTATION AT THE COMMISSION MEETING ON JULY 10, 2023

AGENDA ITEM NO: 105

SUBJECT: Engineering Contract Supplements

a) <u>Statewide - All Districts - On-Demand Project Reconnaissance Data Collection (Cl-2351, Supplement)</u>

The Department previously selected ten (10) consulting firms to provide Project Reconnaissance Data Collection services.

CI-2351A	Supplement 3	BKL, Inc.
CI-2351B	Supplement 3	Garver, LLC
CI-2351C	Supplement 4	Halff Associates, Inc.
CI-2351D	Supplement 3	Native Strategies, LLC
CI-2351E	Supplement 3	Parkhill, Smith & Cooper, Inc.
CI-2351F	Supplement 3	Poe & Associates, Inc.
CI-2351G	Supplement 3	Professional Engineering Consultants, P.A.
CI-2351H	Supplement 3	The Schemmer Associates, Inc.
CI-2351I	Supplement 3	Walter P. Moore and Associates, Inc.
CI-2351J	Supplement 3	White Hawk Engineering & Design, LLC

The total aggregate increase for these Contract supplements is \$2,500,000.00.

The aggregate not to exceed amount for these ten (10) contracts is \$10,000,000.00 and will be task driven for the on-call services and agreed upon by the Consulting Firm and Department as needed.

b) <u>Statewide – All Districts – On-Demand Engineering Services for Strategic Asset & Performance Management (SAPM) - (CI-2382, Supplement 1)</u>

The Department previously selected six (6) consulting firms to provide Engineering services for Strategic Asset & Performance Management (SAPM).

CI-2382A	Garver, LLC
CI-2382B	HNTB Corporation
CI-2382C	High Street Consulting Group, LLC
CI-2382D	Jacobs Engineering Group, Inc.
CI-2382E	Mbroh Engineering, Inc.
CI-2382F	Olsson, Inc.

The total aggregate increase for these Contract supplements is \$2,500,000.00.

The aggregate not to exceed amount for these six (6) contracts is \$5,000,000.00 and will be task driven for the on-call services and agreed upon by the Consulting Firm and Department as needed.

c) <u>Statewide – All Districts – On-Demand Bridge Rehabilitation 8 Year CWP (CI-2394, Supplement 1)</u>

The Department previously selected six (6) consulting firms to provide Bridge Rehabilitation services.

 CI-2394A
 Burgess & Niple, Inc.

 CI-2394B
 EST, Inc.

 CI-2394C
 Garver, LLC

 CI-2394D
 H W Lochner, Inc.

CI-2394E Jacobs Engineering Group, Inc.

CI-2394F NEO Design, LLC

The total aggregate increase for these Contract supplements is \$1,500,000.00.

The aggregate not to exceed amount for these six (6) contracts is \$3,000,000.00 and will be task driven for the on-call services and agreed upon by the Consulting Firm and Department as needed.

d) <u>Statewide - All Districts - On-Demand Traffic Engineering Services (CI-2411, Supplement 1)</u>

The Department previously selected six (6) consulting firms to provide Traffic Engineering services.

CI-2411B Freese and Nichols, Inc.

The total aggregate increase for these Contract supplements is \$250,000.00.

The aggregate not to exceed amount for these six (6) contracts is \$1,750,000.00 and will be task driven for the on-call services and agreed upon by the Consulting Firm and Department as needed.

e) McClain County - District III (CI-2327, Supplement 1)

The Department previously authorized TEIM Design, PLLC to perform preliminary engineering and prepare construction plans for SH-74: at I-35, 2.8 miles south of the Cleveland County line. Proposed project improvements: replace bridge on offset alignment, safety improvements and add shoulders to a 2-lane road. This supplement is for additional engineering to develop final construction plans.

CI-2327 TEIM Design, PLLC

Supplement Not to Exceed Amount \$1,262,950.00

This brings the total engineering contract cost, including this supplement to \$2,049,695.00.

JP-29571(04) is included in the 8-year construction work plan with a scheduled let date in FFY 2027. Total estimate for construction of this project is \$11,100,000.00

f) Pottawatomie County - District III (CI-2145, Supplement 2)

The Department previously authorized CEC Corporation to prepare construction plans for US-270: from 2.6 miles south of I-40, southeast 2.3 miles. Proposed project improvements: reconstruct/rehabilitate existing facility and safety improvements. This supplement is for additional engineering to develop final construction plans.

CI-2145 CEC Corporation

Supplement Not to Exceed Amount \$149,200.00

This brings the total engineering contract cost, including this supplement to \$763,682.00.

JP-31872(04) is included in the 8-year construction work plan with a scheduled let date in FFY 2024. Total estimate for construction of this project is \$17,990,210.00.

g) Seminole County - District III (CI-2070, Supplement 7)

The Department previously authorized Benham Design, LLC to prepare construction plans for SH-99: from 3.1 miles south of US-270, south 4.1 miles and SH-99: from 7.2 miles south of US-270, south 4.0 miles. Proposed project improvements: reconstruct/rehabilitate existing facility. This supplement is for additional engineering to develop final construction plans.

CI-2070 Benham Design, LLC

Supplement Not to Exceed Amount \$172,880.00

This brings the total engineering contract cost, including this supplement to \$2,034,939.50.

JP-23289(04) is included in the 8-year construction work plan with a scheduled let date in FFY 2028. JP-23289(13) is included in the 8-year construction work plan with a scheduled let date in FFY 2029. Total estimate for construction of these two projects is \$46,700,000.00.

h) Grady County – District VII (CI-2270A, Supplement 2)

The Department previously authorized CEC Corporation to provide preliminary engineering and prepare construction plans for SH-4: at Fox Lane (EW 122), 2.24 miles north of I-44. Proposed project improvements: access improvements. This supplement is for additional engineering to develop final construction plans.

CI-2270A CEC Corporation

Supplement Not to Exceed Amount \$18,070.00

This brings the total engineering contract cost, including this supplement to \$1,244,875.00

JP-34262(04) is included in the 8-year construction work plan with a scheduled let date in FFY 2027. Total estimate for construction of this project is \$9,349,531.00.

APPROVAL IS RECOMMENDED

Change Orders with Cumulative Total of \$75,000 or Less (Information Only)

JULY 10, 2023 Commission Meeting

ITEM	COUNTY	PROJECT NUMBER	FED OVER	CONTRACT	JPN	CHANGE ORDER	UNDER/ OVER RUN
106A	ADAIR	SSR-201C(044)SR		220053	3383104	006	\$15,196.02
106B	BRYAN	SSP-013N(203)PM		220082	3436304	001	\$75,000.00
106C	CHOCTAW	STP-212C(064)PM		220362	2798207	001	\$7,016.40
106D	CUSTER	NHPPI-4000-(150)PM		220016	3099904	003	-\$16,000.00
106E	GARVIN	STP-225C(082)AD		200300	3292204	003	\$16,753.86
106F	GARVIN	SBR-225C(103)SB		220089	3423104	002	\$36,459.51
106G	GRADY	STP-226C(098)PM		220122	3042604	003	\$10,553.03
106H	HUGHES	STP-232C(070)CI		220124	3297304	003	\$3,000.00
106I	JEFFERSON	STP-234C(053)AD		220125	3294604	004	\$343.11
106J	KAY	NHPPI-3500-(125)PM		210317	2443215	002	\$39,299.44
106K	KIOWA	STP-238C(081)PM		220027	2952204	001	\$56,127.50
106L	LEFLORE	SSP-264F(086)PM		220205	2314515	001	\$12,052.81
106M	MAJOR	STP-047B(111)SS		220199	1256904	002	\$6,875.00
106N	MAJOR	STP-047B(111)SS		220199	1256904	003	-\$1.00
106O	MCINTOSH	NHPP-019N(175)PM		200200	3057204	008	-\$24.67
106P	MURRAY	SBR-3500(123)SB		220293	3388804	001	\$60,162.88
106Q	MUSKOGEE	STP-251D(108)CI		200202	3305104	005	\$3,400.74
106R	OKLAHOMA	NHPPI-3500-(120)PM		220134	2033004	002	\$2,480.25
106S	OKLAHOMA	NHPPI-3500-(132)FP		220228	2984404	002	-\$139,215.00
106T	OKLAHOMA	NHPPI-3500-(132)FP		220228	2984404	003	-\$66,834.86
106U	OKLAHOMA	STP-255D(570)CO		220298	3458104	002	\$16,060.98
106V	OKMULGEE	NHPP-256N(059)PM		220262	2969904	001	\$42,172.38
106W	OSAGE	STP-257C(042)CI		210332	3049904	003	-\$1,017.92
106X	SEQUOYAH	MC-268B(089)MD		220186	3597804	001	\$4,125.00
106Y	TEXAS	NHPP-008N(108)FP		220355	1497142	001	\$5,784.00
106Z	WASHINGTON	STP-274B(025)PM / STP-274B(036)PM		210342	2434810	002	\$1,925.00
106AA	WOODS	TAP-276D(037)TP		220048	3300304	003	\$21,110.40

\$212,804.86

Project	SSR-201C(044)SR			CO APPROVAL:	Jun. 01, 2023	AGENDA ITEM	
Number:				Contract ID:	220053	106A	
Contractor :	H & G PAVING CONTRACTORS INC.			Job Piece No.:	33831(04)	10071	
				Highway No.:	SH-1	00	
Designer:	OKLA. DEPT. OF TRANSPORTATION			Div. / County.:	01 / ADAIR		
Description:	RESURFACE (ASPHALT) SH-100: FROM THE US-59 JUNCTION, EXTEND WEST IN STILLWELL. PROJECT LENGTH = 1.320 MILES						
Contract Amount:	\$462,836.54	Funds Available:	9	\$479,488.56	Funds Paid(%):	97%	
Change Order	6	Original Time Used:		263%	Revised Time Used:	116%	

Change Order No. 6 approves an additional appropriation in the amount of \$15,196.02.

Site Requirement: This change provides payment for the additional expense incurred by the contractor due to the increase of the asphalt binder price index as provided for in the contract.

 NEW ITEM
 \$15,196.02

 Asphalt Binder Price Adjustment
 1.00 LS
 \$15,196.02 /LS
 \$15,196.02

	CHANGE ORDER ACTIONS						
CHANGE ORDER NO.	(+) Overrun (-) Underrun Amount (\$)	%	Appropriated Amount (\$)	%	Supplemental Agreement Amount(\$)	%	
1	\$1,456.00	0.31%	\$1,456.00	0.31%	\$1,456.00	0.31%	
2	\$0.00	0.00%	\$0.00	0.00%	\$0.00	0.00%	
4	-\$3,000.00	-0.65%	\$0.00	0.00%	\$0.00	0.00%	
5	-\$19,784.29	-4.27%	\$0.00	0.00%	\$0.00	0.00%	
6	\$15,196.02	3.28%	\$15,196.02	3.28%	\$0.00	0.00%	
TOTAL	-\$6,132.27	-1.32%	\$16,652.02	3.60%	\$1,456.00	0.31%	

Project	SSP-013N(203)PM			CO APPROVAL:	May. 19, 2023	AGENDA ITEM	
Number:				Contract ID:	220082	106B	
Contractor :	OVERLAND CORPORATION			Job Piece No.:	34363(04)	100B	
				Highway No.:	US-6	59	
Designer:	OKLA. DEPT. OF TRANSPORTATION			Div. / County.:	02 / BRYAN		
Description:	RESURFACE (ASPHALT) US-69: FROM 1.0 MILE NORTH OF THE SH-78 INTERCHANGE, EXTEND NORTHEAST NEAR DURANT. PROJECT LENGTH = 8.00 MILES						
Contract Amount:	\$5,887,289.70	\$5,887,289.70 Funds Available:			Funds Paid(%):	97%	
Change Order	1	Original Time Used:		134%	Revised Time Used:	134%	

Change Order No. 1 approves an additional appropriation in the amount of \$75,000.00.

Site Requirement: This change provides payment for the additional work required to increase the rich intermediate layer thickness by 0.25 inches and reduce the stone matrix asphalt by the same amount to better accommodate traffic during phased construction due to lane edge drop off concerns; for the overrun of the concrete pay items required to patch the existing roadway prior to being overlaid due to more areas needing to be patched than estimated; and for the additional expense incurred by the contractor due to the increase of the asphalt binder price index as provided for in the contract.

NEW ITEM			\$17,408.46
Asphalt Binder Price Adjustment	1.00 LS	\$17,408.46 /LS	\$17,408.46
OVERRUN ITEMS			\$341,486.27
Rich Intermediate Layer	2,477.08 TON	\$124.00 /TON	\$307,157.92
Full Depth P. C. C. Patch (Placement)	124.25 SY	\$215.00 /SY	\$26,713.75
P. C. Concrete for Pavement	31.08 CY	\$245.00 /CY	\$7,614.60
UNDERRUN ITEM			-\$283,894.73
Stone Matrix Asphalt	-2,385.67 TON	\$119.00 /TON	-\$283,894.73

	CHANGE ORDER ACTIONS						
CHANGE ORDER NO.	(+) Overrun (-) Underrun Amount (\$)	%	Appropriated Amount (\$)	%	Supplemental Agreement Amount(\$)	%	
1	\$75,000.00	1.27%	\$75,000.00	1.27%	\$0.00	0.00%	
2	\$205,028.00	3.48%	\$205,028.00	3.48%	\$0.00	0.00%	
TOTAL	\$280,028.00	4.76%	\$280,028.00	4.76%	\$0.00	0.00%	

Project	STP-212C(064)PM			CO APPROVAL:	May. 23, 2023	AGENDA ITEM	
Number:				Contract ID:	220362	106C	
Contractor :	L & N BRIDGE, LLC			Job Piece No.:	27982(07)	1000	
				Highway No.:	SH-1	09	
Designer:	POE & ASSOCIATES, INC.			Div. / County.:	02 / CHOCTAW		
Description:	BRIDGE AND APPROACHES SH-109: OVER KIAMICHI RIVER, 3.5 MILES SOUTH OF THE US-70 JUNCTION NEAR FORT TOWSON. PROJECT LENGTH = 0.153 MILE						
Contract Amount:	\$4,953,979.18 Funds Available:			4,960,995.58	Funds Paid(%):	23%	
Change Order	1	Original Time Used:		11%	Revised Time Used:	11%	

Change Order No. 1 approves a supplemental agreement and an additional appropriation in the amount of \$7,016.40.

Site Requirement: This change provides payment for the additional work required to drill pilot holes for the piles at Abutment No. 2 due to encountering very shallow rock. This change extends the contract time fourteen days to complete this additional work.

 NEW ITEM
 \$7,016.40

 Pilot Holes
 45.00 LF
 \$155.92 /LF
 \$7,016.40

	CHANGE ORDER ACTIONS							
CHANGE ORDER NO.	(+) Overrun (-) Underrun Amount (\$)	%	Appropriated Amount (\$)	%	Supplemental Agreement Amount(\$)	%		
1	\$7,016.40	0.14%	\$7,016.40	0.14%	\$7,016.40	0.14%		
TOTAL	\$7,016.40	0.14%	\$7,016.40	0.14%	\$7,016.40	0.14%		

Project	NHPPI-4000-(150)PM			CO APPROVAL:	Jun. 08, 2023	AGENDA ITEM	
Number:				Contract ID:	220016	106D	
Contractor :	TREAS CONSTRUCTION INC			Job Piece No.:	30999(04)	100B	
				Highway No.:	I-40)	
Designer:	FREESE & NICHOLS			Div. / County.:	05 / CUSTER		
Description:		BRIDGE AND APPROACHES I-40 SOUTH FRONTAGE ROAD: OVER DRY CREEK, 5.8 MILES NORTHEAST OF THE WASHITA COUNTY LINE NEAR CLINTON. PROJECT LENGTH = 0.066 MILE					
Contract Amount:	\$1,609,190.37	\$1,609,190.37 Funds Available: \$1,610,342.37 Funds Paid(%): 93%					
Change Order	3	Original Time Used:		143%	Revised Time Used:	128%	

Change Order No. 3 approves a supplemental agreement resulting in an underrun to the contract in the amount of \$16,000.00.

Site Requirement: This change provides for the utilization of removed sediment that accumulated inside Bridge A as unclassified borrow material in lieu of trucking it in from off site as originally planned.

NEW ITEM			\$17,000.00
Unclassified Borrow (Reclassified)	1,700.00 CY	\$10.00 /CY	\$17,000.00
UNDERRUN ITEM			-\$33,000.00
Unclassified Borrow	-2,200.00 CY	\$15.00 /CY	-\$33,000.00

	CHANGE ORDER ACTIONS										
CHANGE ORDER NO.	(+) Overrun (-) Underrun Amount (\$)	%	Appropriated Amount (\$)	%	Supplemental Agreement Amount(\$)	%					
1	\$1,152.00	0.07%	\$1,152.00	0.07%	\$1,152.00	0.07%					
2	\$0.00	0.00%	\$0.00	0.00%	\$0.00	0.00%					
3	-\$16,000.00	-0.99%	\$0.00	0.00%	\$0.00	0.00%					
TOTAL	-\$14,848.00	-0.92%	\$1,152.00	0.07%	\$1,152.00	0.07%					

Project	STP-225C(082)AD	STP-225C(082)AD			Jun. 12, 2023	AGENDA ITEM		
Number:				Contract ID:	200300	106E		
Contractor :	C-P INTEGRATED SERVICES, INC.			Job Piece No.:	32922(04)	TOOL		
				Highway No.:	SH-29 / S	SH-74		
Designer:	FREESE & NICOLS, IN	IC.		Div. / County.:	03 / GARVIN			
Description:		VEMENTS (SIDEWALK . SH-74, FROM 0.1 MI S 0.738 MILE						
Contract Amount:	\$489,826.45	\$489,826.45 Funds Available: \$524,465.48 Funds Paid(%): 89%						
Change Order	3	Original Time Used:		174%	Revised Time Used:	120%		

Change Order No. 3 approves a supplemental agreement and an additional appropriation in the amount of \$16,753.86.

Site Requirement: This change provides payment for the overrun of the concrete sidewalk and concrete driveway pay items required to replace sections of these newly installed items due to discovering after they were built as planned that they are creating drainage issues and ponding water. This change reclassifies the unit price for that portion of the concrete sidewalk and concrete driveway pay items in excess of 125% of the contract amount due to the significant overrun of these major items of work. This change documents the underrun of the asphalt pay items due to constructing all driveways with concrete in lieu of replacing some with asphalt as originally planned.

NEW ITEMS			\$14,734.36
6" Concrete Sidewalk (Reclassified)	14.12 SY	\$58.50 /SY	\$826.02
6" Concrete Driveway (Reclassified)	200.12 SY	\$69.50 /SY	\$13,908.34
OVERRUN ITEMS			\$21,323.50
6" Concrete Sidewalk	117.50 SY	\$62.00 /SY	\$7,285.00
6" Concrete Driveway	191.00 SY	\$73.50 /SY	\$14,038.50
UNDERRUN ITEMS			-\$19,304.00
Superpave, Type S3 (PG 64-22 OK)	-49.00 TON	\$276.00 /TON	-\$13,524.00
Superpave, Type S5 (PG 64-22 OK)	-20.00 TON	\$289.00 /TON	-\$5,780.00

	CHANGE ORDER ACTIONS									
CHANGE ORDER NO.	(+) Overrun (-) Underrun Amount (S)	%	Appropriated Amount (\$)	%	Supplemental Agreement Amount(\$)	%				
1	\$0.00	0.00%	\$0.00	0.00%	\$0.00	0.00%				
2	\$17,885.17	3.65%	\$17,885.17	3.65%	\$17,885.17	3.65%				
3	\$16,753.86	3.42%	\$16,753.86	3.42%	\$14,734.36	3.01%				
TOTAL	\$34,639.03	7.07%	\$34,639.03	7.07%	\$32,619.53	6.66%				

Project	SBR-225C(103)SB			CO APPROVAL:	Jun. 08, 2023	AGENDA ITEM	
Number:					220089	106F	
Contractor :	CENTRAL BRIDGE COMPANY			Job Piece No.:	34231(04)	1001	
				Highway No.:	SH-7	<i>'</i> 4	
Designer:	AGUIRRE & FIELDS	AGUIRRE & FIELDS			03 / GARVIN		
Description:		TION SH-74: OVER WI NE. PROJECT LENGTH		*	MILES NORTH OF	THE	
Contract Amount:	\$644,995.56	Funds Available:		\$711,745.55	Funds Paid(%):	95%	
Change Order	2	Original Time Used:		103%	Revised Time Used:	97%	

Change order No. 2 approves a supplemental agreement and an additional appropriation in the amount of \$36,459.51.

Site Requirement: This change provides payment for the overrun of the carbon fiber reinforced polymer pay item required to repair the beam ends as specified due to an underestimation of the contract amount; for the overrun of the structural steel pay item required to replace additional bearing plates and anchor bolts due to being more deteriorated than anticipated; and for the unrecoverable expenses and lost overhead incurred by the contractor due to the significant underrun of the solid slab sodding pay item. This change alters the method of measurement for line items 0010, 0160, 0180, 0190, 0200, 0230, 0240, 0250, 0290, and 0300 from measured to plan quantity.

NEW ITEM			\$3,036.55
Solid Slab Sodding (Lost Overhead)	6,747.88 SY	\$0.45 /SY	\$3,036.55
OVERRUN ITEMS			\$33,422.96
Structural Steel A36	1,499.00 LB	\$10.00 /LB	\$14,990.00
Carbon Fiber-Reinforced Polymer	354.48 SF	\$52.00 /SF	\$18,432.96

	CHANGE ORDER ACTIONS									
CHANGE ORDER NO.	(+) Overrun (-) Underrun Amount (\$)	%	Appropriated Amount (\$)	%	Supplemental Agreement Amount(\$)	%				
1	\$30,290.48	4.70%	\$30,290.48	4.70%	\$30,290.48	4.70%				
2	\$36,459.51	5.65%	\$36,459.51	5.65%	\$3,036.55	0.47%				
TOTAL	\$66,749.99	10.35%	\$66,749.99	10.35%	\$33,327.03	5.17%				

Project	STP-226C(098)PM			CO APPROVAL:	Jun. 12, 2023	AGENDA ITEM
Number:				Contract ID:	220122	106G
Contractor :	THE CUMMINS CONSTRUCTION CO., INC.			Job Piece No.:	30426(04)	1000
				Highway No.:	SH-1	9
Designer:	PROFESSIONAL ENGINEERING			Div. / County.:	07 / GR	ADY
	CONSULTANTS					
Description:		GRADE, DRAIN, SURFACE, AND BRIDGE SH-19: FROM 12.9 MILES SOUTHEAST OF THE US-81 JUNCTION, EXTEND SOUTHEAST NEAR BRADLEY. PROJECT LENGTH = 4.058 MILES				
Contract Amount:	\$16,288,479.80	Funds Available:	\$1	16,307,456.83	Funds Paid(%):	17%
Change Order	3	Original Time Used:		33%	Revised Time Used:	33%

Change Order No. 3 approves a supplemental agreement and an additional appropriation in the amount of \$10,533.03.

Engineering: This change provides payment for a Type 2B standard median drain required to complete Structure No. 110 as specified in lieu of the Type 1 specified in the plans due to the size of the pipe being stubbed in.

NEW ITEM \$10,553.03

Inlet (SMD-Type 2B) (Structure No. 110) 1.00 EA \$10,553.03 /EA \$10,553.03

	CHANGE ORDER ACTIONS									
CHANGE ORDER NO.	(+) Overrun (-) Underrun Amount (\$)	%	Appropriated Amount (\$)	%	Supplemental Agreement Amount(\$)	%				
1	\$0.00	0.00%	\$0.00	0.00%	\$0.00	0.00%				
2	-\$4,144.32	-0.03%	\$0.00	0.00%	\$0.00	0.00%				
3	\$10,553.03	0.06%	\$10,553.03	0.06%	\$10,553.03	0.06%				
TOTAL	\$6,408.71	0.04%	\$10,553.03	0.06%	\$10,553.03	0.06%				

Project	STP-232C(070)CI			CO APPROVAL:	May. 18, 2023	AGENDA ITEM
Number:				Contract ID:	220124	106H
Contractor :	•			Job Piece No.:	32973(04)	10011
	ALEXANDER	ALEXANDER			COUNTY	ROAD
Designer:	CEC			Div. / County.:	03 / HUGHES	
Description:		ACHES COUNTY ROAI UNCTION NEAR HOLI		· ·		
Contract Amount:	\$525,633.80	Funds Available:	9	\$559,686.81	Funds Paid(%):	77%
Change Order	3	Original Time Used:		167%	Revised Time Used:	91%

Change Order No. 3 approves an additional appropriation in the amount of \$3,000.00.

Site Requirement: This change provides payment for the overrun of the unclassified excavation pay item required to remove areas of unsuitable subgrade material encountered during construction.

 OVERRUN ITEM
 \$3,000.00

 Unclassified Excavation
 375.00 CY
 \$8.00 /CY
 \$3,000.00

	CHANGE ORDER ACTIONS							
CHANGE ORDER NO.	(+) Overrun (-) Underrun Amount (\$)	%	Appropriated Amount (\$)	%	Supplemental Agreement Amount(\$)	0/0		
1	\$0.00	0.00%	\$0.00	0.00%	\$0.00	0.00%		
2	\$31,053.01	5.91%	\$31,053.01	5.91%	\$31,053.01	5.91%		
3	\$3,000.00	0.57%	\$3,000.00	0.57%	\$0.00	0.00%		
TOTAL	\$34,053.01	6.48%	\$34,053.01	6.48%	\$31,053.01	5.91%		

Project	STP-234C(053)AD			CO APPROVAL:	May. 19, 2023	AGENDA ITEM
Number:					220125	106I
Contractor :	SCHIRALLI CONSTRUCTION CORP.			Job Piece No.:	32946(04)	1001
				Highway No.:	SH-8	39
Designer:	MACARTHUR ASSOC	MACARTHUR ASSOCIATED CONSULTANTS			07 / JEFFERSON	
Description:		VEMENTS (SIDEWALK TEND NORTH IN RING				Ε
Contract Amount:	\$261,400.94	Funds Available:		\$290,146.76	Funds Paid(%):	99%
Change Order	4	Original Time Used:		105%	Revised Time Used:	100%

Change Order No. 4 approves an additional appropriation in the amount of \$343.11.

Site Requirement: This change provides payment for the final estimate due to the overrun of the construction signs pay item. Additional quantities of this item were required to provide adequate direction to the traveling public during construction due to an underestimation of the contract amount.

The cost of this change is partially offset by the underrun of other items of work.

0.13%

10.40%

\$343.11

\$27,187.43

4

TOTAL

OVERRUN ITEM \$409.20

Construction Signs 6.26 SF to 15.99 SF 186.00 SD \$2.20 /SD \$409.20 **CHANGE ORDER ACTIONS** CHANGE (+) Overrun Supplemental ORDER Appropriated (-) Underrun Agreement % **%** % NO. Amount (\$) Amount (\$) Amount(\$) 6.46%0.00%\$16,882.60 6.46% \$16,882.60 \$0.00 0.00%0.00%2 -\$1,558.39 -0.60% \$0.00 \$0.00 3 \$11,520.11 \$11,520.11 4.41%\$7,870.87 3.01% 4.41%

\$343.11

\$28,745.82

0.13%

11.00%

\$0.00

\$7,870.87

0.00%

3.01%

Project	NHPPI-3500-(125)PM		C	O APPROVAL:	Jun. 08, 2023	AGENDA ITEM
Number:			Co	ontract ID:	210317	106J
Contractor :	WILDCAT CONSTRUC	TION CO., INC. &	Jo	ob Piece No.:	24432(15)	1003
	SUBSIDIARIES		Hi	ighway No.:	I-35	5
Designer:	HNTB		Di	iv. / County.:	04 / K	AY
Description:	BRIDGE REHABILITA	TION I-35: OVER INDI	AN RD; H	IOME RD; AD	OBE RD; FERGUSO	N
	AVE; CHRYSLER AVE	; COLEMAN RD; HAR	TFORD AV	VE; HIGHLAN	D AVE AND N. AVE	, AT
	MULTIPLE LOCATION	NS NEAR BRAMAN; BI	LACKWEI	LL AND TONK	AWA. PROJECT	
	LENGTH = 1.933 MILE	ES	_			
Contract Amount:	\$6,093,961.51	Funds Available:	\$6,1	157,346.31	Funds Paid(%):	25%
Change Order	2	Original Time Used:		40%	Revised Time Used:	31%

Change Order No. 2 approves a supplemental agreement and an additional appropriation in the amount of \$39,299.44.

Engineering: This change provides payment for the additional work required to increase the height of the existing wingwalls to continue providing lateral stability to the deck slab after being raised due to the plans not providing a solution to this problem. This change extends the contract time sixteen days to complete this additional work.

NEW ITEMS			\$39,299.44
Construction Miscellaneous (Wingwall Extension)(Bridge E)	1.00 LS	\$4,912.43 /LS	\$4,912.43
Construction Miscellaneous (Wingwall Extension)(Bridge F)	1.00 LS	\$4,912.43 /LS	\$4,912.43
Construction Miscellaneous (Wingwall Extension)(Bridge G)	1.00 LS	\$4,912.43 /LS	\$4,912.43
Construction Miscellaneous (Wingwall Extension)(Bridge J)	1.00 LS	\$4,912.43 /LS	\$4,912.43
Construction Miscellaneous (Wingwall Extension)(Bridge A)	1.00 LS	\$4,912.43 /LS	\$4,912.43
Construction Miscellaneous (Wingwall Extension)(Bridge B)	1.00 LS	\$4,912.43 /LS	\$4,912.43
Construction Miscellaneous (Wingwall Extension)(Bridge C)	1.00 LS	\$4,912.43 /LS	\$4,912.43
Construction Miscellaneous (Wingwall Extension)(Bridge D)	1.00 LS	\$4,912.43 /LS	\$4,912.43

	CHANGE ORDER ACTIONS							
CHANGE ORDER NO.	(+) Overrun (-) Underrun Amount (\$)	%	Appropriated Amount (\$)	%	Supplemental Agreement Amount(\$)	%		
1	\$0.00	0.00%	\$0.00	0.00%	\$0.00	0.00%		
2	\$39,299.44	0.64%	\$39,299.44	0.64%	\$39,299.44	0.64%		
TOTAL	\$39,299.44	0.64%	\$39,299.44	0.64%	\$39,299.44	0.64%		

Project	STP-238C(081)PM			CO APPROVAL:	May. 18, 2023	AGENDA ITEM	
Number:				Contract ID:	220027	106K	
Contractor :	BRIDGECO CONTRACTORS, INC.			Job Piece No.:	29522(04)	1001	
				Highway No.:	US-62	2B	
Designer:	OKLA. DEPT. OF TRA	NSPORTATION		Div. / County.:	05 / KIOWA		
Description:		ACHES US-62B: OVER 2.6 MILES, AND 0.7 MII ENGTH = 0.352 MILE					
Contract Amount:	\$4,793,973.63	\$4,793,973.63 Funds Available: \$4,850,101.13 Funds Paid(%): 96%					
Change Order	1	Original Time Used:		68%	Revised Time Used:	68%	

Change Order No. 1 approves an additional appropriation in the amount of \$56,127.50.

Site Requirement: This change provides payment for the early completion incentive earned by the contractor for achieving substantial completion on Bridges A & B prior to the time allowed in the contract; and for the bridge smoothness incentive earned by the contractor for the exceptionally smooth concrete bridge deck and approach slabs on Bridge A as defined in the contract. This change extends the Milestone No. 2 time eight days due to weather related delays experienced by the contractor during construction in accordance with the Governor's Emergency Declaration EO 2022-34.

NEW ITEMS			\$56,127. <u>5</u> 0
Pavement / Bridge Smoothness Adjustment (Bridge A)	1.00 LS	\$5,127.50 /LS	\$5,127.50
Incentive for Early Completion (Bridges A & B)	1.00 LS	\$51,000.00 /LS	\$51,000.00

	CHANGE ORDER ACTIONS							
CHANGE ORDER NO.	(+) Overrun (-) Underrun Amount (S)	%	Appropriated Amount (\$)	%	Supplemental Agreement Amount(\$)	%		
1	\$56,127.50	1.17%	\$56,127.50	1.17%	\$0.00	0.00%		
2	\$58,801.93	1.23%	\$58,801.93	1.23%	\$4,801.93	0.10%		
TOTAL	\$114,929.43	2.40%	\$114,929.43	2.40%	\$4,801.93	0.10%		

Project	SSP-264F(086)PM			CO APPROVAL:	Jun. 01, 2023	AGENDA ITEM
Number:					220205	106L
Contractor :	3 & B CONSTRUCTION SERVICE J.T., INC.			Job Piece No.:	23145(15)	TOOL
				Highway No.:	MULTIPLE LO	OCATIONS
Designer:	OKLA. DEPT. OF TRA	OKLA. DEPT. OF TRANSPORTATION			02 / LEFLORE	
Description:	JOINT SEAL/REPAIR OF PROJECT LENGTH = 0	US-259/SH-4/SH-63/SH- 0.00 MILE	144: A	Γ MUTIPLE LOC	CATIONS IN DISTRI	CT II.
Contract Amount:	\$599,071.15	Funds Available:		\$611,123.96	Funds Paid(%):	100%
Change Order	1	Original Time Used:		69%	Revised Time Used:	69%

Change Order No. 1 approves an additional appropriation in the amount of \$12,052.81.

Site Requirement: This change provides payment for the final estimate due to the overrun of the portable changeable message sign pay item. Additional quantities of this item were required to provide advanced warning to the traveling public during construction due to the extended duration of this project.

The cost of this change is partially offset by the underrun of other items of work.

 OVERRUN ITEM
 \$18,000.00

 Port. Changeable Message Sign
 144.00 SD
 \$125.00 /SD
 \$18,000.00

	CHANGE ORDER ACTIONS							
CHANGE ORDER NO.	(+) Overrun (-) Underrun Amount (\$)	%	Appropriated Amount (\$)	%	Supplemental Agreement Amount(\$)	%		
1	\$12,052.81	2.01%	\$12,052.81	2.01%	\$0.00	0.00%		
TOTAL	OTAL \$12,052.81 2.01% \$12,052.81 2.01% \$0.00 0.00%							

Project	STP-047B(111)SS			CO APPROVAL:	May. 18, 2023	AGENDA ITEM	
Number:					220199	106M	
Contractor :	THE CUMMINS CONSTRUCTION CO., INC.			Job Piece No.:	12569(04)	100141	
				Highway No.:	SH-	8	
Designer:	OKLA. DEPT. OF TRA	NSPORTATION		Div. / County.:	06 / MAJOR		
Description:		ACE SH-8: FROM THE ECT LENGTH = 5.305 I		JUNCTION, EX	TEND NORTH NEAI	₹	
Contract Amount:	\$14,362,735.98	Funds Available:	\$1	14,387,404.88	Funds Paid(%):	15%	
Change Order	2	Original Time Used:		46%	Revised Time Used:	45%	

Change Order No. 2 approves a supplemental agreement and an additional appropriation in the amount of \$6,875.00.

Site Requirement: This change provides payment for the additional work required by the contractor to update the survey data due to other construction activities taking place on the project site after the original design survey was collected and before this project began which altered several elevations. This change extends the contract time twenty days to complete this additional work.

NEW ITEM \$6,875.00 \$6,875.00 /LS Construction Miscellaneous (Survey Update) 1.00 LS

\$6,875.00

	CHANGE ORDER ACTIONS							
CHANGE ORDER NO.	(+) Overrun (-) Underrun Amount (\$)	%	Appropriated Amount (\$)	%	Supplemental Agreement Amount(\$)	%		
1	\$17,793.90	0.12%	\$17,793.90	0.12%	\$17,793.90	0.12%		
2	\$6,875.00	0.05%	\$6,875.00	0.05%	\$6,875.00	0.05%		
3	-\$1.00	0.00%	\$0.00	0.00%	\$0.00	0.00%		
TOTAL	\$24,667.90	0.17%	\$24,668.90	0.17%	\$24,668.90	0.17%		

Project	STP-047B(111)SS			CO APPROVAL:	Jun. 12, 2023	AGENDA ITEM	
Number:				Contract ID:	220199	106N	
Contractor :	THE CUMMINS CONSTRUCTION CO., INC.			Job Piece No.:	12569(04)	1001	
				Highway No.:	SH-	8	
Designer:	OKLA. DEPT. OF TRA	OKLA. DEPT. OF TRANSPORTATION			06 / MAJOR		
Description:		ACE SH-8: FROM THE ECT LENGTH = 5.305 I		JUNCTION, EX	TEND NORTH NEAI	₹	
Contract Amount:	\$14,362,735.98	Funds Available:	\$1	14,387,404.88	Funds Paid(%):	19%	
Change Order	3	Original Time Used:		48%	Revised Time Used:	47%	

Change Order No. 3 approves a supplemental agreement resulting in an underrun to the contract in the amount of \$1.00.

Scope: This change provides for the utilization of the flex tab pay item required to provide temporary delineation during construction in lieu of Class A raised pavement markers as originally planned due to maintenance concerns.

NEW ITEM			\$37,053.00
Const.Zone Pav. Mkrs (Flex Tab) Typ. 2-1	12,351.00 EA	\$3.00 /EA	\$37,053.00
UNDERRUN ITEMS			-\$37,054.00
Pave. Markers Class A Type 2-A	-3,600.00 EA	\$9.55 /EA	-\$34,380.00
Pave. Markers Class A Type 2-D	-280.00 EA	\$9.55 /EA	-\$2,674.00

	CHANGE ORDER ACTIONS								
CHANGE ORDER NO.	(+) Overrun (-) Underrun Amount (S)	%	Appropriated Amount (\$)	%	Supplemental Agreement Amount(\$)	%			
1	\$17,793.90	0.12%	\$17,793.90	0.12%	\$17,793.90	0.12%			
2	\$6,875.00	0.05%	\$6,875.00	0.05%	\$6,875.00	0.05%			
3	-\$1.00	0.00%	\$0.00	0.00%	\$0.00	0.00%			
TOTAL	\$24,667.90	0.17%	\$24,668.90	0.17%	\$24,668.90	0.17%			

Project	NHPP-019N(175)PM			CO APPROVAL:	Jun. 01, 2023	AGENDA ITEM	
Number:				Contract ID:	200200	106O	
Contractor :				Job Piece No.:	30572(04)	1000	
	SUBSIDIARY			Highway No.:	US-6	59	
Designer:	EST			Div. / County.:	01 / MCINTOSH		
Description:	· ·	GRADE, DRAIN AND SURFACE US-69: FROM THE SH-9 JUNCTION, EXTEND NORTH IN EUFAULA. PROJECT LENGTH = 4.234 MILES					
Contract Amount:	\$31,763,511.13	Funds Available:	\$3	31,816,648.63	Funds Paid(%):	95%	
Change Order	8	Original Time Used:		176%	Revised Time Used:	167%	

Change Order No. 8 approves a supplemental agreement resulting in an underrun to the contract in the amount of \$24.67.

Site Requirement: This change provides for the pavement smoothness incentive earned by the contractor for exceptionally smooth concrete pavement as defined in the contract. This change documents the underrun of the prime coat pay item due to environmental concerns with the close proximity of Lake Eufaula in the event of heavy rainfall; and the underrun of the asphalt surfacing pay item due to this item not being necessary to complete the project. This change imposes a deduction to the contract for the median barrier wall and multi-polymer traffic stripe pay items which failed to meet specification requirements but could remain in place at a reduced price.

NEW ITEMS			\$276,496.28
Pavement / Bridge Smoothness Adjustment	304,779.53 EA	\$1.00 /EA	\$304,779.53
Traffic Stripe (Multi-Poly.)(6" Wide) (Deduction)	24,074.62 LF	-\$0.50 /LF	-\$12,037.31
Const. Misc. (Median Barrier Wall Deduction)	52.75 SY	-\$307.98 /SY	-\$16,245.95
UNDERRUN ITEMS			-\$276,520.95
Prime Coat	-174,156.00 GAL	\$1.55 /GAL	-\$269,941.80
Superpave, Type S3 (PG 76-28 OK)	-27.80 TON	\$236.66 /TON	-\$6,579.15

	CHANGE ORDER ACTIONS									
CHANGE ORDER NO.	(+) Overrun (-) Underrun Amount (\$)	%	Appropriated Amount (\$)	%	Supplemental Agreement Amount(S)	0/0				
1	-\$24,365.14	-0.08%	\$0.00	0.00%	\$0.00	0.00%				
2	\$44,887.50	0.14%	\$44,887.50	0.14%	\$44,887.50	0.14%				
3	\$8,250.00	0.03%	\$8,250.00	0.03%	\$8,250.00	0.03%				
4	\$0.00	0.00%	\$0.00	0.00%	\$0.00	0.00%				
5	-\$3.70	0.00%	\$0.00	0.00%	\$0.00	0.00%				
6	-\$7.40	0.00%	\$0.00	0.00%	\$0.00	0.00%				
7	-\$0.48	0.00%	\$0.00	0.00%	\$0.00	0.00%				
8	-\$24.67	0.00%	\$0.00	0.00%	\$0.00	0.00%				
ГОТАL	\$28,736.11	0.09%	\$53,137.50	0.17%	\$53,137.50	0.17%				

Project	SBR-3500(123)SB			CO APPROVAL:	Jun. 12, 2023	AGENDA ITEM
Number:				Contract ID:	220293	106P
Contractor :	MCGILL RESTORATION J.			Job Piece No.:	33888(04)	1001
	Ī			Highway No.:	I-35	5
Designer:	CP&Y	CP&Y			07 / MURRAY	
Description:		TION I-35: OVER US-7 FALLS PARK. PROJEC				UNTY
Contract Amount:	\$1,471,189.42	Funds Available:	\$	1,531,352.30	Funds Paid(%):	25%
Change Order	1	Original Time Used:		77%	Revised Time Used:	77%

Change Order No. 1 approves a supplemental agreement and an additional appropriation in the amount of \$60,162.88.

Site Requirement: This change provides payment for the reclassification of the hydrodemolition pay items required to repair the bridge deck as specified due to encountering the reinforcing steel higher in the bridge deck than anticipated which necessitated a design change. This change extends the contract time and the milestone time twenty days to complete this additional work.

NEW ITEM			\$228,706.88
Hydrodemolition (Reclassification)	732.80 SY	\$156.05 /SY	\$114,353.44
Hydrodemolition (Reclassification)	732.80 SY	\$156.05 /SY	\$114,353.44
UNDERRUN ITEM			-\$168,544.00
Hydrodemolition	-732.80 SY	\$115.00 /SY	-\$84,272.00
Hydrodemolition	-732.80 SY	\$115.00 /SY	-\$84,272.00

	CHANGE ORDER ACTIONS								
CHANGE ORDER NO.	(+) Overrun (-) Underrun Amount (\$)	%	Appropriated Amount (\$)	%	Supplemental Agreement Amount(\$)	%			
1	\$60,162.88	4.09%	\$60,162.88	4.09%	\$60,162.88	4.09%			
TOTAL	\$60,162.88	4.09%	\$60,162.88	4.09%	\$60,162.88	4.09%			

Project	STP-251D(108)CI			CO APPROVAL:	May. 23, 2023	AGENDA ITEM
Number:				Contract ID:	200202	106Q
Contractor :	TREAS CONSTRUCTION INC		Job Piece No.:	33051(04)	100Q	
				Highway No.:	COUNTY	ROAD
Designer:	HOLLOWAY, UPDIKE AND BELLEN, INC.			Div. / County.:	01 / MUSKOGEE	
Description:		BRIDGE COUNTY RO SH-2 JUNCTION NEAR	`	· · · · · · · · · · · · · · · · · · ·		•
Contract Amount:	\$1,205,894.33	Funds Available:	\$	1,209,295.07	Funds Paid(%):	96%
Change Order	5	Original Time Used:		69%	Revised Time Used:	40%

Change Order No. 5 approves an additional appropriation in the amount of \$3,400.74.

Site Requirement: This change provides payment for the final estimate due to an administrative error made on Change Order No. 4, the original final quantity change order, which requires compensation for additional quantities of the furnished piles pay items.

OVERRUN ITEMS			\$3,400.74
Piles, Furnished (HP 10 x 42)	$6.00\mathrm{LF}$	\$30.39 /LF	\$182.34
Piles, Furnished (HP 12 x 53)	90.00 LF	\$35.76 /LF	\$3,218.40

	CHANGE ORDER ACTIONS									
CHANGE ORDER NO.	(+) Overrun (-) Underrun Amount (\$)	%	Appropriated Amount (\$)	%	Supplemental Agreement Amount(\$)	%				
1	\$0.00	0.00%	\$0.00	0.00%	\$0.00	0.00%				
2	-\$29.20	0.00%	\$0.00	0.00%	\$0.00	0.00%				
3	\$0.00	0.00%	\$0.00	0.00%	\$0.00	0.00%				
4	-\$46,475.80	-3.85%	\$0.00	0.00%	\$0.00	0.00%				
5	\$3,400.74	0.28%	\$3,400.74	0.28%	\$0.00	0.00%				
TOTAL	-\$43,104.26	-3.57%	\$3,400.74	0.28%	\$0.00	0.00%				

Project	NHPPI-3500-(120)PM	NHPPI-3500-(120)PM			Jun. 01, 2023	AGENDA ITEM
Number:				Contract ID:	220134	106R
Contractor :	HASKELL LEMON CONSTRUCTION CO.			Job Piece No.:	20330(04)	10010
				Highway No.:	I-35	5
Designer:	OKLA. DEPT. OF TRA	NSPORTATION		Div. / County.:	04 / OKLAHOMA	
Description:	· ·	LT) I-35: FROM 0.23 MI IA CITY. PROJECT LEI			TH STREET, EXTENI)
Contract Amount:	\$4,917,823.50	Funds Available:	\$	4,957,757.90	Funds Paid(%):	99%
Change Order	2	Original Time Used:		55%	Revised Time Used:	55%

Change Order No. 2 approves a supplemental agreement and an additional appropriation in the amount of \$2,480.25.

Site Requirement: This change provides payment for the overrun of the asphalt patching pay item required to make repairs to the existing roadway throughout the project due to discovering during construction that there are more areas in need of patching than originally estimated. This change imposes a unit price reduction for that portion of the asphalt patching pay item in excess of 125% of the contract amount due to the significant overrun of this major item of work. This change documents the underrun of the bridge deck repair pay item due to this item not being necessary to complete the project.

NEW ITEM			-\$1,435.75
Superpave, Type S3 (PG 64-22 OK)(Unit Price Reduction)	287.15 TON	-\$5.00 /TON	-\$1,435.75
OVERRUN ITEM			\$98,916.00
Superpave, Type S3 (PG 64-22 OK)	412.15 TON	\$240.00 /TON	\$98,916.00
UNDERRUN ITEM			-\$95,000.00
Class C Bridge Deck Repair	-100.00 SY	\$950.00 /SY	-\$95,000.00

	CHANGE ORDER ACTIONS							
CHANGE ORDER NO.	(+) Overrun (-) Underrun Amount (S)	%	Appropriated Amount (\$)	%	Supplemental Agreement Amount(\$)	%		
1	\$37,454.15	0.76%	\$37,454.15	0.76%	\$37,454.15	0.76%		
2	\$2,480.25	0.05%	\$2,480.25	0.05%	\$0.00	0.00%		
TOTAL	\$39,934.40	0.81%	\$39,934.40	0.81%	\$37,454.15	0.76%		

Project	NHPPI-3500-(132)FP			CO APPROVAL:	Jun. 01, 2023	AGENDA ITEM
Number:				Contract ID:	220228	106S
Contractor :	MANHATTAN ROAD & BRIDGE COMPANY			Job Piece No.:	29844(04)	1005
				Highway No.:	I-35	5
Designer:	OLSSON ASSOCIATES	3		Div. / County.:	04 / OKLAHOMA	
Description:		ACHES I-35: OVER 63R CITY. PROJECT LENC		,	INTERCHANGE IN	THE
Contract Amount:	\$60,356,411.00	Funds Available:	\$6	60,356,411.00	Funds Paid(%):	27%
Change Order	2	Original Time Used:		14%	Revised Time Used:	14%

Change Order No. 2 approves a supplemental agreement resulting in an underrun to the contract in the amount of \$139,215.00.

Engineering: This change provides for the addition of new items, as well as the overrun and underrun of existing items required to complete the installation of the roadway lighting throughout this project as specified due to discovering after letting that OG&E is going to maintain this system for Oklahoma City, and that the original plans do not meet OG&E's current standards.

NEW ITEMS			\$296,053.75
2" Galv. Steel Elect. Cond. Exposed	1,443.00 LF	\$53.24 /LF	\$76,825.32
Junction Box (12" x 12" x 8")	1.00 EA	\$1,023.10 /EA	\$1,023.10
Pull Box	4.00 EA	\$1,444.07 /EA	\$5,776.28
Pull Box (Size I)	33.00 EA	\$2,072.01 /EA	\$68,376.33
Constr. Misc. (37' MTG & Twin 10' LMA (G. Stl.))	7.00 EA	\$6,800.00 /EA	\$47,600.00
40' MTG. Ht. Hl. Ptp. (G. Stl.)	4.00 EA	\$6,500.00 /EA	\$26,000.00
Underpass Luminaire	17.00 EA	\$946.62 /EA	\$16,092.54
2/C No. 4 Electrical Conductor	$7,413.00\mathrm{LF}$	\$6.96 /LF	\$51,594.48
3/C No. 4 Elect. Cond. (Aerial)	315.00 LF	\$8.78 /LF	\$2,765.70
OVERRUN ITEMS			\$53,319.50
2" PVC Sch. 40 Plastic Conduit Bored	$170.00\mathrm{LF}$	\$42.00 /LF	\$7,140.00
2" PVC Sch. 40 Plastic Conduit Trenched	2,289.00 LF	\$15.50 /LF	\$35,479.50
Breakaway Base (Des. B)	5.00 EA	\$1,200.00 /EA	\$6,000.00
Service Pole	1.00 EA	\$4,700.00 /EA	\$4,700.00
UNDERRUN ITEMS			-\$488,588.25
1 1/4" Galv. Steel Elect. Cond. Exposed	-1,100.00 LF	\$42.00 /LF	-\$46,200.00
Junction Box (6" x 6" x 4")	-1.00 EA	\$835.00 /EA	-\$835.00
Pull Box (Size I)	-9.00 EA	\$1,250.00 /EA	-\$11,250.00
40' MTG & 12' HLMA (G. Stl.)	-2.00 EA	\$6,500.00 /EA	-\$13,000.00
40' MHP & Twin H. L. Mst. Arm (G. Stl.)	-11.00 EA	\$6,800.00 /EA	-\$74,800.00
Roadway Luminaire	-22.00 EA	\$1,800.00 /EA	-\$39,600.00
Underpass Luminaire	-23.00 EA	\$1,180.00 /EA	-\$27,140.00
High Mast Luminaire	-68.00 EA	\$3,300.00 /EA	-\$224,400.00
1/C No. 1 Elect. Cond.	-9,729.00 LF	\$5.25 /LF	-\$51,077.25
1/C No. 12 Elect. Cond.	-110.00 LF	\$2.60 /LF	-\$286.00
CIIA	NCE ODDED ACTIONS		

l		CHANGE ORDER ACTIONS					
١	CHANGE	(+) Overrun				Supplemental	
١	ORDER	(-) Underrun		Appropriated		Agreement	
١	NO.	Amount (\$)	%	Amount (\$)	%	Amount(\$)	%

Project		NHPPI-3500-(132)	JHPPI-3500-(132)FP			L: Jun. 01, 2023	
Number:						220228	
CHANGE ORDER NO.	(-	+) Overrun -) Underrun Amount (\$)	%	Appropriated Amount (\$)	0/0	Supplemental Agreement Amount(\$)	%
1		-\$21.37	0.00%	\$0.00	0.00%	\$0.00	0.00%
2		-\$139,215.00	-0.23%	\$0.00	0.00%	\$0.00	0.00%
3		-\$66,834.86	-0.11%	\$0.00	0.00%	\$0.00	0.00%
TOTAL		-\$206,071.23	-0.34%	\$0.00	0.00%	\$0.00	0.00%

Project	NHPPI-3500-(132)FP			CO APPROVAL:	Jun. 01, 2023	AGENDA ITEM
Number:				Contract ID:	220228	106T
Contractor :	MANHATTAN ROAD & BRIDGE COMPANY			Job Piece No.:	29844(04)	1001
				Highway No.:	I-35	5
Designer:	OLSSON ASSOCIATES	3		Div. / County.:	04 / OKLAHOMA	
Description:		ACHES I-35: OVER 63R CITY. PROJECT LENC		•	4 INTERCHANGE IN	THE
Contract Amount:	\$60,356,411.00	Funds Available:	\$6	60,356,411.00	Funds Paid(%):	27%
Change Order	3	Original Time Used:		14%	Revised Time Used:	14%

Change Order No. 3 approves a supplemental agreement resulting in an underrun to the contract in the amount of \$66,834.86.

Engineering: This change provides for the handrailing pay item required to complete the project as specified due to this pay item being inadvertently omitted from the plans; and for the additional work required to adjust the bearing assemblies and bearing pads on Bridge F due to plan errors. This change imposes a deduction to the contract for a drilled shaft on Pier No. 3 of Bridge F that failed to meet specification requirements based on CSL testing but could remain in place at a reduced price.

NEW ITEMS			\$52,088.14
Adjustment for Non-Conforming Materials (Drilled Shafts)	1.00 LS	-\$26,197.94 /LS	-\$26,197.94
Elastomeric Bearing Pads	$70.00\mathrm{EA}$	\$397.51 /EA	\$27,825.70
Handrailing	63.00 LF	\$716.85 /LF	\$45,161.55
Construction Miscellaneous (Bearing Assembly Changes)	1.00 LS	\$5,298.83 /LS	\$5,298.83
OVERRUN ITEMS			\$61,952.00
Epoxy Coated Reinforcing Steel	11,640.00 LB	\$1.80 /LB	\$20,952.00
Stainless Steel Exp. Bearing Assembly	10.00 EA	\$4,100.00 /EA	\$41,000.00
UNDERRUN ITEMS			-\$180,875.00
Stainless Steel Fixed Bearing Assembly	-10.00 EA	\$4,250.00 /EA	-\$42,500.00
Sealed Expansion Joints	-369.00 LF	\$375.00 /LF	-\$138,375.00

	CHANGE ORDER ACTIONS							
CHANGE ORDER NO.	(+) Overrun (-) Underrun Amount (\$)	%	Appropriated Amount (\$)	%	Supplemental Agreement Amount(\$)	%		
1	-\$21.37	0.00%	\$0.00	0.00%	\$0.00	0.00%		
2	-\$139,215.00	-0.23%	\$0.00	0.00%	\$0.00	0.00%		
3	-\$66,834.86	-0.11%	\$0.00	0.00%	\$0.00	0.00%		
TOTAL	-\$206,071.23	-0.34%	\$0.00	0.00%	\$0.00	0.00%		

Project	STP-255D(570)CO			CO APPROVAL:	Jun. 01, 2023	AGENDA ITEM
Number:				Contract ID:	220298	106U
Contractor :	RRY SERVICES LLC			Job Piece No.:	34581(04)	1000
				Highway No.:	COUNTY	ROAD
Designer:	BKL, INC.			Div. / County.:	04 / OKLAHOMA	
Description:	BRIDGE AND APPRO	ACHES COUNTY ROAI	O (N. 10	8TH STREET): 0	OVER UNNAMED	
	CREEK, 6.5 MILES EA	ST OF I-44 IN JONES. I	PROJEC	CT LENGTH = 0.2	263 MILE	
Contract Amount:	\$910,370.20	Funds Available:	9	\$926,431.18	Funds Paid(%):	33%
Change Order	2	Original Time Used:		37%	Revised Time Used:	37%

Change Order No. 2 approves an additional appropriation in the amount of \$16,060.98.

Site Requirement: This change provides payment for the overrun of the unclassified excavation and aggregate base pay items required to replace unsuitable material discovered during construction under Bridge A.

 OVERRUN ITEMS
 \$16,060.98

 Unclassified Excavation
 181.48 CY
 \$8.50 /CY
 \$1,542.58

 Aggregate Base Type A
 181.48 CY
 \$80.00 /CY
 \$14,518.40

	CHANGE ORDER ACTIONS							
CHANGE ORDER NO.	(+) Overrun (-) Underrun Amount (\$)	%	Appropriated Amount (\$)	%	Supplemental Agreement Amount(\$)	%		
1	\$0.00	0.00%	\$0.00	0.00%	\$0.00	0.00%		
2	\$16,060.98	1.76%	\$16,060.98	1.76%	\$0.00	0.00%		
TOTAL	\$16,060.98	1.76%	\$16,060.98	1.76%	\$0.00	0.00%		

Project	NHPP-256N(059)PM			CO APPROVAL:	May. 31, 2023	AGENDA ITEM	
Number:				Contract ID:	220262	106V	
Contractor :	SHERWOOD CONSTR	SHERWOOD CONSTRUCTION CO., INC.			29699(04)	100 V	
				Highway No.:	US-75		
Designer:	WHITE ENGINEERING	GS ASSOCIATES, INC.		Div. / County.:	01 / OKMULGEE		
Description:		ACHES US-75: OVER S			H OF THE SH-56		
Contract Amount:		JUNCTION NEAR BEGGS. PROJECT LENGTH = 0.302 MILE \$11,385,925,41 Funds Available: \$11,428,097.79 Funds Paid(%): 39%					
Contract Amount:	\$11,363,923.41	\$11,385,925.41 Funds Available:			` /	39%	
Change Order	1	Original Time Used:		29%	Revised Time Used:	29%	

Change Order No. 1 approves an additional appropriation in the amount of \$42,172.38.

Site Requirement: This change provides payment for the additional work required to mill and overlay approximately 2,000 feet of the northbound outside shoulder on US-75 within the work zone due to the existing pavement being significantly deteriorated. This change extends the contract time four days to complete this additional work.

OVERRUN ITEMS			\$42,172.38
Superpave, Type S3 (PG 64-22 OK)	367.00 TON	\$100.50 /TON	\$36,883.50
Cold Milling Pavement	2,222.22 SY	\$2.38 /SY	\$5,288.88

	CHANGE ORDER ACTIONS							
CHANGE ORDER NO.	(+) Overrun (-) Underrun Amount (S)	%	Appropriated Amount (S)	%	Supplemental Agreement Amount(\$)	%		
1	\$42,172.38	0.37%	\$42,172.38	0.37%	\$0.00	0.00%		
TOTAL								

Project	STP-257C(042)CI			CO APPROVAL:	Jun. 01, 2023	AGENDA ITEM	
Number:				Contract ID:	210332	106W	
Contractor :	FRONTIER BRIDGE, INC.			Job Piece No.:	30499(04)	10011	
			Highway No.:	COUNTY	ROAD		
Designer:	NEO DESIGN, LLC.			Div. / County.:	08 / OSAGE		
Description:		ACHES COUNTY ROAI SAS STATE LINE NEAR	,	,	•		
Contract Amount:	\$4,175,842.04	\$4,175,842.04 Funds Available: \$4,175,842.04 Funds Paid(%): 98					
Change Order	3	Original Time Used:		102%	Revised Time Used:	102%	

Change Order No. 3 approves a supplemental agreement resulting in an underrun to the contract in the amount of \$1,017.92.

Engineering: This change provides for receiving 24-inch reinforced concrete pipe into Osage County warehouse stock due to the plan quantity being miscalculated. Funding for this item will be non-participating in nature.

NEW ITEM (NON-PARTICIPATING)			\$528.80
Material Taken into Warehouse Stock (24" RCP)	1.00 LS	\$528.80 /LS	\$528.80
UNDERRUN ITEM			-\$1,546.72
24" R. C. Pine Class III	-16 00 LF	\$96.67 /LF	-\$1 546 72

	CHANGE ORDER ACTIONS								
CHANGE ORDER NO.	(+) Overrun (-) Underrun Amount (\$)	%	Appropriated Amount (\$)	%	Supplemental Agreement Amount(\$)	9/0			
1	\$0.00	0.00%	\$0.00	0.00%	\$0.00	0.00%			
2	\$0.00	0.00%	\$0.00	0.00%	\$0.00	0.00%			
3	-\$1,017.92	-0.02%	\$0.00	0.00%	\$0.00	0.00%			
4	\$0.00	0.00%	\$0.00	0.00%	\$0.00	0.00%			
TOTAL	-\$1,017.92	-0.02%	\$0.00	0.00%	\$0.00	0.00%			

Project	MC-268B(089)MD			CO APPROVAL:	May. 22, 2023	AGENDA ITEM	
Number:				Contract ID:	220186	106X	
Contractor :	APAC-CENTRAL, INC.			Job Piece No.:	35978(04)	10021	
				Highway No.:	US-64		
Designer:	OKLA. DEPT. OF TRA	OKLA. DEPT. OF TRANSPORTATION			01 / SEQUOYAH		
Description:	`	LT) US-64: FROM THE LENGTH = 1.60 MILES		UNCTION, EXT	END EAST IN		
Contract Amount:	\$1,128,905.31 Funds Available:			1,133,030.31	Funds Paid(%):	90%	
Change Order	1	Original Time Used:		22%	Revised Time Used:	22%	

Change Order No. 1 approves a supplemental agreement and an additional appropriation in the amount of \$4,125.00.

Scope: This change provides payment for the remobilization required for the striping subcontractor to return to the project and update the striping due to a request made by District 1.

NEW ITEM \$4,125.00

Mobilization (Remobilization) 1.00 LS \$4,125.00 /LS \$4,125.00

	CHANGE ORDER ACTIONS						
CHANGE ORDER NO.	(+) Overrun (-) Underrun Amount (\$)	%	Appropriated Amount (\$)	%	Supplemental Agreement Amount(\$)	%	
1	\$4,125.00	0.37%	\$4,125.00	0.37%	\$4,125.00	0.37%	
TOTAL							

Project	NHPP-008N(108)FP			CO APPROVAL:	May. 18, 2023	AGENDA ITEM
Number:				Contract ID:	220355	106Y
Contractor :	J & R SAND COMPANY, INC.			Job Piece No.:	14971(42)	1001
				Highway No.:	US-54	
Designer:	JACOBS	JACOBS			06 / TEXAS	
Description:		SURFACE US-54: FRO NORTHEAST NEAR T				
Contract Amount:	\$15,316,319.84 Funds Available:			15,322,103.84	Funds Paid(%):	8%
Change Order	1	Original Time Used:		0%	Revised Time Used:	0%

Change Order No. 1 approves a supplemental agreement and an additional appropriation in the amount of \$5,784.00.

Engineering: This change provides payment for the arrow display pay item required to provide adequate direction to the traveling public during construction due to this item being inadvertently omitted from the plans. This change alters the method of measurement for the unclassified borrow pay item from measured to plan quantity.

 NEW ITEM
 \$5,784.00

 Arrow Display (Type C)
 240.00 SD
 \$24.10 /SD
 \$5,784.00

	CHANGE ORDER ACTIONS							
CHANGE ORDER (+) Overrun (-) Underrun Appropriated Amount (\$) Supplemental Agreement Amount (\$) Agreement Amount (\$) Amount (\$) %								
1	\$5,784.00	0.04%	\$5,784.00	0.04%	\$5,784.00	0.04%		
TOTAL	\$5,784.00	0.04%	\$5,784.00	0.04%	\$5,784.00	0.04%		

Project	STP-274B(025)PM / STI	P-274B(036)PM		CO APPROVAL:	May. 24, 2023	AGENDA ITEM
Number:			Contract ID:	210342	106Z	
Contractor :	BECCO CONTRACTORS, INC.			Job Piece No.:	24348(10)	1002
				Highway No.:	SH-1	23
Designer:	PROFESSIONAL ENGI	NEERING		Div. / County.:	08 / WASHINGTON	
	CONSULTANTS					
Description:		ACHES SH-123: OVER IS NORTHEAST OF TH			•	
Contract Amount:	\$12,979,000.00	Funds Available:	\$1	12,980,925.00	Funds Paid(%):	89%
Change Order	2	Original Time Used:		104%	Revised Time Used:	104%

Change Order No. 2 approves a supplemental agreement and an additional appropriation in the amount of \$1,925.00.

Engineering: This change provides payment for the additional work required to install pedestal risers for two traffic control cabinets due to these items being omitted from the plans.

NEW ITEM \$1,925.00

Const. Misc. (Traffic Control Cabinet Pedestal Riser) 2.00 EA \$962.50 /EA \$1,925.00

	CHANGE ORDER ACTIONS							
CHANGE ORDER NO.	(+) Overrun (-) Underrun Amount (S)	%	Appropriated Amount (\$)	%	Supplemental Agreement Amount(\$)	%		
1	\$300,000.00	2.31%	\$300,000.00	2.31%	\$0.00	0.00%		
2	\$1,925.00	0.01%	\$1,925.00	0.01%	\$1,925.00	0.01%		
TOTAL	\$301,925.00	2.33%	\$301,925.00	2.33%	\$1,925.00	0.01%		

Project	TAP-276D(037)TP			CO APPROVAL:	May. 26, 2023	AGENDA ITEM	
Number:				Contract ID:	220048	106AA	
Contractor :	SCHIRALLI CONSTRUCTION CORP.			Job Piece No.:	33003(04)	100/1/1	
			Highway No.:	CITY STREETS			
Designer:	R.L. SHEARS COMPAN	NY		Div. / County.:	06 / WOODS		
Description:		VEMENTS (STREETSC TREET/CECIL STREET 0.323 MILE		`		KA.	
Contract Amount:	\$1,287,416.30	Funds Available:	\$	1,308,526.70	Funds Paid(%):	18%	
Change Order	3	Original Time Used:		37%	Revised Time Used:	37%	

Change Order No. 3 approves a supplemental agreement and an additional appropriation in the amount of \$21,110.40.

Site Requirement: This change provides payment for the additional work required to install adapter plates and base covers to the new light poles due to their bolt pattern not matching the existing footings.

 NEW ITEM
 \$21,110.40

 Construction Miscellaneous (Light Pole Adapter Plates)
 15.00 EA
 \$1,407.36 /EA
 \$21,110.40

	CHANGE ORDER ACTIONS									
CHANGE ORDER NO.	(+) Overrun (-) Underrun Amount (\$)	%	Appropriated Amount (\$)	%	Supplemental Agreement Amount(\$)	%				
1	\$0.00	0.00%	\$0.00	0.00%	\$0.00	0.00%				
2	\$0.00	0.00%	\$0.00	0.00%	\$0.00	0.00%				
3	\$21,110.40	1.64%	\$21,110.40	1.64%	\$21,110.40	1.64%				
тоты	\$21,110,40	1 640/	\$21 110 40	1 64%	\$21 110 40	1 64%				

Change Orders with Cumulative Total Greater than \$75,000

JULY 10, 2023 Commission Meeting

ITEM	COUNTY	PROJECT NUMBER	FED OVER	CONTRACT	JPN	CHANGE ORDER	UNDER/ OVER RUN
107A	BRYAN	SSP-013N(203)PM		220082	3436304	002	\$205,028.00
107B	CANADIAN	SBR-209N(094)SB		220183	3388004	002	\$362,164.05
107C	DEWEY	NHPP-017N(258)PM		200061	1767141	010	\$179,469.19
107D	DEWEY	STP-222B(039)PM		210171	3033304	005	\$8,776.27
107E	KINGFISHER	STP-237C(034)PM		210025	2794504	006	\$1,038,966.70
107F	KIOWA	STP-238C(081)PM		220027	2952204	002	\$58,801.93
107G	KIOWA	SSR-238B(035)SR / SSR-238B(054)SR / SSR-238B(079)SR		220028	2963804	002	\$287,477.42
107H	MCINTOSH	NHPPI-4000-(093)PM / NHPP-013N(178)PM		210235	3120204	005	\$31,329.06
107I	OKFUSKEE	STP-254B(055)PM		210299	1297208	001	\$388,571.10
107J	OKLAHOMA	NHPPI-0040-5(394)129SS / NHPPI-4000-(095)PM		200241	2331004	022	\$154,766.16
107K	OSAGE	STP-257B(090)PM		220138	2968604	007	\$20,149.56
107L	PAYNE	STP-260B(056)PM		210085	2986004	003	\$5,845.70
107M	TULSA	SSP-4400(096)PM / SBR-4400(075)SB		220206	1098105	002	\$61,235.25
107N	TULSA	NHPPI-4440(009)PM / SBR-014N(112)SB		210090	2889904	008	\$14,276.38
107O	TULSA	CIRB-272D(303)CO		210259	3356604	006	\$119.65
107P	WASHINGTON	STP-274B(025)PM / STP-274B(036)PM		210342	2434810	001	\$300,000.00
107Q	WASHITA	NHPP-009N(061)PM		220074	1766904	001	\$1,180,000.00
107R	WASHITA	NHPP-009N(061)PM		220074	1766904	002	\$65,738.50
107S	WASHITA	STP-175C(090)SS		220210	2435207	002	\$90,336.24
107T	WASHITA	SBR-275C(076)SB		220357	3433204	002	\$135,000.00
107U	WOODS	STP-CRRS(011)PM		220043	3176604	005	\$4,500.00
107V	WOODWARD	NHPP-017N(206)PM / NHPP-017N(256)PM		190379	1745754	011	\$65,410.49

\$4,657,961.65

Project	SSP-013N(203)PM	SSP-013N(203)PM				AGENDA ITEM	
Number:				Contract ID:	220082	107A	
Contractor :	OVERLAND CORPORATION			Job Piece No.:	34363(04)	10711	
				Highway No.:	US-69		
Designer:	OKLA. DEPT. OF TRA	NSPORTATION		Div. / County.:	02 / BRYAN		
Description:	`	LT) US-69: FROM 1.0 M Γ NEAR DURANT. PRO				Ξ,	
Contract Amount:	\$5,887,289.70	Funds Available:	\$	5,962,289.70	Funds Paid(%):	97%	
Change Order	2	Original Time Used:		134%	Revised Time Used:	134%	

Request approval of Change Order No. 2 for an additional appropriation in the amount of \$205,028.00.

Site Requirement: This change provides payment for the additional expense incurred by the contractor due to the increase of the asphalt binder price index as provided for in the contract.

 NEW ITEM
 \$205,028.00

 Asphalt Binder Price Adjustment
 1.00 LS
 \$205,028.00 /LS
 \$205,028.00

	CHANGE ORDER ACTIONS									
CHANGE ORDER NO.	(+) Overrun (-) Underrun Amount (\$)	%	Appropriated Amount (\$)	%	Supplemental Agreement Amount(\$)	%				
1	\$75,000.00	1.27%	\$75,000.00	1.27%	\$0.00	0.00%				
2	\$205,028.00	3.48%	\$205,028.00	3.48%	\$0.00	0.00%				
TOTAL	\$280,028.00	4.76%	\$280,028.00	4.76%	\$0.00	0.00%				

Project	SBR-209N(094)SB					AGENDA ITEM		
Number:				Contract ID:	220183	107B		
Contractor :	MANHATTAN ROAD & BRIDGE COMPANY			Job Piece No.:	33880(04)	107B		
			Highway No.:	US-81				
Designer:	CONSOR ENGINEERS	, LLC.		Div. / County.:	04 / CANADIAN			
Description:		BRIDGE REHABILITATION US-81/SH-3: OVER UNION PACIFIC RAILROAD, 0.6 MILES SOUTH OF THE KINGFISHER COUNTY LINE NEAR OKARCHE. PROJECT LENGTH = 0.358 MILE						
Contract Amount:	\$4,276,800.00	Funds Available:	\$	4,276,800.00	Funds Paid(%):	47%		
Change Order	2	Original Time Used:		76%	Revised Time Used:	72%		

Request approval of Change Order No. 2 for a supplemental agreement and an additional appropriation in the amount of \$362,164.05.

Site Requirement: This change provides payment for the additional work required to remove the existing deck on Bridge B as specified due to the Union Pacific Railroad expanding the area in which rubblizing the existing bridge deck was prohibited, after construction had already begun. This change extends the contract time forty-seven days to complete additional work.

<u>NEW ITEM</u> \$362,164.05

Removal of Bridge Items (Additional)(Br. B) 1.00 LS \$362,164.05 /LS \$362,164.05

	CHANGE ORDER ACTIONS									
CHANGE ORDER NO.	(+) Overrun (-) Underrun Amount (S)	%	Appropriated Amount (\$)	%	Supplemental Agreement Amount(\$)	%				
1	\$0.00	0.00%	\$0.00	0.00%	\$0.00	0.00%				
2	\$362,164.05	8.47%	\$362,164.05	8.47%	\$362,164.05	8.47%				
TOTAL	\$362,164.05	8.47%	\$362,164.05	8.47%	\$362,164.05	8.47%				

Project	NHPP-017N(258)PM					AGENDA ITEM
Number:				Contract ID:	200061	107C
Contractor :	J & R SAND COMPANY, INC.			Job Piece No.:	17671(41)	1070
				Highway No.:	US-270	
Designer:	DEWBERRY DESIGN GROUP, INC.			Div. / County.:	05 / DEWEY	
Description:		FACE, AND BRIDGE US TEND SOUTHEAST NE				
Contract Amount:	\$21,200,077.96	Funds Available:	\$23,843,756.95		Funds Paid(%):	99%
Change Order	10	Original Time Used:		156%	Revised Time Used:	121%

Request approval of Change Order No. 10 for an additional appropriation in the amount of \$179,469.19.

Site Requirement: This change provides payment for the pavement smoothness incentive earned by the contractor for exceptionally smooth asphalt pavement as defined in the contract.

 NEW ITEM
 \$179,469.19

 Pavement / Bridge Smoothness Adjustment
 1.00 LS
 \$179,469.19 /LS
 \$179,469.19

		(CHANGE ORDER ACT	IONS		
CHANGE ORDER NO.	(+) Overrun (-) Underrun Amount (S)	%	Appropriated Amount (\$)	%	Supplemental Agreement Amount(\$)	0/0
1	\$150,402.99	0.71%	\$150,402.99	0.71%	\$150,402.99	0.71%
2	\$79,867.68	0.38%	\$79,867.68	0.38%	\$79,867.68	0.38%
3	\$358,833.22	1.69%	\$358,833.22	1.69%	\$358,833.22	1.69%
4	\$17,095.00	0.08%	\$17,095.00	0.08%	\$17,095.00	0.08%
5	\$625,000.00	2.95%	\$625,000.00	2.95%	\$0.00	0.00%
6	\$825,000.00	3.89%	\$825,000.00	3.89%	\$0.00	0.00%
7	\$250,000.00	1.18%	\$250,000.00	1.18%	\$0.00	0.00%
8	\$337,480.10	1.59%	\$337,480.10	1.59%	\$0.00	0.00%
9	\$0.00	0.00%	\$0.00	0.00%	\$0.00	0.00%
10	\$179,469.19	0.85%	\$179,469.19	0.85%	\$0.00	0.00%
TOTAL	\$2,823,148.18	13.32%	\$2,823,148.18	13.32%	\$606,198.89	2.86%

Project	STP-222B(039)PM					AGENDA ITEM
Number:				Contract ID:	210171	107D
Contractor :	FRONTIER BRIDGE, INC.			Job Piece No.:	30333(04)	107B
			Highway No.:	SH-34		
Designer:	ATKINS		Div. / County.:	05 / DEWEY		
Description:		ACHES SH-34: OVER C ON NEAR CAMARGO.		· · · · · · · · · · · · · · · · · · ·		THE
Contract Amount:	\$14,927,180.61	Funds Available:	\$1	15,233,177.73	Funds Paid(%):	99%
Change Order	5	Original Time Used:		102%	Revised Time Used:	102%

Request approval of Change Order No. 5 for an additional appropriation in the amount of \$8,776.27.

Site Requirement: This change provides payment for the overrun of the unclassified excavation pay item required to remove areas of unsuitable subgrade material encountered during construction.

 OVERRUN ITEM
 \$8,776.27

 Unclassified Excavation
 1,537.00 CY
 \$5.71 /CY
 \$8,776.27

	CHANGE ORDER ACTIONS									
CHANGE ORDER NO.	(+) Overrun (-) Underrun Amount (\$)	%	Appropriated Amount (\$)	%	Supplemental Agreement Amount(\$)	%				
1	\$67,121.41	0.45%	\$67,121.41	0.45%	\$0.00	0.00%				
2	\$232,465.61	1.56%	\$232,465.61	1.56%	\$0.00	0.00%				
3	\$6,410.10	0.04%	\$6,410.10	0.04%	\$6,410.10	0.04%				
4	\$0.00	0.00%	\$0.00	0.00%	\$0.00	0.00%				
5	\$8,776.27	0.06%	\$8,776.27	0.06%	\$0.00	0.00%				
TOTAL	\$314,773.39	2.11%	\$314,773.39	2.11%	\$6,410.10	0.04%				

Project	STP-237C(034)PM					AGENDA ITEM	
Number:				Contract ID:	210025	107E	
Contractor :	THE CUMMINS CONSTRUCTION CO., INC.			Job Piece No.:	27945(04)	10712	
				Highway No.:	SH-51		
Designer:	OKLA. DEPT. OF TRA	NSPORTATION		Div. / County.:	04 / KINGFISHER		
Description:		FACE, AND BRIDGE SI SEY. PROJECT LENGT			JUNCTION, EXTEN	D	
Contract Amount:	\$12,515,005.34	Funds Available:	\$1	12,610,869.81	Funds Paid(%):	100%	
Change Order	6	Original Time Used:		98%	Revised Time Used:	98%	

Request approval of Change Order No. 6 for an additional appropriation in the amount of \$1,038,966.70.

Site Requirement: This change provides payment for the additional expense incurred by the contractor due to the increase of the asphalt binder price index as provided for in the contract.

 NEW ITEM
 \$1,038,966.70

 Asphalt Binder Price Adjustment
 1 00 LS
 \$1 038 966 70 /LS
 \$1 038 966 70 /LS

Asphalt Binder	Asphalt Binder Price Adjustment 1.00 LS \$1,038,966.70 /LS				\$1,038,966.70	
CHANGE ORDER ACTIONS						
CHANGE ORDER NO.	(+) Overrun (-) Underrun Amount (S)	%	Appropriated Amount (\$)	%	Supplemental Agreement Amount(\$)	%
1	\$0.00	0.00%	\$0.00	0.00%	\$0.00	0.00%
2	\$15,593.47	0.12%	\$15,593.47	0.12%	\$15,593.47	0.12%

\$34,500.00

\$28,198.60

\$17,572.40

\$1,038,966.70

\$1,134,831.17

0.28%

0.23%

0.14%

8.30%

9.07%

\$0.00

\$0.00

\$0.00

\$28,198.60

\$43,792.07

0.00%

0.23%

0.00%

0.00%

0.35%

3

4

5

6

TOTAL

\$34,500.00

\$28,198.60

\$17,572.40

\$1,038,966.70

\$1,134,831.17

0.28%

0.23%

0.14%

8.30%

9.07%

Project	STP-238C(081)PM					AGENDA ITEM	
Number:				Contract ID:	220027	107F	
Contractor :	BRIDGECO CONTRACTORS, INC.			Job Piece No.:	29522(04)	1071	
				Highway No.:	US-62	2B	
Designer:	OKLA. DEPT. OF TRA	NSPORTATION		Div. / County.:	05 / KIOWA		
Description:		ACHES US-62B: OVER 6 MILES, AND 0.7 MII ENGTH = 0.352 MILE					
Contract Amount:	\$4,793,973.63	\$4,793,973.63 Funds Available: \$4,850,101.13 Funds Paid(%): 96%					
Change Order	2	Original Time Used:		68%	Revised Time Used:	68%	

Request approval of Change Order No. 2 for a supplemental agreement and an additional appropriation in the amount of \$58,801.93.

Site Requirement: This change provides payment for the early completion incentive earned by the contractor for achieving substantial completion on Bridge C prior to the time allowed in the contract; and for the additional work required to remove an abandoned sanitary sewer line discovered during construction to be in conflict with the proposed concrete ditch liner.

NEW ITEMS			\$58,801.93
Removal of Existing Structures	1.00 EA	\$4,801.93 /EA	\$4,801.93
Incentive for Early Completion (Bridge C)	1.00 LS	\$54,000.00 /LS	\$54,000.00

	CHANGE ORDER ACTIONS								
CHANGE ORDER NO.	(+) Overrun (-) Underrun Amount (\$)	%	Appropriated Amount (\$)	%	Supplemental Agreement Amount(\$)	%			
1	\$56,127.50	1.17%	\$56,127.50	1.17%	\$0.00	0.00%			
2	\$58,801.93	1.23%	\$58,801.93	1.23%	\$4,801.93	0.10%			
TOTAL	\$114,929.43	2.40%	\$114,929.43	2.40%	\$4,801.93	0.10%			

Project	SSR-238B(035)SR / SSR	R-238B(054)SR /				AGENDA ITEM
Number:	SSR-238B(079)SR			Contract ID:	220028	107G
Contractor :	CORNELL CONSTRUCTION COMPANY, INC.			Job Piece No.:	29638(04)	1070
			Highway No.:	SH-	9	
Designer:	OKLA. DEPT. OF TRA	NSPORTATION		Div. / County.:	05 / KIOWA	
Description:	`	LT) SH-9: FROM THE U ND MOUNTAINVIEW.		-		
Contract Amount:	\$5,306,962.16 Funds Available:			5,318,512.16	Funds Paid(%): 98%	
Change Order	2	Original Time Used:		77%	Revised Time Used:	77%

Request approval of Change Order No. 2 for an additional appropriation in the amount of \$287,477.42.

Site Requirement: This change provides payment for the additional expense incurred by the contractor due to the increase of the asphalt binder price index as provided for in the contract.

 NEW ITEM
 \$287,477.42

 Asphalt Binder Price Adjustment
 1.00 LS
 \$287,477.42 /LS
 \$287,477.42

	CHANGE ORDER ACTIONS								
CHANGE ORDER NO.	(+) Overrun (-) Underrun Amount (\$)	%	Appropriated Amount (\$)	%	Supplemental Agreement Amount(\$)	%			
1	\$11,550.00	0.22%	\$11,550.00	0.22%	\$0.00	0.00%			
2	\$287,477.42	5.42%	\$287,477.42	5.42%	\$0.00	0.00%			
TOTAL	\$299,027.42	5.63%	\$299,027.42	5.63%	\$0.00	0.00%			

Project	NHPPI-4000-(093)PM /	NHPP-013N(178)PM				AGENDA ITEM		
Number:				Contract ID:	210235	107H		
Contractor :	INTERSTATE IMPROV	EMENT, INC.	Job Piece No.:	31202(04)	10711			
			Highway No.:	I-40 / U	S-69			
Designer:	OK. DEPT. OF TRANS	PORTATION		Div. / County.:	01 / MCIN	NTOSH		
Description:	OF THE US-69 INTEROSOUTH OF THE I-40 I	PAVEMENT REHABILITATION (P.C. CONCRETE) I-40/US-69: I-40, FROM 0.53 MILES WEST OF THE US-69 INTERCHANGE EXTEND EAST NEAR CHECOTAH. US-69, FROM 0.5 MILES SOUTH OF THE I-40 INTERCHANGE EXTEND NORTH NEAR CHECOTAH. PROJECT LENGTH = 2.229 MILES						
Contract Amount:	\$6,372,213.91	Funds Available:	\$0	6,446,116.31	Funds Paid(%):	96%		
Change Order	5	Original Time Used:		143%	Revised Time Used:	121%		

Request approval of Change Order No. 5 for an additional appropriation in the amount of \$31,329.06.

Site Requirement: This change provides payment for the final estimate due to the overrun of the concrete for pavement pay item on the I-40 project. Additional quantities of this item were required to complete the project as specified due to more areas needing patched than originally estimated.

The cost of this change is partially offset by the underrun of other items of work.

OVERRUN ITEM \$235,977.55

СНАМ	IGE ORDER ACTIONS		
P. C. Concrete for Pavement - JP# 29758(04)	1,151.11 CY	\$205.00 /CY	\$235,977.55

	CHANGE ORDER ACTIONS							
CHANGE ORDER NO.	(+) Overrun (-) Underrun Amount (S)	%	Appropriated Amount (\$)	%	Supplemental Agreement Amount(\$)	%		
1	\$73,902.40	1.16%	\$73,902.40	1.16%	\$73,902.40	1.16%		
2	-\$149,753.20	-2.35%	\$0.00	0.00%	\$0.00	0.00%		
3	\$0.00	0.00%	\$0.00	0.00%	\$0.00	0.00%		
4	-\$1.24	0.00%	\$0.00	0.00%	\$0.00	0.00%		
5	\$31,329.06	0.49%	\$31,329.06	0.49%	\$0.00	0.00%		
TOTAL	-\$44,522.98	-0.70%	\$105,231.46	1.65%	\$73,902.40	1.16%		

Project	STP-254B(055)PM					AGENDA ITEM
Number:					210299	107I
Contractor :	WYATT CONTRACTIN			Job Piece No.:	12972(08)	1071
	BRIDGE COMPANY JV			Highway No.:	US-75	
Designer:	DEWBERRY DESIGN	DEWBERRY DESIGN GROUP			03 / OKFUSKEE	
Description:	1	, AND BRIDGE US-75: I CT LENGTH = 2.9526 M		-40, EXTEND SO	OUTH NEAR	
Contract Amount:	\$11,195,865.45 Funds Available:			1,195,865.45	Funds Paid(%):	12%
Change Order	1	Original Time Used:		0%	Revised Time Used:	0%

Request approval of Change Order No. 1 for a supplemental agreement and an additional appropriation in the amount of \$388,571.10.

Site Requirement: This change provides payment for the additional work required to construct the detour with borrow material, and then remove and dispose of after the project, due to a utility conflict preventing excavation of the soil that was originally planned to be utilized.

 NEW ITEMS
 \$388,571.10

 Unclassified Borrow
 13,070.00 CY
 \$15.32 /CY
 \$200,232.40

 Unclassified Excavation
 13,070.00 CY
 \$14.41 /CY
 \$188,338.70

	CHANGE ORDER ACTIONS							
CHANGE ORDER NO.	(+) Overrun (-) Underrun Amount (S)	%	Appropriated Amount (\$)	%	Supplemental Agreement Amount(\$)	%		
1	\$388,571.10	3.47%	\$388,571.10	3.47%	\$388,571.10	3.47%		
TOTAL	TOTAL \$388,571.10 3.47% \$388,571.10 3.47% \$388,571.10 3.47%							

Project	NHPPI-0040-5(394)1295	SS / NHPPI-4000-				AGENDA ITEM
Number:	(095)PM			Contract ID:	200241	107J
Contractor :	MANHATTAN ROAD &	BRIDGE COMPANY	Job Piece No.:	23310(04)	1073	
			Highway No.:	I-4()	
Designer:	POE & ASSOCIATES, I	NC.		Div. / County.:	04 / OKLAHOMA	
Description:	SOUTHEAST OF THE	FACE, BRIDGE AND AI I-35 INTERCHANGE, E JECT LENGTH = 1.492	EXTENI	O SOUTHEAST I		
Contract Amount:	\$74,787,605.00	Funds Available:	77,069,290.68	Funds Paid(%):	98%	
Change Order	22	Original Time Used:		96%	Revised Time Used:	95%

Request approval of Change Order No. 22 for a supplemental agreement and an additional appropriation in the amount of \$154,766.16.

Site Requirement: This change provides payment for the additional work required to mill and overlay the service roads due to the existing payement's deteriorated condition; for the handrailing pay item required to complete installation on the southwest corner of Bridge D as specified due to an underestimation of the contract amount; and for the installation of louvered traffic signals head covers at one intersection required to avoid confusion for the traveling public at this location. This change provides for the utilization of conventional reinforcing steel required to construct the roadway barrier wall in lieu of epoxy coated reinforcing steel as specified in the plans due to the standard allowing for this option. This change documents the underrun of several pay items due to less quantity being needed than estimated.

NEW ITEMS			\$385,651.29
Constr. Misc. (Traffic Signal Louvers)	10.00 EA	\$1,076.00 /EA	\$10,760.00
Handrailing	6.33 LF	\$805.00 /LF	\$5,095.65
Superpave, Type S4 (PG 64-22 OK)	4,121.37 TON	\$89.08 /TON	\$367,131.64
Permanent Barricade Unit	4.00 EA	\$666.00 /EA	\$2,664.00
OVERRUN ITEMS			\$669,976.55
Reinforcing Steel	191,395.00 LB	\$1.00 /LB	\$191,395.00
Reinforcing Steel	159,046.00 LB	\$1.00 /LB	\$159,046.00
Cold Milling Pavement	42,604.74 SY	\$7.50 /SY	\$319,535.55
UNDERRUN ITEMS			-\$900,861.68
Epoxy Coated Reinforcing Steel	-213,920.00 LB	\$1.25 /LB	-\$267,400.00
Superpave, Type S4 (PG 64-22 OK)	-1,379.03 TON	\$56.00 /TON	-\$77,225.68
Epoxy Coated Reinforcing Steel	-264,550.00 LB	\$1.20 /LB	-\$317,460.00
Superpave, Type S3 (PG 64-22 OK)	-1,498.00 TON	\$57.00 /TON	-\$85,386.00
Dowel Jointed P. C. Concrete Pavement (Placement)	-1,902.06 SY	\$17.00 /SY	-\$32,335.02
Temporary Inlet Sediment Filter	-56.00 EA	\$125.00 /EA	-\$7,000.00
Temporary Sediment Filter	-18.00 EA	\$135.00 /EA	-\$2,430.00
Vegetative Mulching	-5.21 AC	\$1,000.00 /AC	-\$5,210.00
Mowing - JP#23310(04)	-10.42 AC	\$310.00 /AC	-\$3,230.20
Mowing - JP#28854(04)	-4.00 AC	\$310.00 /AC	-\$1,240.00
NT Tack Material	-18,809.00 GAL	\$5.42 /GAL	-\$101,944.78

	CHANGE ORDER ACTIONS									
CHANGE	(+) Overrun				Supplemental					
ORDER	ORDER (-) Underrun Appropriated Agreement									
NO.	Amount (\$)	%	Amount (\$)	%	Amount(\$)	%				

Project	NHPPI-0040-5(39	4)129SS / N	HPPI-4000-			
Number:	(095)PM			Contract ID:	200241	
CHANGE ORDER NO.	(+) Overrun (-) Underrun Amount (\$)	%	Appropriated Amount (\$)	%	Supplemental Agreement Amount(\$)	0/0
1	-\$242,917.51	-0.32%	\$0.00	0.00%	\$0.00	0.00%
2	\$0.00	0.00%	\$0.00	0.00%	\$0.00	0.00%
3	\$44,382.64	0.06%	\$44,382.64	0.06%	\$44,382.64	0.06%
4	\$383.10	0.00%	\$383.10	0.00%	\$383.10	0.00%
5	\$0.00	0.00%	\$0.00	0.00%	\$0.00	0.00%
6	\$0.00	0.00%	\$0.00	0.00%	\$0.00	0.00%
7	\$0.03	0.00%	\$0.03	0.00%	\$0.03	0.00%
8	-\$2,636.70	0.00%	\$0.00	0.00%	\$0.00	0.00%
9	\$0.00	0.00%	\$0.00	0.00%	\$0.00	0.00%
10	\$300,000.00	0.40%	\$300,000.00	0.40%	\$0.00	0.00%
11	\$0.00	0.00%	\$0.00	0.00%	\$0.00	0.00%
12	-\$86,452.72	-0.12%	\$0.00	0.00%	\$0.00	0.00%
13	\$42,055.58	0.06%	\$42,055.58	0.06%	\$42,055.58	0.06%
14	\$2,411.32	0.00%	\$2,411.33	0.00%	\$0.00	0.00%
15	\$20,721.23	0.03%	\$20,721.23	0.03%	\$20,721.23	0.03%
16	\$0.00	0.00%	\$0.00	0.00%	\$0.00	0.00%
17	\$18,955.36	0.03%	\$18,955.36	0.03%	\$18,955.36	0.03%
18	\$8,541.78	0.01%	\$8,541.78	0.01%	\$8,541.78	0.01%
19	\$300,000.00	0.40%	\$300,000.00	0.40%	\$0.00	0.00%
20	\$344,234.63	0.46%	\$344,234.63	0.46%	\$344,234.63	0.46%
21	\$1,200,000.00	1.60%	\$1,200,000.00	1.60%	\$0.00	0.00%
22	\$154,766.16	0.21%	\$154,766.16	0.21%	\$154,766.16	0.21%
TOTAL	\$2,104,444.90	2.81%	\$2,436,451.84	3.26%	\$634,040.51	0.85%

Project	STP-257B(090)PM					AGENDA ITEM
Number:				Contract ID:	220138	107K
Contractor :	PARADIGM CONSTRU	JCTION &	Job Piece No.:	29686(04)	10/1	
	ENGINEERING, INC		Highway No.:	SH-9	99	
Designer:	OKLA. DEPT. OF TRA	OKLA. DEPT. OF TRANSPORTATION			08 / OSAGE	
Description:		ACHES SH-99: OVER P MINY. PROJECT LENG		· ·	S NORTH OF THE S	H-20
Contract Amount:	\$4,071,718.85	Funds Available:	\$	4,257,449.88	Funds Paid(%):	53%
Change Order	7	Original Time Used:		45%	Revised Time Used:	42%

Request approval of Change Order No. 7 for a supplemental agreement and an additional appropriation in the amount of \$20,149.56.

Site Requirements: This change provides payment for the overrun of the concrete pavement removal pay item due to discovering during construction that there is concrete pavement under the existing asphalt; and for the outlet lateral headwall pay item required to construct the edge drains as specified due to this item being omitted from the plans. This change extends the contract time nine days to complete this additional work.

NEW ITEM			\$7,939.56
Outlet Lateral Headwall	$6.00\mathrm{EA}$	\$1,323.26 /EA	\$7,939.56
OVERRUN ITEM			\$12,210.00
Removal of Concrete Pavement	1 110 00 SY	\$11.00 /SY	\$12 210 00

	CHANGE ORDER ACTIONS									
CHANGE ORDER NO.	(+) Overrun (-) Underrun Amount (\$)	%	Appropriated Amount (\$)	%	Supplemental Agreement Amount(\$)	%				
1	\$4,420.00	0.11%	\$4,420.00	0.11%	\$0.00	0.00%				
2	\$67,937.50	1.67%	\$67,937.50	1.67%	\$67,937.50	1.67%				
3	\$40,990.05	1.01%	\$40,990.05	1.01%	\$40,990.05	1.01%				
4	\$14,632.08	0.36%	\$14,632.08	0.36%	\$14,632.08	0.36%				
5	\$24,536.40	0.60%	\$24,536.40	0.60%	\$24,536.40	0.60%				
6	\$33,215.00	0.82%	\$33,215.00	0.82%	\$0.00	0.00%				
7	\$20,149.56	0.49%	\$20,149.56	0.49%	\$7,939.56	0.19%				
TOTAL	\$205,880.59	5.06%	\$205,880.59	5.06%	\$156,035.59	3.83%				

Project	STP-260B(056)PM					AGENDA ITEM	
Number:				Contract ID:	210085	107L	
Contractor :	DUIT CONSTRUCTION	N COMPANY, INC.	Job Piece No.:	29860(04)	1071		
			Highway No.:	US-1	77		
Designer:	OLSSON			Div. / County.:	04 / PAYNE		
Description:		SURFACE US-177: FR NORTH IN STILLWATI					
Contract Amount:	\$17,627,610.31	Funds Available:	\$1	17,891,253.29	Funds Paid(%):	62%	
Change Order	3	Original Time Used:		65%	Revised Time Used:	65%	

Request approval of Change Order No. 3 for a supplemental agreement and an additional appropriation in the amount of \$5,845.70.

Engineering: This change provides payment for the additional work required to analyze and redesign a signal pole footing and retaining wall on the west side of the Perkins Road and Redbud Drive intersection due to discovering during construction that these elements are in conflict with each other.

NEW ITEM \$5,845.70

Construction Miscellaneous (Pole and Foundation Analysis) 1.00 LS \$5,845.70 /LS \$5,845.70

	CHANGE ORDER ACTIONS									
CHANGE ORDER NO.	(+) Overrun (-) Underrun Amount (\$)	%	Appropriated Amount (\$)	%	Supplemental Agreement Amount(\$)	%				
1	\$148,915.40	0.84%	\$148,915.40	0.84%	\$148,915.40	0.84%				
2	\$114,727.58	0.65%	\$114,727.58	0.65%	\$114,727.58	0.65%				
3	\$5,845.70	0.03%	\$5,845.70	0.03%	\$5,845.70	0.03%				
TOTAL	\$269,488.68	1.53%	\$269,488.68	1.53%	\$269,488.68	1.53%				

Project	SSP-4400(096)PM / SBF	R-4400(075)SB			AGENDA ITEM			
Number:				Contract ID:	220206	107M		
Contractor:	MANHATTAN ROAD &	& BRIDGE COMPANY	Job Piece No.:	10981(05)	10/101			
		Highway No.:						
Designer:	WHITE ENGINEERING	G ASSOC. INC.		Div. / County.:	08 / TULSA			
Description:		BRIDGE REHABILITAT OF THE I-244 INTERCI			· · · · · · · · · · · · · · · · · · ·	1		
Contract Amount:	\$16,148,572.00	\$16,148,572.00 Funds Available: \$16,166,334.61 Funds Paid(%): 55%						
Change Order	2	Original Time Used:		29%	Revised Time Used:	29%		

Request approval of Change Order No. 2 for an additional appropriation in the amount of \$61,235.25.

Site Requirement: This change provides payment for the additional work required to pave more areas of Ramp F than originally planned due to the existing pavement being significantly deteriorated. This change extends the Milestone No. 3 time thirteen days to complete this additional work.

OVERRUN ITEMS			\$61,235.25
Removal of Concrete Pavement	650.00 SY	\$9.00 /SY	\$5,850.00
Dowel Jointed P. C. C. Pavt. (Placement)	475.00 SY	\$26.00 /SY	\$12,350.00
Inlet CI Des. 2 (STD)	1.00 EA	\$4,300.00 /EA	\$4,300.00
18" R. C. Pipe Class III	$8.00\mathrm{LF}$	\$73.00 /LF	\$584.00
Conc. Curb (4" Mntble-Integral)	520.00 LF	\$6.00 /LF	\$3,120.00
Cement Treated Base	475.00 SY	\$25.00 /SY	\$11,875.00
P. C. Concrete for Pavement	118.75 CY	\$195.00 /CY	\$23,156.25

	CHANGE ORDER ACTIONS									
CHANGE ORDER NO.	(+) Overrun (-) Underrun Amount (S)	%	Appropriated Amount (\$)	%	Supplemental Agreement Amount(\$)	%				
1	\$17,762.61	0.11%	\$17,762.61	0.11%	\$17,762.61	0.11%				
2	\$61,235.25	0.38%	\$61,235.25	0.38%	\$0.00	0.00%				
TOTAL	\$78,997.86	0.49%	\$78,997.86	0.49%	\$17,762.61	0.11%				

Project	NHPPI-4440(009)PM / S	SBR-014N(112)SB				AGENDA ITEM
Number:				Contract ID:	210090	107N
Contractor :	SHERWOOD CONSTR	UCTION CO., INC.	Job Piece No.:	28899(04)	1071	
			Highway No.:	I-44	4	
Designer:	BKL, INC.		Div. / County.:	08 / TULSA		
Description:	PAVEMENT REHABIL	ITATION (P.C.) AND B	RIDGE	REHABILITATIO	ON I-444: FROM TH	Е
	SH-51 INTERCHANGE	E, EXTEND NORTH IN	TULSA	. PROJECT LEN	GTH = 1.648 MILES	
Contract Amount:	\$26,055,969.84	Funds Available:	\$2	26,715,319.49	Funds Paid(%):	98%
Change Order	8	Original Time Used:		71%	Revised Time Used:	64%

Request approval of Change Order No. 8 for a supplemental agreement and an additional appropriation in the amount of \$14,276.38.

Site Requirement: This change provides payment for the additional work required to install a section of guardrail on the westbound I-244 ramp to northbound US-75 to provide protection for the traveling public due to discovering during construction that one of the I-244 bridge columns is within the clear zone.

NEW ITEMS			\$14,276.38
Beam Guardrail W-Beam Single	$100.00\mathrm{LF}$	\$22.45 /LF	\$2,245.00
Guardrail Trail End Turndown (31")	1.00 EA	\$1,996.08 /EA	\$1,996.08
Guardrail Bridge Conn-Trail End (31")	1.00 EA	\$2,245.58 /EA	\$2,245.58
Guardrail System-Pier Protection (31")	1 00 EA	\$7 789 72 /EA	\$7 789 72

	CHANGE ORDER ACTIONS								
CHANGE ORDER NO.	(+) Overrun (-) Underrun Amount (S)	%	Appropriated Amount (\$)	%	Supplemental Agreement Amount(\$)	%			
1	\$0.00	0.00%	\$0.00	0.00%	\$0.00	0.00%			
2	\$438,364.52	1.68%	\$438,364.52	1.68%	\$438,364.52	1.68%			
3	\$21,974.26	0.08%	\$21,974.26	0.08%	\$21,974.26	0.08%			
4	\$6,830.00	0.03%	\$6,830.00	0.03%	\$6,830.00	0.03%			
5	\$192,180.87	0.74%	\$192,180.87	0.74%	\$192,180.87	0.74%			
6	-\$109,341.26	-0.42%	\$0.00	0.00%	\$0.00	0.00%			
7	\$0.00	0.00%	\$0.00	0.00%	\$0.00	0.00%			
8	\$14,276.38	0.05%	\$14,276.38	0.05%	\$14,276.38	0.05%			
TOTAL	\$564,284.77	2.17%	\$673,626.03	2.59%	\$673,626.03	2.59%			

Project	CIRB-272D(303)CO					AGENDA ITEM	
Number:				Contract ID:	210259	1070	
Contractor :	H & H BRIDGE COMPANY			Job Piece No.:	33566(04)	1070	
				Highway No.:	COUNTY	ROAD	
Designer:	OLSSON ASSOC.			Div. / County.:	08 / TULSA		
Description:		BRIDGE AND APPROACHES COUNTY ROAD (NORTH 137TH EAST AVENUE): OVER HORSEPEN CREEK, 1.3 MILES NORTH OF US-169 NEAR COLLINSVILLE. PROJECT LENGTH = 0.198 MILE					
Contract Amount:	\$1,934,368.94	\$1,934,368.94 Funds Available: \$2,182,676.49 Funds Paid(%): 99%					
Change Order	6	Original Time Used:		122%	Revised Time Used:	100%	

Request approval of Change Order No. 6 for an additional appropriation in the amount of \$119.65.

Site Requirement: This change provides payment for the final estimate due to the overrun of driven piling pay item. Additional quantities of this item were required due to the bearing capacity not being achieved within the plan length for the piling. This change provides payment for the additional expense incurred by the contractor due to the increase of the asphalt binder price index as provided for in the contract.

The cost of this change is partially offset by the underrun of other items of work.

NEW ITEM			\$1.00
Asphalt Binder Price Adjustment	1.00 LS	\$1.00 /LS	\$1.00
OVERRUN ITEM			\$193.36
Piles, Driven (HP 10 x 42)	24.17 LF	\$8.00 /LF	\$193.36

	CHANGE ORDER ACTIONS									
CHANGE ORDER NO.	(+) Overrun (-) Underrun Amount (\$)	%	Appropriated Amount (\$)	%	Supplemental Agreement Amount(\$)	%				
1	\$52,456.90	2.71%	\$52,456.90	2.71%	\$0.00	0.00%				
2	\$130,694.34	6.76%	\$130,694.34	6.76%	\$0.00	0.00%				
3	\$0.00	0.00%	\$0.00	0.00%	\$0.00	0.00%				
4	\$20,009.29	1.03%	\$20,009.29	1.03%	\$0.00	0.00%				
5	\$45,147.02	2.33%	\$45,147.02	2.33%	\$0.00	0.00%				
6	\$119.65	0.01%	\$119.65	0.01%	\$0.00	0.00%				
TOTAL	\$248,427.20	12.84%	\$248,427.20	12.84%	\$0.00	0.00%				

Project	STP-274B(025)PM / STI	P-274B(036)PM				AGENDA ITEM	
Number:				Contract ID:	210342	107P	
Contractor :	BECCO CONTRACTORS, INC.			Job Piece No.:	24348(10)	1071	
				Highway No.:	SH-1	23	
Designer:	PROFESSIONAL ENGI	NEERING		Div. / County.:	08 / WASH	INGTON	
	CONSULTANTS						
Description:	MILES AND 2.9 MILE	BRIDGE AND APPROACHES SH-123: OVER CANEY RIVER AND UNNAMED CREEK, 1.7 MILES AND 2.9 MILES NORTHEAST OF THE US-60 JUNCTION NEAR DEWEY. PROJECT LENGTH = 0.639 MILE					
Contract Amount:	\$12,979,000.00 Funds Available: \$12,980,925.0				Funds Paid(%):	90%	
Change Order	1	Original Time Used:		104%	Revised Time Used:	104%	

Request approval of Change Order No. 1 for an additional appropriation in the amount of \$300,000.00.

Site Requirement: This change provides payment for the early completion incentive earned by the contractor for completing work on both bridge structures on SH-123 prior to the time allowed in the contract.

 NEW ITEM
 \$300,000.00

 Milestone Incentive Compensation (Milestone 1)
 1.00 LS
 \$300,000.00 /LS
 \$300,000.00

	CHANGE ORDER ACTIONS									
CHANGE ORDER NO.	(+) Overrun (-) Underrun Amount (\$)	%	Appropriated Amount (\$)	%	Supplemental Agreement Amount(\$)	%				
1	\$300,000.00	2.31%	\$300,000.00	2.31%	\$0.00	0.00%				
2	\$1,925.00	0.01%	\$1,925.00	0.01%	\$1,925.00	0.01%				
TOTAL	\$301,925.00	2.33%	\$301,925.00	2.33%	\$1,925.00	0.01%				

Project	NHPP-009N(061)PM					AGENDA ITEM
Number:			Contract ID:	220074	107Q	
Contractor :	CASWELL CONTRACTING, INC.			Job Piece No.:	17669(04)	107Q
			Highway No.:	US-1	83	
Designer:	TETRA TECH	TETRA TECH			05 / WASHITA	
Description:		FACE, AND EROSION V Y. PROJECT LENGTH =			55 JUNCTION, EXT	END
Contract Amount:	\$22,127,352.53	\$22,127,352.53 Funds Available:			Funds Paid(%):	54%
Change Order	1	Original Time Used:		81%	Revised Time Used:	81%

Request approval of Change Order No. 1 for an additional appropriation in the amount of \$1,180,000.00.

Site Requirement: This change provides payment for the estimated additional expense to be incurred by the contractor due to the anticipated increase of the asphalt binder and fuel price indexes as provided for in the contract. The actual cost will be documented on a subsequent change order.

 NEW ITEMS
 \$1,180,000.00

 Asphalt Binder Price Adjustment (Estimated)
 1.00 LS
 \$1,060,000.00 /LS
 \$1,060,000.00

 Fuel Price Adjustment (Estimated)
 1.00 LS
 \$120,000.00 /LS
 \$120,000.00

	CHANGE ORDER ACTIONS									
CHANGE ORDER NO.	(+) Overrun (-) Underrun Amount (S)	%	Appropriated Amount (\$)	%	Supplemental Agreement Amount(\$)	%				
1	\$1,180,000.00	5.33%	\$1,180,000.00	5.33%	\$0.00	0.00%				
2	\$65,738.50	0.30%	\$65,738.50	0.30%	\$65,738.50	0.30%				
TOTAL	\$1,245,738.50	5.63%	\$1,245,738.50	5.63%	\$65,738.50	0.30%				

Project	NHPP-009N(061)PM					AGENDA ITEM
Number:			Contract ID:	220074	107R	
Contractor :	CASWELL CONTRACTING, INC.			Job Piece No.:	17669(04)	10710
			Highway No.:	US-1	83	
Designer:	TETRA TECH	TETRA TECH			05 / WASHITA	
Description:		FACE, AND EROSION V Y. PROJECT LENGTH =			55 JUNCTION, EXT	END
Contract Amount:	\$22,127,352.53 Funds Available:			22,127,352.53	Funds Paid(%):	54%
Change Order	2	Original Time Used:		81%	Revised Time Used:	81%

Request approval of Change Order No. 2 for a supplemental agreement and an additional appropriation in the amount of \$65,738.50.

Engineering: This change provides payment for the portable longitudinal barrier, impact attenuator, and pavement marking removal pay items required to shift traffic prior to phase one of construction on the south end of the project due to there not being enough width to accomplish this work as planned.

NEW ITEMS			\$65,738. <u>5</u> 0
Const. Zone Impact Atten.	150.00 SD	\$30.99 /SD	\$4,648.50
Pavement Mrkng. Removal (Traf. Strp)	$18,\!000.00\mathrm{LF}$	\$0.33 /LF	\$5,940.00
Deliver Portable Longitudinal Barrier	2,500.00 LF	\$22.06 /LF	\$55,150.00

	CHANGE ORDER ACTIONS								
CHANGE ORDER NO.	(+) Overrun (-) Underrun Amount (S)	%	Appropriated Amount (\$)	%	Supplemental Agreement Amount(S)	%			
1	\$1,180,000.00	5.33%	\$1,180,000.00	5.33%	\$0.00	0.00%			
2	\$65,738.50	0.30%	\$65,738.50	0.30%	\$65,738.50	0.30%			
TOTAL	\$1,245,738.50	5.63%	\$1,245,738.50	5.63%	\$65,738.50	0.30%			

Project	STP-175C(090)SS				AGENDA ITEM		
Number:			Contract ID:	220210	107S		
Contractor :	CASWELL CONTRACT	ΓING, INC.	Job Piece No.:	24352(07)	1075		
			Highway No.:	SH-152			
Designer:	OKLA. DEPT. OF TRA	NSPORTATION		Div. / County.:	05 / WASHITA		
Description:	WIDEN, RESURFACE, AND BRIDGE SH-152: FROM 1.8 MILES EAST OF THE BECKHAM COUNTY LINE, EXTEND EAST NEAR DILL CITY. PROJECT LENGTH = 3.837 MILES						
Contract Amount:	\$5,063,656.04	Funds Available:	\$	5,063,656.04	Funds Paid(%):	40%	
Change Order	2	Original Time Used:		73%	Revised Time Used:	73%	

Request approval of Change Order No. 2 for an additional appropriation in the amount of \$90,336.24.

Site Requirement: This change provides payment for the estimated overrun of the solid slab sodding pay item required to provide adequate permanent erosion control on all disturbed areas of the project due to more area being disturbed than planned.

OVERRUN ITEM \$90,336.24

Solid Slab Sodding (Estimated) 40,692.00 SY \$2.22 /SY \$90,336.24

	CHANGE ORDER ACTIONS									
CHANGE ORDER NO.	DER (-) Underrun		Appropriated /o Amount (S)		Supplemental Agreement Amount(\$)	%				
1	\$0.00	0.00%	\$0.00	0.00%	\$0.00	0.00%				
2	\$90,336.24	1.78%	\$90,336.24	1.78%	\$0.00	0.00%				
TOTAL	\$90,336.24	1.78%	\$90,336.24	1.78%	\$0.00	0.00%				

Project	SBR-275C(076)SB					AGENDA ITEM	
Number:			Contract ID:	220357	107T		
Contractor :	K & R BUILDERS, INC		Job Piece No.:	34332(04)	1071		
			Highway No.:	SH-115			
Designer:	AGUIRRE & FIELDS, I	L.P.		Div. / County.:	05 / WASHITA		
Description:	BRIDGE REHABILITATION SH-115: OVER SPRING CREEK, 8.2 MILES SOUTH OF THE SH-152 JUNCTION NEAR MOUNTAINVIEW. PROJECT LENGTH = 0.167 MILE						
Contract Amount:	\$1,077,301.70	Funds Available:	\$1	1,082,301.70	Funds Paid(%):	85%	
Change Order	2	Original Time Used:		41%	Revised Time Used:	41%	

Request approval of Change Order No. 2 for an additional appropriation in the amount of \$135,000.00.

Site Requirement: This change provides payment for the early completion incentive earned by the contractor for achieving substantial completion on this project prior to the time allowed in the contract.

 NEW ITEM
 \$135,000.00

 Incentive for Early Completion
 1.00 LS
 \$135,000.00 /LS
 \$135,000.00

	CHANGE ORDER ACTIONS									
CHANGE ORDER NO.	(+) Overrun (-) Underrun Appropriated Amount (\$) Manual (\$)		Supplemental Agreement Amount(\$)		%					
1	\$5,000.00	0.46%	\$5,000.00	0.46%	\$5,000.00	0.46%				
2	\$135,000.00	12.53%	\$135,000.00	12.53%	\$0.00	0.00%				
TOTAL	\$140,000.00	13.00%	\$140,000.00	13.00%	\$5,000.00	0.46%				

Project	STP-CRRS(011)PM				AGENDA ITEM		
Number:			Contract ID:	220043	107U		
Contractor :	THE CUMMINS CONS	TRUCTION CO., INC.	Job Piece No.:	31766(04)	1070		
			Highway No.:	US-64			
Designer:	BKL, INC.			Div. / County.:	06 / WOODS		
Description:	RESURFACE (ASPHALT) US-64: FROM 3.0 MILES WEST OF THE SH-14 JUNCTION, EXTEND EAST NEAR ALVA. PROJECT LENGTH = 5.840 MILES						
Contract Amount:	\$1,701,277.50	\$1,701,277.50 Funds Available: \$			Funds Paid(%):	98%	
Change Order	5	Original Time Used:		17%	Revised Time Used:	15%	

Request approval of Change Order No. 5 for an additional appropriation in the amount of \$4,500.00.

Site Requirement: This change provides payment for the additional expense incurred by the contractor due to the increase of the asphalt binder price index as provided for in the contract.

 NEW ITEM
 \$4,500.00

 Asphalt Binder Price Adjustment
 1.00 LS
 \$4,500.00 /LS
 \$4,500.00

	CHANGE ORDER ACTIONS									
CHANGE ORDER NO.	(+) Overrun (-) Underrun Amount (\$)	%	Appropriated Amount (\$) %		Supplemental Agreement Amount(\$)	%				
1	\$67,716.42	3.98%	\$67,716.42	3.98%	\$0.00	0.00%				
2	\$35,000.00	2.06%	\$35,000.00	2.06%	\$0.00	0.00%				
3	\$0.00	0.00%	\$0.00	0.00%	\$0.00	0.00%				
4	-\$40,528.53	-2.38%	\$0.00	0.00%	\$0.00	0.00%				
5	\$4,500.00	0.26%	\$4,500.00	0.26%	\$0.00	0.00%				
TOTAL	\$66,687.89	3.92%	\$107,216.42	6.30%	\$0.00	0.00%				

Project	NHPP-017N(206)PM / N	NHPP-017N(256)PM			AGENDA ITEM		
Number:				Contract ID:	190379	107V	
Contractor :	THE CUMMINS CONS	TRUCTION CO., INC.	Job Piece No.:	17457(54)	107 4		
			Highway No.:	US-183 / US-270			
Designer:	GARVER ENGINEERIN	NG		Div. / County.:	06 / WOODWARD		
Description:	GRADE, DRAIN, SURFACE, AND BRIDGE US-183/US-270: FROM 1.6 MILES NORTHWEST OF THE US-60 JUNCTION, EXTEND NORTHWEST NEAR SEILING. PROJECT LENGTH = 4.360 MILES						
Contract Amount:	\$21,069,785.08	Funds Available:	\$2	21,871,277.59	Funds Paid(%):	99%	
Change Order	11	Original Time Used:		149%	Revised Time Used:	105%	

Request approval of Change Order No. 11 for a supplemental agreement and an additional appropriation in the amount of \$65,410.49.

Site Requirement: This change provides payment for the additional work required to install raised pavement medians to help enforce right-only turning movements at two commercial driveway exits due to safety concerns.

 NEW ITEMS
 \$65,410.49

 Construction Miscellaneous (Raised Pavement Medians)
 1.00 LS
 \$60,130.49 /LS
 \$60,130.49

 Mobilization (Additional)(Traffic Control)
 1.00 LS
 \$5,280.00 /LS
 \$5,280.00

CHANGE ORDER ACTIONS									
CHANGE ORDER NO.	(+) Overrun (-) Underrun Amount (\$)	(-) Underrun Appropriated		Supplemental Agreement Amount(\$)	%				
1	\$0.00	0.00%	\$0.00	0.00%	\$0.00	0.00%			
2	\$2,359.50	0.01%	\$2,359.50	0.01%	\$2,359.50	0.01%			
3	\$0.00	0.00%	\$0.00	0.00%	\$0.00	0.00%			
4	\$66,254.62	0.31%	\$66,254.62	0.31%	\$66,254.62	0.31%			
5	\$8,400.00	0.04%	\$8,400.00	0.04%	\$8,400.00	0.04%			
6	\$31,622.59	0.15%	\$31,622.59	0.15%	\$31,622.59	0.15%			
7	\$55,902.70	0.27%	\$55,902.70	0.27%	\$55,902.70	0.27%			
8	\$3,600.00	0.02%	\$3,600.00	0.02%	\$3,600.00	0.02%			
9	\$183,353.10	0.87%	\$183,353.10	0.87%	\$0.00	0.00%			
10	\$450,000.00	2.14%	\$450,000.00	2.14%	\$0.00	0.00%			
11	\$65,410.49	0.31%	\$65,410.49	0.31%	\$65,410.49	0.31%			
ГОТАL	\$866,903.00	4.11%	\$866,903.00	4.11%	\$233,549.90	1.11%			

STATEMENT OF OVERRUNS AND UNDERRUNS ON PROJECTS APPROVED BY THE CONSTRUCTION DIVISION FOR FINAL PAYMENT THE MONTH OF MAY, 2023

			Amount Paid	Overrun	Underrun	Percent Overrun	Explanation of Overrun or 10% or more Underrun
CIRB-115C(074)RB	COAL	\$3,854,509.82	\$4,069,843.51	\$215,333.69	\$0.00		Overrun fencing, erosion and traffic control, asphalt binder
21RB-113C(0/4)RB	COAL	\$3,834,309.82	\$4,009,643.31	\$215,555.09	\$0.00	3.3970	adjustment
CIRB-258D(071)(072)RB	OTTAWA	\$2,170,275.00	\$1,988,980.02	\$0.00	(\$181,294.98)	0.00%	
MC-267C(095)MD	SEMINOLE	\$535,598.19	\$576,296.25	\$40,698.06	\$0.00	7.60%	Asphalt binder adjustment and smoothness incentive
NHPP-013N(174)PM	ATOKA	\$19,290,546.42	\$20,652,666.75	\$1,362,120.33	\$0.00	7.06%	Paid incentive for early completion and smoothness incentive
NHPP-205N(086)PM	BECKHAM	\$4,729,142.31	\$4,967,155.36	\$238,013.05	\$0.00	5.03%	Overrun excavation, borrow, traffic control
NHPP-223N(021)SS	ELLIS	\$8,778,549.03	\$8,462,956.21	\$0.00	(\$315,592.82)	0.00%	
NHPP-248N(050)PM	MARSHALL	\$8,382,350.95	\$7,679,616.83	\$0.00	(\$702,734.12)	0.00%	
NHPP-250N(031)PM	MURRAY	\$3,978,815.92	\$3,863,769.14	\$0.00	(\$115,046.78)	0.00%	
NHPPI-3500-(133)PM	MCCLAIN	\$2,663,879.19	\$2,584,507.54	\$0.00	(\$79,371.65)	0.00%	
SAP-019N(153)ES	TULSA	\$222,872.05	\$215,884.05	\$0.00	(\$6,988.00)	0.00%	
SBR-240C(073)SB	LEFLORE	\$942,909.43	\$1,011,715.38	\$68,805.95	\$0.00	7.30%	Overrun paving, clearing and grubbing
SBR-272N(335)SB	TULSA	\$521,925.87	\$671,649.93	\$149,724.06	\$0.00		Overrun mortar
SSP-262F(077)PM	CLEVELAND	\$273,415.86	\$264,838.95	\$0.00	(\$8,576.91)	0.00%	
SSP-272F(306)SS	TULSA	\$1,576,746.37	\$1,406,096.64	\$0.00		0.00%	Underrun joint seal and repair
SSP-273N(057)PM	WAGONER	\$287,585.14	\$236,504.50	\$0.00	(\$51,080.64)		Underrrun traffic control
SSR-223C(024)(025)SR	ELLIS	\$3,587,514.08	\$3,933,968.46	\$346,454.38	V 7		Asphalt binder adjustment and smoothness incentive
SSR-254C(056)SR	OKFUSKEE	\$1,233,315.21	\$1,395,372.92	\$162,057.71			Asphalt binder adjustment
SSR-262B(069)(070)SR	PONTOTOC	\$3,523,731.71	\$3,454,559.67	\$0.00		0.00%	1 2
SSR-3500(131)SR	MURRAY	\$1,441,474.00	\$1,301,875.45	\$0.00	V 7	0.00%	
STP-106E(125)EH/TAP-206E(058)TP		\$1,680,564.68	\$1,861,742.26	\$181,177.58	· · · · · · · · · · · · · · · · · · ·		
		4 -, 0 - 0 - 0 - 0 - 0 - 0 - 0 - 0 - 0 -	*-,,	4.0.,.,.,.	*****		Paid negotiated settlement and overrun paving
STP-114C(111)SS	CLEVELAND	\$11,580,500.00	\$10,746,875.63	\$0.00	(\$833,624.37)	0.00%	
STP-204D(040)CI	BEAVER	\$765,096.88	\$778,943.29	\$13,846.41	\$0.00	1.81%	Overrrun piling
STP-208B(097)CI	CADDO	\$836,226.75	\$988,943.95	\$152,717.20			Overrun bridge items, paving, erosion and traffic control
STP-214B(104)AG	CLEVELAND	\$5,025,867.62	\$5,142,300.93	\$116,433.31	\$0.00		Overrrun paving, erosion control, curb and guttering
STP-230F(047)PM	HARPER	\$109,836.77	\$83,163.27	\$0.00			Underrun bridge waterproof seal
STP-230F(048)PM	HARPER	\$338,315.25	\$337,503.95	\$0.00			<u> </u>
STP-234B(058)3P	JEFFERSON	\$1,648,154.70	\$1,611,986.67	\$0.00		0.00%	
STP-250C(039)3P	MURRAY	\$401,157.00	\$366,429.60	\$0.00	(\$34,727.40)	0.00%	
STP-250D(028)CI	MURRAY	\$729,920.25	\$719,138.67	\$0.00	V 7	0.00%	
STP-252F(084)PM	KAY	\$443,933.90	\$298,157.65	\$0.00			Underrun bridge waterproof seal
STP-252F(096)PM	NOBLE	\$347,481.60	\$261,726.96	\$0.00			Underrun sealer crack preparation
STP-259B(064)PM	PAWNEE	\$1,200,000.00	\$1,347,383.84	\$147,383.84	V 1		Overrun borrow, paving and erosion control
STP-262C(046)3P	PONTOTOC	\$619,521.20	\$654,493.67	\$34,972.47			Asphalt binder adjustment and smoothness incentive
STP-269D(089)CI	STEPHENS	\$799,523.95	\$711,079.52	\$0.00			Underrun erosion control
STP-269F(095)PM	STEPHENS	\$61,906.66	\$58,327.71	\$0.00		0.00%	
STP-270F(047)3B	TEXAS	\$328,379.35	\$291,407.35	\$0.00			Underrun bridge deck repair and sealant, traffic control
TAP-250C(035)TP	MURRAY	\$544,774.40	\$527,872.35	\$0.00	V 7	0.00%	
TAP-255D(330)AG/SRS-255E(340)ST		\$1,406,442.04	\$1,473,096.51	\$66,654.47			
Grand Total		\$96,862,759.55	\$96,998,831.34	\$3,296,392.51	(\$3,160,320.72)		Overrun erosion control, concrete and traffic stripe

FOR PRESENTATION AT THE COMMISSION MEETING OF JULY 10, 2023

AGENDA ITEM NO. 108

SUBJECT: PROPOSED BID

COUNTY: OPENINGS STATEWIDE

This item consists of the final August 2023 bid opening for \$158,159,188, the tentative September 2023 bid opening for \$137,892,171, and the tentative October 2023 bid opening for \$154,822,593.

The Department recommends Commission approval of the final August 2023, tentative September 2023, and tentative October 2023 bid openings.

	PROJEC	ΓS ΑV	VARDED	Р	ROJECT	S AW	/ARDED	
LETTING MO	NTH		TOTAL	LETTING MO	HTMC	TOTAL		
MAY	2021	\$	121,810,134	MAY	2022	\$	70,083,891	
JUNE	2021	\$	69,249,343	JUNE	2022	\$	115,014,901	
JULY	2021	\$	97,392,613	JULY	2022	\$	175,682,771	
AUGUST	2021	\$	43,622,988	AUGUST	2022	\$	227,040,779	
SEPTEMBER	2021	\$	52,452,432	SEPTEMBER	2022	\$	279,553,047	
OCTOBER	2021	\$	100,904,729	OCTOBER	2022	\$	203,822,994	
NOVEMBER	2021	\$	115,159,093	NOVEMBER	2022	\$	82,714,369	
DECEMBER	2021	\$	-	DECEMBER	2022	\$	193,065,639	
JANUARY	2022	\$	105,912,002	JANUARY	2023	\$	70,369,376	
FEBRUARY	2022	\$	101,892,375	FEBRUARY	2023	\$	101,494,245	
MARCH	2022	\$	138,078,068	MARCH	2023	\$	162,985,989	
APRIL	2022	\$	75,343,267	APRIL	2023	\$	117,028,015	
TOTAL		\$	1,021,817,043	TOTAL		\$	1,798,856,015	

Attachment 108A

Oklahoma Department of Transportation Comptroller Division Summary of Proposed Bid Openings

August (Final) Agenda Item # 108

37 Projects totaling	\$ 158,159,187.92
0 over \$50M	\$ -
2 between \$10M and \$50M	\$ 52,696,855.24
7 between \$5M and \$10M	\$ 57.375.662.46

Authorized **	
\$	-
\$	-
\$	

Tied Projects:	
Call Order 349: JP 3108804 & 3108904	\$15,188,302.81
Call Order 190: JP 3120904 & 3508707	\$9,582,336.33
Call Order 170: JP 2630105, 2630106, 2630109 & 3632504	\$55,451,707.65
Call Order 115: JP 3481104 & 3481204	\$16,382,737.32

County	CD	JobPiece	Project ID	Work Code	Total	Federal	State	Other	Adv Con	Hwy	Description
TULSA	8	2630105	NHPPI -2440 (049) FP	PAVEMENT REHABILITATION	\$ 28,811,681.47	\$ -	\$ 23,049,345.18	\$ -	\$ 5,762,336.29	IS244	I-244: FROM I-44 NORTH 2 MI. TO US-75 AND REHAB BRIDGES OVER 48TH ST
TULSA	8	2630106	NHPPI -2440 (034) FP	PAVEMENT REHABILITATION	\$ 23,885,173.77	\$ -	\$ 19,108,139.02	\$ -	\$ 4,777,034.75	IS244	I-244: FROM US-75 SOUTH JCT. EXTEND NORTH 2.1 MI. TO ARKANSAS RIVER AND REHAB BRIDGE OVER 31ST. STREET
WAGONER	1	3120904	NHPP -013N (204) PM	BRIDGE & APPROACHES	\$ 9,609,487.49	\$ -	\$ 1,921,897.50	\$ -	\$ 7,687,589.99	US069	US-69: OVER UP R.R.(NB), .7 MI. & 1.5 MI. NORTH OF SH-51 JCT.
DEWEY	5	3337104	STP -222C (047) PM	BRIDGE & APPROACHES	\$ 9,421,127.44	\$ -	\$ 1,884,225.49	\$ -	\$ 7,536,901.95	US060	US-60: AT CAMP AND DEEP CREEKS LOCATED 5.9 MI AND 2.1 MI WEST OF US-183.
CHOCTAW	2	3481104	SSP -014N (120) FP	RESURFACE	\$ 8,727,416.00	\$ -	\$ 8,727,416.00	\$ -	\$ -	US271	US-271: BEGIN AT THE STATE LINE, EXTEND NORTH 7.0 MI
CANADIAN	4	3180704	NHPP -209N (090) FP	INTERSECT MODIF	\$ 8,310,770.18	\$ -	\$ 4,155,385.09	\$ -	\$ 4,155,385.09	US081	US-81: AT SH-66 JUNCTION IN EL RENO.
CREEK	8	3108804	STP -219B (116) PM	PAVEMENT REHABILITATION	\$ 8,087,453.43	\$ -	\$ 6,469,962.74	\$ -	\$ 1,617,490.69	SH048	SH-48: BEGIN AT SH-66 EAST JCT AND EXTEND NORTH 5.56 MILES
CREEK	8	3108904	STP -219B (102) PM	PAVEMENT REHABILITATION	\$ 8,012,683.03	\$ -	\$ 1,602,536.61	\$ -	\$ 6,410,146.42	SH048	SH-48: BEGIN 5.56 MILES NORTH OF SH-66 EAST JCT AND EXTEND NORTH 5.35 MI
NOBLE	4	3515404	STP -252F (088) PM	SIGNING	\$ 5,206,724.89	\$ -	\$ 1,041,344.98	\$ -	\$ 4,165,379.91		DISTRICT 4: DISTRICT WIDE SIGNAGE

September (Tentative) Agenda Item # 108

38 Projects totaling	\$ 137,892,170.52
0 over \$50M	\$ -
4 between \$10M and \$50M	\$ 64,453,308.43
5 between \$5M and \$10M	\$ 38,233,038.26

٩ut	horized **
\$	-
\$	11,540,997.26
\$	-

County	CD JobPiece Project ID	Work Code	Total	Federal	State	Other	Adv Con	Hwy	Description
CADDO	7 2441804 STP -208C (119) PM	GRADE, DRAIN & SURFACE	\$ 23,007,300.00	\$ 18,405,840.00	\$ 4,601,460.00	\$ -	\$ -	SH008	SH-8: FROM APPROX. 8.0 MIS S. OF US-62 IN ANADARKO, EXT N. 5.0 MIS
LOGAN	4 3044707 STP -242C (103) PM	WIDEN, RESURFACE & BRIDGE	\$ 17,000,000.00	\$ 8,500,000.00	\$ 8,500,000.00	\$ -	\$ -	SH051	SH-51: FROM THE KINGFISHER COUNTY LINE, EAST 5.0 MILES TO THE SH-74 JUNCTION.
ROGER MILLS**	5 1009404 STP -065B (157) PM	WIDEN, RESURFACE & BRIDGE	\$ 13,946,008.43	\$ 11,540,997.26	\$ 2,405,011.17	\$ -	\$ -	US283	US-283: BEGIN 8.0 MI NORTH OF THE BECKHAM C/L NORTH TO SH-47, IN CHEYENNE
HARPER	6 3039904 STP -230C (036) PM	WIDEN, RESURFACE & BRIDGE	\$ 10,500,000.00	\$ 8,400,000.00	\$ 2,100,000.00	\$ -	\$ -	US183	US-183: BEGIN 8.6 MILES N OF THE WOODWARD C/L, EXTEND NORTH 4.3 MILES
ROGERS	8 3109204 STP -266C (125) PM	WIDEN & RESURFACE	\$ 9,768,520.00	\$ 4,925,460.00	\$ 4,843,060.00	\$ -	\$ -	SH066	SH-66: BEGIN 5.25 MI SW OF CRAIG CL AND EXTEND NE 5.25 MI
CHEROKEE	1 2896904 STP -211C (069) PM	BANK PROTECTION	\$ 8,793,053.26	\$ 7,034,442.61	\$ 1,758,610.65	\$ -	\$ -	SH010	SH-10: APPROX. 12.4 MI NE. OF JCT SH-51. (ILLINOIS RIVER)
OSAGE	8 2426704 STP -257C (093) PM	WIDEN, RESURFACE & BRIDGE	\$ 7,838,300.00	\$ 6,270,640.00	\$ 1,567,660.00	\$ -	\$ -	SH020	SH-20: FROM 4.06 MLES WEST OF THE TULSA C/L, EAST 2.4 MILES
TULSA	8 3513504 SSP -2440 (050) FP	BRIDGE REHABILITATION	\$ 6,000,000.00	\$ -	\$ 6,000,000.00	\$ -	\$ -	IS244	I-244: OVER I-444 & BNSF RR (EB)
									SH-115: AT TWO TRIBS OF SADDLE MTN CRK AND ONE OVER SADDLE MTN CRK, LOCATED 1.8, 2.0, & 2.2 MILES NW OF THE
KIOWA	5 2951804 STP -238C (087) PM	BRIDGE & APPROACHES	\$ 5,833,165.00	\$ 4,666,532.00	\$ 1,166,633.00	\$ -	\$ -	SH115	COMANCHE C/L.

October (Tentative) Agenda Item # 108

39 Projects totaling	\$ 154,822,592.33
0 over \$50M	\$ -
5 between \$10M and \$50M	\$ 74,500,000.00
4 between \$5M and \$10M	\$ 25,275,593.87

Authorized **	
\$	-
\$	-
\$	-

County	CD	JobPiece	Project ID	Work Code	Total	Federal	State	Other	Adv Con	Hwy	Description
CLEVELAND	3	3302504	STP -214B (138) PM	GRADE, DRAIN, BRIDGE & SURFACE	\$ 20,000,000.00	\$ 15,000,000.00	\$ 5,000,000.00	\$ -	\$ -	SH037	SH-37:BEG .19 MI EAST OF I-35 (BROADWAY AVE) EAST25 MILES (GOLDEN LEAF)
POTTAWATOMIE	3	3225504	SSP -263B (069) PM	GRADE, DRAIN & SURFACE	\$ 15,000,000.00	\$ -	\$ 15,000,000.00	\$	\$ -	IS244	KICKAPOO STREET (US-270B) FROM KICKAPOO SPUR SOUTH 1.6 MILES TO SH-18
LINCOLN	3	2418012	STP -241B (096) PM	WIDEN, RESURFACE & BRIDGE	\$ 13,500,000.00	\$ 6,250,000.00	\$ 6,250,000.00	\$ 1,000,000.00	\$ -	SH152	US-177: FROM 12.9 MILES NORTH OF SH-66 AT THE JUNCTION OF SH-105, NORTH
CANADIAN	4	2790104	STP -209C (095) PM	GRADE, DRAIN & SURFACE	\$ 13,000,000.00	\$ 6,500,000.00	\$ 6,500,000.00	\$ -	\$ -	SH152	SH-152: FROM US-81 IN UNION CITY, EXTEND EAST 5.0 MI. TO BANNER RD.
CANADIAN	4	2790109	STP -209C (096) PM	GRADE, DRAIN & SURFACE	\$ 13,000,000.00	\$ 6,500,000.00	\$ 6,500,000.00	\$ -	\$ -	US177	SH-152: FROM BANNER RD. EAST, EXTEND 5.0 MI. TO CEMETERY RD. IN MUSTANG.
DEWEY	5	3337104	STP -222C (047) PM	BRIDGE & APPROACHES	\$ 9,421,127.44	\$ -	\$ 1,884,225.49	\$	\$ 7,536,901.95	US075	US-60: AT CAMP AND DEEP CREEKS LOCATED 5.9 MI AND 2.1 MI WEST OF
WOODWARD	6	2846004	CIRB -277C (053) RB	GRADE, DRAIN & SURFACE	\$ 7,966,214.00	\$ -	\$ -	\$ 7,966,214.00	\$ -		CO RD ON EW-51, BEGIN AT SH-34 AND EXTEND 5.0 MILES WEST
TULSA	8	3036704	NHPPI -2440- (051) PM	BRIDGE REHABILITATION	\$ 7.888.252.43	\$ 6,895,145.63	\$ 993,106,80	\$ -	\$ -	SH099	I-244:2ND STREET OVER I-244 & BNSF RR. 5.1 MILES NORTH I-44

OKLAHOMA DEPARTMENT OF TRANSPORTATION FINAL AUGUST 2023 BID OPENING

Tot	Other	State	Federal	Adv_Con	MILES	CD Highway	JobPiece
4,281,408.	0.00	856,281.65	0.00	3,425,126.61	0.100	2 SH078	9622 (04)
	3,425,126.61 0.00 856,281.65 0.00 NORTH OF TEXAS STATE LINE 466,332.33 0.00 116,583.08 0.00 INTENNACE (JOINT SEAL/REPAIR) YY 4,155,385.09 0.00 4,155,385.09 0.00 ENO. 629,803.00 0.00 530,000.00 0.00 5 MI NORTH OF SH-82 JCT. 0.00 0.00 8,727,416.00 0.00 EXTEND NORTH 7.0 MI 0.00 0.00 4,160,300.00 0.00 ATE LINE, EXTEND NORTH 2.13 MI 4,987,130.40 0.00 0.00 0.00 MEXICO S/L, EXTEND SOUTH AND EAST 18 MILES 0.00 521,498.00 0.00 0.00 ECONNECT TECUMSEH TO ROBINSON IN NORMAN 0.00 618,809.00 0.00 0.00 PTION UPGRADES . 100% STEG UZA FUNDED 1,617,490.69 0.00 6,469,962.74 0.00 ND EXTEND NORTH 5.56 MILES 6,410,146.42 0.00 1,602,536.61 0.00		BRIDGE & APPROAG SH-78: OVER BROW	BRYAN			
					(118) PM	STP -207C	
	0.00	116,583.08	0.00	466,332.33	0.890	2 US070	 36278 (04)
			FDATR)	NTENNACE (JOINT SEAL/R		JOINT SEAL/REPA	BRYAN
			,	•	ONS IN BRYAN COUNT		
8,310,770.	0.00	4,155,385.09	0.00	4,155,385.09	0.500	4 US081	31807 (04)
				NO.	JUNCTION IN EL RE	INTERSECT MODIF US-81: AT SH-66	CANADIAN
					(090) FP	NHPP -209N	
2,076,469.	1,446,666.48		0.00	629,803.00	0.030	1 COBRGE	 27722 (04)
	(A)					BRIDGE & APPROAG	
			HLEQUAH	TH & 5.5 MI WEST OF TA	LAB) CN 179	NS445 OVER MAYNA (AKA CARTER'S SI STP -111C	CHEROKEE
	0.00	530.000.00	0.00		0.200	1 US062	
550,000.	3.00	220,000.00			TATION	BRIDGE REHABILIT	
			т.	5 MI NORTH OF SH-82 JC	S BRANCH CREEK, 2.	US-62: OVER ROSS	CHEROKEE
					(073) SB	SBR211N	- — — —
8,727,416.	0.00	8,727,416.00	0.00	0.00	7.000	2 US271	34811(04)
				EXTEND NORTH 7.0 MI	T THE STATE LINE,	RESURFACE US-271: BEGIN A	CHOCTAW
			. — — — — .		(120) <u>FP</u>	SSP	
4,160,300.	0.00	4,160,300.00	0.00	0.00	2.130	2 US271	34812(04)
			2.13 MI	TE LINE, EXTEND NORTH	.0 MI NORTH OF STA	RESURFACE US-271: BEGIN 7	CHOCTAW
				,			
							- — — —
4,987,130.	0.00	0.00	0.00	*,501,13U.4U	18.000	6 SH325 RESURFACE	35152 (04)
		ES	H AND EAST 18 MIL	EXICO S/L, EXTEND SOUT	0 MI EAST OF NEW M	SH-325: BEGIN 10	CIMARRON
					(035) 3P	STP -213C	
521,498.	0.00	0.00	521,498.00	0.00	0.000	3 CT ST	36151 (04)
			BINSON IN NORMAN	CONNECT TECUMSEH TO RO	BG UZA FUNDED.	TRAFFIC SIGNALS 36TH AVE NW: TRA 100% SAFETY STR STPG -214B	CLEVELAND
618,809.	0.00	0.00	618,809.00	0.00		3 CT ST	36407 (04)
			TBG UZA FUNDED	TION UPGRADES . 100% S	ENT	SAFETY IMPROVEME	CLEVELAND
					(147) AG	STPG -214F	
8,087,453.	0.00	6,469,962.74	0.00	1,617,490.69	5.560	8 SH048 PAVEMENT REHABII	31088 (04)
			LES	D EXTEND NORTH 5.56 MI			CREEK
					(116) PM	STP -219B	
8,012,683.	0.00	1,602,536.61	0.00	6,410,146.42		8 SH048	 31089(04)
,					LITATION	PAVEMENT REHABII	
			END NORTH 5.35 MI	SH-66 EAST JCT AND EXT	56 MILES NORTH OF	SH-48: BEGIN 5.5	CREEK
					(102) <u>PM</u>	STP -219B	
9,421,127.	0.00	1,884,225.49	0.00	7,536,901.95		5 US060	33371 (04)
			I WEST OF	CATED 5.9 MI AND 2.1 M		US-60: AT CAMP AUS-183.	DEWEY
					(047) PM	STP -222C	
			- — — — -		~~ — == —		
663,150.	0.00		0.00	0.00	0.200	1 SH082 BRIDGE REHABILI	35085 (04)

17:47.09		FINAL AUGUST 2	023 BID OPENING		JBP_	_LETTEMP_BID.rpt
JobPiece	CD Highway MILES	Adv Con	Federal	State	Other	Total
34974 (04)	3 COBRGE 0.300	1,007,404.00	0.00	0.00	251,953.25	1,259,357.25
JOHNSTON	BRIDGE & APPROACHES	WADE CREEK ON HARRIC DAN	CH DOND ADDDON		(A)	
JOHNSTON	BRIDGE AND APPROACHES OVER DELA 4.54 MI EAST OF SH-377, CONNERV		CH ROAD APPROX.			
	STP -235D (072) CI					
29978 (04)	2 CO RD 1.000	0.00	0.00	0.00	1,300,000.00 (A)	1,300,000.00
LATIMER	GRADE, DRAIN & SURFACE GR., DR. & SURF NS-432 BEG @ US	-270 2.2 MIS W. OF WILBU	RTON & EXT S. 1.0) MI	ν/	
	•					
34115 (04)	2 ENHAN 0.000 PEDESTRIAN / BIKE IMPROVEMENTS	0.00	180,767.94	0.00	45,191.98 (B)	225,959.92
LATIMER	CITY OF WILBURTON: SIDEWALKS ON	BLAIR ST. FROM NW 2ND S	T. TO NE 4TH ST.			
	TAP -239D (043) TP					
24291 (04)	- — — — — — — -		0.00	500,000.00	0.00	500,000.00
34281 (04)	2 US271 0.400 BRIDGE REHABILITATION	0.00	0.00	500,000.00	0.00	300,000.00
LEFLORE	US-271 OVER POTEAU RIVER, 10.36	MI E OF JCT US-59				
	SBR -240N (113) SB					
	4 ENHAN 0.000		0.00	0.00	409,149.68	1,087,555.68
,_,,	PEDESTRIAN / BIKE IMPROVEMENTS	,			(B)	_,,,,,,,,,,,,,,,,,,,,,,,,,,,,,,,,,,,,,,
LOGAN	GUTHRIE: DOWNTOWN STREETSCAPE					
	TAP -242F (110) TP					
 35257 (04)	1 0.000		0.00	3,200,000.00	0.00	3,200,000.00
	SAFETY IMPROVEMENT					
MUSKOGEE	MKARNS: MOORING MODERNIZATION A	T GRAND RIVER				
	SSP -251E (158) PM					
31023 (05)	4 0.000	1,501,883.90	0.00	375,470.97	0.00	1,877,354.87
	BRIDGE REHABILITATION					
NOBLE	DISTRICT WIDE: BRIDGE APPROACH	REHABILITATION				
35154 (04)	4 0.000	4,165,379.91	0.00	1,041,344.98	0.00	5,206,724.89
NOBLE	SIGNING DISTRICT 4: DISTRICT WIDE SIGNA	.GE				
- — — –	STP -252F (088) PM					
28816(04)	4 ENHAN 0.000	502,008.00	0.00	0.00	285,297.33 (B)	787,305.33
OKLAHOMA	ENHANCEMENT OKLAHOMA CITY EXPANDING CONNECT	IVITY DOWNTOWN				
	OPD 1559 (010) BY					
	STP155E(918) EH					
28262 (05)	8 SH011 0.020 BRIDGE REHABILITATION	1,438,902.80	0.00	359,725.70	0.00	1,798,628.50
OSAGE	SH-11: OVER RED EAGLE BRANCH CR	EEK, 9.2 MILES EAST OF J	CT. SH-99			
	STP -257B (081) PM					
 34119(04)	2 ENHAN 0.270		0.00		15,506.00	162 148 07
34119(04)	PEDESTRIAN / BIKE IMPROVEMENTS	140,042.07	0.00	0.00	(B)	102,140.07
PITTSBURG	TOWN OF KREBS: SIDEWALKS ALONG	ELECTRIC AVE. FROM GARFI	ELD AVE. TO			
	DEERINWATER PARK TRAIL TAP -261B (121) TP					
 35594 (04)	2 US069 1.000		0.00	4,700,000.00	0.00	4,700,000.00
33334 (04)	PAVEMENT REHABILITATION			-,,		-, ,
PITTSBURG	US-69: FROM APPROX 1.0 MI NORTH	OF JCT US-69B, EXTEND N	ORTH APPROX 1.0 M	4I		
	SSP -013N (216) PM					
34302 (04)	8 SH266 0.300	0.00	0.00	1,000,000.00	0.00	1,000,000.00
	BRIDGE REHABILITATION					
ROGERS	SH-266 OVER VERDIGRIS RIVER 5.6	MI E TULSA C/L				
	SBR -266C (115) SB					
 29781 (04)	1 SH101 0.380	3,052,405.18	0.00	763,101.30	0.00	3,815,506.48
	BRIDGE & APPROACHES	 				
SEQUOYAH	SH-101: OVER POLECAT CREEK, 3.1	1 MILES EAST OF SH-64B J	CT.			
	STP -268C (088) PM					

-268C (088)

PM

OKLAHOMA DEPARTMENT OF TRANSPORTATION FINAL AUGUST 2023 BID OPENING

Page 3 of 3
JBP_LETTEMP_BID.rpt

JobPiece	CD Highwa	ay MILES	Adv_Con	Federal	State	Other	Total
26301(05)	F 8 IS244 PAVEMENT REH		5,762,336.29	0.00	23,049,345.18	0.00	28,811,681.47
TULSA			US-75 AND REHAB BRIDGES	OVER 48TH ST			
		40 (049) FP 2.100	4,777,034.75		19,108,139.02		23,885,173.77
TULSA	AND REHAB B		KTEND NORTH 2.1 MI. TO ARK	ANSAS RIVER			
26301(09)	8 IS244 BRIDGE REHAB	2.000 ILITATION	3,323,348.13	0.00	830,837.03	0.00	4,154,185.16
TULSA	I-244: AT 31 STREET UNDER		PROX. 2.7 MILES NORTH OF I NORTH OF I-44 JCT.	-44 JCT. & AT 4	8тн		
30318 (12)	8 BRIDGE PAINT	0.000 ING	0.00	0.00	500,000.00	0.00	500,000.00
TULSA		RIDGE PAINT (MULTII	PLE LOCATIONS)				
36325 (04)		2F (383) PM 0.100	1,319,869.60		329,967.40		1,649,837.00
TULSA	·	ISUAL & SOUND WALLS . 2 MILES NORTH OF	S THE I-244/I-44 JCT.				
	NHPPI -24	40- (046) PM					
31209(04)	F 1 US069 BRIDGE & APP	1.200 ROACHES	7,687,589.99	0.00	1,921,897.50	0.00	9,609,487.49
WAGONER			& 1.5 MI. NORTH OF SH-51	JCT.			
35087 (07)		3N (204) PM 0.050			150,000.00	0.00	150,000.00
WAGONER	BRIDGE REHAB US-69: OVER	ILITATION U.P. R.R., 1.5 MI 1	NORTH SH-51 JCT				
	SBR01	3N (215) SB					
36269 (04)	1 US064 JOINT SEAL/R	0.400 EPAIR	549,911.04	0.00	137,477.76	0.00	687,388.80
WAGONER			MAINTENANCE (JOINT SEAL/RE	PAIR)			
33516(04)		3F (100) 3B 0.060	647,810.09			161,952.52	809,762.61
WASHITA	BRIDGE & APP CO BR OVER U (N207 & E116 STP -27	NNAMED CR ON NS-207	7, 7 MI W & 1.6 MI S OF BU	RNS FLAT		(A)	

65,789,248.24

1,321,074.94 87,133,147.50 3,915,717.24 158,159,187.92

OTHER FUNDING CATEGORIES:

37 PROJECTS

(A) CO. IMPROVE. ROAD & BRIDGE

GRAND-TOTALS

(B) LOCAL /CITY MATCHING FUNDS

PREPARED BY PROGRAMS DIVISION

		TENTATIVE SEPTEM	MBER 2023 BID OPENI	ING	3BE.	_LETTEMP_BID.rp
JobPiece	CD Highway MILES	Adv_Con	Federal		Other	Tota
34121 (04) ATOKA	2 ENHAN 0.170 PEDESTRIAN / BIKE IMPROVEMENTS TOWN OF STRINGTOWN: SIDEWALKS ALONG	0.00 G TIGER ST FROM HIGH	52,200.00	0.00	13,050.00 (B)	65,250.0
	BOND STREET TAP -203D (080) TP					
29526(11)	5 ISO40 0.200	0.00	872,000.00	218,000.00	0.00	1,090,000.0
BECKHAM	BRIDGE PAINTING I-40: AT THE NORTH FORK OF THE RED LOCATED 2.0 MI NE OF THE US-283 JO NHPPI -4000- (185) FP					
24418 (04)	7 SH008 5.000 GRADE, DRAIN & SURFACE		18,405,840.00	4,601,460.00	0.00	23,007,300.0
CADDO	SH-8: FROM APPROX. 8.0 MIS S. OF US STP -208C (119) PM	5-62 IN ANADARRO, E2	XI N. 5.0 MIS			
33749 (04)	4 US270 0.200 BRIDGE REHABILITATION	0.00	0.00	1,200,000.00	0.00	1,200,000.0
CANADIAN	US-270: OVER 6 MILE CREEK, 13.2 MII	LES EAST OF CANADIAN	N C/L			
	SBR					
34752 (04)	4 SH066 0.500 INTERSECT MODIF	0.00	467,539.20	0.00	0.00	467,539.2
CANADIAN	SH-66: INTERSECTION MODIFICATION [A	AT BANNER ROAD]				
 36491 (04)	HSIPG -209C (097) TR		880,000.00			
CANADIAN	JOINT SEAL/REPAIR DISTRICT 4 BRIDGE PREVENTATIVE MAIN					
	STP -209F (105) 3B					
28969(04)	1 SH010 0.310 BANK PROTECTION	0.00	7,034,442.61	1,758,610.65	0.00	8,793,053.2
CHEROKEE	SH-10: APPROX. 12.4 MI NE. OF JCT S	SH-51. (ILLINOIS RIV	/ER)			
36458 (04)	7 — 211C (069) — PM — — — — — — — — — — — — — — — — —	0.00	560,000.00	140,000.00		700,000.0
COMANCHE	JOINT SEAL/REPAIR 2023 DISTRICT 7 PREVENTATIVE MAINTE	ENANCE				
	STP					
29681 (04) CRAIG	8 US069 0.100 BRIDGE & APPROACHES US-69: OVER BILLINGSLIE CREEK, 4.6		1,496,924.90 MAYES C/L	374,231.23	0.00	1,871,156.1
	NHPP -013N (230) PM					
31956(04)	8 US069 0.200 BRIDGE REHABILITATION	0.00	1,056,608.00	264,152.00	0.00	1,320,760.0
CRAIG	US-69: OVER WHITE OAK CREEK, 5.6 M	NORTH OF MAYES C/	L			
	NHPP -013N (197) PM					
33826(04) CREEK	8 SH097 3.210 SAFETY IMPROVEMENT SH-97: FROM 91ST STREET TO 51ST STR			723,760.00	0.00	3,501,080.0
	NHPP -219N (094) PM					
36501 (04)	3 0.000	0.00	320,000.00	80,000.00	0.00	400,000.0
GARVIN	BRIDGE PAINTING DISTRICT 3 PREVENTIVE MAINTENANCE: NBI 17901, 17900, 17926, 17925, 179 STP -NBIP (545) 3B					
36502 (04)	3 0.000	0.00	480,000.00	120,000.00	0.00	600,000.0
GARVIN	JOINT SEAL/REPAIR DISTRICT 3 BRIDGE PREVENTIVE MAINTE LOCATIONS TBD STP -225F (118) 3B	ENANCE: JOINT / SEA	L REPAIR			

-227C (066)

OKLAHOMA D	EPARTMENT	OF TR	ANSP	ORTATION
TENTATIVE	SEPTEMBER	2023	BID	OPENING

	CD Highway	MILES	Adv_Con	Federal	State	Other	Tota
0399(04)	6 US183	4.300	0.00	8,400,000.00	2,100,000.00	0.00	10,500,000.00
IARPER	WIDEN, RESURFAC		THE WOODWARD C/L, EXTEND	NOPTH 4 3 MILES			
ARFER	US-103. BEGIN C	O.O MILES N OF	THE WOODWARD C/E, EXTEND	NORTH 4.5 MILES			
3742 (04)	5 SH006	0.200	0.00	2,845,888.00	711,472.00	0.00	3,557,360.0
ACKSON	BRIDGE & APPROA SH-6: AT GYPSUM		D 1.1 MILE NE OF THE SH-3	4 JCT.			
		(050)					
	- — — — —		_ — — — — — —				
9518 (04)	5 SH115 BRIDGE & APPROA	0.500 ACHES	0.00	4,666,532.00	1,166,633.00	0.00	5,833,165.0
AWOI			LE MTN CRK AND ONE OVER S.				
		ED 1.8, 2.0, (087) PM	& 2.2 MILES NW OF THE COM	ANCHE C/L.			
9521 (04)	5 SH049	0.200	0.00	718,552.00	179,638.00	0.00	898,190.0
, ,	GRADE, DRAIN &			·			·
AWOIX	SH-49: AT AN UN	INAMED CREEK L	OCATED 1.2 EAST OF THE SH	-54 JCT.			
	STP -238C	(085) PM	<u> </u>				
4997 (04)	2 US059	0.200	0.00	0.00	989,000.00	0.00	989,000.00
PPT ODP	BRIDGE REHABILI		INDED A O MT MODELL TOT	mc_270			
EFLORE	US-39 UVER RR,	N KAILKOAD ST	UNDER, 4.9 MI NORTH JCT	US-21U			
	SBR						
0447 (07)	4 SH051	5.000	0.00	8,500,000.00	8,500,000.00	0.00	17,000,000.0
OGAN	WIDEN, RESURFAC SH-51: FROM THE		OUNTY LINE, EAST 5.0 MILE	S			
	TO THE SH-74 J	UNCTION.					
	_ — — — —	(103) PM	_ — — — — — —				
5747 (04)	4 ISO35 BRIDGE REHABILI	0.200	0.00	0.00	3,000,000.00	0.00	3,000,000.0
OGAN			D (TRIPLETT ROAD) NB & SB				
	SBR -3500	(163) SB					
 2708 (04)	- 	0.000	0.00		500,000.00	0.00	500,000.00
2,00(01)	ENVIRONMENTAL M				,		550,550
LOVE	I-35: AT THE RE	ST AREA ON I-	35 FOR MITIGATION OF JP 2	7977 (04)			
	SSP -3500	(102) PM	<u>. </u>				
5088 (04)	1 IS040	0.200	0.00	0.00	700,000.00	0.00	700,000.00
	BRIDGE REHABILI		73.0T 07 79 60 70T 33T				
CINTOSH			EAST OF US-69 JCT, AND -69, 4.8 MI SOUTH OF I-40	JCT			
	SBR	(163) SB					
5155 (05)	4	0.000	0.00	1,200,000.00	300,000.00	0.00	1,500,000.00
IOBLE	BRIDGE WATER PF DISTRICT 4: DIS		T.ANE				
÷							
	STP -252F	(095) PM					
						0 00	2,123,230.00
 36494 (04)	4 US064		0.00	0.00	2,123,230.00	0.00	
	INDUSTRIAL ACCE	ess	0.00 ST IN PERRY, EXT EAST 0.			0.00	
	INDUSTRIAL ACCE US-64 FROM 650' INTO TORO INDUS	SS WEST OF 25TH STRIES, W/B LA	ST IN PERRY, EXT EAST 0. NES DRIVEWAY APRON IMPRVM	74 MI. ADD E/B LANI	2	0.00	
36494 (04) NOBLE	INDUSTRIAL ACCE US-64 FROM 650' INTO TORO INDUS SSP -252N	ESS WEST OF 25TH STRIES, W/B LA (104) PM	ST IN PERRY, EXT EAST 0. NES DRIVEWAY APRON IMPRVM	74 MI. ADD E/B LANN T (OCEANSIDE PROJEC	E ET)		
IOBLE	INDUSTRIAL ACCE US-64 FROM 650' INTO TORO INDUS SSP -252N	SS WEST OF 25TH STRIES, W/B LA (104) PM 0.350	ST IN PERRY, EXT EAST 0. NES DRIVEWAY APRON IMPRVM	74 MI. ADD E/B LANN T (OCEANSIDE PROJEC	2		
GOBLE	INDUSTRIAL ACCE US-64 FROM 650' INTO TORO INDUS SSP -252N 4 IS235 BRIDGE REHABILI	WEST OF 25TH STRIES, W/B LA (104) PM 0.350 TATION	ST IN PERRY, EXT EAST 0. NES DRIVEWAY APRON IMPRVM	74 MI. ADD E/B LANI T (OCEANSIDE PROJEC 	ET) 		2,864,910.00
GOBLE	INDUSTRIAL ACCE US-64 FROM 650' INTO TORO INDUS SSP -252N 4 IS235 BRIDGE REHABILI I-235: NB & SE	WEST OF 25TH STRIES, W/B LA (104) PM 0.350 TATION	ST IN PERRY, EXT EAST 0. NES DRIVEWAY APRON IMPRVM 0.00 N AVE, RENO AVE & RR, 0.2	74 MI. ADD E/B LANI T (OCEANSIDE PROJEC 	ET) 		2,864,910.00
MOBLE	INDUSTRIAL ACCE US-64 FROM 650' INTO TORO INDUS SSP -252N 4 IS235 BRIDGE REHABILI I-235: NB & SE	ESS WEST OF 25TH STRIES, W/B LA (104) PM 0.350 STATION 8 OVER SHERIDA (015) PM	ST IN PERRY, EXT EAST 0. NES DRIVEWAY APRON IMPRVM 0.00 N AVE, RENO AVE & RR, 0.2	74 MI. ADD E/B LANI T (OCEANSIDE PROJEC 0.00 MILE N OF JCT I-4	ET) 		
00BLE	INDUSTRIAL ACCE US-64 FROM 650' INTO TORO INDUS SSP -252N 4 IS235 BRIDGE REHABILI I-235: NB & SE SSP -2350 1 US062 A.D.A. PROJECTS	2SS WEST OF 25TH ETRIES, W/B LA (104) PM 0.350 ETATION 3 OVER SHERIDA (015) PM 0.400 5 FOR COMPLIAN	ST IN PERRY, EXT EAST 0. NES DRIVEWAY APRON IMPRVM 0.00 N AVE, RENO AVE & RR, 0.2	74 MI. ADD E/B LANI T (OCEANSIDE PROJEC 0.00 MILE N OF JCT I-4	E CT)	0.00	
00BLE	INDUSTRIAL ACCE US-64 FROM 650' INTO TORO INDUS SSP -252N 4 IS235 BRIDGE REHABILI I-235: NB & SE SSP -2350 1 US062 A.D.A. PROJECTS	2SS WEST OF 25TH ETRIES, W/B LA (104) PM 0.350 ETATION 3 OVER SHERIDA (015) PM 0.400 5 FOR COMPLIAN	ST IN PERRY, EXT EAST 0. NES DRIVEWAY APRON IMPRVM 0.00 N AVE, RENO AVE & RR, 0.2	74 MI. ADD E/B LANI T (OCEANSIDE PROJEC 0.00 MILE N OF JCT I-4	E CT)	0.00	
	INDUSTRIAL ACCE US-64 FROM 650' INTO TORO INDUS SSP	2SS WEST OF 25TH ETRIES, W/B LA (104) PM 0.350 ETATION 3 OVER SHERIDA (015) PM 0.400 5 FOR COMPLIAN	ST IN PERRY, EXT EAST 0. NES DRIVEWAY APRON IMPRVM 0.00 N AVE, RENO AVE & RR, 0.2 0.00 CE ST 0.4 MI TO THE SCHOOL	74 MI. ADD E/B LANI T (OCEANSIDE PROJEC 0.00 MILE N OF JCT I-4	E CT)	0.00	2,864,910.00
NOBLE	INDUSTRIAL ACCE US-64 FROM 650' INTO TORO INDUS SSP	2SS WEST OF 25TH ETRIES, W/B LA (104) PM 0.350 TATION 3 OVER SHERIDA (015) PM 0.400 S FOR COMPLIAN 52, EXTEND EA	ST IN PERRY, EXT EAST 0. NES DRIVEWAY APRON IMPRVM 0.00 N AVE, RENO AVE & RR, 0.2 0.00 CE ST 0.4 MI TO THE SCHOOL	74 MI. ADD E/B LANI T (OCEANSIDE PROJEC 0.00 MILE N OF JCT I-4	2,864,910.00 10 0.00	0.00	
34744 (04) OKLAHOMA 34390 (04) OKMULGEE	INDUSTRIAL ACCE US-64 FROM 650' INTO TORO INDUS SSP	ESS WEST OF 25TH STRIES, W/B LA (104) PM 0.350 STATION SOVER SHERIDA (015) PM 0.400 S FOR COMPLIAN -52, EXTEND EA (065) AD 2.400 E & BRIDGE	ST IN PERRY, EXT EAST 0. NES DRIVEWAY APRON IMPRVM 0.00 N AVE, RENO AVE & RR, 0.2 0.00 CE ST 0.4 MI TO THE SCHOOL	74 MI. ADD E/B LANI T (OCEANSIDE PROJEC	2,864,910.00 10 0.00	0.00	535,200.00

-257C (093)

___ PM

OKLAHOMA DEPARTMENT OF TRANSPORTATION TENTATIVE SEPTEMBER 2023 BID OPENING

Page 3 of 3 JBP_LETTEMP_BID.rpt

JobPiece	CD Highway	MILES	Adv Con	Federal	State	Other	Total
35002 (04)	3 COBRGE	0.500	0.00	315,000.00	0.00	350,000.00 (A)	665,000.00
DOTTAWATOMTE	BRIDGE & APPROA		D (EW 1370) OVER WO	TE CDEEK ADDDOYTMA	PRT.V		
FOITAWATOMIE		MI W OF TROUSDALE.		DE CREEK AFFROXIMA.	IEDI		
	STP -263D						
10094 (04)	5 US283	5.440	0.00	11,540,997.26	2,405,011.17	0.00	13,946,008.43
	WIDEN, RESURFAC	E & BRIDGE					
ROGER MILLS	US-283: BEGIN 8	.0 MI NORTH OF THE	BECKHAM C/L NORTH T	O SH-47, IN CHEYEN	NE		
	STP -065B	(157) PM					
31092 (04)	8 SH066	5.230	0.00	4,925,460.00	4,843,060.00	0.00	9,768,520.00
	WIDEN & RESURFA			, ,			
ROGERS	SH-66: BEGIN 5.	25 MI SW OF CRAIG O	L AND EXTEND NE 5.2	5 MI			
	STP -266C	(125) PM					
 29693 (08)	8 IS044			1,696,000.00	424,000.00	0.00	2,120,000.00
	GRADE, DRAIN &			, ,	,		, .,
TULSA	•		T AVE, UNDER 0.6 MI	LES EAST OF SH-66			
	NHPPI -4400-	(123) PM					
31943(10)	8	0.000	0.00	0.00	500,000.00	0.00	500,000.00
	BRIDGE WATER PR	OOF SEAL					
TULSA	DISTRICT 8 SILA	NE PROJECTS					
	SSP	(385) <u>PM</u>					
31944(11)	8	0.000	0.00	0.00	750,000.00	0.00	750,000.00
	JOINT SEAL/REPA						
TULSA	JOINT SEAL / RE						
	MULTIPLE LOCATI SSP -272F						
35135 (04)	8 IS244 BRIDGE REHABILI	0.200	0.00	0.00	6,000,000.00	0.00	6,000,000.00
TULSA		44 & BNSF RR (EB)					
		11 4 2101 14 (22)					
	SSP -2440	(050) FP					
36539(04)	8 US075	0.000	0.00	0.00	100,000.00	0.00	100,000.00
	BRIDGE REPAIR						
TULSA		·	RAMP/US75 SB & 3RD	ST. OVER I-444			
	NBI 18058, 7293 SAP -014N	0010 XR & NBI 1807 (136) ES	1, 7292 0091 X				
26402704	6	0.000	0.00	256,000.00	64,000.00	0.00	320,000.00
36492 (04)	JOINT SEAL/REPA		0.00	230,000.00	04,000.00	0.00	320,000.00
WOODS			NTENANCE PROJECTS (JOINT SEAL/REPAIR)			
			,				
36462 (04)	9 SAFETY IMPROVEM	0.000	0.00	1,000,000.00	0.00	0.00	1,000,000.00
STATEWIDE			VARIOUS LOCATIONS	DISTRICT I, II, VI	II		
				,, ,			
	HSIPG -299S	(364) TR					

767,148.50

87,273,143.97

49,488,828.05

363,050.00

137,892,170.52

OTHER FUNDING CATEGORIES:

38 PROJECTS

(A) CO. IMPROVE. ROAD & BRIDGE

GRAND-TOTALS

(B) LOCAL /CITY MATCHING FUNDS

PREPARED BY PROGRAMS DIVISION

7/6/2023		OKLAHOMA DEPART	MENT OF TRANSPORTAT	CION	TDT	Page 1 of P LETTEMP BID.rp
8:44.44		TENTATIVE OCTO	BER 2023 BID OPENII	NG	OBE	_LETIEMF_BID.IL
JobPiece	CD Highway MILES	Adv Con	Federal	State	Other	Tota
33511 (04)	5 COBRGE 0.140	0.00	350,000.00	0.00	350,000.00	700,000.00
	BRIDGE & APPROACHES					
BLAINE	CO BR OVER UNNAMED CR ON NS-26 NEAR WATONGA (N268& E080) D3	68, 11 MI E & 0.2 N OF	JCT US-270/SH-3			
	STP -206D (072) CI					
31120 (04)	7 COBRGE 0.140		219,234.00		680,265.00	899,499.00
,	BRIDGE REHABILITATION		•		,	•
CADDO	BRIDGE REHABILITATION (EW-124)	OVER STINKING CREEK, 2	2.0 MILES NORTH AND	7.6		
	MILES EAST OF GRACEMONT STP -208C (116) CI					
	4 SH152 5.000		6 500 000 00	6,500,000.00	0.00	13,000,000.00
.7901(04)	GRADE, DRAIN & SURFACE	0.00	0,300,000.00	0,300,000.00	0.00	13,000,000.00
CANADIAN	SH-152: FROM US-81 IN UNION CIT	TY, EXTEND EAST 5.0 MI.	TO BANNER RD.			
	STP -209C (095) PM					
· — — –	- — — — — — — -					
27901 (09)	4 SH152 5.000	0.00	6,500,000.00	6,500,000.00	0.00	13,000,000.00
CANADIAN	GRADE, DRAIN & SURFACE SH-152: FROM BANNER RD. EAST, I	EXTEND 5.0 MI. TO CEME	TERY RD. IN MUSTAN	G.		
	,					
	STP					
33025 (04)	3 SH037 0.250	0.00	15,000,000.00	5,000,000.00	0.00	20,000,000.00
CLEVELAND	GRADE,DRAIN,BRIDGE & SURFACE SH-37:BEG .19 MI EAST OF I-35	(DDOADWAY AME) FACT C	S MILES (COLDEN IE	7 E.)		
CTEVELAND	INCLUDING RAIL OVERPASS, RETAIN					
	STP -214B (138) PM					
34437 (04)	3 CO RD 0.050	0.00	210,000.00	0.00	1,050,000.00	1,260,000.00
	GRADE, DRAIN, BRIDGE & SURFACE					
CLEVELAND	RECONSTRUCT ROADWAY INTERSECTION ND AND LEWIS APPROXIMATELY 1 MI			192		
	STP -214D (148) CI	I S AND 6.25 MI E OF LE	AINGION			
34438 (04)	3 CO RD 0.020	0.00	545,000.00	0.00	375,000.00	920,000.00
	GRADE, DRAIN & SURFACE		•		,	,
CLEVELAND	RECONSTRUCT ROADWAY INTERSECTION	ON AND BOX AT 144TH AND	LEWIS APPROX 1 MI	S		
	AND 5.25 MI E OF LEXINGTON STP -214C (149) CI					
			2,261,539.60		795,406.00	3,056,945.60
35956(04)	3 CT ST 0.300 RECONSTRUCT - NO ADDED LANES	0.00	2,201,339.00	0.00	793,400.00	3,030,943.00
CLEVELAND	CONVERSION OF GRAY ST FROM ONE	WAY TO TWO WAY TRAVEL	BETWEEN UNIVERSITY			
	BLVD AND PORTER AVE IN NORMAN					
	STP214C(142)AG					
29410 (04)	8 COBRGE 0.060	0.00	100,000.00	0.00	1,210,000.00	1,310,000.00
DELAWARE	BRIDGE & APPROACHES CO BR OVER DROWNING CREEK LWX A	APPX 1.5 MI S OF ZENA				
	STP					
33371 (04)	5 US060 1.000	7,536,901.95	0.00	1,884,225.49	0.00	9,421,127.44
	BRIDGE & APPROACHES	7003 WWD F 0 MT 3 WD 0 1	WT 1770 OF			
DEWEY	US-60: AT CAMP AND DEEP CREEKS US-183.	LOCATED 5.9 MI AND 2.1	MI WEST OF			
	STP -222C (047) PM					
24868 (09)	4 CO RD 1.030	0.00	0.00	0.00	3,463,220.39	3,463,220.39
	RESURFACE					
GARFIELD	CO. RD. EW-40 (2416C) FROM SH-	15 TO NS-305 1 MI D2				
	CIRB -224C (062) RB					
 33515 (04)	5 COBRGE 0.110		350,000.00		225,000.00	575,000.00
JJJIJ (U4)	BRIDGE & APPROACHES	0.00	550,000.00	0.00	223,000.00	3.3,000.00
JACKSON	CO BR OVER COTTONWOOD CR ON EW-	-163, 1.0 MI S & 1.1 MI	W OF DUKE			
	(E163 & N188.9)					
- — — –					- — — — -	
34565 (04)	4 COBRGE 0.020	0.00	640,000.00	0.00	160,000.00	800,000.00
	BRIDGE & APPROACHES					

CN 223 DI STP -236D (118) CI 0.00 0.00 2,000,000.00 0.00 2,000,000.00

BRIDGE & APPROACHES

CN 223 D1

33411(04) 2 SH083

LEFLORE

BRIDGE & APPROACHES OVER DUCK CREEK ON S R ST AND .25 MI S OF HARTFORD

SH-83 OVER PETER HARRIS CREEK, 5.68 MI EAST OF US-59 JCT

SBR -240C (111) SB _____ __

OKLAHOMA	DE	PARTMENT	OF.	RANS	PORTATIO	1
TENTATI	VE	OCTOBER	2023	BID	OPENING	

JobPiece 	CD Highway MILES		Adv Con	Federal		Other	Total
24180 (12)	3 US177 5.010		0.00	6,250,000.00	6,250,000.00	1,000,000.00	13,500,000.00
INCOLN	WIDEN, RESURFACE & BRIDG US-177: FROM 12.9 MILES		T THE TINCTION	JOE SH-105 NORTH			
	5.0 MILES TO PAYNE COUN STP -241B (096)						
30393 (04)	3 SH099 1.200		0.00	3,120,000.00	780,000.00	0.00	3,900,000.00
	BRIDGE & APPROACHES						
INCOLN	SH-99: OVER SAND & UNNAM	ED CREEKS, 12.0	& 12.9 MILES 1	NORTH OF SH-66			
	STP	<u>PM</u>	0.00	1,490,000.00			
4441 (04)	3 CTBRGE 0.320 BRIDGE & APPROACHES		0.00	1,490,000.00	0.00	298,000.00	1,788,000.00
INCOLN	BRIDGES AND APPROACHES (LN 16A + 16B) OV	ER DEEP CREEK	ON EW075 APPROX.			
	1.25 MI EAST OF SH-18 STP -241C (094)	CI					
33273 (04)	4 ENHAN 0.000		0.00	600,000.00		2,300,000.00	2,900,000.00
	PEDESTRIAN / BIKE IMPROV	EMENTS					
KLAHOMA	OKLAHOMA CITY: TRAIL ALC	NG SW 8TH FROM E	ASTERN AVE TO	GRAND BLVD TRAIL			
	TAP -255D (594)	AG					
34965 (04)	4 COBRGE 0.300		0.00	467,000.00	0.00	360,000.00	827,000.00
	BRIDGE & APPROACHES						
OKLAHOMA	BRIDGE & APPR OVER DEER	CREEK ON EW-178T	H 0.4 MI EAST	OF COUNCIL RD D3			
	STP	_ <u>co</u>				. — — — -	
36349 (04)	4 SH066 0.260		0.00	960,000.00	240,000.00	0.00	1,200,000.00
NET 3 110343	INTERSECT MODIF	ALTE THE EL THE	DIOCKS MO 3S	NIDY DD TH DEMILAN	u.		
KLAHOMA	SH-66 BEGINING AT REDMON	AVE. EXT W. TWO	BLOCKS TO ASI	SURY DR. IN BETHAN	ĭ		
	NHPP -255N (604)	<u>PM</u>				- — — — -	
32255 (04)	3 US270B 0.870		0.00	0.00	15,000,000.00	0.00	15,000,000.00
○○	GRADE, DRAIN & SURFACE KICKAPOO STREET (US-270E) FDOM KICKADOO	SDIID SOIITH 1	S MILES TO SH-18			
OTTAWATOMIL	(RW AND UT BY THE CITY		SPOR BOOTH 1.	FRIEDS TO SH TO			
	SSP -263B (069)	_ <u>PM</u>					
31238 (04)	3 COBRGE 0.130		0.00	285,000.00	0.00	450,000.00	735,000.00
SEMINOLE	BRIDGE & APPROACHES BRIDGE AND APPROACHES (E	W123) OVER UNNAM	ED CREEK, 0.5	MILES NORTH			
	AND 1.8 MILES EAST OF SE	•	. 60)				
	STP	_ <u>ci</u>					
30367 (04)	8 IS244 0.100 BRIDGE REHABILITATION		0.00	6,895,145.63	993,106.80	0.00	7,888,252.43
TULSA	I-244:2ND STREET OVER I-	244 & BNSF RR, 5	.1 MILES NORTH	I I-44			
	NHPPI -2440- (051)	PM					
31084 (04)	8 US075 0.200		0.00	2,463,100.80	615,775.20	0.00	3,078,876.00
31004(04)	BRIDGE REHABILITATION		0.00	_,,	020,770120		2,0.0,0.0.0
TULSA	US-75: REHAB BRIDGE OVER	BIRD CREEK OVER	FLOW LOCATED	.4 MI N OF 56 ST			
	NHPP -014N (134)	PM					
32706(04)	8 IS244 0.100		0.00	1,941,747.58	485,436.89	0.00	2,427,184.47
	BRIDGE REHABILITATION						
TULSA	I-244: W-N RAMP TO SH-11	, 5.54 MILES EAS	T OF JCT I-44	1			
	NHPPI -2440- (052)	PM					
35120(08)	8 US075 0.400		0.00	6,000,000.00	1,500,000.00	0.00	7,500,000.00
	GRADE, DRAIN, BRIDGE & SUF						
rulsa -	US-75: AT 141ST STREET 1	MILE NORTH OF S.	н-67.				
	NHPP -014N (131)	<u>PM</u>					
35214(04)	8 0.300		0.00	0.00	515,000.00	0.00	515,000.00
TULSA	GRADE, DRAIN, BRIDGE & SUR US-169: US-169 ACCESS RO		TIES NORTH OF	Т-44 ЕУТЕНО МОРТ	2		
	MILES.		MONIA OF	- 33 DATERD NORTH	-		
. — — —	SSP	_ <u>PM</u>					
35445 (04)	8 ENHAN 0.000		0.00	763,275.00	0.00	254,425.00	1,017,700.00
TULSA	PEDESTRIAN / BIKE IMPROV BROKEN ARROW: SIDEWALK/S		EACONS @ PTTT	SBURG ST/ELM ST.			
	WASHINGTON ST /JUNIPER A						
	TAP -272F (362)	TC					

OKLAHOMA DEPARTMENT OF TRANSPORTATION TENTATIVE OCTOBER 2023 BID OPENING

Page 3 of 3
JBP_LETTEMP_BID.rpt

	CD Highway	MILES		Federal	State	Other	Total
35484 (04)	8 ENHAN ENHANCEMENT	0.000	0.00	383,070.00	0.00	127,690.00	510,760.0
TULSA			PEDESTRIAN IMPROVEMENTS ALO	NG N LEWIS AVE			
	FROM E 56TH ST TAP -272B		66TH ST IG				
— — — —		0.000				159,376.00	637,505.00
5488 (04)	8 ENHAN ENHANCEMENT	0.000	0.00	478,129.00	0.00	139,370.00	637,363.00
ULSA		RIAL SIDEWAL	K AND CURB RAMP IMPROVEMENT	S - PROJECT 4			
· — — –	STP272F	(390)	<u>IG</u>				
5933 (04)	8 ENHAN	0.000	0.00	442,500.00	0.00	147,500.00	590,000.00
ULSA	PEDESTRIAN / BI		ENTS VENSEL CREEK CROSSING TO TH	E CREEK TURNPIKE			
			G WALLS, BOLLARDS AND STRIP				
	STP -272D	(389)	IG				
5934 (04)	8 ENHAN	0.000	0.00	496,028.00	0.00	165,342.00	661,370.00
	PEDESTRIAN / BI						
ULSA	TULSA: RRFBS AT SCHOOLS	r 6 LOCATION	S; ADA RAMPS AND SIDEWALKS	AT VARIOUS TPS & UNI	ON		
		(388)	IG				
5446 (04)	1 ENHAN	0.000	0.00	535,150.00	0.00	133,788.00	668,938.00
3110(01)	ENHANCEMENT	0.000		333,133.00	0.00	100,700.00	000,200101
AGONER		LK ON PECAN	ST FROM BROADWAY (HWY72) TO	305TH AVE XING UPRR			
	man 072n	(000)					
			<u>ig</u>				
	6 CO RD	4.710	0.00	0.00	0.00	2,000,000.00	2,000,000.00
0492 (08)		4.710		0.00		2,000,000.00	2,000,000.00
	GRADE & DRAIN					2,000,000.00	2,000,000.00
80492(08) WOODS	GRADE & DRAIN GRADE, DRAIN, S	SURFACE ON N	S-237, BEGIN 4.0 MI NORTH O -10, THEN FROM EW-7 EXTEND	F JCT US-281/US-64		2,000,000.00	2,000,000.00
	GRADE & DRAIN GRADE, DRAIN, S EXTEND NORTH 1	SURFACE ON N	S-237, BEGIN 4.0 MI NORTH O	F JCT US-281/US-64			
700DS	GRADE & DRAIN GRADE, DRAIN, S EXTEND NORTH 1	SURFACE ON N	S-237, BEGIN 4.0 MI NORTH O -10, THEN FROM EW-7 EXTEND	F JCT US-281/US-64		- — — — — — — — 7,966,214.00	
NOODS	GRADE & DRAIN GRADE, DRAIN, S EXTEND NORTH 1 CIRB -276C 6 COBRGE GRADE, DRAIN &	SURFACE ON N L.O MI TO EW (063) 5.020 SURFACE	S-237, BEGIN 4.0 MI NORTH O -10, THEN FROM EW-7 EXTEND RB	F JCT US-281/US-64 1.0 MI NORTH TO EW- 	6		
	GRADE & DRAIN GRADE, DRAIN, S EXTEND NORTH 1 CIRB -276C 6 COBRGE GRADE, DRAIN & CO RD ON EW-51,	SURFACE ON N L.O MI TO EW (063) 5.020 SURFACE	S-237, BEGIN 4.0 MI NORTH O -10, THEN FROM EW-7 EXTEND	F JCT US-281/US-64 1.0 MI NORTH TO EW- 	6		
700DS	GRADE & DRAIN GRADE, DRAIN, S EXTEND NORTH 1 CIRB -276C 6 COBRGE GRADE, DRAIN & CO RD ON EW-51, TO NS-201	SURFACE ON N 1.0 MI TO EW (063) 5.020 SURFACE , BEGIN AT S	S-237, BEGIN 4.0 MI NORTH O -10, THEN FROM EW-7 EXTEND RB	F JCT US-281/US-64 1.0 MI NORTH TO EW- 	6		
OODS	GRADE & DRAIN GRADE, DRAIN, SEXTEND NORTH 1 CIRB -276C 6 COBRGE GRADE, DRAIN & CO RD ON EW-51, TO NS-201 CIRB -277C	SURFACE ON N 1.0 MI TO EW (063) 5.020 SURFACE , BEGIN AT S	S-237, BEGIN 4.0 MI NORTH O -10, THEN FROM EW-7 EXTEND RB 0.00 H-34 AND EXTEND 5.0 MILES	F JCT US-281/US-64 1.0 MI NORTH TO EW- 0.00 WEST	0.00	7,966,214.00	7,966,214.00
OODS	GRADE & DRAIN GRADE, DRAIN, SEXTEND NORTH 1 CIRB -276C 6 COBRGE GRADE, DRAIN & CO RD ON EW-51, TO NS-201 CIRB -277C 9	SURFACE ON N 1.0 MI TO EW (063) 5.020 SURFACE , BEGIN AT S (053) 0.000	S-237, BEGIN 4.0 MI NORTH O -10, THEN FROM EW-7 EXTEND RB 0.00 H-34 AND EXTEND 5.0 MILES	F JCT US-281/US-64 1.0 MI NORTH TO EW- 	6		7,966,214.00
000DS 	GRADE & DRAIN GRADE, DRAIN, SEXTEND NORTH 1 CIRB -276C 6 COBRGE GRADE, DRAIN & CO RD ON EW-51, TO NS-201 CIRB -277C	5.020 SURFACE ON N (063) 5.020 SURFACE , BEGIN AT S (053) 0.000	S-237, BEGIN 4.0 MI NORTH O -10, THEN FROM EW-7 EXTEND RB 0.00 H-34 AND EXTEND 5.0 MILES	F JCT US-281/US-64 1.0 MI NORTH TO EW- 0.00 WEST	0.00	7,966,214.00	7,966,214.0
OODS	GRADE & DRAIN GRADE, DRAIN, S EXTEND NORTH 1 CIRB -276C 6 COBRGE GRADE, DRAIN & CO RD ON EW-51, TO NS-201 CIRB -277C 9 ITS CONSTRUCTIO ODOT DMS PROJEC DMS AT VARIOUS	SURFACE ON N 1.0 MI TO EW (063) 5.020 SURFACE BEGIN AT S (053) 0.000 ON CT 2023 LOCATIONS	S-237, BEGIN 4.0 MI NORTH 0 -10, THEN FROM EW-7 EXTEND RB 0.00 H-34 AND EXTEND 5.0 MILES RB 0.00	F JCT US-281/US-64 1.0 MI NORTH TO EW- 0.00 WEST	0.00	7,966,214.00	7,966,214.00
00DS 8460 (04) 00DWARD 5336 (06)	GRADE & DRAIN GRADE, DRAIN, S EXTEND NORTH 1 CIRB -276C 6 COBRGE GRADE, DRAIN & CO RD ON EW-51, TO NS-201 CIRB -277C 9 ITS CONSTRUCTIO ODOT DMS PROJEC DMS AT VARIOUS	SURFACE ON N 1.0 MI TO EW (063) 5.020 SURFACE BEGIN AT S (053) 0.000 ON CT 2023 LOCATIONS	S-237, BEGIN 4.0 MI NORTH O -10, THEN FROM EW-7 EXTEND RB 0.00 H-34 AND EXTEND 5.0 MILES	F JCT US-281/US-64 1.0 MI NORTH TO EW- 0.00 WEST	0.00	7,966,214.00	7,966,214.00
00DS	GRADE & DRAIN GRADE, DRAIN, S EXTEND NORTH 1 CIRB -276C 6 COBRGE GRADE, DRAIN & CO RD ON EW-51, TO NS-201 CIRB -277C 9 ITS CONSTRUCTIO ODOT DMS PROJEC DMS AT VARIOUS	SURFACE ON N 1.0 MI TO EW (063) 5.020 SURFACE BEGIN AT S (053) 0.000 ON CT 2023 LOCATIONS	S-237, BEGIN 4.0 MI NORTH 0 -10, THEN FROM EW-7 EXTEND RB 0.00 H-34 AND EXTEND 5.0 MILES RB 0.00	F JCT US-281/US-64 1.0 MI NORTH TO EW- 0.00 WEST	0.00	7,966,214.00	7,966,214.00
000DS 08460 (04) 000DWARD 05336 (06) 05TATEWIDE 05416 (06)	GRADE & DRAIN GRADE, DRAIN, S EXTEND NORTH 1 CIRB -276C 6 COBRGE GRADE, DRAIN & CO RD ON EW-51, TO NS-201 CIRB -277C 9 ITS CONSTRUCTIO ODOT DMS PROJEC DMS AT VARIOUS STP -299S 9 ITS CONSTRUCTIO	SURFACE ON N 1.0 MI TO EW (063) 5.020 SURFACE , BEGIN AT S (053) 0.000 ON CT 2023 LOCATIONS (331) 0.000 ON	S-237, BEGIN 4.0 MI NORTH O -10, THEN FROM EW-7 EXTEND RB	F JCT US-281/US-64 1.0 MI NORTH TO EW- 0.00 WEST 1,600,000.00	6	7,966,214.00	7,966,214.00
000DS 08460 (04) 000DWARD 05336 (06) 05TATEWIDE 05416 (06)	GRADE & DRAIN GRADE, DRAIN, S EXTEND NORTH 1 CIRB -276C 6 COBRGE GRADE, DRAIN & CO RD ON EW-51, TO NS-201 CIRB -277C 9 ITS CONSTRUCTIO ODOT DMS PROJEC DMS AT VARIOUS STP -299S 9 ITS CONSTRUCTIO ODOT CCTV PROJEC	SURFACE ON N 1.0 MI TO EW (063) 5.020 SURFACE BEGIN AT S (053) 0.000 ON CT 2023 LOCATIONS (331) 0.000 ON	S-237, BEGIN 4.0 MI NORTH O -10, THEN FROM EW-7 EXTEND RB	F JCT US-281/US-64 1.0 MI NORTH TO EW- 0.00 WEST 1,600,000.00	6	7,966,214.00	7,966,214.00
00DS 	GRADE & DRAIN GRADE, DRAIN, S EXTEND NORTH 1 CIRB -276C 6 COBRGE GRADE, DRAIN & CO RD ON EW-51, TO NS-201 CIRB -277C 9 ITS CONSTRUCTIO ODOT DMS PROJEC DMS AT VARIOUS STP -299S 9 ITS CONSTRUCTIO ODOT CCTV PROJEC VARIOUS LOCATIO	SURFACE ON N 1.0 MI TO EW (063) 5.020 SURFACE BEGIN AT S (053) 0.000 ON CT 2023 LOCATIONS (331) 0.000 ON ECT 2023 DON	S-237, BEGIN 4.0 MI NORTH O -10, THEN FROM EW-7 EXTEND RB	F JCT US-281/US-64 1.0 MI NORTH TO EW- 0.00 WEST 1,600,000.00	6	7,966,214.00	7,966,214.0
00DS 8460 (04) 00DWARD 5336 (06) TATEWIDE 5416 (06) TATEWIDE	GRADE & DRAIN GRADE, DRAIN, S EXTEND NORTH 1 CIRB -276C 6 COBRGE GRADE, DRAIN & CO RD ON EW-51, TO NS-201 CIRB -277C 9 ITS CONSTRUCTIO ODOT DMS PROJEC DMS AT VARIOUS STP -299S 9 ITS CONSTRUCTIO ODOT CCTV PROJECT VARIOUS LOCATIO STP -299S	SURFACE ON N 1.0 MI TO EW (063) 5.020 SURFACE BEGIN AT S (053) 0.000 ON CT 2023 LOCATIONS (331) 0.000 ON CT 2023 CON (333)	S-237, BEGIN 4.0 MI NORTH O -10, THEN FROM EW-7 EXTEND RB	F JCT US-281/US-64 1.0 MI NORTH TO EW- 0.00 WEST 1,600,000.00	400,000.00	7,966,214.00	2,000,000.00
### ##################################	GRADE & DRAIN GRADE, DRAIN, S EXTEND NORTH 1 CIRB -276C 6 COBRGE GRADE, DRAIN & CO RD ON EW-51, TO NS-201 CIRB -277C 9 ITS CONSTRUCTIO ODOT DMS PROJEC DMS AT VARIOUS STP -299S 9 ITS CONSTRUCTIO ODOT CCTV PROJECT VARIOUS LOCATIO STP -299S	SURFACE ON N 1.0 MI TO EW (063) 5.020 SURFACE BEGIN AT S (053) 0.000 ON CT 2023 LOCATIONS (331) 0.000 ON CT 2023 LOCATIONS (331) 0.000 ON CT 2023 LOCATIONS (331) 0.000	S-237, BEGIN 4.0 MI NORTH O -10, THEN FROM EW-7 EXTEND RB	F JCT US-281/US-64 1.0 MI NORTH TO EW- 0.00 WEST 1,600,000.00	6	7,966,214.00	2,000,000.00
28460 (04) 2800WARD 25336 (06) 25416 (06) 2541EWIDE 25416 (06) 25416 (06)	GRADE & DRAIN GRADE, DRAIN, S EXTEND NORTH 1 CIRB -276C 6 COBRGE GRADE, DRAIN & CO RD ON EW-51, TO NS-201 CIRB -277C 9 ITS CONSTRUCTIO ODOT DMS PROJEC DMS AT VARIOUS STP -299S 9 ITS CONSTRUCTIO ODOT CCTV PROJE VARIOUS LOCATIO STP -299S 9 SAFETY IMPROVEN I-35: DELINEATI	SURFACE ON N 1.0 MI TO EW (063) 5.020 SURFACE BEGIN AT S (053) 0.000 ON CT 2023 LOCATIONS (331) 0.000 ON ECT 2023 ONS (333) 0.000 AENT LON AND WRON	S-237, BEGIN 4.0 MI NORTH O -10, THEN FROM EW-7 EXTEND RB	F JCT US-281/US-64 1.0 MI NORTH TO EW- 0.00 WEST 1,600,000.00 1,600,000.00	400,000.00	7,966,214.00	2,000,000.00
00DS 8460 (04) 00DWARD 5336 (06) TATEWIDE 5416 (06) TATEWIDE 6461 (04)	GRADE & DRAIN GRADE, DRAIN, S EXTEND NORTH 1 CIRB -276C 6 COBRGE GRADE, DRAIN & CO RD ON EW-51, TO NS-201 CIRB -277C 9 ITS CONSTRUCTIO ODOT DMS PROJEC DMS AT VARIOUS STP -299S 9 ITS CONSTRUCTIO ODOT CCTV PROJEC VARIOUS LOCATIO STP -299S 9 SAFETY IMPROVEN I-35: DELINEATI TO OKLAHOMA COU	SURFACE ON N 1.0 MI TO EW (063) 5.020 SURFACE BEGIN AT S (053) 0.000 ON CT 2023 LOCATIONS (331) 0.000 ON ECT 2023 ONS (333) 0.000 MENT LON AND WRON UNTY LINE IN	S-237, BEGIN 4.0 MI NORTH 0 -10, THEN FROM EW-7 EXTEND RB	F JCT US-281/US-64 1.0 MI NORTH TO EW- 0.00 WEST 1,600,000.00 1,600,000.00	400,000.00	7,966,214.00	2,000,000.00
00DS 8460 (04) 00DWARD 5336 (06) TATEWIDE 5416 (06) TATEWIDE 6461 (04) TATEWIDE	GRADE & DRAIN GRADE, DRAIN, S EXTEND NORTH 1 CIRB -276C 6 COBRGE GRADE, DRAIN & CO RD ON EW-51, TO NS-201 CIRB -277C 9 ITS CONSTRUCTIO ODOT DMS PROJEC DMS AT VARIOUS STP -299S 9 ITS CONSTRUCTIO ODOT CCTV PROJEC VARIOUS LOCATIC STP -299S 9 SAFETY IMPROVEN I-35: DELINEATI TO OKLAHOMA COU HSIPG -3500	SURFACE ON N 1.0 MI TO EW (063) 5.020 SURFACE BEGIN AT S (053) 0.000 ON CT 2023 LOCATIONS (331) 0.000 ON ECT 2023 ONS (333) 0.000 MENT CON AND WRON JUNTY LINE IN (364)	S-237, BEGIN 4.0 MI NORTH O -10, THEN FROM EW-7 EXTEND RB 0.00 H-34 AND EXTEND 5.0 MILES RB 0.00 IT 0.00 G WAY COUNTER MEASURES: FROM DISTRICTS III & VII	F JCT US-281/US-64 1.0 MI NORTH TO EW- 0.00 WEST 1,600,000.00 1,600,000.00 4,105,000.00 M TEXAS STATE LINE	6	0.00	2,000,000.00
28460 (04) 28460 (04) 2800DWARD 25336 (06) 25416 (06) 25416 (06) 25416 (04) 25416 (04)	GRADE & DRAIN GRADE, DRAIN, S EXTEND NORTH 1 CIRB -276C 6 COBRGE GRADE, DRAIN & CO RD ON EW-51, TO NS-201 CIRB -277C 9 ITS CONSTRUCTIO ODOT DMS PROJEC DMS AT VARIOUS STP -299S 9 ITS CONSTRUCTIO ODOT CCTV PROJEC VARIOUS LOCATIO STP -299S 9 SAFETY IMPROVEN I-35: DELINEATI TO OKLAHOMA COU HSIPG -3500	SURFACE ON N 1.0 MI TO EW (063) 5.020 SURFACE BEGIN AT S (053) 0.000 ON CT 2023 LOCATIONS (331) 0.000 ON ECT 2023 ONS (333) 0.000 MENT CON AND WRON JUNTY LINE IN (364) 0.000	S-237, BEGIN 4.0 MI NORTH 0 -10, THEN FROM EW-7 EXTEND RB	F JCT US-281/US-64 1.0 MI NORTH TO EW- 0.00 WEST 1,600,000.00 1,600,000.00	400,000.00	7,966,214.00	2,000,000.00
NOODS 28460 (04) 28460 (04) NOODWARD 35336 (06) STATEWIDE 36461 (04) STATEWIDE 36462 (04)	GRADE & DRAIN GRADE, DRAIN, S EXTEND NORTH 1 CIRB -276C 6 COBRGE GRADE, DRAIN & CO RD ON EW-51, TO NS-201 CIRB -277C 9 ITS CONSTRUCTIO ODOT DMS PROJEC DMS AT VARIOUS STP -299S 9 ITS CONSTRUCTIO ODOT CCTV PROJE VARIOUS LOCATIC STP -299S 9 SAFETY IMPROVEN I-35: DELINEATI TO OKLAHOMA COU HSIPG -3500 9 SAFETY IMPROVEN	SURFACE ON N 1.0 MI TO EW (063) 5.020 SURFACE BEGIN AT S (053) 0.000 ON CT 2023 LOCATIONS (331) 0.000 ON ECT 2023 ONS (333) 0.000 MENT LON AND WRON INTY LINE IN (364) 0.000 MENT	S-237, BEGIN 4.0 MI NORTH 0 -10, THEN FROM EW-7 EXTEND RB	F JCT US-281/US-64 1.0 MI NORTH TO EW- 0.00 WEST 1,600,000.00 1,600,000.00 M TEXAS STATE LINE 1,000,000.00	6	0.00	
### ##################################	GRADE & DRAIN GRADE, DRAIN, S EXTEND NORTH 1 CIRB -276C 6 COBRGE GRADE, DRAIN & CO RD ON EW-51, TO NS-201 CIRB -277C 9 ITS CONSTRUCTIO ODOT DMS PROJEC DMS AT VARIOUS STP -299S 9 ITS CONSTRUCTIO ODOT CCTV PROJE VARIOUS LOCATIC STP -299S 9 SAFETY IMPROVEN I-35: DELINEATI TO OKLAHOMA COU HSIPG -3500 9 SAFETY IMPROVEN	SURFACE ON N 1.0 MI TO EW (063) 5.020 SURFACE BEGIN AT S (053) 0.000 ON CT 2023 LOCATIONS (331) 0.000 ON ECT 2023 ONS (333) 0.000 MENT LON AND WRON INTY LINE IN (364) 0.000 MENT	S-237, BEGIN 4.0 MI NORTH O -10, THEN FROM EW-7 EXTEND RB 0.00 H-34 AND EXTEND 5.0 MILES RB 0.00 IT 0.00 G WAY COUNTER MEASURES: FROM DISTRICTS III & VII	F JCT US-281/US-64 1.0 MI NORTH TO EW- 0.00 WEST 1,600,000.00 1,600,000.00 M TEXAS STATE LINE 1,000,000.00	6	0.00	2,000,000.00

74,550,919.61 49,063,544.38 23,671,226.39 154,822,592.33

OTHER FUNDING CATEGORIES:

39 PROJECTS

- (A) CO. IMPROVE. ROAD & BRIDGE
- (B) LOCAL /CITY MATCHING FUNDS
- (C) OKLA. INDIAN TRIBE FUNDS FOR MATCHING

GRAND-TOTALS

7,536,901.95

(D) OTHER PLACE HOLDER

PREPARED BY PROGRAMS DIVISION

FOR PRESENTATION AT THE OKLAHOMA TRANSPORTATION COMMISSION MEETING JULY 10, 2023 BY THE DIRECTOR OF OPERATIONS

AGENDA ITEM NO.: 109

SUBJECT: Suspension of Prequalification

Rule 730:25-3-1(o)

Pursuant to Oklahoma Administrative Code 730:1-3-3, the Commission shall maintain final authority on the application of its rules and may, by a unanimous vote of the Commission, suspend the effect of any rule for a particular circumstance when to do so is in the public interest.

The Commission's Prequalification Rule 730:25-3-1(o) provides that a highway construction contractor's prequalification to bid on the Department's contracts shall expire after a two-year term at the completion of the contractor's fiscal year. After the expiration date of the contractor's Certificate of Qualification, the contractor shall have a period of 180 days to submit audited financial statements or the contractor's pregualification status will cease at that date.

Numerous contractors that are due for prequalification renewal as of June 30, 2023, could not meet this deadline for the reason that the contractors were not able to obtain the necessary audited financial statements from the auditors employed by the contractors to produce the necessary statements. Due to the inability to produce financial statements required under this Rule, an inordinate number of contractors' prequalification status has ceased, and they are no longer eligible to submit bid proposals.

The Department's loss of contractors is a significant endangerment to the Department's ability to let construction contracts and receive sufficient proposals to support the Department's scheduled construction work plan. For this reason, it is in the public interest to indefinitely suspend the Rule 730:25-3-1(o) requirement to submit the contractors' financial statement within 180 days after the expiration of a Certificate of Qualification and to allow contractors additional time to submit financial statements when they are available while continuing prequalification with the Department as well as allow the Department time to review the Rule for necessary amendments while maintaining required project production rates.

Approval is recommended.