US-70 Realignment, Madill

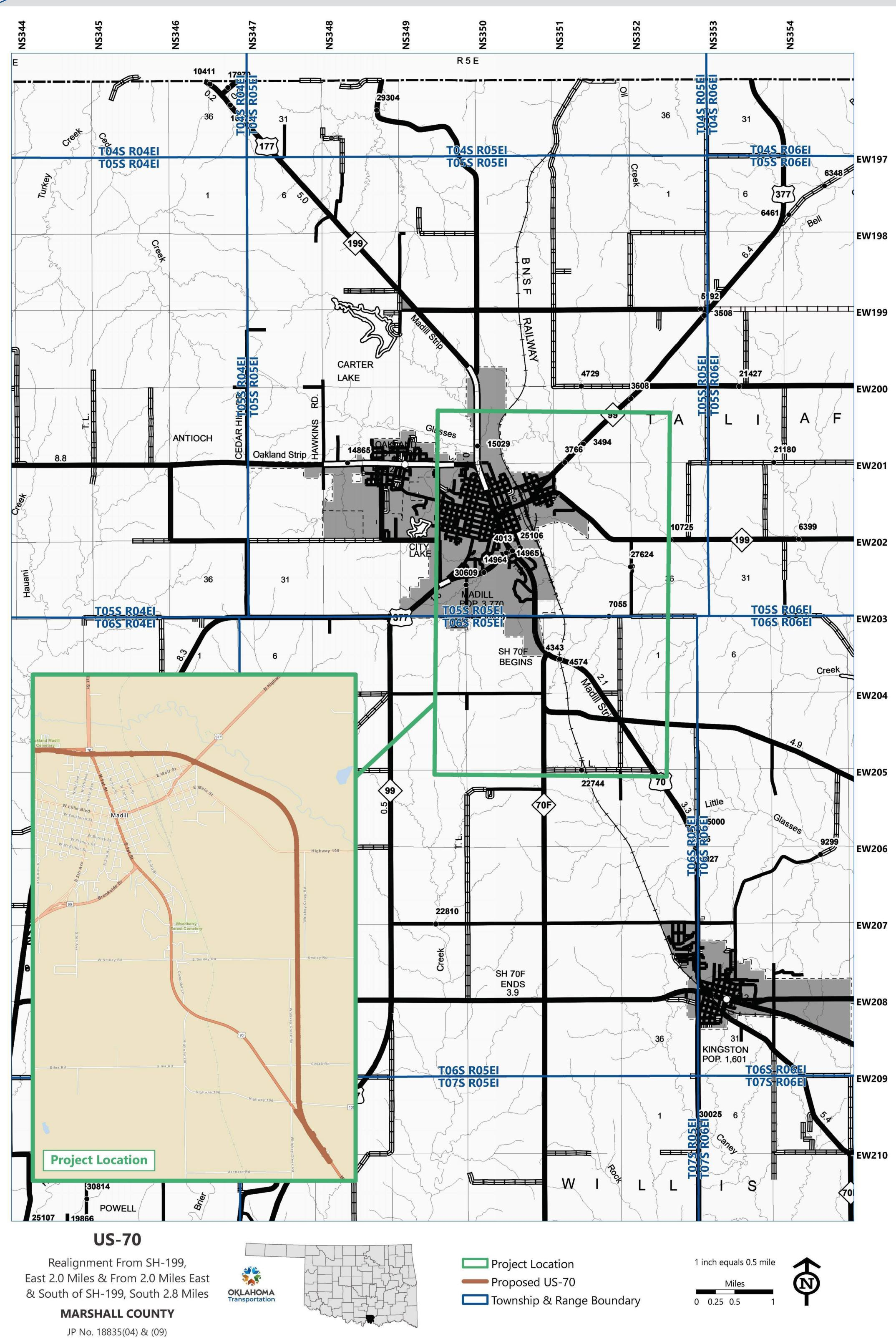
WELLCOME PUBLIC HEARING

Sign in to register your attendance. **Share** your comments by Friday, May 27, 2022.



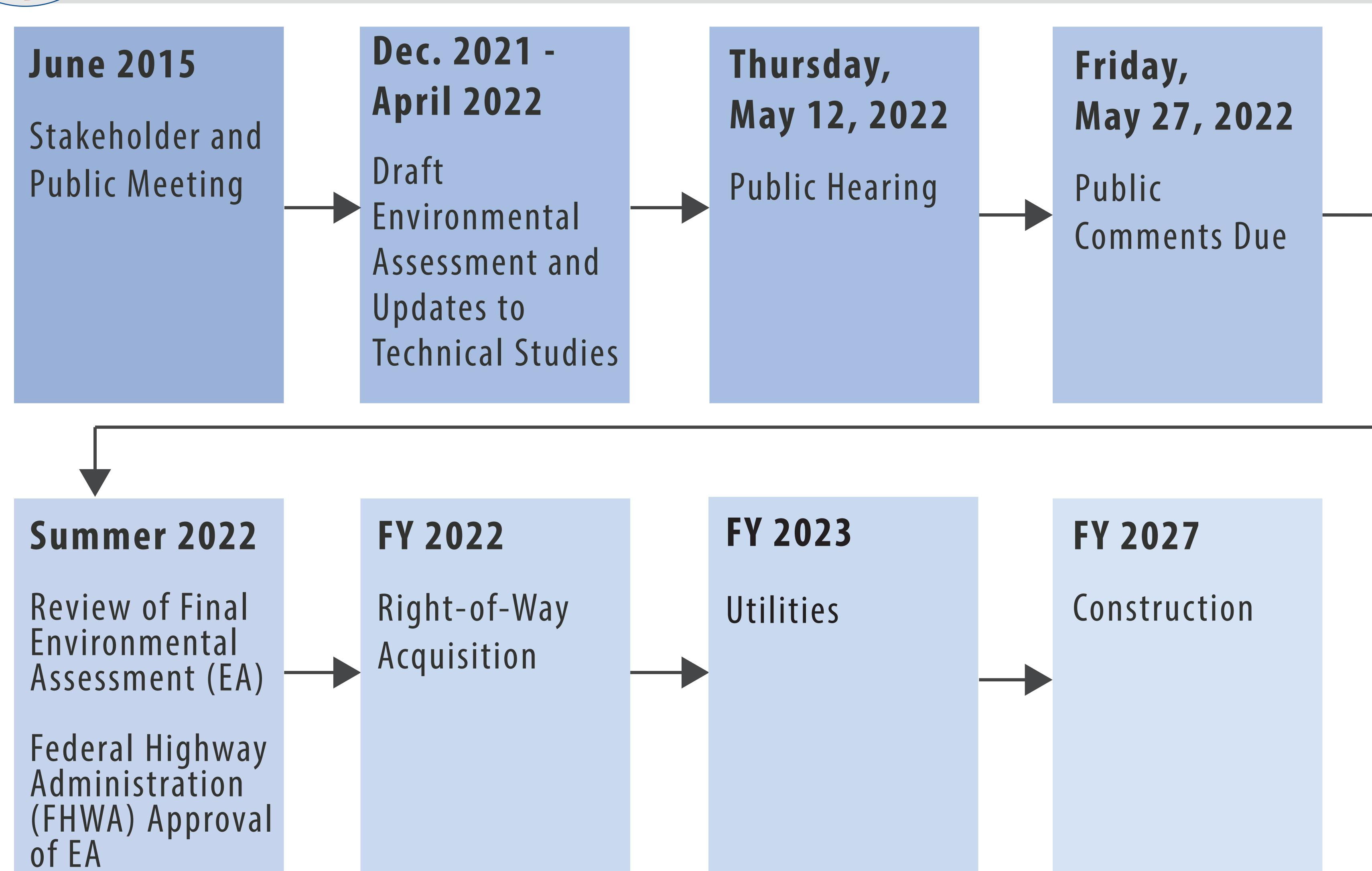


Project Location



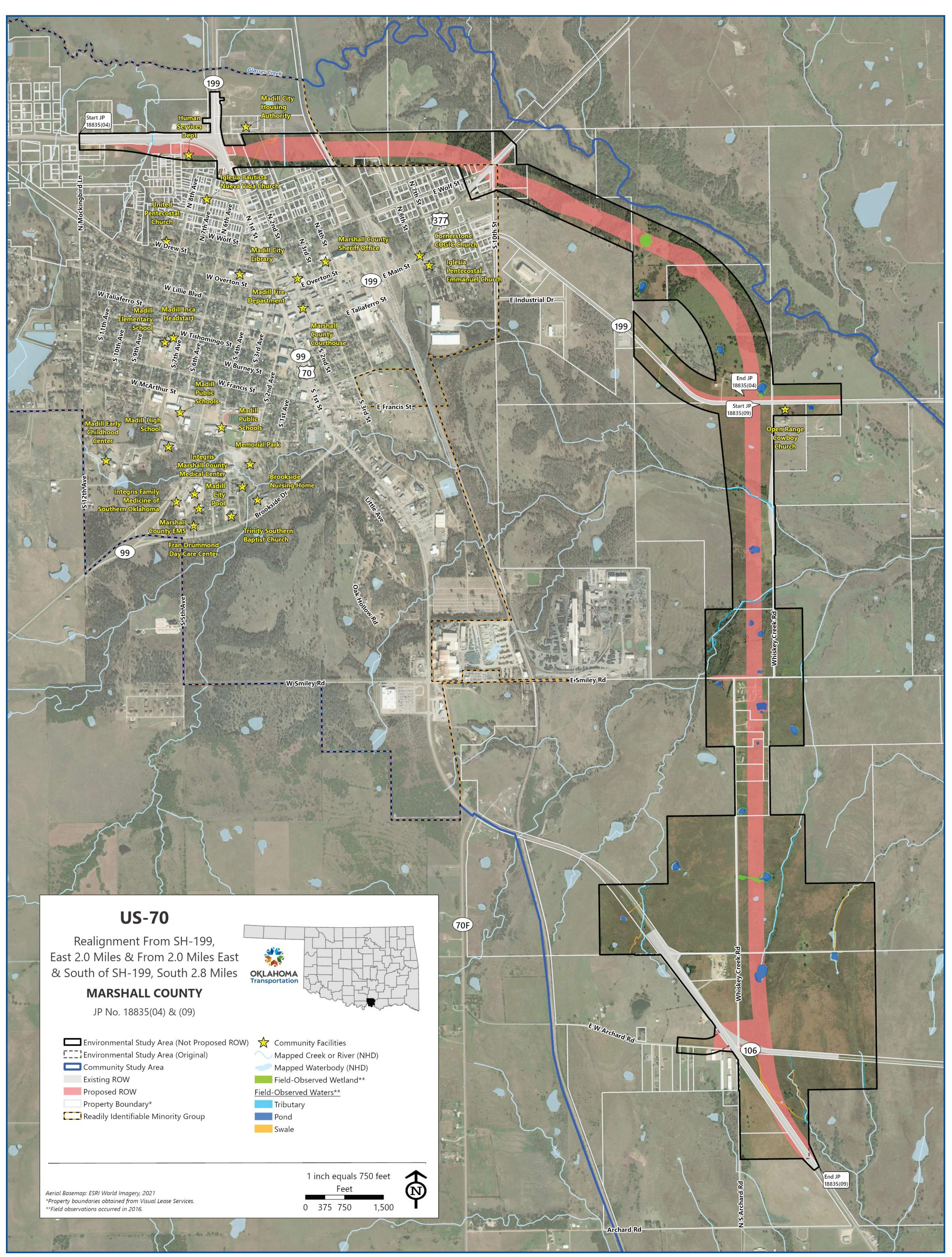


Environmental Assessment Process





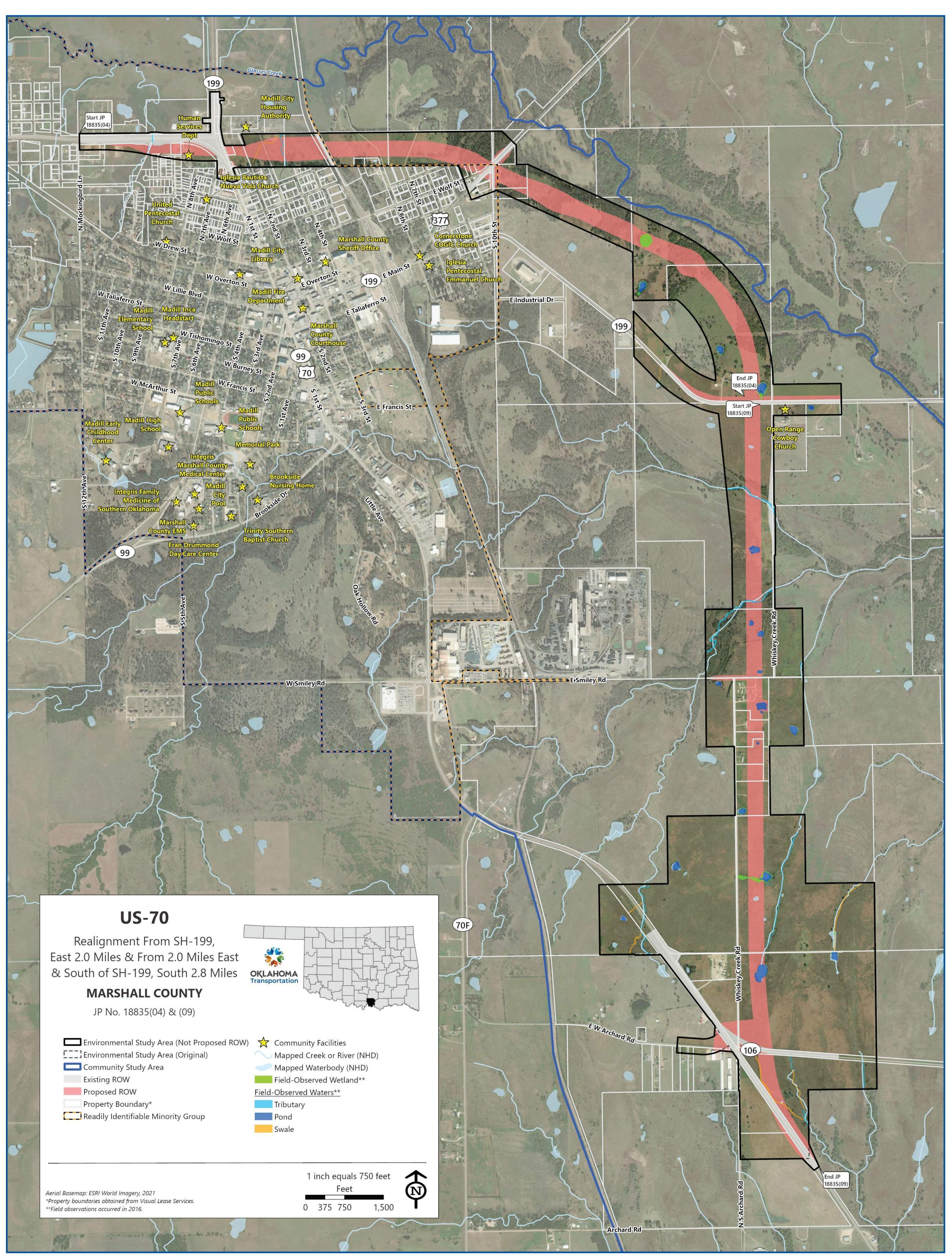
Project Constraints Map



US-70 Realignment • Marshall County, OK • J/P: 18835(04)(09)



Project Constraints Map



US-70 Realignment • Marshall County, OK • J/P: 18835(04)(09)




Environmental Assessment Overview

Environmental Review - Impacts Addressed

The analysis presented in the Environmental Assessment evaluates impacts to the human and natural environment, including:


























RIGHT-OF-WAY



HOW TO COMMENT

To be documented and considered as part of the US-70 Realignment Public Hearing, provide your comments via these methods by **Friday**, **May**, **27**, **2022**.

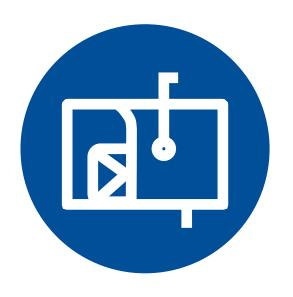


IN PERSON

Fill out a comment form or make a verbal comment at today's meeting



EMAIL environment@odot.org



MAIL

Environmental Programs Division Oklahoma Department of Transportation 200 N.E. 21st St. Oklahoma City, OK, 73105



VOICEMAIL

Leave a voicemail at 405.325.3269



Proposed Typical Sections

FIVE-LANE
CURB & GUTTER
SECTION



FIVE-LANE
OPEN SECTION

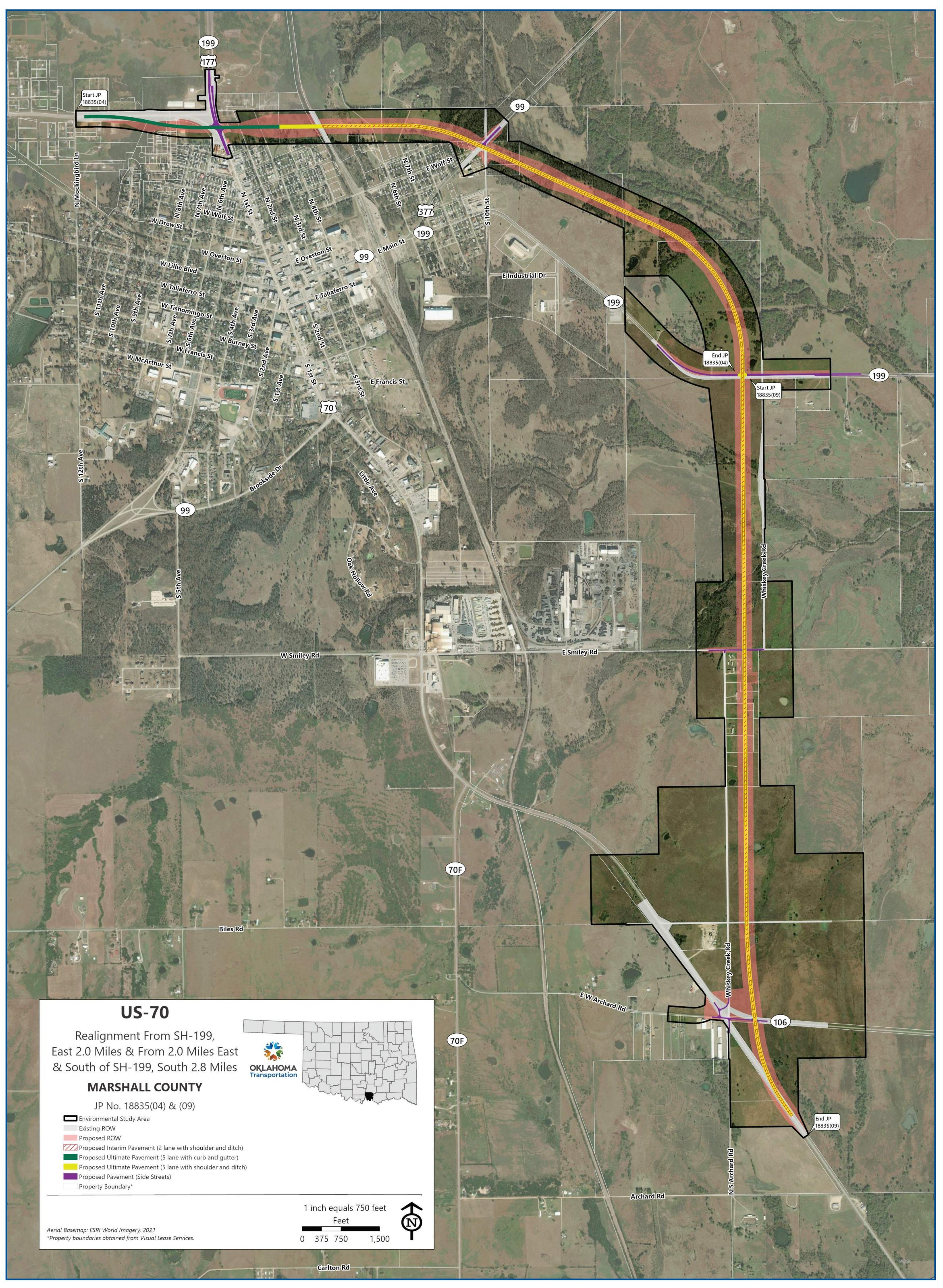


TWO-LANE
OPEN SECTION
(INTERIM)





Roadway Schematic



US-70 Realignment • Marshall County, OK • J/P: 18835(04)(09)