Oklahoma Corporation Commission

Welcome to the Oklahoma Corporation Commission website. All of our online databases can be accessed through our home page at <u>oklahoma.gov/occ.html</u>.



Prepared by: Oil and Gas Public Assistance Department Oil and Gas Conservation Division Oklahoma Corporation Commission November 2020

TABLE OF CONTENTS

Active Oil and Gas Operator Directory	3
Well Browse Database	6
Oil and Gas Data Mining	12
Case Processing	18
OCC Imaged Records	23
Oil and Gas Well Records	25
OAP Orders and Case Files	27
Oil and Gas Production	28
Mineral Owner Escrow Account	31
Oklahoma Tax Commission	34

ACTIVE OIL AND GAS OPERATOR DIRECTORY

Use this database to look up an operator's contact information. You can also look up their operator number by name so you can use it to browse other databases.

When you get to our home page, hold your cursor over the "Divisions" button at the top of the screen. Move your cursor down the menu to "Oil and Gas Conservation" and then click.

	X	OKLA! Corporation	HOMA Commission				Search O
	About	News	Complaints	Divisions	Dockets		
	Okl	ahor	na Corj	Administrat Services	ive, Judicial & Legislative	Oil and Gas Conservation	
1	1	1	Z		Storage Tank	Public Utility	
				Transportat			
	-	0	MA		ming meetings	Sign Up For No Get the latest agence by signing up	
	-		A		H LIVESTREAM NOW >	Enter your email a	ddress
		2	3			Sign Up	
			2				

Once you click on "Oil and Gas Conservation", scroll down the page until you see "Oil and Gas Data Files" and click.

Public Assistance Department			or hydraulic fracturing ingredient ring operations as of January 1, 2	
Technical Services Department		,	e requirements. <u>Please report di</u>	
Forms	~			
Tax Rebate Incentive Program		Miss	sion Statement	
Oil & Gas FAQ	services to th	ne oil and gas industry	ation, permitting, investigation, a , mineral interests, landowners,	and the ger
Oil and Gas Conservation Division			the oil and gas resources of the s	
Departments	orderly m	anner while protecting	g the environment and ensuring	public safet
	_			public safet
Departments	Oil and Ga	s Electronic Fili		public safet
Departments Oil and Gas Data Files	Oil and Ga	IS Electronic Fili	ing	
Departments Oil and Gas Data Files County Table	Oil and Ga	IS Electronic Fili	i ng nd forms with electronic filing.	
Departments <u>Oil and Gas Data Files</u> County Table Hydraulic Fracturing Information	Oil and Ga Save time sub ELECTRONI	IS Electronic Fili	ing nd forms with electronic filing. OCC FEES SCHEDUL	

Look through the list until you find the file titled "Operator Directory" and click.

Oil and C	Gas Data F	iles			
			ormation regardi	-	
oil, gas and un	derground inject	ion wells, as w	ell as historical fil	es.	
Subject	Description	Last Updated	Contact	Phone	Record Ty
All UIC Wells	All Oklahoma UIC Wells	8/17/2020	Jim Phelps	(405) 521-2242	xlsx
UIC Open Applications	All UIC Open Applications	9/8/2020	Jim Phelps	(405) 521-2242	xlsx
2006-2010 UIC 1012A Reports	All UIC 1012A Reports (2006- 2010)	4/9/2014	Patricia Downey	(405) 522-2745	xls
Old Water Flood Well Units	Old Water Flood Well Units	11/18/2016	Patricia Downey	(405) 522-2745	html
<u>Operator</u> <u>Directory</u>	Listing of Active Oil and Gas Operators Directory	15th of each month			xlsx
Orphan Well List	Oil and Gas	9/1/2020			excel

The operator directory is updated around the middle of each month and lists all oil and gas well operators in Oklahoma that have current surety on file with the Oil & Gas Division. Even though the company may still be operating wells, if their surety has lapsed or their annual update is late, they will not be listed.

Operator Number: 23457	3D DISPOSALS LLC James Dunn 224 B N ROCKFORD RD ARDMORE, OK 73401-2542 Office phone: (580) 319-4377 Emergency phone: Not on file. email: CHERYLNORTHCUTT@CABLEONE.NET
Operator Number: 24129	3FEARNS LLC James Redfearn 100 S RIVERFRONT DR STE 414 PO BOX 1315 JENKS, OK 74037-1315 Office phone: (918) 901-9308 Emergency phone: Not on file. email: CORPORATE@3FEARNS.COM
Operator Number: 19458	3M PRODUCTION INC Gary Martin 9515 S WESTMINISTER BLVD PO BOX 1246 GUTHRIE, OK 73044-1246 Office phone: (405) 823-3525 Emergency phone: Not on file. email: PRODUCTION3M@YAHOO.COM
Operator Number: 23540	4 K SPOOLING BANDING SALES & SERVICES INC Janice Lee 1740 SE WASHINGTON BLVD BARTLESVILLE, OK 74006-6731 Office phone: (918) 766-0002 Emergency phone: Not on file. email: 4KSPOOLING@GMAIL.COM; clintsmit69@gmail.com

You can activate a find feature on this database by using the "control f" function.

OCC OIL AND GAS WELL BROWSE DATABASE INSTRUCTIONS

This database is used to look up all wells, old and new, the associated well records, and gas volumes if the well is classified as a gas well.

When you get to our home page, hold your cursor over the "Divisions" button at the top of the screen. Move your cursor down the menu to "Oil and Gas Conservation" and then click.

	OKLA Corporation	HOMA				Search
About	News	Complaints	Divisions	Dockets		
Okl	ahor	na Cor	Administrat Services	ive, Judicial & Legislative	Oil and Gas Conservation	
	1	Z	Petroleum S	Storage Tank	Public Utility	
	Surgery of the local division in which the local division in the l		Transportat	lion		
		1	Upco	ming meetings	Sign Up For N	ews Alerts
and the	0		Commis Scopia	ssion meetings are available via	Get the latest agen by signing up	cy news and update
-			WATC	H LIVESTREAM NOW >	Enter your email a	ddress
	-	1			Sign Up	
		1				

On the next screen, on the left, click on "Database Search".

About News Complaints	Divisions Dockets
OCC > Divisions > Oil and Gas Conserva	ation
Divisions	Oil and Gas Conservation
Administrative, Judicial & Legislative Services	¥
Oil and Gas Conservation	Sign up for alerts on proposed rule changes
Database Search	Get the latest info and updates, such as proposed draft changes, by signing up.
Administrative Department	 Enter your email address
Field Operations Department	~
Induced Seismicity & UIC Department	¥ Sign ∪p
Pollution Abatement Department	 Chemical Disclosure Requirement
Public Assistance Department	Chemical disclosure requirements for hydraulic fracturing ingredients include a

Scroll Down the page until you see "Well Browse Database" and click on "Search the Well Browse Database".

Technical Services Department	~	but not limited to "Base of Treatable Water" may not provide the best and/or most
Forms	~	current data. For the most current base of treatable water data for permits and rul requirements, etc, please email the legal description to: OGBTW@occ.ok.gov. For a other oil and gas data bases for rule requirements, please contact the appropriate
Tax Rebate Incentive Program		department/division of the Conservation Division.
Oil & Gas FAQ		SEARCH OIL AND GAS DATA MINING DATABASE >
Oil and Gas Conservation Division Departments	ı	Well Browse Database
Oil and Gas Data Files		Search for old and new well information in the "New Well Browse Database". For information on wells please call the Oil and Gas division's Well Records at 405-
County Table		521-2271.
Hydraulic Fracturing Information		SEARCH THE WELL BROWSE DATABASE >
General Geology of Oklahoma		

When you get to the well query page, you can search by well name, API number, or section, township, and range. Remember that, as with most OCC databases, the less information provided, the better your search results will be.

You will usually search by legal description. Go to the bottom of this form and enter the section, township, and range. It is not necessary to enter the county if you know the legal description unless the property about which you are inquiring is in the panhandle. If so, choose the county. The database cannot differentiate between 4N-10E in Hughes County from 4N-10E in Texas County without knowing the county, even if you enter the meridian. If any portion of your legal description is a single digit number, add a leading zero.

OCC records are filed by surface hole location, however, you can search for horizontal wells by bottom hole location once the well completion report, Form 1002A, has been filed.

m.						
				Home		
Well Name/Numbe Well Name	er					Well Number
API Number API Number						
Ex: 35003; 3500300001; 3500	3000010000					
Select County	Section 17	Township	Range 10w	Meridian	Quarters	
Surface Hole Bottom	Ex: 29		Ex: 13E	Ex: IM		
Operator Name/Nu Operator Name	umber					Operator #
	Search					Clear

After entering your search criteria, click "Search" at the bottom of the screen. This will take you to the results screen where you will see an inventory of all the wells in the section.

				-										
				(n) H	ome									
														2
	API	Operator #	Well Name	Well #	Well Type	Status	SEC	TWP	RNG	м				-
Q	35017208930001	12487	BENNY PETERS	1	2DNC	AC	17	14N		Indian			-	NW4
-	3501720033	9998	DONALD ICE UNIT	1	GAS	PA	17	14N		Indian			CNW4	
-	3501720893	12487	BENNY PETERS	1	2DNC	AC	17	14N	10W	Indian				NW4
Q	3501720173	9998	ICE	1		PA	17	14N	10W	Indian		NE4	SW4	SW4
Q	3501723453	12487	HANSEN	1-17	GAS	PA	17	14N	10W	Indian	SW4	SW4	SW4	NE4
9	35017234530001	12487	HANSEN	1-17	GAS	PA	17	14N	10W	Indian	SW4	SW4	SW4	NE4
9	3501724065	21194	NADYNE ICE BURRUSS	1-17H		SP	17	14N	10W	INDIAN	SE	SW	SE	SW
9	35017247640000	21194	CLAYTON	1H-0904X		AC	17	14N	10W	IM	NE	NE	NE	NE
9	35017247640000	21194	CLAYTON	1H-0904X		AC	17	14N	10W	IM	NE	NE	NE	NE
9	35017249910000	21194	NADYNE ICE BURRESS	2H-1720X			17	14N	10W	IM	SE	NE	NE	NE
Char	nge page: <> Disc	playing page 1	of 2, items 1 to 10 of 17.											

To retrieve information about a particular well, click on the magnifying glass icon all the way on the left side of the line on which the well name appears. This should take you to a screen that displays the well operator and other basic well information. If it doesn't and you only see a larger image of the previous screen, hold down "Control" and "Alt" at the same time you click on the magnifying glass to override your pop-up blocker.

			Home			
Operator Name Well Name	ANADIAN	Well No	is Latitu	rs NE	NE	
		Permits Completio	ns Production	All Images		

You will see four buttons at the bottom of the page – "Permits", "Completions", "Production", and "All Images". Click "Production" to retrieve reported gas volumes if the well is classified as a gas well. Click any of the other buttons to retrieve well records pertaining to the well such as permit to drill, spud report, completion report, and plugging report.

Click "Home" at the top of the screen to conduct a new search.

If you need assistance, contact the Oil and Gas Public Assistance Department at (405) 521-2613.

		Home	
API Number 3501724764 Operator CIMAREX EN Name CLAYTON County CANADIAN OG Well AC Status AC	IERGY CO Operative Strength CO Operative Str	tor 21194 Legal 17 No. 21194 Location NC No. 1H-0904 Surface 24 Footages 24 Iass Latitude 0 Dist. 0	E NE NE NE
Production			
Annual Totals Select Year 201	7 Q Enter a 4 digit y	ear. ex. 2010	
Formation	Oil Totals	Gas Totals	Production Status
Formation MISSISSIPPIAN	0	Gas Totals 754493 In All Reporting Parties for th	ACTIVE
MISSISSIPPIAN	0 Total Volume Reported B Total Oil 0	754493 Y All Reporting Parties for th Total Gas 754493 Monthly Totals	ACTIVE ne Selected Year
Mississippian Month	0 Total Volume Reported B Total Oil 0 Oil Volume (bbls)	754493 (y All Reporting Parties for th Total Gas 754493 Monthly Totals Gas	ACTIVE ne Selected Year
MISSISSIPPIAN Month January	0 Total Volume Reported B Total Oil 0 Oil Volume (bbls) 0	754493 (y All Reporting Parties for th Total Gas 754493 Monthly Totals Gas 9121	ACTIVE ne Selected Year Volumes (mcf) 64
MISSISSIPPIAN Month January February	0 Total Volume Reported B Total Oil 0 Oil Volume (bbls) 0 0	754493 (y All Reporting Parties for th Total Gas 754493 Monthly Totals Gas 9121 8073	ACTIVE ne Selected Year Nolumes (mcf) 64 37
Mississippian Month January February March	0 Total Volume Reported B Total Oil 0 Oil Volume (bbls) 0 0 0 0 0	754493 y All Reporting Parties for th Total Gas 754493 Monthly Totals Gas 9121 807: 8751	ACTIVE The Selected Year Volumes (mcf) 64 37 90
Mississippian Month January February March April	0 Total Volume Reported B Total Oil O Volume (bbls) 0 0 0 0 0 0 0 0 0 0 0 0 0 0 0 0 0 0 0	754493 y All Reporting Parties for th Total Gas 754493 Monthly Totals Gas 9121 807: 8750 828	ACTIVE as Selected Year Volumes (mcf) 64 37 90 19
Mississippian Month January February March	0 Total Volume Reported B Total Oil 0 Oil Volume (bbls) 0 0 0 0 0	754493 y All Reporting Parties for th Total Gas 754493 Monthly Totals Gas 9121 807: 8751	ACTIVE as Selected Year Volumes (mcf) 64 37 90 19 80
Mississippian Month January February March April May June	0 Total Volume Reported B Total Oil O Volume (bbls) 0 0 0 0 0 0 0 0 0 0 0 0 0 0 0 0 0 0 0	754493 y All Reporting Parties for th Total Gas 754493 Monthly Totals Gas 9121 807: 8756 828 8380	ACTIVE as Selected Year volumes (mcf) 44 37 90 19 80 25
MISSISSIPPIAN Month January February March April May	0 Total Volume Reported B Total Oil O Volume (bbls) O O O O O O O O O O O O O O O O O O O	754493 y All Reporting Parties for th Total Gas 754493 Monthly Totals Gas 9121 807: 8751 828 8381 7942	ACTIVE AC
Mississippian Month January February March April May June July	0 Total Volume Reported B Total Oil O il Volume (bbls) O O O O O O O O O O O O O O O O O O O	754493 iy All Reporting Parties for th Total Gas 754493 Monthly Totals 912 807: 875 828 838 794 838	ACTIVE Selected Year Volumes (mcf) 64 37 90 19 25 98 48
Month January February March April May June July August	0 Total Volume Reported B Total Oil Oil Volume (bbls) O O O O O O O O O O O O O O O O O O O	754493 y All Reporting Parties for th Total Gas 754493 Monthly Totals Gas 912 807: 875 875 875 875 875 875 875 875	ACTIVE as Selected Year Volumes (mcf) 64 37 90 19 25 98 48 27
Mississippian Month January February March April May June July August September	0 Total Volume Reported B Total Oil Oil Volume (bbls) O O O O O O O O O O O O O	754493 y All Reporting Parties for th Total Gas 754493 Monthly Totals Gas 912 807: 875: 825: 838: 94: 804: 794: 804: 75: 804: 75: 804: 75: 804: 75: 804: 75: 804: 75: 804: 75: 804: 75: 804: 75: 804: 75: 805: 75: 805: 75: 805: 75: 805: 75: 805: 75: 805: 75: 805: 75: 805: 75: 805: 75: 805: 75: 805: 75: 805:	ACTIVE as Selected Year Volumes (mcf) 64 37 90 19 25 98 48 27

OCC OIL AND GAS DATA MINING INSTRUCTIONS

Use this database to look up operator and well information including historical gas production volumes.

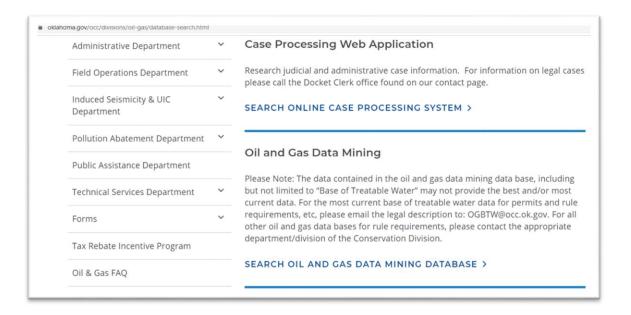
When you get to our home page, hold your cursor over the "Divisions" button at the top of the screen. Move your cursor down the menu to "Oil and Gas Conservation" and then click.

		AHOMA tion Commission				Search O
	About New:	s Complaints	Divisions	Dockets		
	Oklaho	oma Cor	Administra Services	tive, Judicial & Legislative	Oil and Gas Conservation	
1	11	1	Petroleum Transporta	Storage Tank tion	Public Utility	
	-		Upco	ming meetings	Sign Up For N	ews Alerts
	GIA		Commi Scopia	ssion meetings are available via	Get the latest agene by signing up	cy news and updates
		A		H LIVESTREAM NOW >	Enter your email a	iddress
	-	13			Sign Up	

On the next screen, on the left, click on "Database Search".

About News Complaints	Divis	sions Dockets
OCC > Divisions > Oil and Gas Conserva	ition	
Divisions		Oil and Gas Conservation
Administrative, Judicial & Legislative Services	~	
Oil and Gas Conservation	^	Sign up for alerts on proposed rule changes
Database Search		Get the latest info and updates, such as proposed draft changes, by signing up. Instructions for subscribing to Rules and Rulemaking.
Administrative Department	\sim	Enter your email address
Field Operations Department	~	
Induced Seismicity & UIC Department	~	Sign Up
Pollution Abatement Department	~	Chemical Disclosure Requirement
Public Assistance Department		Chemical disclosure requirements for hydraulic fracturing ingredients include a

On the next screen, scroll down and click on "Search Oil and Gas Data Mining Database".



At the top center of the next screen click on "Text Data Mining". To search for wells by legal description, enter the section, township, and range with a space between each criterion. If the section, township, or range is only one digit, insert a leading zero to make it a two digit number.

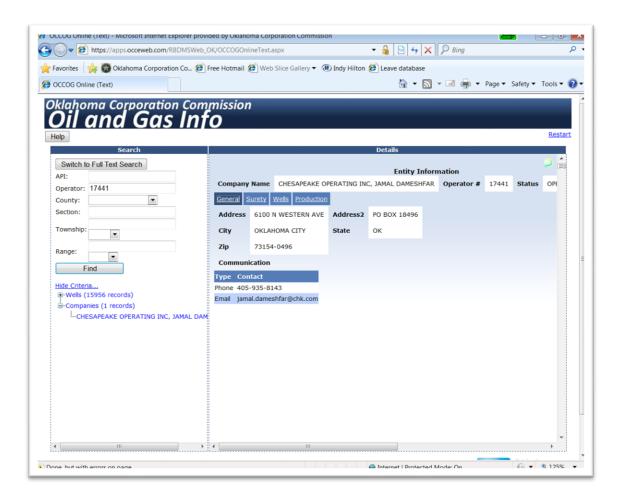
After entering your search criteria, click "Find". Then, click on "Sections (1 record), then, click on the legal description to display the well inventory for that section.

Section Inform	nation												
Section 17 1	N 10W												
Wells Productio	n												
API	Lease	Number	Туре	Status	Sec	Twp	Dir	Rng	Dir1	Q	QQ	QQQ	QQQQ
35017208930001	BENNY PETERS	1	2D NON COM	(AC) Drilled Not Plugged	17	14	Ν	10	W	NW4			
3501720893	BENNY PETERS	1	2D NON COM	(AC) Drilled Not Plugged	17	14	N	10	W	NW4			
35017247640000	CLAYTON	1H-0904X		(AC) Drilled Not Plugged	17	14	Ν	10	W	NE	NE	NE	NE
35017247640000	CLAYTON	1H-0904X		(AC) Drilled Not Plugged	17	14	N	10	W	NE	NE	NE	NE
3501720033	DONALD ICE UNIT	1	GAS	(PA) Well Drilled and Plugger	d 17	14	Ν	10	W	SE4	CNW4	1	
3501723453	HANSEN	1-17	GAS	(PA) Well Drilled and Plugger	d 17	14	N	10	W	NE4	SW4	SW4	SW4
35017234530001		1-17	GAS	• •		14	Ν	10	W	NE4	SW4	SW4	SW4
3501720173	ICE	1		(PA) Well Drilled and Plugger	d 17	14	N	10	W	SW4	SW4	NE4	
35017249910000		2H-1720X			17	14	Ν	10	W	NE	NE	NE	SE
35017249910000		2H-1720X			17	14	N	10	W	NE	NE	NE	SE
		1-17H		(SP) SPUDDED WELL	17	14	Ν	10	W	SW	SE	SW	SE
35017249920000		1H-1720X			17	14	Ν	10	W	NE	NE	NE	SE
35017249930000		2H-1720X			17	14	Ν	10	W	NE	NE	NW	NE
35017249930001		2H-1720X		(AC) Drilled Not Plugged	17	14	N	10	W	NE	NE	NW	NE
35017249930001		2H-1720X		(AC) Drilled Not Plugged	17	14	Ν	10	W	NE	NE	NW	NE
35017249930000		2H-1720X			17	14	Ν	10	W	NE	NE	NW	NE
35017249920000		1H-1720X			17	14	Ν	10	W	NE	NE	NE	SE
	Section 17 14 Wells Production Export List 0 350172.0893 350172.0893 350172.0494 350172.0893 350172.0494 350172.0494 350172.0491 350172.0491 350172.0491 000 350172.0491 000 350172.0491 000 350172.0492 000 350172.0493 000 350172.0493 000 350172.0493 000 350172.0493 000 350172.0493 000 350172.0493 000 350172.0493 000 350172.0493 000 350172.0493 000 350172.0493 000 350172.0493 000	Section 17 14N 10W Wells Production Export List Image: Comparison of the section	Section 17 14N 10W Weis Production Export List Construction 35017209530001 BENNY PETERS 1 35017205930001 BENNY PETERS 1 35017247540000 CLAYTON 1H-0904X 35017247540000 CLAYTON 1H-0904X 35017247540000 CLAYTON 1H-0904X 3501724353 DORALD ICE UNIT 1 35017249510000 2H-1720X 35017249510000 2H-1720X 35017249510000 2H-1720X 3501724951000 2H-1720X 35017249510000 2H-1720X 3501724950000 2H-1720X 3501724950000 2H-1720X 3501724950000 2H-1720X 35017249530001 2H-1720X 35017249530001 2H-1720X	Section 17 14N 10W Weis Production Number Type Export List Image: Comparison of the system of t	Section 17 14N 10W Wells Production Export List Image: Comparison of the section of t	Section 17 14N 10W Weils Production Export List Control of the section of the secti	Section 17 14N 10W Wells Production Export List Control of the section of the secti	Section 17 14H 10W Wells Production Production Section Section Section Type Status Section Type Status Section Type Lass API Lease Number Type Status Section Type Status Section Type Item Section Item S	Section 17 14N 10W Weig Production Dir Api Lease Number Type Status Sec Twp Dir Rng 35017203930001 BENNY PETERS 1 2D NON COM (AC) Dniled Not Plugged 17 14 N 10 3501720393001 BENNY PETERS 1 2D NON COM (AC) Dniled Not Plugged 17 14 N 10 3501720393001 BENNY PETERS 1 2D NON COM (AC) Dniled Not Plugged 17 14 N 10 350172030001 BENNY PETERS 1 2D NON COM (AC) Dniled Not Plugged 17 14 N 10 350172030001 LAYTON 1H-0904X (AC) Dniled Not Plugged 17 14 N 10 35017203023 DORALD ICE UNIT GAS (PA) Weil Dniled and Plugged 17 14 N 10 35017234530001 HAYSEN 1-17 GAS (PA) Weil Dniled and Plugged 17 14 N 10 35017249310000 2H-1720X	Section 17 14N 10W Weiß Production Export List Oral Constrained No 0/r Ray O/r Ray D/r Ray D/r Ray D/r W Solit Solit Solit Solit Solit Solit Solit Solit Solit Ray I I I I W I W I W I W Solit Solit Solit Ray I I I I GAS I	Section 17 14N 10W Weiß Production Export List Control Contro Control Control	Section 17 14H 10W Weiß Production Export List Control 12 2D Non Control Control Non Pirt Q Q Q 2501220853 BENNY PETERS 1 2D NON COM (AC) Dniled Not Plugged 17 14 N 10 W NW4 3501720653 BENNY PETERS 1 2D NON COM (AC) Dniled Not Plugged 17 14 N 10 W NW4 35017200532 DONALD ICE VITON 1H-9904X (AC) Dniled Not Plugged 17 14 N 10 W NE NE 35017200532 DONALD ICE VITON 1H-9904X (AC) Dniled Not Plugged 17 14 N 10 W NE NE 35017200532 DONALD ICE VITON 1H-9904X (AC) Dniled Not Plugged 17 14 N 10 W NE 4 Svita 35017200532 DONALD ICE VITON 1-17 GAS (PA) Weil Dniled and Plugged 17 14	Section 17 14N 10W Weig Production Export List Color Number Type Status Sec Twp Dir Rug Dir Q QQ QQ QQ 35017203930018 ENNY PETERS 1 2D NON COM (AC) Dniled Not Plugged 17 14 N 10 W NW4 35017203930018 ENNY PETERS 1 2D NON COM (AC) Dniled Not Plugged 17 14 N 10 W NW4 3501720393001 ADNALD CLAYTON 1H-0904X (AC) Dniled Not Plugged 17 14 N 10 W NE NE NE 35017203033 DONALD ICE UNIT GAS (PA) Weil Dniled and Plugged 17 14 N 10 W NE NE NE 35017203033 DONALD ICE UNIT GAS (PA) Weil Dniled and Plugged 17 14 N 10 W NE NE NE 35017203000 2H-1720X (PA) Weil Dniled and Plugged 17 14 N 10 W NE NE NE 35017249510000 2H-1720X

You can also click "Switch to Advanced Filter" to use more specific search functions. To look up a well operator in order to get their contact or other information, the easiest way is to enter their operator number which can be retrieved from the Active Oil and Gas Operator Directory.

Enter an operator number in the appropriate field and click "Find"

Because a company's well number is associated with all its wells, all the wells come up in the search results but click on the link to "Companies" then the company name to get company information.



To look up information about a particular well, enter the well's API number or the legal description. It's often best to search by legal description because most royalty owners don't know their wells' API numbers and if there is more than one well in your section you can pull them all up at once. Searching by API number will only pull up one well.

From the same screen we used in the previous exercise to look up well operator information, enter a section, township, and range in the appropriate fields and click "Find." Click on the "+" to display the wells. Click on the well you are interested in. There is a glitch with the database here. As you can see, sometimes the well name is not displayed, but the API# and the well number are. Also, sometimes there is more than one entry for the same well. If you are looking for gas production volumes and don't find them under one entry, try the other one.

		D										
Switch to	o Full Text Search										Well I	nformati
API:		API Well #	35	0172476400	00 N	ame CLAYT	ON Total D	epth	Current	t Operator	CIMAREX ENERGY CO	Gas Re
Operator:		Location Co	nstru	ction Prod	uction	Injection						
County:	•	Section	17	TWP	14N	RNG	10W	Latitude	0			
Section:	17											
Township:	14	Longitude	0	Elev Gr	0	County	CANADIAN	NS Feet	240			
ronnonp.	North V	From N/S	Ν	EW Feet	230	From E/W	E					
Range:	10											
	West •											
F	ind											
-350 -350 -350 -350 -350 -350 -350 -350	11720033 DONALD ICE UNIT-1 17-14N-5 11720033 DONALD ICE UNIT-1 17-14N-5 11720893 BENNY PETERS-1 17-14N-10W 11720893 0001 BENNY PETERS-1 17-14N-10W 11723453 HANSEN-1-17 17-14N-10W:NS 117234530001 HANSEN-1-17 17-14N-10 11724065 NADYINE ICE BURRUSS-1-17H 117249910000-2H-1720X 17-14N-10W:NS 117249910000-2H-1720X 17-14N-10W:NS 117249930000-2H-1720X 17-14N-10W:NS 117249930000-2H-1720X 17-14N-10W:NS 117249930000-2H-1720X 17-14N-10W:NS 117249930000-2H-1720X 17-14N-10W:NS 117249930000-2H-1720X 17-14N-10W:NS 117249930001-2H-1720X 17-14N-10W:NS 11744000000-2H-1720X 17-14N-10W:NS 117440000000											
	017249930001-2H-1720X 17-14N-10W:I											Der

From here you can click on the operator name to display their contact information or click on "Production" to obtain historical gas production volumes for the well. The Clayton #1H-0904X is a relatively new well but gas volumes are available for some older wells back to the 1980s. This information can be exported to various types of spreadsheets and saved by clicking the printer icon next to "Export List".

Cuitch t	o Full Text Search								Woll In	formation
API:	o Full Text Search	ı I.	PI Well #	35017247640	000 Nam	CLAYTON	Total Depth	Current Operator	CIMAREX ENERGY CO	Gas Repo
Operator:								content operator		das nepe
County:			ocation Con	struction Pro	duction Inj	ection				
	17	1	xport List	4						
Section:		8								
Township:	14	M	onth Year	Formation	Product	ProductionA	mount			
	North	12	2 2017	MISSISSIPPLA	AN Gas	23				
Range:	10	11	2017	MISSISSIPPIA	AN Gas	0				
	West •	10	2017	MISSISSIPPIA	AN Gas	15982				
F	find	9	2017	MISSISSIPPIA	AN Gas	73527				
Hide Criter	ria	8	2017	MISSISSIPPIA	AN Gas	78748				
B-Wells (12 records)	7	2017	MISSISSIPPIA	AN Gas	80498				
-350	01720033 DONALD ICE UNIT-1	17-14N-1 6	2017	MISSISSIPPIA	AN Gas	79425				
-350	01720173 ICE-1 17-14N-10W:S	W4SW4N 5	2017	MISSISSIPPIA	AN Gas	83880				
-350	01720893 BENNY PETERS-1 17-	-14N-10W 4	2017	MISSISSIPPIA	AN Gas	82819				
-350	017208930001 BENNY PETERS-	1 17-14N 3	2017	MISSISSIPPIA	AN Gas	87590				
-350	01723453 HANSEN-1-17 17-14	N-10W:NE 2	2017	MISSISSIPPIA	AN Gas	80737				
-350	017234530001 HANSEN-1-17 1	7-14N-10 1	2017	MISSISSIPPIA	N Gas	91264				
-350	01724065 NADYNE ICE BURRUS	S-1-17H 12	2016	MISSISSIPPIA	AN Gas	93057				
-350	017247640000 CLAYTON-1H-09	04X 17-1 11	2016	MISSISSIPPIA	AN Gas	92324				
-350	017249910000-2H-1720X 17-1	4N-10W:1 10	2016	MISSISSIPPIA	AN Gas	65886				
-350	017249920000-1H-1720X 17-1	4N-10W:1 9	2016	MISSISSIPPIA	AN Gas	98468				
	017249930000-2H-1720X 17-1			MISSISSIPPIA		116092				
-350	017249930001-2H-1720X 17-1		2016	MISSISSIPPIA	AN Gas	130157				
		6	2767 757	MISSISSIPPIA		133669				
(5 ا	2016	MISSISSIPPIA	AN Gas	147217				

OCC CASE PROCESSING DATABASE INSTRUCTIONS

This database is used to look up OCC causes, applications, orders, hearing dispositions, etc.

When you get to our home page, hold your cursor over the "Divisions" button at the top of the screen. Move your cursor down the menu to "Oil and Gas Conservation" and then click.

	X	OKLA Corporation	HOMA				Search D
	About	News	Complaints	Divisions	Dockets		
	Okl	ahor	na Cor	Administrat Services	ive, Judicial & Legislative	Oil and Gas Conservation	
1	1	1	Z		Storage Tank	Public Utility	
		and the owner of the local division of the l		Transportat	ion		
	1		A REAL	Upco	ming meetings	Sign Up For N	lews Alerts
	Allen !	0		Commis Copia	ssion meetings are available via	Get the latest agen by signing up	cy news and updates
	-		<u>A</u>	WATC	H LIVESTREAM NOW >	Enter your email	address
	-	-	No and No			Sign Up	
		0	1				

On the next screen, on the left, click on "Database Search".

About News Complaints	Divisions Dockets
OCC > Divisions > Oil and Gas Conserv	ation
Divisions	Oil and Gas Conservation
Administrative, Judicial & Legislative Services	v
Oil and Gas Conservation	Sign up for alerts on proposed rule changes
Database Search	Get the latest info and updates, such as proposed draft changes, by signing up.
Administrative Department	 Enter your email address
Field Operations Department	×
Induced Seismicity & UIC Department	↓ Sign Up
Pollution Abatement Department	 Chemical Disclosure Requirement
Public Assistance Department	Chemical disclosure requirements for hydraulic fracturing ingredients include al

On the next screen, scroll down and click on "Search Online Case Processing System".

Divisions	Database Search
Administrative, Judicial & Legislative Services	V
Oil and Gas Conservation	VIEW INSTRUCTION MANUAL >
Database Search	
Administrative Department	 Case Processing Web Application
Field Operations Department	 Research judicial and administrative case information. For information on legal cas please call the Docket Clerk office found on our contact page.
Induced Seismicity & UIC Department	SEARCH ONLINE CASE PROCESSING SYSTEM >

Once you have entered the database, you can search by case number, order number, legal description, case types, party name, and/or a date range. Please note the helpful tips at the top of the page.

Case Processing Online
Oklahoma Corporation Commission's Online Case Processing System
Tips:
Case Type must be used with another search parameter Party Type must be used with Party Name County must be used with another search parameter Relief Sought must be used with Case Type search parameter
Case Number : Case Types: Order Number: Relief Sought:
Section: Township: Range: County:
Party Name: Party Type:
Filing Date: From: To:
Search Clear

After you enter your parameters and click the "Search" button, results should appear below. Next, click on the small box to the left of the desired case to retrieve specific information related to that case.

Cas	se Proces	ssing	g Onlir	ie		
Oklahom	a Corporation Comm	ission's On	ine Case Process	sing System		
Fips:						
Party Typ County n	e must be used with ar pe must be used with P nust be used with anotl ught must be used with	arty Name her search p	arameter			
Case Nu Section: Party Na Filing Da	35 Township:	Case Typ : 14N	Range: 15W To:	Order Number: Rel	ief Sought:	
	Case Number	Sub	Case Type	Case Name	Filing Date	
	201706525	0	CD	PALOMA PARTNERS IV, LLC	9/27/2017 12:00:00 AM	Link to Imaging
	201706526	0	CD	PALOMA PARTNERS IV, LLC	9/27/2017 12:00:00 AM	Link to Imaging
	201706527	0	CD	PALOMA PARTNERS IV, LLC	9/27/2017 12:00:00 AM	Link to Imaging
	201800916	0	CD	MEP OPERATING, LLC	1/29/2018 12:00:00 AM	Link to Imaging
	201801635	0	CD	CITIZEN ENERGY II, LLC	2/23/2018 12:00:00 AM	Link to Imaging
	201801636	0	CD	CITIZEN ENERGY II, LLC	2/23/2018 12:00:00 AM	Link to Imaging
	201801637	0	CD	CITIZEN ENERGY II, LLC	2/23/2018 12:00:00 AM	Link to Imaging
	201901243	0	CD	CITIZEN ENERGY III, LLC	2/26/2019 12:00:00 AM	Link to Imaging
	201901244	0	CD	CITIZEN ENERGY III, LLC	2/26/2019 12:00:00 AM	Link to Imaging

Once you have clicked on the box next to the case you are looking for, further information should populate below, including the ability to search case information, hearing dates, docket information (all filed documents and event data), order numbers, and parties. Viewing of documents filed in a specific case can be achieved by clicking on "Link to Imaging" to the right of each case listed. You may click on the back arrow at the top of the imaging results page to return to your list of cases.

If you need assistance navigating the database, contact the Oil and Gas Public Assistance Department at (405) 521-2613.

	Case Number	Sub	Case Type	Case Name			Filing D	Date			
	201706525	0	CD	PALOMA PA	RTNERS IV, LLC		9/27/2	017 12:00:00 AM	Link to In	maging	
)	201706526	0	CD	PALOMA PA	RTNERS IV, LLC		9/27/2	017 12:00:00 AM	Link to In	maging	
)	201706527	0	CD	PALOMA PA	RTNERS IV, LLC		9/27/2	017 12:00:00 AM	Link to In	Link to Imaging	
)	201800916	0	CD	MEP OPERAT	TING, LLC		1/29/2	018 12:00:00 AM	Link to In	Link to Imaging	
]	201801635	0	CD	CITIZEN ENE	RGY II, LLC		2/23/2	018 12:00:00 AM	Link to In	maging	
	201801636		CD	CITIZEN ENE	RGY II, LLC			018 12:00:00 AM	Link to Ir	maging	
	201801637	0	CD	CITIZEN ENE	CITIZEN ENERGY II, LLC			018 12:00:00 AM	Link to In	maging	
)	201901243	0	CD	CITIZEN ENE	CITIZEN ENERGY III, LLC			019 12:00:00 AM	Link to In	maging	
]	201901244	0	CD	CITIZEN ENE	CITIZEN ENERGY III, LLC			019 12:00:00 AM	Link to In	maging	
]	201901245	0	CD	CITIZEN ENE	RGY III, LLC		2/26/2	019 12:00:00 AM	Link to In	<u>maging</u>	
4 4	e Info Hearing	s Doct		Parties						11 items in 2 page	
Party	1	Party 1 Typ	e Party 2	Party 2 Type	Title	Location	County	Division	Admin/Judicial	Disposition	
CITIZ	EN ENERGY II, LLC	APP			SEC 26 &	TULSA	CUSTER	OIL & GAS DIV.	JUDICIAL CASE	CLOSED	

OCC IMAGED RECORDS DATABASE INSTRUCTIONS

This database is used to retrieve copies of imaged Commission records including well records, orders, applications, oil production reports, electric logs, etc.

When you get to our home page, hold your cursor over the "Divisions" button at the top of the screen. Move your cursor down the menu to "Oil and Gas Conservation" and then click.

	**	OKLA! Corporation	HOMA Commission				Se	arch O
	About	News	Complaints	Divisions	Dockets			
	Okl	ahor	na Cor	Administrat Services	ive, Judicial & Legislative	Oil and	d Gas Conservation	
1	2	1	Z		itorage Tank	Public	Utility	
		and the local division of the local division		Transportat	ion			
	1		A REAL	Upco	ming meetings		Sign Up For News	Alerts
	alle 1	0		Commis Commis	sion meetings are available via		Get the latest agency new by signing up	s and updates
	-			WATC	H LIVESTREAM NOW >		Enter your email addres	S
	-	100	3				Sign Up	

On the next screen, on the left, click on "Database Search".

oklahoma.gov/occ/divisions/oil-gas.html About News Complaints	Divisi	ons Dockets
OCC > Divisions > Oil and Gas Conserva	ation	
Divisions		Oil and Gas Conservation
Administrative, Judicial & Legislative Services	~	
Oil and Gas Conservation	^	Sign up for alerts on proposed rule changes
Database Search		Get the latest info and updates, such as proposed draft changes, by signing up. Instructions for subscribing to Rules and Rulemaking.
Administrative Department	~	Enter your email address
Field Operations Department	~	
Induced Seismicity & UIC Department	~	Sign Up
Pollution Abatement Department	~	Chemical Disclosure Requirement
Public Assistance Department		Chemical disclosure requirements for hydraulic fracturing ingredients include all n

On the next screen, scroll down and click on "Access the OCC Imaged Documents Directory Here".

OII & Gas FAQ	
Oil and Gas Conservation Division Departments	Well Browse Database
Oil and Gas Data Files	Search for old and new well information in the "New Well Browse Database". For information on wells please call the Oil and Gas division's Well Records at 405
County Table	521-2271.
Hydraulic Fracturing Information	SEARCH THE WELL BROWSE DATABASE >
General Geology of Oklahoma	
Energy Related Sites	Access the OCC Imaged Documents Directory Here
Publications	

The next screen contains a list of the types of records that are imaged. Select the type of document you want to look at - usually "Oil and Gas Well Records" for completion and plugging reports, "OAP Orders and Case Files" for orders and applications such as pooling, spacing, etc., or "Oil and Gas Production" for oil volumes.

~	Oil and Gas Production
~	
	Oil and Gas Well Records Forms
	Oil and Gas Well Logs
^	Oil and Gas Unitization
	Oil and Gas 1040 Forms
	UIC 1012, 1072, and 1075 Forms
~	UIC 1014 Forms
	OAP Orders and Case Files
	PUD Tariffs
	PUD Telecom Promotions

To find a copy of a well record including permit-to-drill, spud report, completion report, plugging report, change of operator, choose "Oil and Gas Well Records Forms". For well records there are several different search criteria. As with all OCC databases, providing too much information can affect the accuracy of your search results, however, it's often helpful to enter the legal description and the form number if you want to limit your search to just permits-to-drill or just completion reports. To search by legal description, run all the digits together as shown in the example on the screen. Enter your search criteria and click "Search".

Home		
OCC Imaging -	OG Well Recor	ds
Form #	1002A	Choose Form # from the drop down box
Legal Location	1613n11w Check to exclude EC	example: 0711N10E or 1201N24ECM M Legal Locations
API #		example: 00724967
Well Name		example: "Hudson 1-12" or "hudson"
Operator #		example: 01701-0 or 01701
District #		• example: 1
Effective/Approved Date	to	example: 1/1/2001 or 1/1/2001 to 1/31/2001
Scan Date	to	example: 1/1/2001 or 1/1/2001 to 1/31/ 2001
Type in your search crit Search	eria then click the "Searc Clear	h" button.

When the list of records appears it may be necessary to view several of them to locate the record you are looking for. Some wells will be identified by a combination of well name, API number, quarter section, form number, etc. Click on the blue ID number to the left of the item you are interested in and an image of the document will appear.

You can customize your search by using the wild card, "%", in place of section number or other information and by including a date range in the "Effective/Approved Date" field. Use this format for dates : 1/1/2015.

Form #		1002A		Choose Form #	from the drop de	own box		
Legal Locat	on	1613n1	1w	example: 0711N	N10E or 1201N2	4ECM		
		Chec	k to exclude ECM	Legal Locations				
API #				example: 00724	1967			
Well Name				example: "Huds	son 1-12" or "hu	dson"		
Operator #				example: 0170	1-0 or 01701			
District #			-	example: 1				
Effective/Aj	oproved	Date	to	example: 1/1/2	001 or 1/1/2001	to 1/31/2001		
Effective/Aj Scan Date	proved	Date	to to	example: 1/1/20				
Scan Date			to	example: 1/1/20				
Scan Date	ir search	n criteria then		example: 1/1/20				
Scan Date Type in yo	ur search	n criteria then	to	example: 1/1/20				
Scan Date Type in yo Search	ur search	n criteria then	to	example: 1/1/20				
Scan Date Type in yo Search Page 1 of 1	ir search	n criteria then	to click the 'Search' Clear Found	example: 1/1/20			Eff/Test_Date	e <u>ScanDate</u>
Scan Date Type in yo Search Page 1 of 1 1	r search 5 <u>Form</u>	n criteria then	to to the 'Search' Clear Found	example: 1/1/20 button.	001 or 1/1/2001	to 1/31/ 2001	<u>Eff/Test_Data</u> 7/11/1975	e <u>ScanDate</u> 2/25/2000
Scan Date Type in yo Search Page 1 of 1 1 ID	r search 5 <u>Form</u> 1002A	n criteria then	to to to the 'Search' Clear Found tion CSE4	example: 1/1/20 button.	001 or 1/1/2001 <u>Well_Name</u>	to 1/31/ 2001		
Scan Date Type in yo Search Page 1 of 1 1 <u>ID</u> <u>1279293</u>	r search 5 <u>Form</u> 1002A 1002A	a criteria then	to to to the 'Search' Clear Found CCSE4	example: 1/1/20 button. <u>API</u> 01120548	001 or 1/1/2001 Well_Name No Data	to 1/31/ 2001	7/11/1975	2/25/2000
Scan Date Type in yo Search Page 1 of 1 1 <u>10</u> 1279293 1284246 1287295	r search 5 Form 1002A 1002A 1002A	n criteria then	to to to the 'Search' Clear Found CCSE4	example: 1/1/20 button. <u>API</u> 01120548 01120548	Well_Name No Data No Data No Data	to 1/31/ 2001	7/11/1975 3/12/1979	2/25/2000 2/25/2000
Scan Date Type in yo Search Page 1 of 1 1 <u>10</u> 1279293 1284246 1287295	ur search 5 Form 1002A 1002A 1002A	n criteria then Documents I 1613N11W 1613N11W 1613N11W 1613N11W	to to to the 'Search' Clear Found Clear CSE4 CSE4 CSE4 CSE4 CSE4 CSE4 CSE4 CSE4	example: 1/1/20 button. 01120548 01120548 01121499 011233110000	Well_Name No Data No Data No Data	to 1/31/ 2001 Operator_#	7/11/1975 3/12/1979 9/11/1980	2/25/2000 2/25/2000 2/25/2000

To search for an order or application go to "OAP Orders and Case Files" and enter the order number or the cause number. When searching by cause number it is important to also complete the field "Case Type", usually CD for oil and gas. This database contains all Commission records including transportation and public utilities, not just oil and gas, and sometimes the same case number might be assigned to different case types. Searching by cause number will retrieve all the documents in the case file including the order, if it has been issued. Searching by order number will only retrieve the order.

Documents can be saved and printed.

Case #	2014005		example: 2			
Docket Co	de		example: <u>S</u>	ee here fo	r full list of	docket code
Case Type	cd		example:	See here fo	or full list of	f case types
Order #			example: 4	12345		
Date		to	example: 1	l/1/2001 o	r 1/1/2001 t	to 1/31/2001
Scan Date		to	example: 1	l/1/2001 o	r 1/1/2001 t	to 1/31/2001
Type in you	ur search crit	eria then click t	the 'Search' bi	utton.		
Search		Clear				
Page 1 of 1	9 D	ocuments Found	d			
	9 D	ocuments Found	d			
Page 1 of 1 1 ID	9 D	Docket Code		Order #	Date	<u>ScanDate</u>
1 ID		Docket Code		<u>Order #</u> 0		<u>ScanDate</u> 1/28/2014
1 ID 5071574	Case #	Docket Code AFFDAV	Case Type		1/28/2014	
1 <u>ID</u> 5071574 5070797	<u>Case #</u> 201400514	Docket Code AFFDAV APPLIC	Case Type CD	0	1/28/2014 1/22/2014	1/28/2014
1 <u>ID</u> 5071574 5070797 5076360	<u>Case #</u> 201400514 201400514	Docket Code AFFDAV APPLIC EXIBIT	Case Type CD CD	0 0	1/28/2014 1/22/2014 2/11/2014	1/28/2014 1/27/2014
1 <u>ID</u> 5071574 5070797 5076360 5076364	Case # 201400514 201400514 201400514	Docket Code AFFDAV APPLIC EXIBIT EXIBIT	Case Type CD CD CD	0 0 0	1/28/2014 1/22/2014 2/11/2014 2/11/2014	1/28/2014 1/27/2014 2/11/2014
1 ID 5071574 5070797 5076360 5076364 5076372	Case # 201400514 201400514 201400514 201400514	Docket Code AFFDAV APPLIC EXIBIT EXIBIT EXIBIT	Case Type CD CD CD CD CD	0 0 0 0	1/28/2014 1/22/2014 2/11/2014 2/11/2014 2/11/2014	1/28/2014 1/27/2014 2/11/2014 2/11/2014
1 ID 5071574 5070797 5076360 5076364 5076372	Case # 201400514 201400514 201400514 201400514 201400514	Docket Code AFFDAV APPLIC EXIBIT EXIBIT EXIBIT NOTICE	Case Type CD CD CD CD CD CD CD	0 0 0 0 0	1/28/2014 1/22/2014 2/11/2014 2/11/2014 2/11/2014 1/22/2014	1/28/2014 1/27/2014 2/11/2014 2/11/2014 2/11/2014
1 <u>ID</u> <u>5071574</u> <u>5070797</u> <u>5076360</u> <u>5076364</u> <u>5076372</u> <u>50798507</u>	Case # 201400514 201400514 201400514 201400514 201400514 201400514	Docket Code AFFDAV APPLIC EXIBIT EXIBIT EXIBIT NOTICE ORDER	Case Type CD CD CD CD CD CD CD CD	0 0 0 0 0 0	1/28/2014 1/22/2014 2/11/2014 2/11/2014 2/11/2014 1/22/2014 2/14/2014	1/28/2014 1/27/2014 2/11/2014 2/11/2014 2/11/2014 1/28/2014
1 <u>ID</u> <u>5071574</u> <u>5070797</u> <u>5076360</u> <u>5076364</u> <u>5076372</u> <u>50798507</u> <u>5077399</u>	Case # 201400514 201400514 201400514 201400514 201400514 201400514 201400514	Docket Code AFFDAV APPLIC EXIBIT EXIBIT EXIBIT NOTICE ORDER PUBLIC	Case Type CD CD CD CD CD CD CD CD CD CD	0 0 0 0 0 0 621663	1/28/2014 1/22/2014 2/11/2014 2/11/2014 2/11/2014 1/22/2014 2/14/2014 1/28/2014	1/28/2014 1/27/2014 2/11/2014 2/11/2014 2/11/2014 1/28/2014 2/14/2014

Although oil production volumes are not posted on the "Well Browse" or "Data Mining" databases, it is possible to obtain oil volumes in the "Imaged Records" database because all Form 300R reports submitted by the oil purchasers are imaged. From the list of types of imaged records, choose "Oil and Gas Production." You will need two pieces of information about your lease to look up oil production, the purchaser number of the oil purchasers for the well or lease and the Production Unit Number (PUN) assigned to the well or lease by the Oklahoma Tax Commission. Both of these numbers can be found on the OTC website which we will review later.

To search for oil production, choose Form 300R in the first field of the search screen and enter the purchaser number in the appropriate field. Do not confuse purchaser number with operator number.

Home		
OCC Imag	ging - Oil & Gas	Production
Form #	300R -	Select Form # from drop down box
Production Date		example: 01/2004
Purchaser #	21108	example: 01079-0 or 01079 or 1079
Allowable Year		example: 2004
Operator #		example: 01079-0 or 01079 or 1079
Effective Date	to	example: 1/1/2001 or 1/1/2001 to 1/31/2001
Type in your sear Search	ch criteria then click the Clear	"Search" button.
Home		

Click "Search" to obtain a list of Form 300R reports submitted by the purchaser you chose. Look at the second column to find the production month you want to search. Usually, all the January reports for all years are sorted together, then February, etc. Sometimes they are not so you may need to search a little bit for your record.

Click on the blue I.D. number in the column to the left of the date you are interested in to open the record.

Searc	h	Clear		
Page 1 of 5	206	Documents Fo	ound	
1 <u>2 3 4 5</u>				
D	Prod Date	Purchaser #	Effective Date	Form #
1796434	01/05	21108-0	6/22/2005	300R
<u>398608</u>	01/2002	21108-0	4/11/2003	300r
1727613	01/2003	21108-0	4/5/2004	300R
330446	01/2003	21108-0	11/24/2003	300R
330447	01/2003	21108-0	11/24/2003	300R
335073	01/2003	21108-0	12/24/2003	300R
1727611	01/2004	21108-0	4/5/2004	300R
1723550	01/2004	21108-0	2/26/2004	300R
1783102	01/2005	21108-0	3/21/2005	300R
1798113	01/2005	21108-0	7/6/2005	300r
2658611	01/2006	21108-0	3/21/2006	300R
3167127	01/2007	21108-0	3/20/2007	300R
3661700	01/2008	21108-0	3/19/2008	300R
4073196	01/2009	21108-0	3/26/2009	300R
50058133	01/2010	21108-0	3/25/2010	300R
50076258	01/2010	21108-0	4/20/2010	300R
50253862	01/2011	21108-0	3/18/2011	300R
50472108	01/2012	21108-0	3/20/2012	300R
50666145	01/2013	21108-0	3/19/2013	300R
1796433	02/05	21108-0	6/22/2005	300R
330445	02/2003	21108-0	11/24/2003	300R
335074	02/2003	21108-0	12/24/2003	300R

Most Form 300R reports look similar to this one submitted by Sunoco. They are sorted by PUN and may or may not reflect the well or operator name. In most cases, the reports are listed numerically by PUN. Look down the list until you find the PUN for your well or lease to get the monthly volume. Repeat the process to obtain production volumes for another well or month.

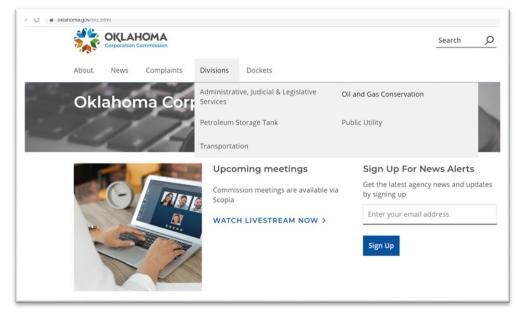
If you need assistance navigating the database, contact the Oil and Gas Public Assistance Department at (405) 521-2613.

P 0 BOX 50		MONTHLY PRODUCTION DECEMB			G # 21108
SUGAR LAND	TX 77487 SUNOCO SUNO PROP SUB	O OKLAHOMA PRODUCTION UNIT #	OKLA GF OPER#	PAGE ROSS VOLUME	# 1 TRAN CODE
	000157 0000	003 002938 0 0000	16896	177.00	1
	404159 0014	003 011254 0 1367	19927	200.94	1
	871729 0000	003 011265 0 0000	19927	159.18	1
	816975 0011	003 019951 0 0338	22182	211.01	1
	836830 0000	003 020196 0 0000	18119	150.41	1
	006087 0000	003 021619 0 0000	19904	76.01	1
	006102 0000	003 021629 0 0000	19904	172.31	1 .
	964223 0000	003 021630 0 0000	19904	180.44	1
	006095 0000	003 021631 0 0000	19904	76.65	1
	006094 0000	003 021632 0 0000	19904	29.53	1
	006093 0000	003 021633 0 0000	19904	20.09	1
	964727 0000	003 021634 0 0000	19904	177.66	1
	968361 0000	003 021635 0 0000	19904	12.04	1
	006092 0000	003 021639 0 0000	19904	22.72	1
	006097 0000	003 021640 0 0000	19904	6.49	1

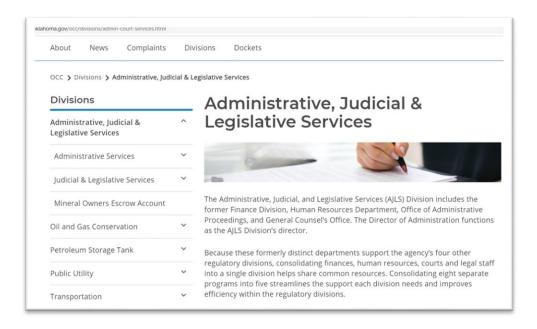
MINERAL OWNER ESCROW ACCOUNT OWNER SEARCH

The Mineral Owner Escrow Account was created to monitor and maintain bonuses and royalties owed to unlocatable pooling respondents. MOEA funds that are received at the Oklahoma Corporation Commission are remitted to the Unclaimed Property Department at the Oklahoma State Treasurer's Office. They are held there until they are claimed by the rightful owners. Escheated funds are reported by owner name, therefore, the MOEA Owner Search database can be searched by name to locate pooling revenue.

When you get to our home page, hold your cursor over the "Divisions" button at the top of the screen. Move your cursor down the menu to "Administrative, Judicial & Legislative Services" and then click.



On the next screen, on the left, click on "Mineral Owners Escrow Account".



From the next screen, click on "Escrow Account Owner Search", which is the bottom option in the middle.

OKLAHOMA Corporation Commission			Search
About News Complaints	Divisions	Dockets	
Occ > Divisions > Administrative, ju	uiciai & Legislativ	ve Services > Mineral Owners Escrow Acco	unc
Divisions Administrative, Judicial & Legislati Services	ve ^	lineral Owners I	Escrow Account
Administrative, Judicial & Legislati	ve ^ Res	crow Account Rules	Escrow Account
Administrative, Judicial & Legislati Services	ve ^ Res	sources	Escrow Account

Type in the name you wish to search and click "Search". The results will be a list of owners for whom royalties and/or pooling bonuses have been reported to the Mineral Owner Escrow Account. You can click on the order number or operator information for additional data.

In addition to the search field in which you enter the name, there is a link to a very good "FAQ" and a "Help" feature that shows you the format to use to enter the name. The telephone number to the MOEA is (405) 521-4499.

		Minera	l Own	ers Es	scrow A	Accou	unt	
			Ente	er owner	name			
		BOWIE						
		Last Name (R	lequired) ains with	C Ends wit	First Name (C			
			jino mun	Search				
	Eroquo	ntly Asked C	Junctions	- Help			laim funds?	
	Tieque	nuy Askeu C	20050015	- <u>meip</u>		WUUTC	ann nunus?	
5 results	for BOW	IE				Click	column hea	der to sort
							Operator	Operator
LAST	<u>FIRST</u>	STREET PO	DBOX CIT	Y STATE	ZIP TOTAL	ORDER	Name	Information
BOWIE	CARY RAY	I <u>STREET</u> PI		LS OK	<u>ZIP TOTAL</u> \$82.04	_	Name	Information
	CARY					591273	Name	Information Operator Informatio
BOWIE	CARY RAY				\$82.04	591273	Name MCENCO INC SCISSORTAIL	Information Operator Informatio Operator Informatio
BOWIE	CARY RAY DUNCAN N WILLIAM		PAU	LS OK	\$82.04 \$2,199.03	591273 556008 575421	Name MCENCO INC SCISSORTAIL ENERGY LLC GLB EXPLORATION	Information Operator Informatio Operator Informatio

OKLAHOMA TAX COMMISSION

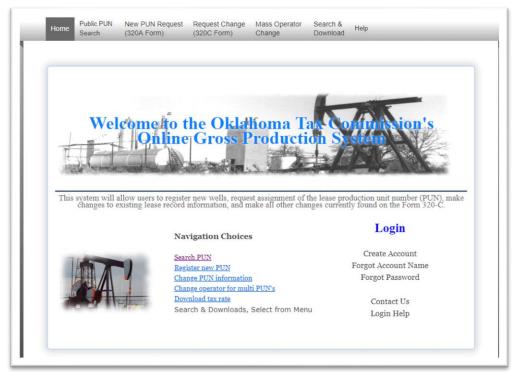
The Oklahoma Tax Commission has recently made some oil and gas well information available to the public on their website at <u>www.ok.gov/tax/</u>. This database allows you to retrieve operator and well production information. Here you can also find the PUN and purchaser number for a well or lease that is necessary to look up oil production in the OCC "Imaged Records" database.

From the menu at the top, choose "All Taxes" and then click on "Gross Production".



From the list at the bottom of the page, choose "Public PUN Search" and then "Search PUN".

	ross Production Tax is a tax on the production of oil and gas produced in Oklahoma. Generally, the tax is remitted to the Tax Commission on a y basis by the first purchaser.
Notic	Regarding Industry Testing
that s please to be	ry may resume testing on the gross production reporting test site on Monday. April 6, 2015. Attached are the registration instructions for companie ill need to register for the test system. If software developers wish to test their new reporting software, and are not a gross production tax remitter, contact Jessics Roberts to complete the programmer registration. Please note that the OTC is aware of a bug in the system that is causing user subtratify logged of the system without warning. The system developers are working diligently to fix this issue, but OTC does not wish to further industry testing. A notice will be posted when the issue is fixed.
must	-ilve date for the new reporting system remains June 1, 2015. After the go-live date, all production reports, prior period adjustments, and payments e completed on the either the new electronic system or the new paper reports. If a company believes that they will have an issue meeting the June, te, please contact Mark Hendrix or Morgan Lankford.
exemp	nmer's Note: The OTC is requesting that remitters utilize the single-line multiple exemptions format. If a remitter has a PUN with multiple stions, please combine volumes, values, and decimal equivalents for all exemptions and use exempt code 12. For prior period adjustments, unies may use either the single-line or multi-line exemption format when backing out the original report. For an example of a single-line multiple tions, please visit our notice page.
Click I	of New Forms and File Layouts for Gross Production Reporting erer for forms and file layouts that will be utilized in the new gross production tax reporting system, as well as, important notices regarding changes monthly tax report procedures.
Click I to the	erer for forms and file layouts that will be utilized in the new gross production tax reporting system, as well as, important notices regarding changes monthly tax report procedures.
Click I to the	erere for forms and file layouts that will be utilized in the new gross production tax reporting system, as well as, important notices regarding changes monthly tax report procedures. Public PUN Search Online Registration & Reporting Systems
Click I to the	erere for forms and file layouts that will be utilized in the new gross production tax reporting system, as well as, important notices regarding changes monthly tax report procedures. Public PUN Search Online Registration & Reporting Systems Informational & Reporting Guidelines Qualifying Rebate Period
Click I to the	erere for forms and file layouts that will be utilized in the new gross production tax reporting system, as well as, important notices regarding changes monthly tax report procedures. Public PUN Search Online Registration & Reporting Systems Informational & Reporting Guidelines Qualifying Rebate Period Qualifying Rebate Period
Click I to the	erere for forms and file layouts that will be utilized in the new gross production tax reporting system, as well as, important notices regarding changes monthly tax report procedures. Public PUN Search Online Registration & Reporting Systems Informational & Reporting Guidelines Qualifying Rebate Period Qualifying Rebate Period
Click I to the	erere for forms and file layouts that will be utilized in the new gross production tax reporting system, as well as, important notices regarding changes monthly tax report procedures. Public PUN Search Online Registration & Reporting Systems Informational & Reporting Guidelines Qualifying Restate Period Royalty Interest to Nonresident Interest Owners Forms, Rules & Publications
Click I to the	erere for forms and file layouts that will be utilized in the new gross production tax reporting system, as well as, important notices regarding changes monthly tax report procedures. Public PUN Search Online Registration & Reporting Systems Informational & Reporting Guidelines Qualifying Rebate Period Qualifying Rebate Period

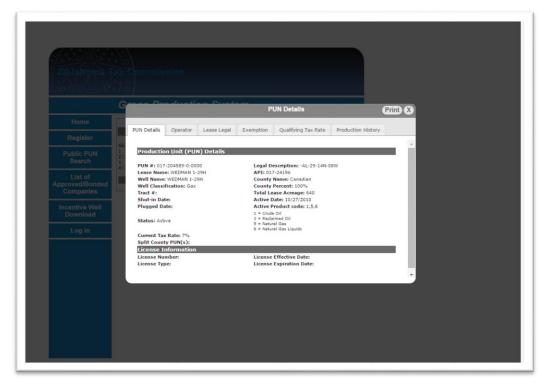


Click the button next to the type of search criteria by which you wish to search and enter that information, usually legal description. Click "Search" to display a list of wells or leases in that description.

Oklahoma Tax	Compassion ** > ** =
	Gross Production System
Home	Welcome to the public PUN search page! You may search for a PUN by county, PUN number, or legal description.
Register	Section: 2 digit number; Township: 2 digit number plus N or S; and Range: 2 digit number plus E,W or ECM
Public PUN Search	Please note: If you would like to search for all PUNs in a section, township, and range, please leave quarter 1 blank.
List of Approved/Bonded Companies	PUBLIC PUN SEARCH Select a option and click search button. * are required fields. Search by County: *County Select a county •
Incentive Well Download	Search By Marge#: "Marge#: (Don't use '0000') Search By PUN: "PUN (xxx-xxxxxx)
Log in	Search By API: "API (xxx-xxxxx, Not all PUN has API) Search By License#: "License# (For reclaimer only) Search By Legal: "Quarter1 "Section "Township (Range) V 29 144 006/v

Home					DownloadList	Back
Register			Click PUN to Dis			
Register	No.	PUN	Search by: lega LeaseName	I: -29-14N-08W	llName/Number	PUN Status
Public PUN	1	01705476910000	GLEN MILLER #29-1	we	liname/Number	Plugged-Abandoned
	2	01705476900000	MILLER UNIT 1-29			Plugged-Abandoned
Search	3	01709566203095	TRACT 20			Plugged-Abandoned
and the set of the	4	01720458900000	WEDMAN 1-29H	WEDMAN :	1-29H	Active
List of			DownloadList	Back		
Approved/Bonded Companies						
Incentive Well Download						
Log in						

Click the PUN to the left of the well name to get more information about the well or lease.



If you click "Production History" you can obtain monthly oil and gas volumes by reporting company for the last year.

	Grane Re	a a la constitue	en Cours	(a	PUN Details		Print X	3
	PUN Details	-		Constant	Qualifying The Date	Des du chine (1)		
Register	PUN Details	Operator	Lease Legal	Exemption	Qualifying Tax Rate	Production Hi	story	
Regiater								
	(Section of the sect		- 22	Product i	listory			
	Production	Production	Product	Gross	Reporting Company		Company	
	The second se	Masman	Code	A OTTALIAN			1 Activities of the second	
The second se	2015	January December	5	335	DEVON ENERGY PRODUCTION ENTERPRISE CRUDE OIL		20751 22275	
	2014	December	1	7620	DEVON ENERGY PRODUCTIO		22275	
	2014	November		0	ENTERPRISE CRUDE OIL		22275	
	2014	October		8670	DEVON ENERGY PRODUCTION		20751	
	2014	October	1	0	ENTERPRISE CRUDE OIL		22275	
	2014	September	1	1107.08	PLAINS MARKETING L		20580	
	2014	September	1	0	ENTERPRISE CRUDE OIL		22275	
	2014	September	5	10566	DEVON ENERGY PRODUCTION	N CO LP	20751	
	2014	August	1	0	ENTERPRISE CRUDE OIL	LLC	22275	
	2014	August	5	9206	DEVON ENERGY PRODUCTION	N CO LP	20751	
	2014	July	1	0	ENTERPRISE CRUDE OIL		22275	
	2014	July	5	9518	DEVON ENERGY PRODUCTION		20751	
	2014	June	5	8079	DEVON ENERGY PRODUCTION		20751	
	2014	June	1	0	ENTERPRISE CRUDE OIL		22275	
	2014	May	5	7802	DEVON ENERGY PRODUCTION		20751	
	2014	May	1	1082.25	PLAINS MARKETING L	P	20580	-