OKLAHOMA CORPORATION COMMISSION 2101 N Lincoln Blvd PO Box 52000 Oklahoma City, OK 73152-2000



#### 2008 REPORT ON OIL AND NATURAL GAS ACTIVITY WITHIN THE STATE OF OKLAHOMA

Prepared by:

Technical Services Department Oil and Gas Conservation Division

July 1, 2009

\_\_\_\_\_ \_\_\_\_\_ \_\_\_\_\_ ===== The Oil and Gas Conservation Division issues this publication as authorized by the Oklahoma Corporation Commission. Copies of this report are available for download through <a href="http://occeweb.com">http://occeweb.com</a>. Print copies may be made available by request.

\_\_\_\_\_

#### PREFACE

The 2008 edition of the Report on Crude Oil and Natural Gas Activity is designed to acquaint the general public with oil and gas statistics for the State of Oklahoma. This publication is a summary of statistics for the calendar year 2008.

In addition to this summary of annual statistics, the Technical Services Department also publishes a Monthly Crude Oil and Natural Gas Production Report, which is a summary of provisional and revised data by county for the State of Oklahoma. This report can be obtained at <a href="http://www.occeweb.com/OG/ogmonthytd.pdf">http://www.occeweb.com/OG/ogmonthytd.pdf</a>.

This document, as well as the monthly reports, are is available at the Oklahoma Corporation Commission site on the World Wide Web at www.occeweb.com

All comments suggestions, or requests for further information should be directed to:

Cameron Soltani Statistical Research Specialist Technical Services Department Oil and Gas Conservation Division PO Box 52000 Oklahoma City, OK 73152-2000 Phone: (405) 522-4903 E-Mail: c.soltani@occemail.com

#### ACKNOWLEDGEMENTS

This publication of the Report on Crude Oil and Natural Gas Activity within the State of

Oklahoma has resulted from the combined efforts of the following persons or organizations:

John Wakefield, IHS ENERGY, Houston, Texas Kerri Ward, Oklahoma Tax Commission, Oklahoma City Sherry Watson, Oklahoma Tax Commission, Oklahoma City Dan Boyd, Oklahoma Geological Survey

We appreciate the assistance of all those who have helped in the preparation of this publication.

Cameron Soltani Statistical Research Specialist Technical Services Department Oil and Gas Conservation Division

#### **Table of Contents**

Preface	3
Acknowledgements	4
Table of Contents	5
Oklahoma Fast Facts	7
DATA TABLES	9
Annual Liquids and Gas Runs by County by Calendar Year (1975 – 2008)	10
Chart: Oklahoma Oil Production (1900 – 2008)	44
Oil Production by Calendar Year (1891 – 2008)	45
Chart: Oklahoma Average Oil Price (1950 – 2008)	46
Average Oil Price by Calendar Year (1950 – 2008)	47
Chart: Oklahoma Gas Production (1905 – 2008)	48
Gas Production by Calendar Year (1905 – 2008)	49
Chart: Oklahoma Average Gas Price (1950 – 2008)	50
Average Gas Price by Calendar Year (1950 –2008)	51
Chart: Average Number of Rigs by Calendar Year (1984 – 2008)	52
Monthly Number of Rigs by Calendar Year (1984 – 2008)	53
Chart: Plugging and Abandonments by Calendar Year (1970 – 2008)	54
Plugging and Abandonments by Type of Well by Calendar Year (1970 – 2008)	55
Chart: Number of Intents to Drill (Permits) Approved by Calendar Year (1940 – 2008)	56
Number of Intents to Drills (Permits) Approved by Month by Calendar Year (1940 – 2008)	57
Chart: Total Well Completions by Calendar Year (1955 – 2008)	58

Total Well Completions by Type of Well by Calendar Year (1904 – 2008)	59
Chart: Summary of Completions by Calendar Year / Total Footage Drilled (1983 – 2008)	65
Annual Summary of Completions by County by Type of Well by Calendar Year/Footage Drilled and Average Footage/Success Percentage (1983 – 2008)	66
Ranking of the Top 100 Oil Producers by Total Production for the Current Year	118
Ranking of the Top 100 Gas Producers by Total Production for the Current Year	121
Appendix	123
A – Historical Highlights Of The Energy Industry	124
B - Historical Tour Of Oklahoma's Oil And Gas Industry	127
C – What A Barrel Of Crude Oil Makes	139
D – Petrochemicals: Raw Materials For More Than 3,000 Everyday Products	140
E – Definitions And Terms Used In This Publication	141

#### **Oklahoma Fast Facts**

#### **General Overview**

- **Population:** 3.6 million (2008) (ranked 28<sup>th</sup>)
- Per Capita Income: \$34,153 (2007) (ranked 33<sup>rd</sup>)
- Total Energy Consumption: 448 million Btu (2006)
- Total Petroleum Consumption: 104,594 thousand barrels (2006)
- Gasoline Consumption: 45,385 thousand barrels (2007)
- Distillate Fuel Consumption: 33,776 thousand barrels (2007)
- Liquefied Petroleum Gas Consumption: 3,656 thousand barrels (2007)
- Jet Fuel Consumption: 5,295 thousand barrels (2007)
- Natural Gas Consumption: 658,350 million cubic feet (2007)
- Coal: 21,295 thousand short tons (2007)

#### Petroleum Supply (Upstream)

- Crude Oil Proved Reserves: 530 million barrels (2007) (Accounts for 2.5 percent of U.S. crude oil proved reserves.)
- **Crude Oil Production:** 65,166 thousand barrels (2008) (Accounts for 3.6 percent of U.S. crude oil production.)
- Rotary Rigs in Operation: Average per month 200 (2008) (Accounts for 10.6 percent of U.S. rigs in the field.)

#### Natural Gas Supply

- Natural Gas Proved Reserves: 19,031 billion cubic feet (2007) (Accounts for 8.0 percent of U.S natural gas proved reserves.)
- Natural Gas Production: 1.734 trillion cubic feet (2008) (Accounts for 8.7 percent of U.S. natural gas production.)
- Total Producing Gas Wells: 41,921 (2008) (Accounts for 8.6 percent of U.S. producing natural gas wells.)

#### **Transportation:**

- Major Pipelines:
  - Crude Oil Amoco, ARCO, Conoco, Duke, Farmland, Jayhawk, Koch, Mobil, Natural Gas Clearinghouse, Ozark, Seaway, Shell, Sun, Texaco, Ultramar-Diamond Shamrock
  - Petroleum Product Citgo, Conoco, Emerald, Explorer, Phillips, Trans Texas
  - Liquefied Petroleum Gas Conoco, DS, Exxon, Koch, PDIM, Phillips, Trans Texas
- Ports and Waterway Systems: Catoosa (Port)

#### Refining and Marketing (Downstream)

- **Refineries:** Distillation capacity of 520,000 barrels per calendar day (BCD) (2008) Accounts for 3 percent of U.S. refining capacity.
  - ConocoPhillips Company
  - Sinclair Oil Corporation
  - Sunoco Inc.
  - Valero Refining Company
  - Ventura Refining and Transmission
  - Wynnewood Refining Company
- Gasoline Stations: 3,900 outlets (2008) or about 2.4 percent of U.S. total.

Sources and notes: Energy Information Administration, Bureau of Census, Oklahoma Corporation Commission, Oklahoma Tax Commission.

#### **Data Tables**



# Oklahoma Corporation Commission Oil and Gas Conservation Division Technical Services Department **2008** Annual Liquids and Gas Runs in Barrels and MCF

County	Total Liquids (1+2)	Crude Oil Product Code 1	Condensate Oil Product Code 2	Total Gas (4+5)	Casinghead Gas Product Code 4	Natural Gas Product Code 5
ADAIR	241	241	0	0	0	0
ALFALFA	345,854	332,557	13,297	6,296,198	31,834	6,264,364
ΑΤΟΚΑ	30,813	30,813	0	20,358,553	2,632	20,355,921
BEAVER	1,427,694	1,402,535	25,159	40,391,732	331,649	40,060,083
BECKHAM BLAINE	599,298 309,032	580,794 304,825	18,505 4,207	102,903,499 28,574,139	14,082 261,858	102,889,417 28,312,281
BRYAN	104,459	104,459	4,207	2,990,644	201,030	2,990,644
CADDO	1,773,837	1,748,918	24,919	124,339,687	427,267	123,912,420
CANADIAN	1,118,343	1,107,313	11,030	48,005,873	1,848,322	46,157,551
CARTER	7,096,384	7,094,475	1,908	14,278,406	4,246,423	10,031,983
CHEROKEE	0	0	0	0	0	0
CHOCTAW	0	0	0	0	0	0
CIMARRON	147,754	147,754	0	2,391,803	10,270	2,381,533
CLEVELAND	489,851	489,522	330	1,426,951	664,239	762,712
COAL COMANCHE	200,934 143,220	198,624 141,065	2,310 2,156	57,794,939 5,221,109	0 9,433	57,794,939 5,211,676
COMANCHE	143,220	111,601	2,130	84,166	9,433	84,166
CRAIG	2,573	2,573	0	399,398	0	399,398
CREEK	2,161,083	2,153,918	7,165	4,904,662	776,799	4,127,863
CUSTER	802,373	773,249	29,124	56,926,921	58,356	56,868,565
DELAWARE	0	0	0	0	0	0
DEWEY	558,210	502,739	55,471	25,172,052	121,642	25,050,410
ELLIS	1,961,641	1,913,096	48,544	40,660,708	1,530,698	39,130,010
GARFIELD	523,564	504,906	18,658	13,490,310	585,337	12,904,973
GARVIN	3,501,966	3,481,800	20,166	29,044,303	6,891,346	22,152,957
GRADY	3,021,824	2,980,367	41,457	80,883,227	15,402,644	65,480,583
GRANT	489,327	489,014	313	7,441,605	73,225	7,368,380
GREER	3,102	3,102	0	174,444	0	174,444
HARMON HARPER	7,337 408,412	7,337 396,352	0 12,059	0 19.973.575	0 7,856,197	0 12,117,378
HASKELL	406,412	0	12,059	29,081,673	119,365	28,962,308
HUGHES	316,348	309,627	6,722	53,422,671	206,368	53,216,303
JACKSON	90,348	90,348	0,722	25,333	25,333	00,210,000
JEFFERSON	360,181	360,181	0	10,596	4,643	5,953
JOHNSTON	102,986	102,986	0	582,968	0	582,968
KAY	890,033	890,033	0	3,271,963	2,764	3,269,199
KINGFISHER	1,075,223	1,063,859	11,365	27,561,926	9,810,773	17,751,153
KIOWA	41,793	41,793	0	2,600,959	0	2,600,959
LATIMER	0	0	0	124,580,139	71,136	124,509,003
LEFLORE	129	129	0	31,492,099	59,578	31,432,521
LINCOLN	1,140,341	1,139,816	525 1,294	24,801,802	5,065,157	19,736,645
LOGAN LOVE	518,679 487,925	517,386 487,112	813	9,568,912 2,217,560	5,812,749 300,968	3,756,163 1,916,592
MCCLAIN	1,199,462	1,188,031	11,431	13,123,766	6,281,321	6,842,445
MCCURTAIN	0	0	0	0	0,201,021	0,012,110
MCINTOSH	1,525	1,459	66	9,771,400	19,222	9,752,178
MAJOR	1,820,281	1,786,560	33,721	51,437,624	11,551,474	39,886,150
MARSHALL	353,925	351,605	2,321	6,463,572	28,001	6,435,571
MAYES	22,896	22,896	0	0	0	0
MURRAY	255,184	255,184	0	32,625	30,865	1,760
MUSKOGEE	57,544	57,544	0	340,093	0	340,093
NOBLE	1,209,452	1,209,117	335	5,508,488	54,211	5,454,277
NOWATA OKFUSKEE	159,116 365,176	159,116 357,650	0 7,526	4,515,113 2,566,511	0 267,289	4,515,113 2,299,222
OKFUSKEE	2,230,127	2,226,557	3,570	14,328,632	5,983,680	8,344,952
OKLAHOMA	423,825	422,844	981	1,605,344	3,277	1,602,067
OSAGE	4,044,827	4,044,364	462	9,686,616	145,228	9,541,388
OTTAWA	0	0	0	0	0	0
PAWNEE	425,722	425,722	0	432,568	356,796	75,772
PAYNE	601,949	600,913	1,037	4,506,889	1,815,616	2,691,273
PITTSBURG	554	675	(122)	110,576,119	43,365	110,532,754
PONTOTOC	2,064,077	2,064,077	0	596,311	0	596,311
POTTAWATOMIE	1,248,806	1,248,494	312	6,609,874	257,266	6,352,608
PUSHMATAHA	0	672 522	0	10,344,298	0	10,344,298
ROGER MILLS	700,778	672,533	28,245	132,588,758	1,121,672	131,467,086
ROGERS SEMINOLE	27,956 1,842,000	27,956 1,840,738	0	1,053,258 16,701,760	0 273,152	1,053,258 16,428,608
SEQUOYAH	1,842,000	1,840,738	1,203	2,389,284	194	2,389,090
STEPHENS	5,802,173	5,741,492	60,681	48,858,684	3,222,387	45,636,297
TEXAS	3,427,951	3,425,503	2,448	46,001,340	14,021,512	31,979,828
TILLMAN	84,898	84,898	0	0	0	0
TULSA	282,266	282,266	0	574,173	0	574,173
WAGONER	42,674	42,674	0	586,132	0	586,132
WASHINGTON	285,747	285,747	0	4,498,676	18,025	4,480,651
WASHITA	1,885,823	1,881,944	3,879	89,780,035	2,271	89,777,764
WOODS	1,630,062	1,614,529	15,532	43,302,337	1,606,874	41,695,463
WOODWARD	304,433	302,605	1,827	52,157,435	7,080,364	45,077,071
	65 165 025	64 632 012	532 012	1,734,285,220	116 807 140	1 617 /79 074
TOTAL FOR YEAR DAILY AVERAGE	65,165,925 178,537	64,632,913 177,076	533,012 1,460	4,751,466	116,807,149 320,020	1,617,478,071 4,431,447
AVERAGE PRICE FOR YEAR	\$98.70	\$98.74	\$94.75	4,751,466	\$8.07	4,431,447 \$7.21
TOTAL FOR 1 YEAR AGO	62,540,309	62,067,950	472,359	1,704,415,649	54,542,387	1,649,873,262
DAILY AVERAGE 1 YEAR AGO	171,343	170,049	1,294	4,669,632	149,431	4,520,201
AVERAGE PRICE 1 YEAR AGO	\$69.29	\$69.29	\$69.33	\$6.24	\$6.81	\$6.22

\*Yearly Totals are subject to revision Source: Oklahoma Tax Commission

#### Oklahoma Corporation Commission Oil and Gas Conservation Division Technical Services Department 2007

Annual Liquids and Gas Runs in Barrels and MCF

County	Total Liquids (1+2)	Crude Oil Product Code 1	Condensate Oil Product Code 2	Total Gas (4+5)	Casinghead Gas Product Code 4	Natural Gas Product Code 5
ADAIR	70	70	0	0	0	0
ALFALFA	348,036	332,048	15,988	4,729,118	30,040	4,699,078
ΑΤΟΚΑ	11,982	11,982	0	16,348,361	0	16,348,361
BEAVER BECKHAM	1,191,861 712,460	1,168,082 700,781	<u>23,779</u> 11.679	46,815,311 118,802,554	388,052 0	46,427,259 118,802,554
BLAINE	311,768	307,126	4,642	34,584,317	158,004	34,426,313
BRYAN	88,016	88,016	0	2,876,856	0	2,876,856
CADDO	1,906,767 920,207	1,875,936 903,614	30,831	101,717,857 43,479,260	427,703	101,290,154 41,700,566
CANADIAN CARTER	6,930,529	6,928,655	<u>16,593</u> 1.874	13,761,466	1,778,694 4,664,238	9,097,228
CHEROKEE	0	0	0	0	0	0
CHOCTAW	0	0	0	0	0	0
CIMARRON CLEVELAND	101,259 503,413	101,259 502,897	0 516	5,368,801 1,122,098	13,165 691,229	5,355,636 430,869
COAL	173,179	172,484	695	34,378,688	001,220	34,378,688
COMANCHE	123,137	121,555	1,582	3,473,504	8,776	3,464,728
COTTON	121,382 931	121,382 931	0	76,956 625,261	0	76,956 625,261
CRAIG	2,200,852	2,194,652	6,199	3,990,254	851,274	3,138,980
CUSTER	628,830	615,758	13,072	59,803,171	25,766	59,777,405
DELAWARE	0	0	0	0	0	0
DEWEY	494,337 1,375,406	472,079 1,345,734	22,258 29,672	29,441,195 39,873,484	140,916 371,783	29,300,279 39,501,701
GARFIELD	537,399	525,237	12,163	12,922,732	596,303	12,326,429
GARVIN	3,329,886	3,320,018	9,868	27,833,795	6,666,388	21,167,407
GRADY	3,217,051	3,173,619	43,432	81,822,621	3,560,243	78,262,378
GRANT GREER	437,278 1,938	436,954 1,938	<u>324</u> 0	8,507,628 159,122	76,662 0	8,430,966 159,122
HARMON	13,260	13,260	0	0	0	0
HARPER	229,218	223,942	5,276	22,105,596	1,831,071	20,274,525
HASKELL HUGHES	185 309,010	185 302,819	0	34,091,880 30,474,627	135,515	33,956,365 30,248,385
JACKSON	85,584	85,584	6,191 0	17,852	226,242 17,852	30,246,365
JEFFERSON	387,665	387,665	0	12,195	4,027	8,168
JOHNSTON	22,117	22,117	0	191,495	0	191,495
KAY KINGFISHER	1,020,940 1,153,414	1,020,940 1,146,730	0 6,685	2,335,186 27,122,642	0 4,038,128	2,335,186 23,084,514
KIOWA	20,285	20,285	0,000	1,964,516	0	1,964,516
LATIMER	0	0	0	129,346,540	7,247	129,339,293
LEFLORE	0 1,257,545	0 1,257,044	0 502	36,472,516 19,167,213	16,109 1,360,139	36,456,407 17,807,074
LOGAN	522,760	521,740	1,020	11,482,100	2,973,067	8,509,033
LOVE	459,657	458,568	1,089	2,085,439	119,313	1,966,126
MCCLAIN MCCURTAIN	1,181,747 0	1,169,818 0	11,929 0	14,730,573 0	5,219,647 0	9,510,926 0
MCONTAIN	1,251	1,152	99	9,973,603	0	9,973,603
MAJOR	1,662,350	1,648,334	14,016	50,556,173	3,053,505	47,502,668
MARSHALL MAYES	202,739 18,790	200,035 18,790	2,704 0	5,301,115 0	0	5,301,115
MURRAY	260,321	260,321	0	28,336	4,248	24,088
MUSKOGEE	58,936	58,936	0	341,374	670	340,704
NOBLE	1,227,181	1,227,181	0	5,406,279	40,474	5,365,805
NOWATA OKFUSKEE	174,033 349.843	174,033 340,883	0 8,960	6,780,917 2,823,084	321,561	6,780,917 2,501,523
OKLAHOMA	2,095,169	2,091,397	3,772	12,755,351	3,174,262	9,581,089
OKMULGEE	393,917	392,659	1,258	1,604,661	6,516	1,598,145
OSAGE OTTAWA	4,297,692	4,297,338	<u>354</u> 0	11,842,162 0	271,369	11,570,793 0
PAWNEE	399,062	398,945	117	476,527	370,283	106,244
PAYNE	602,945	601,730	1,215	4,962,400	1,002,595	3,959,805
PITTSBURG PONTOTOC	1,916 2,360,730	1,916 2,360,730	0	92,749,070 707,384	600,497 0	92,148,573 707,384
PONTOTOC	1,295,420	1,294,943	476	8,166,927	268,093	7,898,834
PUSHMATAHA	161	161	0	11,557,645	0	11,557,645
ROGER MILLS	526,806	497,281	29,524	155,186,247	429,771	154,756,476
ROGERS	27,278 1,849,784	27,278 1,849,015	0 769	1,665,333 15,485,007	2,156 311,505	1,663,177 15,173,502
SEQUOYAH	0	0	0	2,812,441	2,972	2,809,469
STEPHENS	5,949,425	5,864,642	84,783	54,255,214	2,314,327	51,940,887
TEXAS TILLMAN	3,426,889 60,960	3,425,639 60,960	1,250 0	56,317,740 0	3,453,420 0	52,864,320 0
TULSA	285,872	285,872	0	497,417	0	497,417
WAGONER	36,085	36,085	0	217,053	0	217,053
WASHINGTON WASHITA	287,206 814,040	287,206 810,136	0 3,904	6,233,095 80,947,026	27,764 134,299	6,205,331 80,812,727
WASHITA	1,192,534	1,152,730	3,904	29,596,983	519,255	29,077,728
WOODWARD	349,611	348,117	1,494	51,054,305	1,835,252	49,219,053
TOTAL FOR YEAR	62,540,309	62,067,950	472,359	1,704,415,649	54,542,387	1,649,873,262
DAILY AVERAGE	62,540,309	170,049	472,359	4,669,632	54,542,387	4,520,201
AVERAGE PRICE FOR YEAR	\$69.29	\$69.29	\$69.33	\$6.24	\$6.81	\$6.22
TOTAL FOR 1 YEAR AGO	124,891,873	123,961,848	930,024	3,392,423,451	109,204,165	3,283,219,286
DAILY AVERAGE 1 YEAR AGO AVERAGE PRICE 1 YEAR AGO	342,170 \$63.00	339,622 \$62.99	2,548 \$63.79	9,294,311 \$6.11	299,189 \$6.49	8,995,121 \$6.10
*Yearly Totals are subject to revision	<i>400.00</i>	<b>402.00</b>	<i>400.10</i>	φ0.11	<b>\$0.10</b>	<b>\$0.10</b>

\*Yearly Totals are subject to revision Source: Oklahoma Tax Commission

# Oklahoma Corporation Commission Oil and Gas Conservation Division Technical Services Department **2006** Annual Liquids and Gas Runs in Barrels and MCF

County	Total Liquids (1+2)	Crude Oil Product Code 1	Condensate Oil Product Code 2	Total Gas (4+5)	Casinghead Gas Product Code 4	Natural Gas Product Code 5
ADAIR	0	0	0	0	0	0
ALFALFA	381,228	363,124	18,104	4,883,652	41253	4,842,399
ATOKA	10,414	10,414	0	7,353,487	0	7,353,487
BEAVER	1,164,109	1,132,928	31,181 17,880	51,270,241	524,224 0	50,746,017
BECKHAM BLAINE	705,240 347,538	687,360 341,662	5,876	130,125,475 39,813,895	180,324	130,125,475 39,633,571
BRYAN	74,833	74,833	0	2,472,346	0	2,472,346
CADDO	2,164,683	2,123,575	41,108	96,613,587	449,504	96,164,083
CANADIAN	961,446	938,953	22,493	42,598,145	1,826,162	40,771,983
CARTER	7,148,907	7,146,881	2,026	13,495,946	5,078,186	8,417,760
CHEROKEE	0	0	0	0	0	0
CHOCTAW CIMARRON	0 96,090	0 96,090	0	0 4,829,074	0 20,603	0 4,808,471
CLEVELAND	602,843	602,359	484	1,761,061	860,917	900,144
COAL	94,150	94,150	0	15,284,063	000,017	15,284,063
COMANCHE	153,158	151,456	1,702	1,916,236	43,978	1,872,258
COTTON	133,278	133,278	0	88,849	0	88,849
CRAIG	240	240	0	788,340	0	788,340
CREEK	2,345,158	2,332,036	13,123	3,351,904	862,553	2,489,351
CUSTER	640,778	621,730	19,049 0	66,038,587	75,704 0	65,962,883
DELAWARE DEWEY	0 657,941	0 621,480	36,461	0 34,622,188	159,878	0 34,462,310
ELLIS	973,417	943,751	29,666	34,058,556	462,396	33,596,160
GARFIELD	545,391	527,129	18,263	12,929,937	728,963	12,200,974
GARVIN	3,249,465	3,236,183	13,281	27,989,304	7,687,268	20,302,036
GRADY	3,594,064	3,529,840	64,225	88,945,225	3,093,438	85,851,787
GRANT	500,023	499,596	427	9,019,246	123,252	8,895,994
GREER	1,218	1,218	0	115,587	349	115,238
HARMON HARPER	2,802 270,417	2,802 261,911	0 8,505	0 25,023,952	0 11,032	0 25,012,920
HASKELL	0	201,911	0,505	39,202,082	1,032	39,201,062
HUGHES	333,502	326,580	6,923	16,106,387	257,802	15,848,585
JACKSON	97,348	97,348	0	23,975	23,975	0
JEFFERSON	439,865	439,865	0	15,359	4,205	11,154
JOHNSTON	25,189	25,189	0	109,381	0	109,381
KAY	933,809	933,809	0	1,481,291	11,174	1,470,117
KINGFISHER KIOWA	1,149,105 26,167	1,141,241 26,167	7,864 0	27,462,598 2,507,007	2,271,500 0	25,191,098 2,507,007
LATIMER	39	39	0	155,347,283	2,888	155,344,395
LEFLORE	168	168	0	34,007,086	0	34,007,086
LINCOLN	1,233,717	1,233,006	711	15,079,102	622,958	14,456,144
LOGAN	619,748	618,325	1,423	15,754,659	2,114,721	13,639,938
LOVE	504,564	503,050	1,514	2,463,714	94,804	2,368,910
MCCLAIN MCCURTAIN	1,283,658 0	1,268,960 0	14,699 0	16,009,001 0	5,581,359 0	10,427,642
MCINTOSH	1,701	1,559	142	8,923,611	0	8,923,611
MAJOR	1,680,926	1,666,412	14,514	47,118,942	465,658	46,653,284
MARSHALL	169,100	165,594	3,506	5,071,374	0	5,071,374
MAYES	24,774	24,774	0	65	0	65
MURRAY	305,511	305,511	0	32,752	1,168	31,584
MUSKOGEE	69,854	69,854	0	391,599	3,365	388,234
NOBLE NOWATA	1,226,000 180,846	1,225,961 180,846	39	3,674,389 7,423,618	26,398 0	3,647,991 7,423,618
OKFUSKEE	346,392	337,025	9,367	2,891,019	308,162	2,582,857
OKLAHOMA	2,056,254	2,052,387	3,868	13,630,036	3,024,646	10,605,390
OKMULGEE	395,382	393,786	1,596	1,808,601	8,343	1,800,258
OSAGE	4,420,029	4,419,432	597	11,356,720	507,175	10,849,545
OTTAWA	0	0	0	0	0	0
PAWNEE	448,066	448,066	0	497,064	359,566	137,498
PAYNE PITTSBURG	673,693 3.529	672,322 3,529	1,370	8,791,281 93,233,182	649,472 370,459	8,141,809 92,862,723
PONTOTOC	2,493,948	2,493,948	0	854,821	370,439	854,821
POTTAWATOMIE	1,465,369	1,465,042	326	11,639,817	297,751	11,342,066
PUSHMATAHA	0	0	0	10,685,271	0	10,685,271
ROGER MILLS	829,087	783,096	45,991	168,117,121	242,535	167,874,586
ROGERS	30,918	30,918	0	4,061,224	1,234	4,059,990
SEMINOLE	1,822,736	1,821,913	823	10,614,186	338,684	10,275,502
SEQUOYAH STEPHENS	0 6,364,110	0 6,240,162	0 123,948	3,061,054 52,487,174	0 2,309,220	3,061,054 50,177,954
TEXAS	3,154,994	3,151,635	3,359	61,788,465	2,309,220	61,788,465
TILLMAN	58,251	58,251	0,000	0	0	0
TULSA	309,784	309,784	0	587,129	0	587,129
WAGONER	31,694	31,694	0	115,410	0	115,410
WASHINGTON	273,286	273,286	0	7,151,789	29,490	7,122,299
WASHITA	505,553	498,585	6,967	66,869,236	48,480	66,820,756
WOODS WOODWARD	695,424 458,871	650,745 457,178	44,679 1,693	25,748,507 51,620,236	131,449 77,526	25,617,058 51,542,710
**OOD**ARD	400,071	4,110	1,093	51,020,230	11,520	51,542,710
TOTAL FOR YEAR	63,961,793	63,322,020	639,774	1,721,203,501	42,417,171	1,678,786,330
DAILY AVERAGE	175,238	173,485	1,753	4,715,626	116,211	4,599,415
AVERAGE PRICE FOR YEAR	\$63.00	\$62.99	\$63.79	\$6.11	\$6.49	\$6.10
TOTAL FOR 1 YEAR AGO	60,970,812	60,343,237	627,575	1,669,484,081	48,938,374	1,620,545,707
DAILY AVERAGE 1 YEAR AGO	167,043	165,324	1,719	4,573,929	134,078	4,439,851
AVERAGE PRICE 1 YEAR AGO	\$54.51	\$54.50	\$54.86	\$7.11	\$6.88	\$7.11

# Oklahoma Corporation Commission Oil and Gas Conservation Division Technical Services Department **2005** Annual Liquids and Gas Runs in Barrels and MCF

County	Total Liquids (1+2)	Crude Oil Product Code 1	Condensate Oil Product Code 2	Total Gas (4+5)	Casinghead Gas Product Code 4	Natural Gas Product Code 5
ADAIR	0	0	0	0	0	0
ALFALFA	385,769	368,242	17,527	5,036,420	48778	4,987,642
ATOKA	8,767	8,767	0	2,691,462	0	2,691,462
BEAVER	1,289,899	1,257,362	32,536	55,203,849	625,906	54,577,943
BECKHAM	464,691	443,369	21,322	139,610,759	0	139,610,759
BLAINE	365,158 43,614	353,016	12,142 0	41,990,126	185,658	41,804,468
BRYAN CADDO	2,043,843	43,614 2,005,490	38,353	1,725,991 82,928,948	0 421,605	1,725,991 82,507,343
CADDO	973,716	953,988	19,728	47,801,035	1,875,294	45,925,741
CARTER	6,333,771	6,331,872	1,898	13,783,264	5,182,250	8,601,014
CHEROKEE	0,000,111	0,001,012	0	0	0,102,200	0,001,014
CHOCTAW	0	0	0	0	0	0
CIMARRON	96,055	95,881	174	3,325,246	36,078	3,289,168
CLEVELAND	633,174	632,532	643	1,794,232	891,121	903,111
COAL	105,564	105,214	350	6,490,232	39,210	6,451,022
COMANCHE	174,576	173,681	895	2,190,317	33,525	2,156,792
COTTON	135,914	135,914	0	97,896	0	97,896
CRAIG	234	234	0	1,197,524	0	1,197,524
CREEK	2,333,662	2,317,962	15,700	2,823,834	971,804	1,852,030
CUSTER	575,837	555,607	20,230	67,595,443	131,958	67,463,485
DELAWARE	0 727,682	0	0 36,994	25 527 027	0 164,950	25 262 097
DEWEY	682,594	690,687 652,750	29,844	35,527,037 31,888,984	530,238	35,362,087 31,358,746
GARFIELD	541,106	522,716	18,390	14,815,360	765,694	14,049,666
GARVIN	3,136,149	3,123,118	13,031	31,045,770	9,337,021	21,708,749
GRADY	3,504,396	3,435,985	68,410	88,507,380	3,648,510	84,858,870
GRANT	491,471	491,146	325	6,354,849	106,648	6,248,201
GREER	1,047	1,047	0	59,909	913	58,996
HARMON	3,118	3,118	0	0	0	0
HARPER	253,026	240,524	12,501	24,122,907	16,652	24,106,255
HASKELL	0	0	0	38,185,915	0	38,185,915
HUGHES	381,071	372,887	8,184	8,020,788	295,716	7,725,072
JACKSON	91,251	91,251	0	36,673	36,673	0
JEFFERSON	407,621	407,621	0	16,402	4,248	12,154
JOHNSTON	1,844	1,844	0	39,793	0	39,793
KAY	805,275	805,275	0	1,161,587	16,739 2,349,870	1,144,848
KINGFISHER KIOWA	1,109,045 24,532	1,101,965 24,532	7,080 0	26,614,503 4,083,979	2,349,870	24,264,633 4,083,979
LATIMER	24,552	82	0	141,820,368	0	141,820,368
LEFLORE	02	0	0	30,709,080	0	30,709,080
LINCOLN	1,138,107	1,137,468	639	12,657,374	2,227,265	10,430,109
LOGAN	696,586	695,383	1,203	21,035,654	2,370,629	18,665,025
LOVE	470,469	469,460	1,009	2,649,042	99,215	2,549,827
MCCLAIN	1,082,065	1,068,667	13,398	14,461,231	6,018,534	8,442,697
MCCURTAIN	0	0	0	0	0	0
MCINTOSH	2,722	2,514	208	5,773,395	0	5,773,395
MAJOR	1,680,387	1,670,698	9,689	46,406,127	301,683	46,104,444
MARSHALL	144,996	143,426	1,570	4,953,292	0	4,953,292
MAYES MURRAY	24,056 318,692	24,056 318,692	0	65 21,788	0 2,877	65 18,911
MURRAY	80,127	80,127	0	328,060	5,453	322,607
NOBLE	1,082,858	1,082,569	289	3,856,066	16,841	3,839,225
NOVATA	183,458	183,458	0	8,023,724	3,252	8,020,472
OKFUSKEE	370,442	364,295	6,148	2,828,048	489,214	2,338,834
OKLAHOMA	1,924,488	1,920,197	4,292	12,794,172	2,714,678	10,079,494
OKMULGEE	367,616	365,763	1,853	1,771,396	80,537	1,690,859
OSAGE	4,293,518	4,293,518	0	8,991,310	648,987	8,342,323
OTTAWA	0	0	0	0	0	0
PAWNEE	432,712	432,712	0	486,298	292,584	193,714
PAYNE	702,036	700,080	1,956	5,000,445	614,872	4,385,573
PITTSBURG	681	681	0	84,475,709	36,729	84,438,980
PONTOTOC	2,526,763	2,526,763	0	872,649	47,742	824,907
POTTAWATOMIE	1,465,891	1,465,565	325	8,198,095 8,956,423	444,179 0	7,753,916
PUSHMATAHA ROGER MILLS	168 815,848	168 768,445	47,403	154,168,953	277,300	8,956,423 153,891,653
ROGERS	27,367	27,367	0	2,108,627	1,113	2,107,514
SEMINOLE	1,846,738	1,845,872	866	5,587,358	557,044	5,030,314
SEQUOYAH	0	0	0000	3,009,796	0	3,009,796
STEPHENS	6,068,104	5,936,529	131,574	62,161,398	3,686,303	58,475,095
TEXAS	3,166,107	3,160,836	5,272	84,992,785	0	84,992,785
TILLMAN	68,962	68,962	0	0	0	0
TULSA	290,661	290,589	72	662,693	23,481	639,212
WAGONER	31,539	31,539	0	47,330	6,031	41,299
WASHINGTON	255,851	255,851	0	5,928,043	32,015	5,896,028
WASHITA	432,500	425,366	7,134	62,990,158	0	62,990,158
WOODS	519,041	504,131	14,909	26,721,521	122,345	26,599,176
WOODWARD	333,709	332,200	1,510	47,266,817	100,035	47,166,782
TOTAL FOR YEAR	60,970,812	60,343,237	627,575	1,669,483,704	0 48,937,997	1,620,545,707
DAILY AVERAGE	167,043	165,324	1,719	4,573,928	48,937,997 134,077	4,439,851
	\$54.43	\$54.43	\$54.77	4,573,928	\$6.68	4,439,651
AVERAGE PRICE FOR YEAR			ψυτ.11			
AVERAGE PRICE FOR YEAR TOTAL FOR 1 YEAR AGO			1.022.689	1,663.451.727	58.135.966	1,605.315.761
AVERAGE PRICE FOR YEAR TOTAL FOR 1 YEAR AGO DAILY AVERAGE 1 YEAR AGO	63,919,249 174,643	62,896,560 171,849	1,022,689 2,794	1,663,451,727 4,544,950	58,135,966 158,841	1,605,315,761 4,386,109

# Oklahoma Corporation Commission Oil and Gas Conservation Division Technical Services Department **2004** Annual Liquids and Gas Runs in Barrels and MCF

County	Total Liquids (1+2)	Crude Oil Product Code 1	Condensate Oil Product Code 2	Total Gas (4+5)	Casinghead Gas Product Code 4	Natural Gas Product Code 5
ADAIR	0	0	0	0	0	0
ALFALFA	453,982	434,061	19,921	5,403,529	100542	5,302,987
ATOKA	10,806	10,806	0	1,735,346	0	1,735,346
BEAVER	1,424,920	1,380,185	44,735	58,619,555	694,165	57,925,390
BECKHAM	419,274 424,927	390,562	28,712 20,929	141,127,226 44,848,240	520 257,579	141,126,706 44,590,661
BLAINE BRYAN	67,566	403,998 67,423	20,929	2,125,844	257,579	2,125,844
CADDO	2,078,924	2,021,697	57,227	90,589,479	450,169	90,139,310
CANADIAN	1,036,306	1,001,109	35,197	54,326,425	1,910,616	52,415,809
CARTER	7,039,646	7,036,962	2,684	14,624,056	5,254,124	9,369,932
CHEROKEE	0	0	0	0	0	0
CHOCTAW	0	0	0	0	0	0
CIMARRON	129,328	129,328	0	2,228,262	37,748	2,190,514
CLEVELAND	663,720	663,087	633	1,592,328	906,365	685,963
COAL	175,489	175,312	177	5,907,308	97,422	5,809,886
COMANCHE COTTON	221,267 142,581	220,897 142,581	369 0	2,038,889 63,623	47,751 0	1,991,138 63,623
CRAIG	309	309	0	1,623,532	1,423	1,622,109
CREEK	2,391,108	2,376,238	14,869	2,583,173	1,275,214	1,307,959
CUSTER	669,884	631,725	38,159	70,358,186	151,326	70,206,860
DELAWARE	0	0	0	0	0	. 0,200,000
DEWEY	805,768	755,965	49,803	36,310,935	162,558	36,148,377
ELLIS	012,000	200,709	43,912	<b>33,229,433</b>	001,907	32,027,440
GARFIELD	594,870	572,077	22,792	16,692,661	756,165	15,936,496
GARVIN	3,495,631	3,474,194	21,437	32,698,595	10,149,430	22,549,165
GRADY	3,820,111	3,707,797	<u>112,314</u> 946	91,914,839	4,656,325	87,258,514
GRANT GREER	461,176 3,891	460,231 3,891	946	6,352,744 64,009	70,126 825	6,282,618 63,184
HARMON	2,825	2,825	0	04,009	025	03,104
HARPER	255,599	244,015	11,585	24,681,472	22,603	24,658,869
HASKELL	200,000	0	0	37,628,459	22,000	37,628,459
HUGHES	374,146	361,700	12,446	8,074,294	490,875	7,583,419
JACKSON	97,806	97,806	0	38,754	38,754	0
JEFFERSON	484,612	484,612	0	15.692	4,800	10,892
JOHNSTON	3,059	3,059	0	40,673	0	40,673
KAY	692,756	691,666	1,090	1,124,688	24,815	1,099,873
KINGFISHER	1,163,606	1,154,729	8,877	28,282,639	2,432,748	25,849,891
KIOWA	22,560	22,560	0	3,456,907	0	3,456,907
LATIMER	0	0	0	128,513,473	149	128,513,324
LEFLORE	0	0	0	25,912,823	0	25,912,823
LINCOLN	1,191,907	1,191,252	655	14,556,118	6,624,684	7,931,434
LOGAN	794,235	790,705	3,529	24,264,032	2,814,424	21,449,608
LOVE MCCLAIN	595,206 1,100,285	592,787 1,079,733	2,419 20,552	3,875,828 15,092,795	115,911 6,396,138	3,759,917 8,696,657
MCCURTAIN	1,100,285	1,079,733	20,552	15,092,795	0,390,130	8,090,037
MCINTOSH	2,574	2,574	0	4,922,038	201,295	4,720,743
MAJOR	1,599,737	1,581,091	18,646	47,286,056	454,498	46,831,558
MARSHALL	175,697	173,705	1,992	4,763,143	0	4,763,143
MAYES	32,518	32,518	0	65	0	65
MURRAY	353,667	353,667	0	40,201	4,295	35,906
MUSKOGEE	71,032	71,032	0	308,279	6,363	301,916
NOBLE	1,190,524	1,190,052	472	5,030,701	15,929	5,014,772
NOWATA	149,336	149,336	0	8,582,651	63,481	8,519,170
OKFUSKEE	391,892	386,562	5,331	3,114,439	799,645	2,314,794
OKLAHOMA	1,744,376	1,725,956	18,420	11,122,896	1,891,214	9,231,682
OKMULGEE	365,429	363,090	2,339	1,827,674	250,598	1,577,076
OSAGE	3,892,441	3,892,441	0	7,085,499	587,003	6,498,496
OTTAWA PAWNEE	456.050	0 456,050	0	0 546,429	0 275,495	0 270,934
PAWNEE	779.314	778,328	986	3,421,115	627,617	270,934
PITTSBURG	1,048	872	176	84,016,514	96,441	83,920,073
PONTOTOC	2,501,055	2,501,055	0	1,122,454	127,179	995,275
POTTAWATOMIE	1,496,658	1,496,345	313	7,047,466	1,743,409	5,304,057
PUSHMATAHA	2,095	2,095	0	10,065,824	0	10,065,824
ROGER MILLS	677,840	592,267	85,573	131,829,252	312,452	131,516,800
ROGERS	32,745	32,745	0	1,515,124	410	1,514,714
SEMINOLE	1,897,592	1,897,438	154	4,241,220	1,098,847	3,142,373
SEQUOYAH	336	336	0	3,293,186	0	3,293,186
STEPHENS	6,524,588	6,281,167	243,421	56,375,911	2,577,261	53,798,650
TEXAS	3,665,799	3,643,111	22,688	85,270,962	0	85,270,962
	80,582	80,582	0	0	0	0
TILLMAN	007 000	297,386	0	795,471	71,487	723,984
TULSA	297,386	a -  -  · ·	0	39,051	20,071	18,980
TULSA WAGONER	25,040	25,040				5,130,433
TULSA WAGONER WASHINGTON	25,040 236,630	236,630	0	5,204,208	73,775	
TULSA WAGONER WASHINGTON WASHITA	25,040 236,630 593,347	236,630 572,746	0 20,601	76,757,765	0	76,757,765
TULSA WAGONER WASHINGTON WASHITA WOODS	25,040 236,630 593,347 489,331	236,630 572,746 473,040	0 20,601 16,291	76,757,765 26,420,303	0 176,346	76,757,765 26,243,957
TULSA WAGONER WASHINGTON WASHITA	25,040 236,630 593,347	236,630 572,746	0 20,601	76,757,765	0 176,346 112,574	76,757,765 26,243,957
TULSA WAGONER WASHINGTON WASHITA WOODS WOODWARD	25,040 236,630 593,347 489,331 269,824	236,630 572,746 473,040 260,652	0 20,601 16,291 9,172	76,757,765 26,420,303 38,788,966	0 176,346 112,574 0	76,757,765 26,243,957 38,676,392
TULSA WAGONER WASHINGTON WASHITA WOODS WOODWARD TOTAL FOR YEAR	25,040 236,630 593,347 489,331 269,824 63,919,249	236,630 572,746 473,040 260,652 62,896,560	0 20,601 16,291 9,172 1,022,689	76,757,765 26,420,303 38,788,966 1,663,451,727	0 176,346 112,574 0 58,135,966	76,757,765 26,243,957 38,676,392 1,605,315,761
TULSA WAGONER WASHINGTON WASHITA WOODS WOODWARD TOTAL FOR YEAR DAILY AVERAGE	25,040 236,630 593,347 489,331 269,824 63,919,249 174,643	236,630 572,746 473,040 260,652 62,896,560 171,849	0 20,601 16,291 9,172 1,022,689 2,794	76,757,765 26,420,303 38,788,966 1,663,451,727 4,544,950	0 176,346 112,574 0 58,135,966 158,841	76,757,765 26,243,957 38,676,392 1,605,315,761 4,386,109
TULSA WAGONER WASHINGTON WASHITA WOODS WOODWARD TOTAL FOR YEAR DAILY AVERAGE AVERAGE PRICE FOR YEAR	25,040 236,630 593,347 489,331 269,824 63,919,249 174,643 \$40.07	236,630 572,746 473,040 260,652 62,896,560 171,849 \$40.08	0 20,601 16,291 9,172 1,022,689 2,794 \$39.31	76,757,765 26,420,303 38,788,966 1,663,451,727 4,544,950 \$5.49	0 176,346 112,574 0 58,135,966 158,841 \$5.35	76,757,765 26,243,957 38,676,392 1,605,315,761 4,386,109 \$5.49
TULSA WAGONER WASHINGTON WASHITA WOODS WOODWARD TOTAL FOR YEAR	25,040 236,630 593,347 489,331 269,824 63,919,249 174,643	236,630 572,746 473,040 260,652 62,896,560 171,849	0 20,601 16,291 9,172 1,022,689 2,794	76,757,765 26,420,303 38,788,966 1,663,451,727 4,544,950	0 176,346 112,574 0 58,135,966 158,841	76,757,765 26,243,957 38,676,392

# Oklahoma Corporation Commission Oil and Gas Conservation Division Technical Services Department **2003** Annual Liquids and Gas Runs in Barrels and MCF

County	Total Liquids (1+2)	Crude Oil Product Code 1	Condensate Oil Product Code 2	Total Gas (4+5)	Casinghead Gas Product Code 4	Natural Gas Product Code 5
ADAIR	0	0	0	0	0	0
ALFALFA	545,488	522,858	22,630	5,465,430	196386	5,269,044
ΑΤΟΚΑ	2,816	2,816	0	1,254,998	0	1,254,998
BEAVER BECKHAM	1,451,335 461,150	1,378,183 417,080	73,152 44,069	58,764,656 125,761,807	756,805 570,817	58,007,851 125,190,990
BLAINE	461,150	441,385	20,728	43,898,764	543,863	43,354,901
BRYAN	62,483	62,483	0	2,136,740	010,000	2,136,740
CADDO	2,094,486	2,024,511	69,975	96,512,010	694,051	95,817,959
CANADIAN	1,033,541	983,558	49,984	45,018,837	2,039,040	42,979,797
CARTER	7,305,362	7,301,873	3,489	14,951,114	5,406,989	9,544,125
CHEROKEE	0	0	0	0	0	0
CHOCTAW CIMARRON	0 144,725	0 144,725	0	0 2,239,393	0 32,439	0 2,206,954
CLEVELAND	642.645	642,459	186	1,794,178	1,040,684	753,494
COAL	127,044	126,526	518	6,317,514	108,819	6,208,695
COMANCHE	272,526	271,075	1,450	2,237,362	41,488	2,195,874
COTTON	150,300	150,300	0	38,336	0	38,336
CRAIG	465	465	0	1,805,490	0	1,805,490
CREEK	2,408,900	2,388,243	20,657 58,084	2,259,325 72,771,752	1,148,505	1,110,820 72,405,629
CUSTER DELAWARE	725,635	667,551 0	56,064 0	12,111,152	366,123 0	72,405,629
DELAWARE	755,773	707,247	48,526	35,339,408	237,843	35,101,565
ELLIS	560,053	508,754	51,299	32,111,382	669,656	31,441,726
GARFIELD	635,242	604,746	30,497	16,683,763	973,189	15,710,574
GARVIN	3,681,399	3,644,739	36,660	32,686,885	11,438,278	21,248,607
GRADY	3,910,215	3,806,782	103,433	93,110,396	4,813,613	88,296,783
GRANT	517,174	515,413	1,761	4,735,938	77,980	4,657,958
GREER HARMON	3,372 4,086	3,372 4,086	0	68,212 0	<u>371</u>	67,841 0
HARMON	200,210	184.332	15,878	24,356,636	50,132	24,306,504
HASKELL	0	0	0	29,853,676	00,102	29,853,676
HUGHES	383,213	368,785	14,429	7,826,938	458,230	7,368,708
JACKSON	103,182	103,182	0	32,369	32,369	0
JEFFERSON	465,314	465,314	0	9,809	5,553	4,256
JOHNSTON	3,434	3,434	0	36,348	0	36,348
KAY KINGFISHER	668,349 1,187,769	666,678 1,178,539	1,671 9,231	960,523 26,276,141	107,464 3,078,619	853,059 23,197,522
KINGFISHER	24,798	24,798	9,231	3,279,350	3,078,019	3,279,350
LATIMER	0	0	0	107,958,994	72	107,958,922
LEFLORE	0	0	0	23,517,856	0	23,517,856
LINCOLN	1,343,779	1,342,280	1,500	15,967,868	8,639,481	7,328,387
LOGAN	908,593	905,267	3,326	22,839,755	3,307,344	19,532,411
LOVE	700,082	697,997	2,085	3,397,639	124,309	3,273,330
MCCLAIN MCCURTAIN	1,185,160 0	1,156,874	28,287 0	15,256,664	6,941,656	8,315,008
MCCORTAIN	2,108	2,024	84	4,741,872	154,455	4,587,417
MAJOR	1,753,378	1,727,812	25,567	47,558,161	983,784	46,574,377
MARSHALL	209,814	206,542	3,271	4,586,794	0	4,586,794
MAYES	25,918	25,918	0	65	0	65
MURRAY	401,521	401,521	0	109,272	7,016	102,256
MUSKOGEE	80,209	80,209	0	263,154	9,363	253,791
NOBLE NOWATA	1,132,344 146,274	1,131,619 146,274	724 0	4,397,124 7,847,140	355,795 42,632	4,041,329 7,804,508
OKFUSKEE	409,319	404,611	4,708	3,084,678	849,181	2,235,497
OKLAHOMA	1,722,027	1,694,341	27,686	9,585,043	2,093,840	7,491,203
OKMULGEE	372,760	370,434	2,326	1,814,696	268,753	1,545,943
OSAGE	4,053,450	4,053,450	0	5,030,584	598,025	4,432,559
OTTAWA	0	0	0	0	0	0
PAWNEE	485,676	485,676	0	570,957	233,846	337,111
PAYNE PITTSBURG	779,739 0	778,752 0	987 0	1,861,386 71,470,734	538,478 36,246	1,322,908 71,434,488
PONTOTOC	2,537,956	2,537,956	0	1,494,070	102,026	1,392,044
POTTAWATOMIE	1,497,754	1,497,281	472	2,460,405	974,577	1,485,828
PUSHMATAHA	0	0	0	11,888,776	0	11,888,776
ROGER MILLS	580,065	460,697	119,368	123,003,264	3,408,639	119,594,625
ROGERS	34,525	34,525	0	1,225,967	845	1,225,122
SEMINOLE	1,895,866	1,895,723	143	4,353,207	1,260,979	3,092,228
SEQUOYAH STEPHENS	0 6,161,582	0 5,890,226	0 271,356	3,135,246 44,586,204	0 2,691,424	3,135,246 41,894,780
TEXAS	3,254,390	3,221,428	32,962	90,352,683	2,091,424	90,352,683
TILLMAN	71,031	71,031	02,002	0	0	00,002,000
TULSA	296,638	296,638	0	844,206	83,562	760,644
WAGONER	40,839	40,839	0	41,556	23,592	17,964
WASHINGTON	256,846	256,846	0	4,748,767	88,281	4,660,486
WASHITA	632,257	600,154	32,103	76,586,511	2,085,443	74,501,068
WOODS WOODWARD	468,522 241,746	449,548 220,904	18,974 20,842	23,666,529 35,820,241	139,208 157,599	23,527,321 35,662,642
WOODWARD	241,740	220,904	∠∪,04∠	33,020,241	107,099	33,002,042
TOTAL FOR YEAR	64,676,767	63,401,691	1,275,077	1,566,663,548	71,089,757	1,495,573,791
DAILY AVERAGE	177,197	173,703	3,493	4,292,229	194,766	4,097,462
AVERAGE PRICE FOR YEAR	\$29.76	\$29.75	\$30.28	\$4.93	\$4.73	\$4.94
TOTAL FOR 1 YEAR AGO		64,779,673	1,250,782	1,581,845,640	128,033,760	1,453,811,880
	180,905	177,479	3,427	4,333,824	350,777	3,983,046
DAILY AVERAGE 1 YEAR AGO AVERAGE PRICE 1 YEAR AGO		\$24.57	\$24.31	\$2.92	\$2.96	\$2.92

# Oklahoma Corporation Commission Oil and Gas Conservation Division Technical Services Department **2002** Annual Liquids and Gas Runs in Barrels and MCF

ADAIR ALFALFA ATOKA BEAVER BECKHAM BLAINE BRYAN CADDO CANADIAN CANTER CHEROKEE CHEROKEE CHOCTAW	0 567,836 3,769 1,670,244 508,836 560,286	0 544,579 3,769 1,600,902	0 23,257 0	0 5,568,989	0 470660	0 5,098,329
ATOKA BEAVER BECKHAM BLAINE BRYAN CADDO CANADIAN CARTER CHEROKEE CHOCTAW	3,769 1,670,244 508,836 560,286	3,769			470660	E 009 220
BEAVER BECKHAM BLAINE BRYAN CADDO CANADIAN CARTER CHEROKEE CHOCTAW	1,670,244 508,836 560,286	,	0			
BECKHAM BLAINE BRYAN CADDO CANADIAN CARTER CHEROKEE CHOCTAW	508,836 560,286	1.600.902		1,407,586	0	1,407,586
BLAINE BRYAN CADDO CANADIAN CARTER CHEROKEE CHOCTAW	560,286	456,241	69,343 52,595	62,876,261 88,902,049	747,397 3,333,877	62,128,864 85,568,172
BRYAN CADDO CANADIAN CARTER CHEROKEE CHOCTAW		533,462	26,824	45,479,463	1,085,095	44,394,368
CADDO CANADIAN CARTER CHEROKEE CHOCTAW	40,261	40,261	0	2,189,988	0	2,189,988
CARTER CHEROKEE CHOCTAW	2,051,988	1,966,639	85,348	103,080,557	2,332,692	100,747,865
CHEROKEE CHOCTAW	1,086,835	1,027,540	59,295	50,478,834	3,028,638	47,450,196
CHOCTAW	7,662,397	7,659,490	2,908	16,539,477	7,047,772	9,491,705
	0	0	0	0	0	0
CIMARRON	0 126,406	0 125,391	0 1,015	0 2,529,240	0 44,812	0 2,484,428
CLEVELAND	607,827	607.319	508	1,956,926	1,122,356	834,570
COAL	105,108	104,757	350	5,741,674	121,418	5,620,256
COMANCHE	346,744	344,802	1,942	2,691,120	42,480	2,648,640
COTTON	150,316	150,316	0	46,874	0	46,874
CRAIG	860	860	0	825,415	0	825,415
CREEK CUSTER	2,381,828 694,534	2,359,632 608,873	22,196 85,661	2,230,887 69,770,953	1,283,528 1,418,447	947,359 68,352,506
DELAWARE	094,534	000,073	0	09,770,955	1,410,447	08,352,500
DEVEY	652,523	607,453	45,070	37,551,646	392,716	37,158,930
ELLIS	527,367	465,348	62,019	33,244,008	876,821	32,367,187
GARFIELD	593,675	564,282	29,394	17,801,867	2,133,159	15,668,708
GARVIN	3,312,249	3,286,072	26,177	40,418,943	18,470,243	21,948,700
GRADY	4,070,167	3,956,867	113,300	94,832,156	7,039,966	87,792,190
GRANT	611,336	608,407	2,928	3,740,093 73,941	46,552 132	3,693,541
GREER HARMON	5,721 4,631	5,721 4,631	0	13,941	0	73,809 0
HARPER	207.111	189,493	17,619	26,193,456	93.542	26,099,914
HASKELL	0	0	0	26,663,709	0	26,663,709
HUGHES	387,059	367,078	19,981	7,038,406	508,851	6,529,555
JACKSON	145,474	107,752	37,722	2,852	2,852	0
JEFFERSON	416,414	416,414	0	17,457	12,261	5,196
JOHNSTON KAY	3,590 667,861	3,590 666,462	0 1,399	38,565 1,257,029	0 679,053	38,565 577,976
KINGFISHER	1,121,453	1,109,369	12,084	28,306,742	5,306,009	23,000,733
KIOWA	28,853	28,853	0	4,749,220	0	4,749,220
LATIMER	1,243	1,243	0	117,970,518	0	117,970,518
LEFLORE	0	0	0	23,622,235	0	23,622,235
LINCOLN	1,865,174	1,862,135	3,039	26,534,736	19,423,376	7,111,360
LOGAN	1,046,843	1,043,227	3,616	19,165,335	4,414,224	14,751,111
LOVE	678,085 1,227,566	675,918 1,195,252	2,167 32,314	3,744,712 16,499,982	623,688 8,342,081	3,121,024 8,157,901
MCCURTAIN	1,227,300	1,195,252	0	10,499,902	0,342,001	0,137,901
MCINTOSH	2,183	2,048	136	5,285,500	0	5,285,500
MAJOR	1,874,404	1,847,296	27,108	50,722,994	2,256,923	48,466,071
MARSHALL	165,529	161,884	3,645	3,980,687	93,869	3,886,818
MAYES	26,048	26,048	0	0	0	0
MURRAY MUSKOGEE	389,994 67,329	389,994 67,257	0 72	105,205 322,516	7,752 14,588	97,453 307,928
NOBLE	1,185,917	1,185,260	656	4,942,458	1,745,294	3,197,164
NOWATA	157,101	157,101	000	7,248,290	37,784	7,210,506
OKFUSKEE	429,982	425,798	4,184	3,284,777	831,098	2,453,679
OKLAHOMA	1,725,503	1,694,950	30,554	9,880,373	2,480,885	7,399,488
OKMULGEE	372,187	369,138	3,049	1,908,075	336,191	1,571,884
OSAGE	4,079,850	4,079,850	0	3,782,145	864,351	2,917,794
	0 517,970	0 517,970	0	0 586,490	0 258,751	0 327 739
PAWNEE	803,258	801,093	2,165	1,591,269	612,553	327,739 978,716
PITTSBURG	003,230	01,035	2,105	69,610,366	012,555	69,610,366
PONTOTOC	2,477,778	2,477,778	0	1,283,618	96,176	1,187,442
POTTAWATOMIE	1,520,071	1,519,153	918	1,335,027	741,006	594,021
PUSHMATAHA	0	0	0	14,425,267	0	14,425,267
ROGER MILLS	632,889	482,988	149,901	123,980,150	12,144,755	111,835,395
ROGERS	33,068 2,030,804	33,068 2,030,804	0	822,100 4,049,669	1,137 1,571,577	820,963 2,478,092
SEQUOYAH	2,030,804	2,030,604	0	3,379,118	1,571,577	3,379,118
STEPHENS	5,460,917	5,396,629	64,288	40,212,689	4,457,017	35,755,672
TEXAS	3,927,649	3,907,090	20,559	95,517,162	8,470	95,508,692
TILLMAN	70,011	70,011	0	0	0	0
TULSA	297,175	297,175	0	805,119	154,711	650,408
WAGONER	33,882	33,882	0	77,236	32,614	44,622
WASHINGTON WASHITA	250,341 676,476	250,341 617,712	0 58,764	4,638,344 83,784,469	71,610 8,442,757	4,566,734 75,341,712
WASHITA	474,804	460,503	14,301	21,382,653	138,006	21,244,647
WOODWARD	206,866	176,456	30,410	31,117,973	189,187	30,928,786
TOTAL FOR YEAR	66,030,455	64,779,673	1,250,782	1,581,845,640	128,033,760	1,453,811,880
DAILY AVERAGE	180,905	177,479	3,427	4,333,824	349,819	3,983,046
AVERAGE PRICE FOR YEAR	\$24.57	\$24.57	\$24.31	\$2.93	\$2.96	\$2.92
TOTAL FOR 1 YEAR AGO DAILY AVERAGE 1 YEAR AGO	68,725,026 187,773	66,842,279 183,130	1,882,747 5,158	1,603,732,986 4,381,784	147,795,423 404,919	1,455,937,563 3,988,870
AVERAGE PRICE 1 YEAR AGO	\$24.69	\$24.69	\$24.59	4,301,704 \$4.04	\$4.00	<u>3,988,870</u> \$4.04

# Oklahoma Corporation Commission Oil and Gas Conservation Division Technical Services Department **2001** Annual Liquids and Gas Runs in Barrels and MCF

County	Total Liquids (1+2)	Crude Oil Product Code 1	Condensate Oil Product Code 2	Total Gas (4+5)	Casinghead Gas Product Code 4	Natural Gas Product Code 5
ADAIR	0	0	0	64,260	0	64,260
ALFALFA	605,637	586,728	18,909	5,713,480	470660	5,242,820
ATOKA	2,228	2,228	0	1,877,018	0	1,877,018
BEAVER BECKHAM	1,163,943 524,065	1,078,793 474,143	85,150 49.923	63,628,499 76,683,899	747,397 3,333,877	62,881,102 73,350,022
BLAINE	489,064	474,143	38,038	48,702,231	1,085,095	47,617,136
BRYAN	45,367	45,367	00,000	1,637,719	1,003,035	1,637,719
CADDO	2,164,759	2,038,991	125,768	87,573,024	2,332,692	85,240,332
CANADIAN	1,187,247	1,110,396	76,850	49,164,653	3,028,638	46,136,015
CARTER	7,459,153	7,455,469	3,684	16,882,868	7,047,772	9,835,096
CHEROKEE	0	0	0	0	0	0
CHOCTAW	0	0	0	0	0	0
CIMARRON	126,914	122,280	4,634	3,264,001	44,812	3,219,189
CLEVELAND	669,921 118,420	669,553	368 853	1,903,817	1,122,356	781,461
COAL COMANCHE	331,435	117,567 329,730	1,705	4,250,523 2,882,896	<u>121,418</u> 42,480	4,129,105 2,840,416
COTTON	161,667	161,667	0	37,782	42,400	37,782
CRAIG	654	654	0	69,437	0	69,437
CREEK	2,396,787	2,389,667	7,121	2,300,256	1,283,528	1,016,728
CUSTER	731,109	447,518	283,591	72,272,429	1,418,447	70,853,982
DELAWARE	0	0	0	0	0	0
DEWEY	667,529	587,570	79,960	42,920,165	392,716	42,527,449
ELLIS	601,749	528,830	72,919	35,730,533	876,821	34,853,712
GARFIELD	767,598	733,006	34,592	18,870,416	2,133,159	16,737,257
GARVIN	3,534,956	3,446,358	88,598	36,646,837	18,470,243	18,176,594
GRADY	4,101,263	3,946,751	154,512	106,502,577	7,039,966	99,462,611
GRANT	547,716	543,192	4,524	3,686,043	46,552	3,639,491
GREER	5,444 5,757	5,444 5,757	0	73,877	132 0	73,745
HARMON	270,860	247,120	23,740	29,042,861	93,542	28,949,319
HASKELL	0	0	0	24,310,861	93,342	24,310,861
HUGHES	377,719	357,180	20,540	6,151,931	508,851	5,643,080
JACKSON	126,080	126,080	0	2,852	2,852	0
JEFFERSON	403,498	403,498	0	17,475	12,261	5,214
JOHNSTON	3,848	3,848	0	53,155	0	53,155
KAY	782,606	780,188	2,418	1,167,606	679,053	488,553
KINGFISHER	1,372,679	1,352,708	19,971	29,547,266	5,306,009	24,241,257
KIOWA	20,336	20,336	0	8,041,614	0	8,041,614
LATIMER	0	0	0	126,185,574	0	126,185,574
LEFLORE	0	0	0	22,066,476	0	22,066,476
LINCOLN LOGAN	3,079,761 996,489	3,076,307 991,380	3,454 5,109	25,827,496 12,978,328	19,423,376 4,414,224	6,404,120 8,564,104
LOVE	647,364	644,095	3,269	3,453,711	623,688	2,830,023
MCCLAIN	1,285,565	1,249,071	36,494	15,187,243	8,342,081	6,845,162
MCCURTAIN	0	0	0	0	0	0
MCINTOSH	941	805	136	5,679,614	0	5,679,614
MAJOR	2,115,482	2,077,303	38,179	50,558,132	2,532,906	48,025,226
MARSHALL	163,785	160,962	2,823	605,478	136,246	469,232
MAYES	26,465	26,465	0	93,655	0	93,655
MURRAY	415,801	415,801	0	21,868	9,933	11,935
MUSKOGEE	70,052	69,908	145	250,869	20,103	230,766
NOBLE	1,222,016	1,221,539 151,505	477	4,304,581 5,662,534	1,556,432	2,748,149
NOWATA OKFUSKEE	151,505 478,221	474,687	0 3,534	3,085,869	234,288 1,048,253	5,428,246 2,037,616
OKLAHOMA	1,798,112	1,761,151	36,961	11,056,719	2,960,221	8,096,498
OKMULGEE	357,364	354,539	2,825	1,745,715	323,258	1,422,457
OSAGE	4,104,898	4,104,898	0	3,268,146	945,549	2,322,597
OTTAWA	0	0	0	0	0	0
PAWNEE	506,532	506,532	0	504,312	273,781	230,531
PAYNE	832,775	829,545	3,229	1,589,209	816,295	772,914
PITTSBURG	89	89	0	71,545,608	0	71,545,608
PONTOTOC	2,428,358	2,428,358	0	966,133	105,298	860,835
POTTAWATOMIE	1,658,535	1,657,749	786	937,049 21,474,459	648,696	288,353
PUSHMATAHA ROGER MILLS	0 657,254	0 381,507	0 275.747	21,474,459 127,692,502	0 19,980,864	21,474,459 107,711,638
ROGER MILLS	27,985	27,985	2/5,/4/	665,980	3,361	662,619
SEMINOLE	2,153,048	2,152,713	335	4,006,256	1,897,721	2,108,535
SEQUOYAH	43	43	0	3,648,951	0	3,648,951
STEPHENS	5,643,525	5,553,314	90,211	54,713,238	5,094,572	49,618,666
TEXAS	3,976,064	3,963,637	12,427	106,370,490	118,455	106,252,035
TILLMAN	54,545	54,545	0	0	0	0
TULSA	287,095	287,095	0	883,388	148,538	734,850
WAGONER	27,834	27,834	0	100,692	11,511	89,181
WASHINGTON	274,811	274,811	0	3,174,446	98,658	3,075,788
WASHITA	741,061	625,092	115,969	80,490,688	17,292,584	63,198,104
WOODS	539,432	513,739	25,693	21,426,973	553,741	20,873,232
WOODWARD	234,214	207,636	26,578	29,835,743	539,461	29,296,282
TOTAL FOR YEAR	68,725,026	66,842,279	1,882,747	1,603,732,986	147,795,423	1,455,937,563
I UTAL FUR TEAR	188,288	183,130	1,882,747	4,393,789	404,919	3,988,870
			5,150	+,535,769		
DAILY AVERAGE			\$24 50	\$4 04	\$4.00	\$4 04
AVERAGE PRICE FOR YEAR	\$24.69	\$24.69	\$24.59 2,705,333	\$4.04 1,621,697,101	\$4.00 139,856,812	\$4.04 1,481,840,289
	\$24.69		\$24.59 2,705,333 7,392	\$4.04 1,621,697,101 4,430,866	\$4.00 139,856,812 382,122	\$4.04 1,481,840,289 4,048,744

# Oklahoma Corporation Commission Oil and Gas Conservation Division Technical Services Department **2000** Annual Liquids and Gas Runs in Barrels and MCF

County	Total Liquids (1+2)	Crude Oil Product Code 1	Condensate Oil Product Code 2	Total Gas (4+5)	Casinghead Gas Product Code 4	Natural Gas Product Code 5
ADAIR	0	0	0	0	0	0
ALFALFA	586,544	571,250	15,294	6,395,175	616402	5,778,773
ATOKA	1,043	1,043	0	1,406,699	0	1,406,699
BEAVER	883,369	792,089	91,280	60,257,206	712,005	59,545,201
BECKHAM	422,821	351,053	71,768	65,978,708	4,051,952	61,926,756
BLAINE	520,712	481,331	39,381	45,066,886	785,508	44,281,378
BRYAN	48,464	48,464	0	1,819,587	0	1,819,587
CADDO	2,461,189	2,292,123	169,066	99,967,760	1,231,241	98,736,519
CANADIAN	1,188,841	1,095,720	93,121	51,143,988	3,286,156	47,857,832
CARTER	7,787,463	7,778,187	9,276	17,291,822	8,286,860	9,004,962
CHEROKEE	0	0	0	0	0	0
CHOCTAW CIMARRON	0 138,314	0 133,271	0 5,043	0 3,614,807	0 35,740	0 3,579,067
CLEVELAND	692,737	692,528	210	2,134,069	1,313,829	820,240
COAL	119,850	117,048	2,801	4,789,453	153,990	4,635,463
COMANCHE	329.927	327.924	2,001	3,602,528	86,390	3,516,138
COTTON	163,052	163,052	0	51,284	8,771	42,513
CRAIG	924	924	0	2,768	0	2,768
CREEK	2,425,212	2,420,905	4,307	2,219,235	892,387	1,326,848
CUSTER	759,202	420,071	339,131	77,690,488	1,084,017	76,606,471
DELAWARE	0	0	0	0	0	0
DEWEY	805,084	719,385	85,699	45,800,450	598,966	45,201,484
ELLIS	535,935	449,405	86,529	32,327,200	1,045,891	31,281,309
GARFIELD	793,977	753,329	40,648	17,501,209	1,359,736	16,141,473
GARVIN	3,160,838	3,131,178	29,660	35,513,114	19,864,478	15,648,636
GRADY	3,788,323	3,561,026	227,298	113,056,562	8,713,556	104,343,006
GRANT	593,719	586,318	7,402	3,441,285	0	3,441,285
GREER	5,650	5,650	0	78,300	172	78,128
HARMON	7,753	7,753	0	0	0	0
HARPER	236,779	201,390	35,389	28,050,518	96,992	27,953,526
HASKELL	130	0	130	21,952,196	0	21,952,196
HUGHES	393,562	380,459	13,103	6,588,865	468,030	6,120,835
JACKSON	182,491	182,491	0	11,475	0	11,475
JEFFERSON	432,819	432,819	0	21,269	17,432	3,837
JOHNSTON	5,405	5,405	0	16,759	0	16,759
KAY	842,913	841,567	1,347	970,850	224,225	746,625
KINGFISHER	1,371,395	1,341,321 27,934	30,074	30,278,212 13,200,278	5,122,398	25,155,814 13,200,278
KIOWA LATIMER	27,934 90	27,934	0	13,200,278	0 5,917	127,189,002
LEFLORE	90	90	0	22,906,460	0	22,906,460
LINCOLN	3,403,722	3,393,827	9,895	9,989,888	4,150,580	5,839,308
LOGAN	787,771	779,654	8,117	9,479,450	4,741,838	4,737,612
LOVE	679,677	670,668	9,009	7,178,792	652,183	6,526,609
MCCLAIN	1,281,838	1,238,224	43,614	15,182,986	9,430,079	5,752,907
MCCURTAIN	0	0	0	0	0	0
MCINTOSH	1,946	1,637	309	6,203,130	0	6,203,130
MAJOR	2,243,276	2,119,974	123,302	50,433,703	1,446,806	48,986,897
MARSHALL	176,112	170,582	5,530	4,332,581	338,821	3,993,760
MAYES	27,968	27,968	0	27,952	0	27,952
MURRAY	431,251	431,251	0	17,158	8,324	8,834
MUSKOGEE	78,517	78,306	211	293,832	18,395	275,437
NOBLE	981,111	980,613	498	2,803,664	651,850	2,151,814
NOWATA	170,507	170,507	0	4,483,270	169,797	4,313,473
OKFUSKEE	491,439	487,702	3,736	3,013,012	1,210,814	1,802,198
OKLAHOMA	1,879,032	1,850,942	28,090	12,517,913	2,971,850	9,546,063
OKMULGEE	385,295	381,931	3,363	1,753,798	339,666	1,414,132
OSAGE	3,835,283	3,835,283	0	3,063,366	858,274	2,205,092
OTTAWA	0	0	0	0	0	0
PAWNEE	486,796	486,474	322	499,477	218,430	281,047
PAYNE PITTSBURG	830,090	828,403	1,687	1,590,563	868,559	722,004
		<u>^</u>		65 607 400	~	65 607 400
	0	0	0	65,627,190 931 368	65 525	<u>65,627,190</u> 865,843
PONTOTOC	2,429,414	2,429,414	0	931,368	65,525	865,843
POTTAWATOMIE	2,429,414 1,736,495	2,429,414 1,736,338	0 157	931,368 665,594	65,525 437,940	865,843 227,654
POTTAWATOMIE PUSHMATAHA	2,429,414 1,736,495 0	2,429,414 1,736,338 0	0 157 0	931,368 665,594 20,763,101	65,525 437,940 0	865,843 227,654 20,763,101
POTTAWATOMIE PUSHMATAHA ROGER MILLS	2,429,414 1,736,495 0 875,667	2,429,414 1,736,338 0 250,781	0 157 0 624,886	931,368 665,594 20,763,101 128,101,335	65,525 437,940 0 17,292,146	865,843 227,654 20,763,101 110,809,189
POTTAWATOMIE PUSHMATAHA ROGER MILLS ROGERS	2,429,414 1,736,495 0 875,667 29,077	2,429,414 1,736,338 0 250,781 29,077	0 157 0 624,886 0	931,368 665,594 20,763,101 128,101,335 645,937	65,525 437,940 0 17,292,146 10,519	865,843 227,654 20,763,101 110,809,189 635,418
POTTAWATOMIE PUSHMATAHA ROGER MILLS ROGERS SEMINOLE	2,429,414 1,736,495 0 875,667	2,429,414 1,736,338 0 250,781	0 157 0 624,886	931,368 665,594 20,763,101 128,101,335 645,937 1,929,498	65,525 437,940 0 17,292,146	865,843 227,654 20,763,101 110,809,189 635,418 1,034,057
POTTAWATOMIE PUSHMATAHA ROGER MILLS ROGERS SEMINOLE SEQUOYAH	2,429,414 1,736,495 0 875,667 29,077 2,084,502 97	2,429,414 1,736,338 0 250,781 29,077 2,079,087 97	0 157 0 624,886 0 5,414 0	931,368 665,594 20,763,101 128,101,335 645,937 1,929,498 5,228,135	65,525 437,940 0 17,292,146 10,519 895,441 0	865,843 227,654 20,763,101 110,809,189 635,418 1,034,057 5,228,135
POTTAWATOMIE PUSHMATAHA ROGER MILLS ROGERS SEMINOLE	2,429,414 1,736,495 0 875,667 29,077 2,084,502	2,429,414 1,736,338 0 250,781 29,077 2,079,087	0 157 0 624,886 0 5,414	931,368 665,594 20,763,101 128,101,335 645,937 1,929,498	65,525 437,940 0 17,292,146 10,519 895,441	865,843 227,654 20,763,101 110,809,189 635,418 1,034,057
POTTAWATOMIE PUSHMATAHA ROGER MILLS ROGERS SEMINOLE SEQUOYAH STEPHENS	2,429,414 1,736,495 0 875,667 29,077 2,084,502 97 5,637,033	2,429,414 1,736,338 0 250,781 29,077 2,079,087 97 5,498,356	0 157 0 624,886 0 5,414 0 138,677	931,368 665,594 20,763,101 128,101,335 645,937 1,929,498 5,228,135 67,413,320	65,525 437,940 0 17,292,146 10,519 895,441 0 9,918,934	865,843 227,654 20,763,101 110,809,189 635,418 1,034,057 5,228,135 57,494,386
POTTAWATOMIE PUSHMATAHA ROGER MILLS ROGERS SEMINOLE SEQUOYAH STEPHENS TEXAS	2,429,414 1,736,495 0 875,667 29,077 2,084,502 97 5,637,033 4,068,924	2,429,414 1,736,338 0 250,781 29,077 2,079,087 97 5,498,356 4,055,400	0 157 0 624,886 0 5,414 0 138,677 13,524	931,368 665,594 20,763,101 128,101,335 645,937 1,929,498 5,228,135 67,413,320 114,110,415	65,525 437,940 0 17,292,146 10,519 895,441 0 9,918,934 866,172	865,843 227,654 20,763,101 110,809,189 635,418 1,034,057 5,228,135 57,494,386 113,244,243
POTTAWATOMIE PUSHMATAHA ROGER MILLS ROGERS SEMINOLE SEQUOYAH STEPHENS TEXAS TILLMAN	2,429,414 1,736,495 0 875,667 29,077 2,084,502 97 5,637,033 4,068,924 62,904	2,429,414 1,736,338 0 250,781 29,077 2,079,087 97 5,498,356 4,055,400 62,904	0 157 0 624,886 0 5,414 0 138,677 13,524 0	931,368 665,594 20,763,101 128,101,335 645,937 1,929,498 5,228,135 67,413,320 114,110,415 0	65,525 437,940 0 17,292,146 10,519 895,441 0 9,918,934 866,172 0 0	865,843 227,654 20,763,101 110,809,189 635,418 1,034,057 5,228,135 57,494,386 113,244,243 0
POTTAWATOMIE PUSHMATAHA ROGER MILLS ROGERS SEMINOLE SEQUOYAH STEPHENS TEXAS TILLMAN TULSA	2,429,414 1,736,495 0 875,667 29,077 2,084,502 97 5,637,033 4,068,924 62,904 293,398	2,429,414 1,736,338 0 250,781 29,077 2,079,087 97 5,498,356 4,055,400 62,904 293,398	0 157 0 624,886 0 5,414 0 138,677 13,524 0 0	931,368 665,594 20,763,101 128,101,335 645,937 1,929,498 5,228,135 67,413,320 114,110,415 0 984,070	65,525 437,940 0 17,292,146 10,519 895,441 0 9,918,934 866,12 0 0 162,853	865,843 227,654 20,763,101 110,809,189 635,418 1,034,057 5,228,135 57,494,386 113,244,243 0 821,217
POTTAWATOMIE PUSHMATAHA ROGER MILLS ROGERS SEMINOLE SEQUOYAH STEPHENS TEXAS TILLMAN TULSA WAGONER	2,429,414 1,736,495 0 875,667 29,077 2,084,502 97 5,637,033 4,068,924 62,904 293,398 35,739	2,429,414 1,736,338 0 250,781 2,079,087 5,498,356 4,055,400 62,904 293,398 35,739	0 157 0 624,886 0 5,414 0 138,677 13,524 0 0 0 0	931,368 665,594 20,763,101 128,101,335 645,937 1,929,498 5,228,135 67,413,320 114,110,415 0 984,070 79,976	65,525 437,940 0 17,292,146 10,519 895,441 0 9,918,934 866,172 0 162,853 9,703	865,843 227,654 20,763,101 110,809,189 635,418 1,034,057 5,228,135 57,494,386 113,244,243 0 821,217 70,273
POTTAWATOMIE PUSHMATAHA ROGER MILLS ROGERS SEMINOLE SEQUOYAH STEPHENS TEXAS TILLMAN TULSA WAGONER WASHINGTON	2,429,414 1,736,495 0 875,667 29,077 2,084,502 97 5,637,033 4,068,924 62,904 293,398 35,739 294,443	2,429,414 1,736,338 0 250,781 29,077 2,079,087 97 5,498,356 4,055,400 62,904 293,399 35,739 294,443	0 157 0 624,886 0 5,414 0 138,677 13,524 0 0 0 0 0 0 0 0	931,368 665,594 20,763,101 128,101,335 645,937 1,929,498 5,228,135 67,413,320 114,110,415 0 984,070 79,976 2,716,763 84,751,143 21,442,506	65,525 437,940 0 17,292,146 10,519 895,441 0 9,918,934 866,172 0 162,853 9,703 103,381	865,843 227,654 20,763,101 110,809,189 635,418 1,034,057 5,228,135 57,494,386 113,244,243 0 821,217 70,273 2,613,382 65,664,925
POTTAWATOMIE PUSHMATAHA ROGER MILLS ROGERS SEMINOLE SEQUOYAH STEPHENS TELSA TILLMAN TULSA WAGONER WASHINGTON WASHITA	2,429,414 1,736,495 0 875,667 29,077 2,084,502 9 7 5,637,033 4,068,924 62,904 223,398 35,739 294,443 7773,297	2,429,414 1,736,338 0 250,781 29,077 2,079,087 9 7 5,498,356 4,055,400 62,904 223,398 35,739 294,443 550,198	0 157 0 624,886 0 5,414 0 138,677 13,524 0 0 0 0 0 0 0 0 223,098	931,368 665,594 20,763,101 128,101,335 645,937 1,929,498 5,228,135 67,413,320 114,110,415 0 984,070 79,976 2,776,763 84,751,143	65,525 437,940 0 17,292,146 10,519 895,441 0 9,918,934 866,172 0 162,853 9,703 103,381 19,086,218	865,843 227,654 20,763,101 110,809,189 635,418 1,034,057 5,228,135 57,494,386 113,244,243 0 821,217 70,273 2,613,382 65,664,925
POTTAWATOMIE PUSHMATAHA ROGER MILLS ROGERS SEMINOLE SEQUOYAH STEPHENS TEXAS TILLMAN TULSA WAGONER WASHINGTON WASHINGTON WASHITA WOODS WOODWARD	2,429,414 1,736,495 0 875,667 29,077 2,084,502 97 5,637,033 4,068,924 62,904 293,398 35,739 294,443 773,297 626,367 184,686	2,429,414 1,736,338 0 250,781 29,077 97 5,498,356 4,055,400 62,904 293,398 35,739 294,443 550,198 596,025 153,095	0 157 0 624,886 0 5,414 0 138,677 13,524 0 0 0 0 0 0 223,098 30,342 31,590	931,368 665,594 20,763,101 128,101,335 645,937 1,929,498 5,228,135 67,413,320 114,110,415 0 984,070 79,976 2,716,763 84,751,143 21,442,506 31,099,831	65,525 437,940 0 17,292,146 10,519 895,441 0 9,918,934 866,172 0 162,853 9,703 103,381 19,086,218 1,580,024 1,288,649	865,843 227,654 20,763,101 110,809,189 635,418 1,034,057 5,228,135 57,494,386 113,244,243 0 821,217 70,273 2,613,382 65,664,925 19,862,482 29,811,182
POTTAWATOMIE PUSHMATAHA ROGER MILLS ROGERS SEMINOLE SEQUOYAH STEPHENS TELSA TILLMAN TULSA WAGONER WASHINGTON WASHITA WOODS WOODWARD TOTAL FOR YEAR	2,429,414 1,736,495 0 875,667 29,077 2,084,502 97 5,637,033 4,068,924 62,904 223,398 35,739 294,443 7773,297 626,367 184,686 69,018,135	2,429,414 1,736,338 0 250,781 29,077 2,079,087 9,77 5,498,356 4,055,400 62,904 223,398 35,739 294,443 550,198 596,025 153,095 	0 157 0 624,886 0 5,414 0 138,677 13,524 0 0 0 0 0 223,098 30,342 31,590 2,705,333	931,368 665,594 20,763,101 128,101,335 645,937 1,929,498 5,228,135 67,413,320 114,110,415 0 984,070 79,976 2,716,763 84,751,143 21,442,506 31,099,831	65,525 437,940 0 17,292,146 10,519 895,441 0 9,918,934 866,172 0 162,853 9,703 103,381 19,086,218 1,580,024 1,288,649 139,856,812	865,843 227,654 20,763,101 110,809,189 635,418 1,034,057 5,228,135 57,494,386 113,244,243 0 821,217 70,273 2,613,382 65,664,925 19,862,482 29,811,182 29,811,182
POTTAWATOMIE PUSHMATAHA ROGER MILLS ROGERS SEMINOLE SEQUOYAH STEPHENS TEXAS TILLMAN TULSA WAGONER WASHINGTON WASHITA WOODS WOODWARD TOTAL FOR YEAR DAILY AVERAGE	2,429,414 1,736,495 0 875,667 29,077 2,084,502 97 5,637,033 4,068,924 62,904 293,398 35,739 294,443 7773,297 626,367 184,686 69,018,135 188,574	2,429,414 1,736,338 0 250,781 29,077 2,079,087 97 5,498,356 4,055,400 62,904 293,398 35,739 294,443 550,198 596,025 153,095 66,312,802 181,183	0 157 0 624,886 0 5,414 0 138,677 13,524 0 0 0 0 0 0 0 0 223,098 30,342 31,590 2,705,333 7,392	931,368 665,594 20,763,101 128,101,335 645,937 1,929,498 5,228,135 67,413,320 114,110,415 0 984,070 79,976 2,716,763 84,751,143 21,442,506 31,099,831 1,621,697,101 4,430,866	65,525 437,940 0 17,292,146 10,519 895,441 0 9,918,934 866,172 0 162,853 9,703 103,381 19,086,218 1,580,024 1,288,649 139,856,812 382,122	865,843 227,654 20,763,101 110,809,189 635,418 1,034,057 5,228,135 57,494,386 113,244,243 0 821,217 70,273 2,613,382 65,664,925 19,862,482 29,811,182 1,481,840,289 4,048,744
POTTAWATOMIE PUSHMATAHA ROGER MILLS ROGERS SEMINOLE SEQUOYAH STEPHENS TEXAS TELXAS TILLMAN ULSA WAGONER WASHINGTON WASHINGTON WASHINGTON WASHINGTON WASHIA UOODS WOODWARD TOTAL FOR YEAR DAILY AVERAGE AVERAGE PRICE FOR YEAR	2,429,414 1,736,495 0 875,667 29,077 2,084,502 97 5,637,033 4,068,924 62,904 293,398 35,739 294,443 773,297 626,367 184,686 69,018,135 188,574 \$29,76	2,429,414 1,736,338 0 250,781 29,077 2,079,087 97 5,498,356 4,055,400 62,904 293,398 35,739 294,443 550,198 596,025 153,095 66,312,802 181,183 \$29,77	0 157 0 624,886 0 5,414 0 0 138,677 13,524 0 0 0 0 0 223,098 30,342 31,590 2,705,333 7,392 \$29,51	931,368 665,594 20,763,101 128,101,335 645,937 1,929,498 5,228,135 67,413,320 114,110,415 0 984,070 79,976 2,716,763 84,751,143 21,442,506 31,099,831 1,621,697,101 4,430,866 \$3.60	65,525 437,940 0 17,292,146 10,519 895,441 0 9,918,934 866,172 0 162,853 9,703 103,381 19,086,218 1,580,024 1,288,649 139,856,812 382,122 \$3.72	865,843 227,654 20,763,101 110,809,189 635,418 1,034,057 5,228,135 57,494,386 113,244,243 0 821,217 70,273 2,613,382 65,664,925 19,862,482 29,811,182 29,811,182 1,481,840,289 4,048,744 \$3,59
POTTAWATOMIE PUSHMATAHA ROGER MILLS ROGERS SEMINOLE SEQUOYAH STEPHENS TEXAS TILLMAN TULSA WAGONER WASHINGTON	2,429,414 1,736,495 0 875,667 29,077 2,084,502 97 5,637,033 4,068,924 62,904 293,398 35,739 294,443 773,297 626,367 184,686 69,018,135 188,574 \$29,76 71,047,405	2,429,414 1,736,338 0 250,781 29,077 97 5,498,356 4,055,400 62,904 293,398 35,739 294,443 550,198 596,025 153,095 66,312,802 181,183 \$29,77 67,465,856	0 157 0 624,886 0 5,414 0 138,677 13,524 0 0 0 0 0 223,098 30,342 31,590 2,705,333 7,392 \$29,51 3,581,549	931,368 665,594 20,763,101 128,101,335 645,937 1,929,498 5,228,135 67,413,320 114,110,415 0 984,070 79,976 2,716,763 84,751,143 21,442,506 31,099,831 1,621,697,101 4,430,866 \$3,60 1,579,425,500	65,525 437,940 0 17,292,146 10,519 895,441 0 9,918,934 866,172 0 162,853 9,703 103,381 19,086,218 1,580,024 1,288,649 139,856,812 382,122 \$3.72 164,825,478	865,843 227,654 20,763,101 110,809,189 635,418 1,034,057 5,228,136 57,494,386 113,244,243 0 821,217 70,273 2,613,382 65,664,925 19,862,482 29,811,182 1,481,840,289 4,048,744 \$3,59 1,414,600,022
POTTAWATOMIE PUSHMATAHA ROGER MILLS ROGERS SEMINOLE SEQUOYAH STEPHENS TEXAS TELXAS TILLMAN ULSA WAGONER WASHINGTON WASHINGTON WASHINGTON WASHINGTON WASHIA UOODS WOODWARD TOTAL FOR YEAR DAILY AVERAGE AVERAGE PRICE FOR YEAR	2,429,414 1,736,495 0 875,667 29,077 2,084,502 97 5,637,033 4,068,924 62,904 293,398 35,739 294,443 773,297 626,367 184,686 69,018,135 188,574 \$29,76	2,429,414 1,736,338 0 250,781 29,077 2,079,087 97 5,498,356 4,055,400 62,904 293,398 35,739 294,443 550,198 596,025 153,095 66,312,802 181,183 \$29,77	0 157 0 624,886 0 5,414 0 138,677 13,524 0 0 0 0 0 223,098 30,342 31,590 2,705,333 7,392 \$29,51	931,368 665,594 20,763,101 128,101,335 645,937 1,929,498 5,228,135 67,413,320 114,110,415 0 984,070 79,976 2,716,763 84,751,143 21,442,506 31,099,831 1,621,697,101 4,430,866 \$3.60	65,525 437,940 0 17,292,146 10,519 895,441 0 9,918,934 866,172 0 162,853 9,703 103,381 19,086,218 1,580,024 1,288,649 139,856,812 382,122 \$3.72	865,843 227,654 20,763,101 110,809,189 635,418 1,034,057 5,228,135 57,494,386 113,244,243 0 821,217 70,273 2,613,382 65,664,925 19,862,482 29,811,182 29,811,182 1,481,840,289 4,048,744 \$3,59

# Oklahoma Corporation Commission Oil and Gas Conservation Division Technical Services Department **1999** Annual Liquids and Gas Runs in Barrels and MCF

County	Total Liquids (1+2)	Crude Oil Product Code 1	Condensate Oil Product Code 2	Total Gas (4+5)	Casinghead Gas Product Code 4	Natural Gas Product Code 5
ADAIR	0	0	0	0	0	0
ALFALFA	744,216	724,709	19,507	5,793,489	1733818	4,059,671
ΑΤΟΚΑ	863	708	155	1,563,259	0	1,563,259
BEAVER	1,041,246	939,439	101,807	62,369,766	1,257,094	61,112,672
BECKHAM BLAINE	408,387 459,361	255,580 374,998	152,806 84,363	62,827,378 44,336,516	2,206,684 1,895,177	60,620,694 42,441,339
BRYAN	47,174	47,015	159	1,167,733	51,876	1,115,857
CADDO	2,673,072	2,430,841	242,232	82,443,295	1,496,593	80,946,702
CANADIAN	1,307,664	1,184,563	123,100	50,161,993	5,447,935	44,714,058
CARTER	8,157,050	8,137,975	19,075	19,087,853	8,236,822	10,851,031
CHEROKEE	0	0	0	0	0	0
CHOCTAW CIMARRON	0 161.745	0	0 4,384	0 4,546,116	0 100,973	0 4,445,143
CIMARRON	756,095	157,361 755,591	4,364	2,156,058	1,495,790	4,445,145
COAL	136,373	132,472	3,901	4,714,891	165,018	4,549,873
COMANCHE	215,221	210,295	4,926	3,520,933	82,179	3,438,754
COTTON	151,818	151,818	0	95,784	19,809	75,975
CRAIG	1,400	1,400	0	4	4	0
CREEK	2,483,537	2,480,877	2,660	2,905,835	1,388,818	1,517,017
CUSTER	837,492	366,671	470,821	75,955,491	851,881	75,103,610
DELAWARE DEWEY	0 837,670	0 672,745	0 164,925	0 44,290,674	0 1,657,122	0 42,633,552
ELLIS	659,859	523,896	135,962	36,607,864	1,566,933	35,040,931
GARFIELD	766,951	707,596	59,355	17,159,468	6,515,291	10,644,177
GARVIN	3,566,715	3,509,379	57,336	38,258,776	20,586,359	17,672,417
GRADY	4,793,224	4,460,469	332,755	113,739,622	10,149,848	103,589,774
GRANT	694,200	683,413	10,788	3,227,729	903,546	2,324,183
GREER	4,724	4,724	0	100,936	312	100,624
HARMON HARPER	10,767 265,088	10,767 195,861	0 69,226	0 30,263,752	0 117,424	0 30,146,328
HARPER	265,066	195,661	09,226	20,457,202	0	20,457,202
HUGHES	387,412	371,667	15,745	6,756,978	616,580	6,140,398
JACKSON	174,363	174,363	0	0	0	0
JEFFERSON	458,108	458,108	0	36,241	11,621	24,620
JOHNSTON	6,071	6,071	0	866	0	866
KAY	736,583	732,396	4,188	741,543	279,073	462,470
KINGFISHER	1,476,889	1,417,134	59,755	29,620,783	10,484,689	19,136,094
KIOWA LATIMER	<u>39,990</u> 115	35,669 115	4,321	16,004,686 133,654,558	0 999	16,004,686 133,653,559
LEFLORE	0	0	0	22,291,861	395	22,291,470
LINCOLN	2,378,819	2,360,717	18,102	14,126,948	7,155,014	6,971,934
LOGAN	776,825	769,529	7,296	8,903,733	5,956,030	2,947,703
LOVE	605,722	602,513	3,209	3,782,772	601,983	3,180,789
MCCLAIN	1,282,344	1,228,079	54,265	16,062,267	10,653,325	5,408,942
MCCURTAIN MCINTOSH	0 974	0 510	0 464	0	0 3,957	0 4,734,262
MCINTOSH MAJOR	2,270,332	2,049,527	220,805	4,738,219 48,652,425	9,749,693	4,734,262
MARSHALL	184,716	178,397	6,319	2,947,244	607,940	2,339,304
MAYES	29,114	29,114	0	65	0	65
MURRAY	513,218	513,218	0	7,792	6,516	1,276
MUSKOGEE	67,031	66,889	142	351,565	15,052	336,513
NOBLE	1,104,199	1,098,518	5,682	2,730,204	1,438,776	1,291,428
NOWATA	180,881	180,881	0	3,253,177	90,190	3,162,987
OKFUSKEE OKLAHOMA	490,382 1,958,439	488,505 1,902,372	1,877 56,067	3,494,162 14,390,649	1,353,750 4,683,538	2,140,412 9,707,111
OKLAHOMA	368,124	364,649	3,475	1,657,004	4,663,536	1,317,773
OSAGE	3,705,447	3,704,630	817	2,748,764	968,670	1,780,094
OTTAWA	0	0	0	188,884	000,010	188,884
PAWNEE	523,551	522,696	855	608,912	276,998	331,914
PAYNE	878,435	876,091	2,343	2,162,053	1,294,244	867,809
PITTSBURG	9	9	0	65,135,704	0	65,135,704
PONTOTOC POTTAWATOMIE	2,424,755	2,424,755	0	893,592 671,883	102,505	791,087
POTTAWATOMIE PUSHMATAHA	1,810,018 0	1,795,383 0	14,635 0	671,883 167,267	505,838 0	166,045 167,267
ROGER MILLS	670,286	288,671	381,615	132,919,501	11,843,458	121,076,043
ROGERS	33,442	33,442	0	617,383	4,722	612,661
SEMINOLE	1,982,863	1,976,161	6,701	1,656,259	1,065,536	590,723
SEQUOYAH	0	0	0	5,303,697	0	5,303,697
STEPHENS	6,090,396	5,883,285	207,111	51,386,625	11,621,219	39,765,406
TEXAS	4,157,160	4,092,241	64,919	129,955,641	1,737,076	128,218,565
TILLMAN	67,140 311,071	67,140	0	1 139 599	180 881	0
TULSA WAGONER	311,071 35,588	308,327 35,588	2,744	1,139,599 179,048	180,881 6,038	958,718 173,010
WAGONER	295,782	295,782	0	2,535,926	113,661	2,422,265
WASHITA	564,832	288,012	276,820	70,224,965	9,772,741	60,452,224
WOODS	646,983	605,317	41,666	22,115,025	2,291,023	19,824,002
WOODWARD	176,919	118,053	58,866	26,856,613	1,065,214	25,791,399
HOODINAD	-					
				4 570 405 500	404 005 470	1,414,600,022
TOTAL FOR YEAR	71,047,405	67,465,856	3,581,549	1,579,425,500	164,825,478	
TOTAL FOR YEAR DAILY AVERAGE	194,650	184,838	9,812	4,327,193	451,577	3,875,616
TOTAL FOR YEAR DAILY AVERAGE AVERAGE PRICE FOR YEAR	194,650 \$18.02	184,838 \$18.05	9,812 \$17.46	4,327,193 \$2.04	451,577 \$2.08	3,875,616 \$2.04
TOTAL FOR YEAR DAILY AVERAGE	194,650	184,838	9,812	4,327,193	451,577	3,875,616

# Oklahoma Corporation Commission Oil and Gas Conservation Division Technical Services Department **1998** Annual Liquids and Gas Runs in Barrels and MCF

ADAIR ALFALFA ATOKA BEAVER BECKHAM BLAINE BRYAN CADDO CANADIAN CARTER CHEROKEE CHOCTAW CIMARRON CLEVELAND COAL COMANCHE COTTON CARIG COTTON CRAIG CRAIG CREK CUSTER CUSTER	0 739,305 459 1,102,594 435,337 415,411 2,596,901 1,427,558 10,005,101 0 0 184,113 801,441 126,351 168,259 166,136	0 693,200 960,529 226,506 253,447 53,261 2,215,536 1,242,412 9,971,630 0 0 0 179,278 794,657	0 46,105 0 142,064 208,832 161,965 0 381,365 185,146 33,471 0 0 4,835	0 7,321,851 1,686,977 66,543,830 63,888,384 54,028,520 2,079,798 93,988,901 57,477,259 20,448,343	0 4165823 0 2,144,250 1,028,924 5,081,485 109,348 3,060,505 9,498,091	0 3,156,028 1,686,977 64,399,580 62,859,460 48,947,035 1,970,450 90,928,396
ATOKA BEAVER BECKHAM BLAINE BRYAN CADDO CANADIAN CANTER CHEROKEE CHOCTAW CIMARRON CLEVELAND CLEVELAND COATON CLEVELAND COATON CARIG COTION CRAIG CREEK CUSTER	459 1,102,594 435,337 415,411 53,261 2,596,901 1,427,558 10,005,101 0 0 184,113 801,441 126,351 168,259	459 960,529 226,506 253,447 53,261 2,215,536 1,242,412 9,971,630 0 0 179,278	0 142,064 208,832 161,965 0 381,365 185,146 33,471 0 0 0	1,686,977 66,543,830 63,888,384 54,028,520 2,079,798 93,988,901 57,477,259	0 2,144,250 1,028,924 5,081,485 109,348 3,060,505	1,686,977 64,399,580 62,859,460 48,947,035 1,970,450 90,928,396
BEAVER BECKHAM BLAINE BRYAN CADDO CANADIAN CARTER CHEROKEE CHOCTAW CIMARRON CLEVELAND COAL COMANCHE COTTON CRAIG CRAIG CREE CUSTER	1,102,594 435,337 415,411 53,261 2,596,901 1,427,558 10,005,101 0 0 184,113 801,441 126,351 168,259	960,529 226,506 253,447 53,261 2,215,536 1,242,412 9,971,630 0 0 179,278	142,064 208,832 161,965 0 381,365 185,146 33,471 0 0 0	66,543,830 63,888,384 54,028,520 2,079,798 93,988,901 57,477,259	2,144,250 1,028,924 5,081,485 109,348 3,060,505	64,399,580 62,859,460 48,947,035 1,970,450 90,928,396
BECKHAM BLAINE BRYAN CADDO CANADIAN CARTER CHEROKEE CHOCTAW CIMARRON CLEVELAND COAL COMANCHE COTON COAL COTON CAIG CCRIG CREEK	435,337 415,411 53,261 2,596,901 1,427,558 10,005,101 0 0 184,113 801,441 126,351 168,259	226,506 253,447 53,261 2,215,536 1,242,412 9,971,630 0 0 179,278	208,832 161,965 0 381,365 185,146 33,471 0 0	63,888,384 54,028,520 2,079,798 93,988,901 57,477,259	1,028,924 5,081,485 109,348 3,060,505	62,859,460 48,947,035 1,970,450 90,928,396
BLAINE BRYAN CADDO CANADIAN CARTER CHEROKEE CHOCTAW CIMARRON CLEVELAND COAL COMANCHE COTTON CRAIG CRAIG CREEK CUSTER	415,411 53,261 2,596,901 1,427,558 10,005,101 0 184,113 801,441 126,351 168,259	253,447 53,261 2,215,536 1,242,412 9,971,630 0 0 179,278	161,965 0 381,365 185,146 33,471 0 0	54,028,520 2,079,798 93,988,901 57,477,259	5,081,485 109,348 3,060,505	48,947,035 1,970,450 90,928,396
BRYAN CADDO CANADIAN CARTER CHEROKEE CHOCTAW CIMARRON CLEVELAND COAL COMANCHE COTTON CRAIG CRAIG CREEK CUSTER	53,261 2,596,901 1,427,558 10,005,101 0 184,113 801,441 126,351 168,259	53,261 2,215,536 1,242,412 9,971,630 0 0 179,278	0 381,365 185,146 33,471 0 0	2,079,798 93,988,901 57,477,259	109,348 3,060,505	1,970,450 90,928,396
CADDO CANADIAN CARTER CHEROKEE CHOCTAW CIMARRON CLEVELAND COAL COMANCHE COTTON CRAIG CRAIG CREE CUSTER	2,596,901 1,427,558 10,005,101 0 184,113 801,441 126,351 168,259	2,215,536 1,242,412 9,971,630 0 0 179,278	185,146 33,471 0 0	93,988,901 57,477,259	3,060,505	90,928,396
CARTER CHEROKEE CHOCTAW CIMARRON CLEVELAND COAL COMANCHE COTTON CRAIG CREEK CUSTER	10,005,101 0 184,113 801,441 126,351 168,259	9,971,630 0 0 179,278	33,471 0 0		9,498,091	
CHEROKEE CHOCTAW CIMARRON CLEVELAND COAL COMANCHE COTTON CRAIG CREEK CUSTER	0 0 184,113 801,441 126,351 168,259	0 0 179,278	0	20 448 343		47,979,168
CHOCTAW CIMARRON CLEVELAND COAL COMANCHE COTTON CRAIG CREEK CUSTER	0 184,113 801,441 126,351 168,259	0 179,278	0		10,765,521	9,682,822
CIMARRON CLEVELAND COAL COMANCHE COTTON CRAIG CREEK CUSTER	184,113 801,441 126,351 168,259	179,278	-	0	0	0
CLEVELAND COAL COMANCHE COTTON CRAIG CREEK CUSTER	801,441 126,351 168,259			0	0	0
COAL COMANCHE COTTON CRAIG CREEK CUSTER	126,351 168,259	794,007	4,835	3,524,571 2,342,795	234,744 1,626,436	3,289,827 716,359
COMANCHE COTTON CRAIG CREK CUSTER	168,259	122,429	3,923	5,337,660	184,407	5,153,253
COTTON CRAIG CREEK CUSTER		159,487	8,772	4,613,914	157,095	4,456,819
CREEK CUSTER	100,130	166,136	0	64,137	16,985	47,152
CUSTER	908	908	0	51,688	0	51,688
	2,649,083	2,647,155	1,928	3,145,061	1,845,918	1,299,143
DELAWARE	890,715	270,328	620,387	81,016,408	1,654,224	79,362,184
	0	0	0	0	0	0
DEWEY	698,309	512,019	186,289	42,406,586	4,133,520	38,273,066
ELLIS	797,381	611,230	186,151	37,614,308	2,534,766	35,079,542
GARFIELD	742,221	684,299	57,923	20,717,638	13,435,629	7,282,009
GARVIN GRADY	3,896,104 6,171,883	3,795,303 5,614,151	100,801 557,731	33,789,109 97,855,814	25,299,599 16,942,343	8,489,510 80,913,471
GRADY	728,228	711,855	16,373	3,534,015	2,865,658	668,357
GREER	3,929	3,929	0	83,821	2,005,050	83,692
HARMON	9,191	9,191	0	0	0	0
HARPER	256,171	170,447	85,724	36,466,378	187,797	36,278,581
HASKELL	1,320	0	1,320	22,469,639	0	22,469,639
HUGHES	400,228	380,393	19,835	7,508,235	664,825	6,843,410
JACKSON	188,558	188,558	0	0	0	0
JEFFERSON	199,744	199,744	0	25,373	15,415	9,958
JOHNSTON	8,906	8,906	0	1,385	0	1,385
KAY KINGFISHER	835,284 1,522,167	827,306 1,423,325	7,978 98,843	1,527,835 35,446,676	920,565 19,368,826	607,270 16,077,850
KINGFISHER	49,727	43,002	6,725	14,005,030	19,300,020	14,005,030
LATIMER	49,727	43,002	0,725	138,855,637	0	138,855,637
LEFLORE	0	0	0	35,194,012	0	35,194,012
LINCOLN	1,917,060	1,890,893	26,167	7,824,774	4,401,363	3,423,411
LOGAN	702,222	693,289	8,932	8,839,316	6,661,381	2,177,935
LOVE	583,216	578,496	4,720	4,599,238	680,373	3,918,865
MCCLAIN	1,378,243	1,313,136	65,107	17,950,176	11,759,961	6,190,215
MCCURTAIN	0	0	0	0	0	0
MCINTOSH	897	488	409	4,438,557	5,378	4,433,179
MAJOR MARSHALL	2,426,499 208,259	2,111,715 201,253	314,784 7,007	59,133,891 4,722,361	<u>22,676,778</u> 1,119,864	36,457,113 3,602,497
MAKSHALL	31,472	31,472	0	4,722,301	1,119,004	5,002,497
MURRAY	617,421	617,421	0	16,482	12,563	3,919
MUSKOGEE	62,539	62,317	222	614,862	19,694	595,168
NOBLE	1,243,799	1,237,105	6,694	4,353,262	2,840,057	1,513,205
NOWATA	196,512	196,512	0	2,209,296	226,580	1,982,716
OKFUSKEE	530,402	525,585	4,817	3,586,248	1,490,068	2,096,180
OKLAHOMA	2,024,064	1,931,288	92,776	15,943,822	8,686,337	7,257,485
OKMULGEE	426,272	420,330	5,942	1,852,786	415,073	1,437,713
OSAGE	4,204,988	4,204,988	0	2,668,311	1,287,951	1,380,360
OTTAWA PAWNEE	0 539,591	0 537,895	0 1,696	0 702,150	0 420,917	0 281,233
PAWNEE	961,677	958,233	3,444	2,742,897	1,807,526	935,371
PITTSBURG	185	936,233	178	75,080,808	26,438	75,054,370
PONTOTOC	2,769,833	2,769,833	0	480,677	110,060	370,617
POTTAWATOMIE	2,107,237	2,106,899	338	823,776	672,422	151,354
PUSHMATAHA	0	0	0	0	0	0
ROGER MILLS	791,634	275,809	515,826	152,958,358	1,152,879	151,805,479
ROGERS	32,152	32,152	0	486,853	6,562	480,291
SEMINOLE	2,118,631	2,110,647	7,984	1,707,186	1,210,082	497,104
SEQUOYAH	0	0	0	5,598,910	0	5,598,910
STEPHENS	7,273,125	6,931,660	341,465	44,443,862	16,509,401	27,934,461 109,360,038
TEXAS TILLMAN	3,967,321 60,252	3,830,678 60,252	136,643 0	111,899,461 0	2,539,423	109,360,038
TULSA	325,494	325,494	0	640,068	235,590	404,478
WAGONER	53,667	53,667	0	86,596	7,147	79,449
WASHINGTON	340,868	340,868	0	2,382,089	141,990	2,240,099
WASHITA	537,829	274,841	262,987	68,222,650	410,211	67,812,439
WOODS	888,867	818,871	69,995	21,053,909	3,527,518	17,526,391
WOODWARD	202,069	113,195	88,875	25,984,782	978,723	25,006,059
TOTAL FOR YEAR	77,796,579	72,698,303	5,098,276	1,649,110,067	219,983,138	1,429,126,929
DAILY AVERAGE	213,141	199,173	13,968	4,518,110	602,694	3,915,416
AVERAGE PRICE FOR YEAR	\$12.97	\$12.95	\$13.30	\$1.86	\$1.81	\$1.87
TOTAL FOR 1 YEAR AGO	83,445,148	76,468,414	6,976,734	1,713,192,284	255,155,520	1,458,036,764 3,994,621
DAILY AVERAGE 1 YEAR AGO AVERAGE PRICE 1 YEAR AGO	228,617 \$19.98	209,503 \$20.01	19,114 \$19.65	4,693,677 \$2.31	699,056 \$2.26	3,994,621 \$2.32

# Oklahoma Corporation Commission Oil and Gas Conservation Division Technical Services Department **1997** Annual Liquids and Gas Runs in Barrels and MCF

County	Total Liquids (1+2)	Crude Oil Product Code 1	Condensate Oil Product Code 2	Total Gas (4+5)	Casinghead Gas Product Code 4	Natural Gas Product Code 5
AD	AIR 0	0	0	0	0	0
ALFA		1,097,375	57,724	9,042,070	3562907	5,479,163
ATC		1,022	1	1,970,368	0	1,970,368
BEAV		1,030,364 235,915	190,440 268,184	68,258,991 66,400,944	2,896,909 372,556	65,362,082 66,028,388
BLA		235,915	294,099	53,436,260	5,226,724	48,209,536
BRY		59,220	771	2,265,667	306,405	1,959,262
CAD		2,225,662	462,797	100,199,057	5,999,560	94,199,497
CANAD		1,406,293	275,604	57,143,855	11,072,745	46,071,110
CART		10,701,150	40,504	18,304,638	11,937,728	6,366,910
CHERO		0	0	0	0	0
CHOCT		165,563	0 5,462	0 4,048,545	0 232,229	3,816,316
CLEVELA		949,481	6,527	2,823,176	1,873,031	950,145
CC		163,734	7,423	5,660,265	247,957	5,412,308
COMANC	HE 209,919	196,419	13,500	5,749,515	302,080	5,447,435
СОТТ		203,776	0	38,435	18,965	19,470
CR		2,210	0	318	0	318
CRE		2,997,452 121,130	4,115 795,668	3,289,650 86,740,781	2,151,043 2,637,732	1,138,607 84,103,049
DELAWA		0	0	00,740,781	2,037,732	04,103,049
DEU		525,057	234,101	40,335,640	5,483,589	34,852,051
	IS 893,144	677,192	215,952	40,366,630	3,234,884	37,131,746
GARFI		842,695	80,281	22,800,006	11,786,253	11,013,753
GAR		4,216,188	181,352	41,889,171	32,500,813	9,388,358
GRA		4,333,398	867,692	104,954,497	24,295,038	80,659,459
GR/ GRE		847,402 5,859	21,170 0	3,758,847 150,991	1,878,336 804	1,880,511 150,187
HARN		10,983	0	150,991	004	150,187
HARF		172,049	120,510	38,918,473	359,448	38,559,025
HASK		0	0	23,898,432	516	23,897,916
HUGH		457,766	23,364	8,908,592	829,578	8,079,014
JACKS		184,619	0	0	0	0
JEFFERS		205,729	0	43,312	15,652	27,660
	ON 15 AY 981,467	0 969,966	15 11,501	4,557 1,861,287	0 1,202,152	4,557 659,135
KINGFISH		1,624,670	119,218	37,764,800	21,612,526	16,152,274
KIO		44,956	11,007	5,778,849	0	5,778,849
LATIN		0	0	130,636,192	0	130,636,192
LEFLO		0	0	26,515,298	5,739	26,509,559
LINCO		1,357,535	15,860	8,939,105	5,584,325	3,354,780
LOG	AN 873,902 VE 585,572	859,155 578,682	14,747 6,890	10,107,504 3,758,918	7,837,061 676,070	2,270,443 3,082,848
MCCL		1,326,077	70,755	19,041,662	12,931,296	6,110,366
MCCURT		0	0	0	0	0
MCINTO		562	525	2,945,678	7,939	2,937,739
MA		2,413,996	435,105	58,459,081	22,517,851	35,941,230
MARSH		212,432	10,895	5,370,877	1,465,755	3,905,122
MAN		29,266 605,911	0	65 37,011	0 37,011	65 0
MUSKO		85,918	140	694,244	35,366	658,878
NO		1,329,443	9,794	4,070,498	3,185,139	885,359
NOW		246,158	0	951,007	198,885	752,122
OKFUS		672,235	11,639	3,673,546	1,570,055	2,103,491
OKLAHO		2,188,066	111,850	18,063,210	10,752,380	7,310,830
OKMULO		537,836 4,662,311	4,254 447	2,137,218 2,557,449	491,849 1,288,413	1,645,369 1,269,036
OSA OTTA		4,002,311	<u>447</u> 0	2,557,449	1,200,413	1,209,030
PAWN		683,589	1,903	876,048	750,306	125,742
PA		1,130,528	4,109	3,026,594	2,228,922	797,672
PITTSBL	RG 450	0	450	92,546,177	0	92,546,177
PONTOT		3,110,032	94	414,372	99,290	315,082
POTTAWATO		2,793,697	1,435	936,310	794,448	141,862
PUSHMATA ROGER MI		0 156,513	0 743,011	0 160,077,829	0 1,458,278	0 158,619,551
ROGER MI		52,088	0	193,618	17,584	176,034
SEMINO		2,373,342	6,995	1,504,513	1,117,078	387,435
SEQUO	AH 165	165	0	6,886,154	0	6,886,154
STEPHE		7,112,198	566,866	52,993,643	19,735,615	33,258,028
TEX	- / / -	2,850,324	81,092	105,922,068	3,041,688	102,880,380
TILLM		56,701 411,029	0 384	0 705,809	0 248,502	0 457,307
WAGON		68,318	195	31,010	15,252	457,307 15,758
WASHINGT		369,909	139	1,870,810	226,838	1,643,972
WASH		199,272	309,924	73,960,403	411,514	73,548,889
WOO	TA 509,196			26,538,355	3,714,406	22,823,949
	DS 1,118,364	1,004,249	114,115			
WOODWA	DS 1,118,364		114,115 144,139	29,943,389	672,505	29,270,884
	DS 1,118,364 RD 238,538	1,004,249 94,399	144,139	29,943,389	672,505	
TOTAL FOR YE	DS 1,118,364 RD 238,538 AR 83,445,148	1,004,249 94,399 76,468,414	144,139 6,976,734	29,943,389 1,713,192,284	672,505 255,155,520	1,458,036,764
TOTAL FOR YE DAILY AVERA	DS 1,118,364 RD 238,538 AR 83,445,148 GE 228,617	1,004,249 94,399 76,468,414 209,503	144,139 6,976,734 19,114	29,943,389 1,713,192,284 4,693,677	672,505 255,155,520 699,056	1,458,036,764 3,994,621
TOTAL FOR YE	DS 1,118,364 RD 238,538 AR 83,445,148 GE 228,617 AR \$19,98	1,004,249 94,399 76,468,414	144,139 6,976,734	29,943,389 1,713,192,284	672,505 255,155,520	1,458,036,764
TOTAL FOR YE DAILY AVERA AVERAGE PRICE FOR YE	DS 1,118,364 RD 238,538 AR 83,445,148 GE 228,617 AR \$19,98 30 85,623,872 30 233,945	1,004,249 94,399 76,468,414 209,503 \$20.01	144,139 6,976,734 19,114 \$19.65	29,943,389 1,713,192,284 4,693,677 \$2.31	672,505 255,155,520 699,056 \$2.26	1,458,036,764 3,994,621 \$2.32

# Oklahoma Corporation Commission Oil and Gas Conservation Division Technical Services Department **1996** Annual Liquids and Gas Runs in Barrels and MCF

County	Total Liquids (1+2)	Crude Oil Product Code 1	Condensate Oil Product Code 2	Total Gas (4+5)	Casinghead Gas Product Code 4	Natural Gas Product Code 5
ADAIR	(95)	(95)	0	0	0	0
ALFALFA	1,379,351	1,299,437	79,914	10,695,731	4042726	6,653,005
ATOKA	784	612	172	1,903,390	0	1,903,390
BEAVER	1,501,948	1,228,158	273,790	73,237,818	3,263,696	69,974,122
BECKHAM BLAINE	573,386 708,831	248,355 264,701	325,031 444,130	68,885,037 57,781,882	345,961 5,176,793	68,539,076 52,605,089
BRYAN	64,910	64,008	902	2,123,379	435,133	1,688,246
CADDO	2,841,132	2,308,752	532,380	93,838,629	7,174,756	86,663,873
CANADIAN	1,875,010	1,580,250	294,760	56,158,835	11,640,527	44,518,308
CARTER	11,093,577	11,068,803	24,774	18,771,896	11,631,077	7,140,819
CHEROKEE	0	0	0	0	0	0
CHOCTAW CIMARRON	0 221,248	0 215,623	0 5,625	0 4,711,000	0 250.158	0 4,460,842
CLEVELAND	914,186	900,176	14,010	3,137,857	1,922,582	1,215,275
COAL	190,884	185,074	5,810	4,885,146	295,873	4,589,273
COMANCHE	328,706	313,901	14,805	5,472,834	340,457	5,132,377
COTTON	217,298	217,298	0	32,517	14,444	18,073
CRAIG	2,189	2,189	0	0	0	0
CREEK	3,139,831	3,133,489	6,342	3,502,114	2,207,745	1,294,369
CUSTER DELAWARE	1,009,557 0	145,239 0	864,318 0	89,890,101 0	2,288,581 0	87,601,520 0
DELAWARE	772,395	522,162	250,233	41,232,407	6,168,816	35,063,591
ELLIS	832,026	611,559	220,467	36,958,897	5,213,962	31,744,935
GARFIELD	997,152	905,895	91,257	23,582,893	12,465,590	11,117,303
GARVIN	4,584,608	4,464,446	120,162	41,617,309	31,793,949	9,823,360
GRADY	4,465,347	3,655,899	809,448	111,719,482	26,967,408	84,752,074
GRANT	929,401	906,035	23,366	3,632,532	1,921,525	1,711,007
GREER HARMON	6,327 14,558	6,327 14,558	0	170,182 0	773	169,409
HARMON	260,452	14,556	95,210	41,309,614	545,796	40,763,818
HASKELL	0	0	00,210	29,856,422	67,763	29,788,659
HUGHES	535,816	513,750	22,066	9,240,833	870,371	8,370,462
JACKSON	203,060	203,060	0	0	0	0
JEFFERSON	230,017	230,017	0	43,536	19,062	24,474
JOHNSTON	29	0	29	5,383	0	5,383
KAY KINGFISHER	960,092 2,067,857	946,729 1,915,394	13,363 152,463	1,528,776 39,482,462	907,635 22,379,107	621,141 17,103,355
KINGFISHER	44.972	44.646	326	78,953	22,379,107	78,953
LATIMER	0	0	020	134,565,707	294,912	134,270,795
LEFLORE	0	0	0	28,586,369	190,411	28,395,958
LINCOLN	1,151,551	1,125,331	26,220	8,460,309	5,067,374	3,392,935
LOGAN	962,226	947,148	15,078	10,212,659	7,951,170	2,261,489
LOVE	596,355	586,074	10,281	2,498,397	872,327	1,626,070
MCCLAIN MCCURTAIN	1,499,341 0	1,417,965 0	81,376 0	19,887,608 0	14,020,389 0	<u>5,867,219</u> 0
MCINTOSH	1,939	416	1,523	2,434,734	8,004	2,426,730
MAJOR	3,051,046	2,618,205	432,841	60,971,266	24,896,589	36,074,677
MARSHALL	257,273	247,721	9,552	5,972,446	1,609,089	4,363,357
MAYES	35,153	35,153	0	65	0	65
MURRAY	752,979	752,979	0	68,972	68,972	0
MUSKOGEE	110,994 1,256,980	110,756 1,243,585	238 13,395	438,874 3,657,562	39,927 2,803,938	398,947 853,624
NOBLE NOWATA	245,904	245,904	13,395	627,054	2,803,938	518,565
OKFUSKEE	718,425	703,455	14,970	3,437,817	1,556,468	1,881,349
OKLAHOMA	2,411,239	2,240,366	170,873	18,441,467	10,662,736	7,778,731
OKMULGEE	627,509	624,443	3,066	2,296,778	623,982	1,672,796
OSAGE	4,937,612	4,928,533	9,079	2,592,273	1,261,713	1,330,560
OTTAWA	0	0 742.075	0	0	0	0
PAWNEE	745,755 1,214,294	742,075 1,210,310	3,680 3,984	963,017 3,073,481	905,664 2.149,452	57,353 924,029
PATNE	1,214,294	1,210,310	3,964	80,137,356	43,276	80,094,080
PONTOTOC	2,958,763	2,958,448	315	406,210	119,655	286,555
POTTAWATOMIE	2,658,824	2,657,267	1,557	1,154,709	980,996	173,713
PUSHMATAHA	0	0	0	376	0	376
ROGER MILLS	983,127	173,555	809,572	169,237,606	2,634,877	166,602,729
ROGERS	48,109	48,109	0	135,484	22,980	112,504
SEMINOLE SEQUOYAH	2,269,295 0	2,261,980 0	7,315 0	1,400,227 5,654,738	928,612 150,693	471,615 5,504,045
SEQUOYAH	7,923,836	7,375,753	548,083	56.991.976	21,180,469	35,811,507
TEXAS	2,272,903	2,225,824	47,079	105,057,028	1,077,275	103,979,753
TILLMAN	73,199	73,199	0	0	0	0
TULSA	440,007	438,861	1,146	495,953	245,227	250,726
WAGONER	82,360	82,360	0	49,485	26,375	23,110
WASHINGTON	386,321	386,183	138	1,528,613	275,458	1,253,155
WASHITA WOODS	472,581 1,243,597	195,829 1,131,971	276,752 111,626	73,894,839 26,816,196	513,735 4,279,749	73,381,104 22,536,447
WOODS	267,027	1,131,971	136,752	29,824,235	4,279,749	22,536,447
TOOD TAND	201,021	100,210	100,102	20,024,200	700,120	20,000,107
	85,623,872	78,201,888	7,421,984	1,737,459,733	268,659,377	1,468,800,356
TOTAL FOR YEAR						
DAILY AVERAGE	233,945	213,666	20,279	4,747,158	734,042	4,013,116
DAILY AVERAGE AVERAGE PRICE FOR YEAR	233,945 \$20.96	\$20.95	\$21.09	\$2.14	\$2.15	\$2.14
DAILY AVERAGE	233,945					

# Oklahoma Corporation Commission Oil and Gas Conservation Division Technical Services Department **1995** Annual Liquids and Gas Runs in Barrels and MCF

County	Total Liquids (1+2)	Crude Oil Product Code 1	Condensate Oil Product Code 2	Total Gas (4+5)	Casinghead Gas Product Code 4	Natural Gas Product Code 5
ADAIR	(365)	0	(365)	0	0	0
ALFALFA	1,389,561	1,297,843	91,718	11,998,961	4680825	7,318,136
ATOKA	453	453	0	2,315,656	0	2,315,656
BEAVER	1,839,483	1,547,728	291,755	73,585,631	3,764,576	69,821,055
BECKHAM	553,620	184,745	368,875	69,005,280	215,036	68,790,244
BLAINE	553,593	245,755	307,838	59,118,375	6,003,455	53,114,920
BRYAN	61,909	60,717	1,192	1,923,991	392,709	1,531,282
CADDO	3,026,600	2,522,486	504,114	93,242,903	10,332,944	82,909,959
CANADIAN	1,998,663	1,674,973	323,690	61,428,755	13,453,307	47,975,448
CARTER	11,433,907	11,414,846	19,061	17,453,812	11,350,730	6,103,082
CHEROKEE	0	0	0	0	0	0
CHOCTAW	0	0	0	0	0	0
CIMARRON	270,221	260,619	9,602	5,197,755	348,341	4,849,414
CLEVELAND	996,641 162,654	983,012 158,955	13,629 3,699	3,191,736 4,505,794	2,153,084 220,230	1,038,652
COAL COMANCHE	292,934	279,568	13,366	4,981,153	513,731	4,285,564 4,467,422
COTTON	232,865	232,865	0	4,501,155	0	0
CRAIG	2,780	2,780	0	0	0	0
CREEK	3,190,889	3,182,491	8,398	3,769,409	2,315,731	1,453,678
CUSTER	1,116,028	113,627	1,002,401	92,517,959	3,536,937	88,981,022
DELAWARE	0	0	0	0	0	0
DEWEY	844,188	560,692	283,496	45,432,713	8,391,652	37,041,061
ELLIS	702,923	532,981	169,942	32,592,573	1,490,391	31,102,182
GARFIELD	1,031,709	944,843	86,866	25,050,317	13,205,584	11,844,733
GARVIN	4,696,527	4,555,420	141,107	41,871,862	31,792,241	10,079,621
GRADY	4,359,770	3,732,930	626,840	112,935,834	29,768,233	83,167,601
GRANT	989,187	962,087	27,100	3,876,840	2,139,138	1,737,702
GREER	6,365	6,365	0	179,703	1,059	178,644
HARMON	15,656	15,656	0	0	0	0
HARPER	256,954	155,206	101,748	45,480,225	945,449	44,534,776
HASKELL	0	0	0	34,059,766	0	34,059,766
HUGHES	595,462	563,389	32,073	10,953,637	825,497	10,128,140
JACKSON	101,002	101,002	0	0	0	0
JEFFERSON	265,794	265,794	0	50,461	31,702	18,759
JOHNSTON	0	0	0	4,046	0	4,046
KAY	1,022,046	1,005,845	16,201	2,051,164	1,156,836	894,328
KINGFISHER	2,306,804	2,059,681	247,123	42,893,165	23,226,932	19,666,233
KIOWA	41,033	40,576	457 371	90,336	0	90,336
LATIMER LEFLORE	371 0	0	0	150,056,257 41,911,749	12,755 0	150,043,502 41,911,749
LINCOLN	1,085,520	1,062,011	23,509	8,028,876	4,777,645	3,251,231
LOGAN	1,113,128	1,095,688	17,440	10,518,359	8,200,492	2,317,867
LOVE	594,471	582,636	11,835	2,164,766	690,420	1,474,346
MCCLAIN	1,600,001	1,558,365	41,636	21,183,528	14,651,155	6,532,373
MCCURTAIN	0	0	0	0	0	0
MCINTOSH	4,525	1,337	3,188	3,218,595	7,184	3,211,411
MAJOR	3,537,679	3,071,733	465,946	66,317,989	27,997,455	38,320,534
MARSHALL	253,782	242,458	11,324	5,797,830	1,689,797	4,108,033
MAYES	33,028	33,028	0	77	0	77
MURRAY	823,180	820,007	3,173	79,954	79,714	240
MUSKOGEE	118,982	118,825	157	456,385	39,176	417,209
NOBLE	1,357,471	1,343,370	14,101	3,919,346	3,073,983	845,363
NOWATA	284,358	284,358	0	398,585	107,153	291,432
OKFUSKEE	770,207	744,226	25,981	3,740,936	1,640,809	2,100,127
OKLAHOMA	2,872,957	2,578,098	294,859	21,487,950	12,155,700	9,332,250
OKMULGEE	672,706	669,600 4,801,787	3,106 508	2,171,215	586,408	1,584,807
OSAGE	4,802,295	, ,		3,498,171	1,824,793	1,673,378
OTTAWA PAWNEE	0 800,157	0 797.370	0 2,787	0 1,132,360	0 1,026,457	0 105,903
PAVINEE	1,313,285	1,307,700	5,585	2.601.805	2,217,304	384,501
PATINE	548	1,307,700	548	78,414,320	35,958	78,378,362
PONTOTOC	2,916,382	2,916,382	0	385,968	105,088	280,880
POTTAWATOMIE	2,496,868	2,494,910	1,958	1,359,160	1,184,615	174,545
PUSHMATAHA	2,100,000	0	0	0	0	0
ROGER MILLS	1,053,408	169,944	883,464	170,754,824	588,421	170,166,403
ROGERS	53,374	53,374	0	201,671	19,663	182,008
SEMINOLE	2,266,681	2,259,992	6,689	1,457,259	912,156	545,103
SEQUOYAH	0	0	0	6,244,285	0	6,244,285
STEPHENS	7,643,658	7,309,690	333,968	50,575,119	19,844,431	30,730,688
TEXAS	2,098,165	2,044,509	53,656	103,580,227	1,219,720	102,360,507
TILLMAN	75,083	75,083	0	0	0	0
TULSA	436,562	436,094	468	559,289	244,873	314,416
WAGONER	81,679	81,443	236	1,864	1,651	213
WASHINGTON	426,115	426,045	70	748,614	221,353	527,261
WASHITA	390,014	119,939	270,075	57,635,975	636,097	56,999,878
WOODS WOODWARD	1,087,389	969,156	118,233	26,324,297	4,261,278	22,063,019
	235,066	116,860	118,206	26,741,648	954,963	25,786,685
WOODWARD					000 005 017	1,492,164,048
	07.050.051	00.051.010				
TOTAL FOR YEAR	87,656,951	80,251,948	7,405,003	1,775,429,065	283,265,017	
TOTAL FOR YEAR DAILY AVERAGE	240,156	219,868	20,288	4,864,189	776,069	4,088,121
TOTAL FOR YEAR DAILY AVERAGE AVERAGE PRICE FOR YEAR	240,156 \$16.78	219,868 \$16.77	20,288 \$16.93	4,864,189 \$1.43	776,069 \$1.45	4,088,121 \$1.43
TOTAL FOR YEAR DAILY AVERAGE	240,156	219,868	20,288	4,864,189	776,069	4,088,121

# Oklahoma Corporation Commission Oil and Gas Conservation Division Technical Services Department **1994** Annual Liquids and Gas Runs in Barrels and MCF

County	Total Liquids (1+2)	Crude Oil Product Code 1	Condensate Oil Product Code 2	Total Gas (4+5)	Casinghead Gas Product Code 4	Natural Gas Product Code 5
ADAIR	167	0	167	0	0	0
ALFALFA	1,112,148	1,064,933	47,215	12,792,311	4906114	7,886,197
ΑΤΟΚΑ	881	881	0	3,204,997	0	3,204,997
BEAVER	1,933,363	1,664,491	268,872	78,215,280	4,250,388	73,964,892
BECKHAM	505,962	215,350	290,612	73,783,549	198,064	73,585,485
BLAINE	532,923	224,950	307,973	61,605,761	6,647,624	54,958,137
BRYAN CADDO	73,330 3,327,933	71,201 2,861,910	2,129 466,023	2,124,049 89,436,924	509,334 10,858,333	1,614,715 78,578,591
CANADIAN	2,038,214	1,669,203	369,011	67,834,897	14,745,861	53,089,036
CARTER	11,710,728	11,686,558	24,170	18,931,927	12,153,194	6,778,733
CHEROKEE	0	0	0	0	0	0
CHOCTAW	0	0	0	0	0	0
CIMARRON	269,795	256,707	13,088	6,736,509	398,986	6,337,523
CLEVELAND	1,059,154 153,869	1,048,656 146,978	10,498 6,891	3,284,948 4,761,247	2,310,380 264,443	974,568 4,496,804
COAL	309,267	288,979	20,288	5,262,166	264,443	4,496,604
COTTON	254,821	254,821	0	0,202,100	010,000	0
CRAIG	3,360	3,360	0	0	0	0
CREEK	3,394,188	3,384,588	9,600	3,988,104	2,346,970	1,641,134
CUSTER	1,408,679	139,660	1,269,019	111,723,104	4,873,648	106,849,456
DELAWARE	0	0	0	0	0	0
DEWEY	896,092	578,054	318,038	48,685,198	10,120,595	38,564,603
ELLIS GARFIELD	583,372 1,281,565	418,045 1,169,786	165,327 111,779	32,033,663 26,546,615	1,435,053 14,649,729	30,598,610 11,896,886
GARVIN	4,651,029	4,556,116	94,913	44,167,187	33,333,093	10,834,094
GRADY	4,271,407	3,651,952	619,455	113,523,211	31,102,458	82,420,753
GRANT	1,238,879	1,205,092	33,787	4,902,101	2,698,115	2,203,986
GREER	8,259	8,259	0	158,673	0	158,673
HARMON	19,019	19,019	0	0	0	0
HARPER	280,058	169,959	110,099	47,754,227	672,615	47,081,612
HASKELL HUGHES	8,931 655,853	8,931 618,129	0 37,724	29,995,440 10,830,189	0 913,922	29,995,440 9,916,267
JACKSON	59,987	59,987	0	10,830,189	913,922	9,910,207
JEFFERSON	432,562	432,562	0	132,227	37,206	95,021
JOHNSTON	168	139	29	13,135	0	13,135
KAY	1,145,570	1,136,800	8,770	2,448,746	1,272,217	1,176,529
KINGFISHER	2,137,994	1,988,694	149,300	42,288,229	23,164,113	19,124,116
KIOWA	46,205	46,049	156	150,568	0	150,568
LATIMER	20 0	20	0	172,708,833 36,917,737	51,378 40	172,657,455 36,917,697
LINCOLN	1,113,420	1,081,566	31,854	8,058,819	4,802,492	3,256,327
LOGAN	1,054,375	1,036,016	18,359	11,342,100	8,628,079	2,714,021
LOVE	677,056	667,684	9,372	2,626,225	794,988	1,831,237
MCCLAIN	1,772,673	1,733,838	38,835	22,377,737	15,775,976	6,601,761
MCCURTAIN	0	0	0	0	0	0
MCINTOSH MAJOR	3,838 4,024,075	1,540 3,536,351	2,298 487,724	3,340,582 70,442,410	7,810 29,914,599	3,332,772 40,527,811
MAJOR	290,676	276,942	13,734	6,209,341	2,225,938	3,983,403
MAYES	38,095	38,095	0	37	0	37
MURRAY	838,252	838,252	0	122,228	91,329	30,899
MUSKOGEE	141,645	141,565	80	517,421	61,890	455,531
NOBLE	1,487,381	1,469,469	17,912	4,446,503	3,318,440	1,128,063
NOWATA	329,674	329,674	0	393,845	75,217	318,628
OKFUSKEE OKLAHOMA	919,898 2,852,173	891,027 2,712,062	28,871 140,111	4,212,566 22,489,511	1,850,593 13,696,986	2,361,973 8,792,525
OKLAHOMA	733,698	728,929	4,769	22,469,511	581,551	2,129,936
OSAGE	5,030,811	5,030,515	296	3,687,893	2,166,227	1,521,666
OTTAWA	0	0	0	0	0	0
PAWNEE	852,905	852,384	521	1,332,604	1,158,426	174,178
PAYNE	1,386,893	1,380,822	6,071	2,817,188	2,249,851	567,337
PITTSBURG PONTOTOC	12,236 3,071,613	11,564 3,071,458	672 155	88,776,989 618,036	80,484 279,619	88,696,505 338,417
PONTOTOC	2,620,752	2,618,943	1,809	1,649,591	1,479,936	169,655
PUSHMATAHA	2,020,732	2,010,040	0	29,493	0	29,493
ROGER MILLS	1,225,395	220,018	1,005,377	188,165,166	829,758	187,335,408
ROGERS	60,015	59,747	268	158,719	27,575	131,144
SEMINOLE	2,479,377	2,474,930	4,447	1,848,525	1,056,566	791,959
SEQUOYAH	7 282 026	0	0	6,968,813	0	6,968,813
STEPHENS TEXAS	7,383,036	7,133,009	250,027 49,468	48,381,458 111,229,319	16,931,914 1,349,673	31,449,544 109,879,646
TILLMAN	95,424	95,424	49,408	0	1,349,073	109,879,040
TULSA	477,773	477,773	0	662,946	278,867	384,079
WAGONER	105,082	104,789	293	3,382	0	3,382
WASHINGTON	462,868	462,868	0	475,160	122,313	352,847
WASHITA	383,621	129,319	254,302	59,918,227	856,641	59,061,586
WOODS	972,760	854,426	118,334	27,725,871	4,735,617	22,990,254
WOODWARD	320,199	181,281	138,918	28,834,665	852,420	27,982,245
TOTAL FOR YEAR	90,998,504	83,618,694	7,379,810	1,889,516,609	300,741,636	1,588,774,973
DAILY AVERAGE	249,311	229,092	20,219	5,176,758	823,950	4,352,808
AVERAGE PRICE FOR YEAR	\$15.47	\$15.46	\$15.56	\$1.69	\$1.64	\$1.70
TOTAL FOR 1 YEAR AGO	96,819,609	89,280,997	7,538,612	2,016,922,956	311,159,318	1,705,763,638
DAILY AVERAGE 1 YEAR AGO	265,259	244,605	20,654	5,525,816	852,491	4,673,325
AVERAGE PRICE 1 YEAR AGO	\$16.58	\$16.56	\$16.86	\$1.84	\$1.64	\$1.88

# Oklahoma Corporation Commission Oil and Gas Conservation Division Technical Services Department **1993** Annual Liquids and Gas Runs in Barrels and MCF

County	Total Liquids (1+2)	Crude Oil Product Code 1	Condensate Oil Product Code 2	Total Gas (4+5)	Casinghead Gas Product Code 4	Natural Gas Product Code 5
ADAIR	4	4	0	0	0	0
ALFALFA	1,418,078	1,356,441	61,637	13,456,813	5961375	7,495,438
ΑΤΟΚΑ	1,036	936	100	3,613,454	121,860	3,491,594
BEAVER	1,633,760	1,337,431	296,329	85,647,992	4,416,434	81,231,558
BECKHAM	474,008	257,855	216,153	80,238,482	187,566	80,050,916
BLAINE	606,049	257,610	348,439	66,665,468	7,729,781	58,935,687
BRYAN	77,195	75,550	1,645	2,349,273	479,588	1,869,685
CADDO	3,865,144	3,376,712	488,432	89,036,083	10,003,096	79,032,987
CANADIAN CARTER	1,564,267 12,373,361	1,198,136 12,351,966	366,131 21,395	73,690,982 20,077,962	15,854,326 12,754,878	57,836,656 7,323,084
CHEROKEE	0	12,331,300	0	2,926	12,734,070	2,926
CHOCTAW	0	0	0	2,020	0	2,020
CIMARRON	265,536	255.860	9,676	7,238,216	435,476	6,802,740
CLEVELAND	1,156,683	1,141,369	15,314	3,353,325	2,378,650	974,675
COAL	163,428	161,409	2,019	4,690,246	162,335	4,527,911
COMANCHE	223,813	213,043	10,770	5,058,765	492,567	4,566,198
COTTON	280,206	280,206	0	29,177	15,666	13,511
CRAIG	3,529	3,529	0	0	0	0
CREEK	3,710,894	3,696,939	13,955	4,259,999	2,466,373	1,793,626
CUSTER	1,768,312	202,617	1,565,695	125,014,414	6,492,979	118,521,435
DELAWARE	0	0	0	0	0	0
DEWEY	967,420	685,741	281,679	49,176,748	12,866,902	36,309,846
ELLIS	524,169	361,543	162,626	30,904,841	1,388,252	29,516,589
GARFIELD	1,404,222	1,285,491	118,731	29,050,049	15,578,452	13,471,597
GARVIN	5,072,174	4,998,893	73,281	47,363,352	35,894,969	11,468,383
GRADY	4,298,664	3,731,298	567,366 39,434	103,777,571 5,468,343	23,676,686 2.973,188	80,100,885
GRANT GREER	1,972,815 8,601	1,933,381 8,443	<u> </u>	237,892	2,973,100	2,495,155 237,892
HARMON	25,027	25,027	0	237,092	0	237,092
HARMON	301,316	188,993	112,323	52,952,060	223,101	52,728,959
HASKELL	0	0	0	32,722,391	87,493	32,634,898
HUGHES	715,384	677,787	37,597	11,580,961	1,113,547	10,467,414
JACKSON	41,876	41,876	01,007	0	0	0
JEFFERSON	686,234	686,065	169	74,719	69,033	5,686
JOHNSTON	24	0	24	672	0	672
KAY	1,263,019	1,257,629	5,390	2,703,994	1,413,659	1,290,335
KINGFISHER	2,222,009	2,091,245	130,764	43,036,298	24,784,124	18,252,174
KIOWA	36,657	36,416	241	218,530	0	218,530
LATIMER	0	0	0	201,859,732	555,404	201,304,328
LEFLORE	0	0	0	41,314,606	8	41,314,598
LINCOLN	1,159,831	1,140,927	18,904	6,786,423	3,568,626	3,217,797
LOGAN	1,129,710	1,104,449	25,261	11,962,130	9,143,145	2,818,985
LOVE	752,541	735,348	17,193	3,255,347	1,266,167	1,989,180
MCCLAIN	2,037,333	2,006,179	31,154	23,366,428	16,680,119	6,686,309
MCCURTAIN	0	0	0	0	0	0
MCINTOSH	3,251	1,322	1,929	3,534,547	17,122	3,517,425
MAJOR	3,567,551	3,117,998	449,553 14.038	75,775,484	31,460,679	44,314,805
MARSHALL	348,458 49.200	334,420	1	6,789,883	2,647,069	4,142,814
MAYES		49,200 1,027,460	0 6,399	12 239,034	0	12
MURRAY MUSKOGEE	1,033,859 149,975	149,662	313	554,698	110,764 88,218	128,270 466,480
NOBLE	1,720,644	1,699,795	20,849	5,062,253	3,808,752	1,253,501
NOWATA	395,489	395,489	20,049	283,931	57,353	226,578
OKFUSKEE	983,804	957,301	26,503	4,264,114	1,901,578	2,362,536
OKLAHOMA	2,691,375	2,551,140	140,235	25,525,727	14,149,808	11,375,919
OKMULGEE	772,143	766,679	5,464	3,326,514	600,626	2,725,888
OSAGE	5,384,035	5,384,035	0	3,782,389	2,205,221	1,577,168
OTTAWA	0	0	0	0	0	0
PAWNEE	955,182	953,916	1,266	1,591,891	1,439,953	151,938
PAYNE	1,428,106	1,424,845	3,261	2,895,412	2,223,988	671,424
PITTSBURG	1,325	142	1,183	107,472,268	33,032	107,439,236
PONTOTOC	3,411,443	3,411,005	438	540,404	354,662	185,742
POTTAWATOMIE	2,573,540	2,572,914	626	2,626,287	2,467,759	158,528
PUSHMATAHA	0	0	0	0	0	0
ROGER MILLS	1,200,360	252,779	947,581	199,448,549	876,531	198,572,018
ROGERS	74,904	74,904	0	106,527	15,465	91,062
SEMINOLE	2,826,080	2,817,812	8,268	2,345,474	1,331,655	1,013,819
SEQUOYAH	0	0	0	8,410,902	0	8,410,902
STEPHENS	7,977,111	7,716,422	260,689	41,761,310	14,539,038	27,222,272
TEXAS	2,106,749	2,044,847	61,902	120,667,432	1,982,550	118,684,882
TILLMAN	130,766	130,766	0 444	621 427	0	E01.029
TULSA	550,148	549,704		621,437	119,509	501,928
WAGONER	141,108	140,811	297 0	73,976	10,605 100,249	63,371
WASHINGTON WASHITA	524,981 434,540	524,981 148,459	-	263,890	,	163,641 54,871,444
WASHITA	434,540 771,898	,	286,081	56,362,114 29,492,392	1,490,670 4,876,246	24,616,146
WOODS	407,255	655,517 262,328	116,381 144,927	29,492,392	4,876,246	24,616,146
VVOODVVARD	407,205	202,328	144,927	30,007,441	1,014,391	29,000,050
TOTAL FOR YEAR	96,819,609	89,280,997	7,538,612	2,016,922,956	311,159,318	1,705,763,638
	265,259	244,605	20,654	5,525,816	852,491	4,673,325
				0,020,010	002,701	
DAILY AVERAGE				\$1 84	\$1 64	\$1 88
DAILY AVERAGE AVERAGE PRICE FOR YEAR	\$16.58	\$16.56	\$16.86	\$1.84 1.962.533.314	\$1.64 335.028.977	\$1.88 1.627.504.337
DAILY AVERAGE				\$1.84 1,962,533,314 5,362,113	\$1.64 335,028,977 915,380	\$1.88 1,627,504,337 4,446,733

# Oklahoma Corporation Commission Oil and Gas Conservation Division Technical Services Department **1992** Annual Liquids and Gas Runs in Barrels and MCF

County	Total Liquids (1+2)	Crude Oil Product Code 1	Condensate Oil Product Code 2	Total Gas (4+5)	Casinghead Gas Product Code 4	Natural Gas Product Code 5
ADAIR	0	0	0	47,143	3,236	43,907
ALFALFA	1,339,916	1,303,475	36,441	10,295,926	4619885	5,676,041
ATOKA	1,768	1,768	0	3,390,586	0	3,390,586
BEAVER	1,829,146 581,364	1,466,973	362,173	82,182,645	4,866,085	77,316,560
BECKHAM BLAINE	731,276	289,386 347,392	291,978 383,884	82,658,749 68,903,796	568,457 8,168,552	82,090,292 60,735,244
BRYAN	80,844	80,710	134	1,829,001	186,610	1,642,391
CADDO	3,734,280	3,377,896	356,384	78,583,261	9,618,696	68,964,565
CANADIAN	1,158,354	777,089	381,265	77,960,538	18,038,162	59,922,376
CARTER	13,636,823	13,612,579	24,244	21,763,186	14,972,744	6,790,442
CHEROKEE	0	0	0	1,664	0	1,664
CHOCTAW CIMARRON	0 257,610	0 249,073	0 8,537	0 8,827,539	0 374,192	0 8,453,347
CLEVELAND	1,317,568	1,308,444	9,124	3,307,494	2,439,712	867,782
COAL	175,001	171,079	3,922	5,413,783	164,169	5,249,614
COMANCHE	189,082	171,292	17,790	5,884,323	425,016	5,459,307
COTTON	301,112	301,112	0	50,115	33,985	16,130
CRAIG	2,967	2,967	0	15,404	0	15,404
CREEK CUSTER	4,122,806	4,110,953 209,938	11,853 1,375,768	4,511,617 108,520,923	2,693,466 7,298,528	1,818,151 101,222,395
DELAWARE	1,565,706	209,938	1,375,766	106,520,923	7,290,520	01,222,395
DELAWARE	1,193,107	856,859	336,248	54,791,554	16,609,597	38,181,957
ELLIS	583,248	402,209	181,039	31,046,352	1,711,783	29,334,569
GARFIELD	1,557,417	1,431,846	125,571	31,194,509	17,606,140	13,588,369
GARVIN	5,303,196	5,208,099	95,097	51,890,858	39,375,769	12,515,089
GRADY	4,593,147	4,033,964	559,183	103,916,227	22,161,928	81,754,299
GRANT	1,772,116	1,746,276	25,840	5,589,014	2,691,153	2,897,861
GREER HARMON	9,521 23,716	9,521 23,716	0	256,152 0	862	255,290 0
HARPER	325,113	201,693	123,420	51,495,608	452,018	51,043,590
HASKELL	020,110	0	0	39,876,467	235,412	39,641,055
HUGHES	794,319	745,710	48,609	12,670,947	1,222,693	11,448,254
JACKSON	41,291	41,291	0	0	0	0
JEFFERSON	476,809	476,809	0	70,560	63,209	7,351
JOHNSTON	0	0	0	3,789	0	3,789
KAY KINGFISHER	1,297,919 2,467,480	1,292,201 2,330,713	5,718 136,767	2,790,507 46,643,366	1,614,909 27,135,528	1,175,598 19,507,838
KINGFISHER	42,071	37,539	4,532	392,055	27,135,528	392,055
LATIMER	452	0	452	212,779,502	1,750,144	211,029,358
LEFLORE	0	0	0	31,684,335	64,411	31,619,924
LINCOLN	1,182,615	1,159,237	23,378	6,835,497	3,332,792	3,502,705
LOGAN	1,161,291	1,140,515	20,776	11,770,424	8,507,957	3,262,467
LOVE	813,410	772,773	40,637	3,863,936	2,087,333	1,776,603
MCCLAIN MCCURTAIN	2,371,333 0	2,334,099	37,234 0	23,379,276	16,620,280 0	6,758,996
MCINTOSH	2,836	2,501	335	4,791,592	33,919	4,757,673
MAJOR	3,291,208	2,775,537	515,671	75,591,647	31,985,082	43,606,565
MARSHALL	400,485	376,354	24,131	6,086,983	2,548,810	3,538,173
MAYES	28,628	28,628	0	6	0	6
MURRAY	1,179,080	1,164,711	14,369	66,318	48,036	18,282
MUSKOGEE	175,417 2.051.756	175,183	234	522,295	53,339 4.865.029	468,956
NOBLE NOWATA	471,364	2,040,922 471,364	10,834 0	6,007,327 454,502	4,865,029 99,676	1,142,298 354,826
OKFUSKEE	1,047,931	1,021,491	26,440	3,871,901	1,657,547	2,214,354
OKLAHOMA	2,721,113	2,575,319	145,794	27,460,755	15,953,315	11,507,440
OKMULGEE	892,132	873,477	18,655	2,969,401	586,749	2,382,652
OSAGE	5,826,311	5,826,311	0	4,179,231	2,300,019	1,879,212
OTTAWA	0	0	0	0	0	0
PAWNEE	1,056,868 1,504,412	1,056,707	161	2,070,941	1,941,493 2,379,832	129,448
PAYNE PITTSBURG	1,504,412 1,317	1,499,508 0	4,904 1,317	3,182,601 94,032,548	2,379,832 268,855	802,769 93,763,693
PONTOTOC	3,322,666	3,321,485	1,181	618,651	437,472	181,179
POTTAWATOMIE	2,763,595	2,760,556	3,039	3,889,691	3,698,947	190,744
PUSHMATAHA	0	0	0	0	0	0
ROGER MILLS	1,060,985	294,683	766,302	155,774,192	1,159,713	154,614,479
ROGERS	94,461	94,461	0	130,031	32,898	97,133
SEMINOLE SEQUOYAH	<u>3,110,022</u> 0	<u>3,101,301</u> 0	8,721 0	2,804,404 9,066,504	1,535,293 117,627	1,269,111 8,948,877
SEQUOYAH	8,416,087	8,192,081	224,006	42,209,800	15,718,807	26,490,993
TEXAS	2,377,379	2,308,552	68,827	114,785,661	3,028,934	111,756,727
TILLMAN	139,804	139,443	361	0	0	0
TULSA	579,483	578,843	640	685,786	105,267	580,519
WAGONER	169,697	169,590	107	120,020	12,227	107,793
WASHINGTON	652,543	652,543	0	301,671	51,477	250,194
WASHITA WOODS	429,534 600,539	169,661 463,556	259,873 136,983	53,516,292 30,362,553	1,007,231 4,630,344	52,509,061 25,732,209
WOODS	410,752	246,237	136,983	29,891,382	4,630,344	25,732,209
WOODWARD	+ 10,7 JZ	2-10,237	104,010	20,001,002	1,000,020	20,000,700
TOTAL FOR YEAR	101,833,599	94,408,201	7,425,398	1,962,533,314	335,028,977	1,627,504,337
DAILY AVERAGE	278,234	257,946	20,288	5,362,113	915,380	4,446,733
AVERAGE PRICE FOR YEAR	\$18.95	\$18.94	\$19.03	\$1.65	\$1.60	\$1.66
TOTAL FOR 1 YEAR AGO	107,915,672	99,737,683	8,177,989	2,130,730,500	355,852,618	1,774,877,882
DAILY AVERAGE 1 YEAR AGO	295,659	273,254	22,405	5,837,618	974,939	4,862,679
AVERAGE PRICE 1 YEAR AGO	\$19.66	\$19.65	\$19.79	\$1.46	\$1.48	\$1.46

# Oklahoma Corporation Commission Oil and Gas Conservation Division Technical Services Department **1991** Annual Liquids and Gas Runs in Barrels and MCF

County	Total Liquids (1+2)	Crude Oil Product Code 1	Condensate Oil Product Code 2	Total Gas (4+5)	Casinghead Gas Product Code 4	Natural Gas Product Code 5
ADAIR	0	0	0	0	0	0
ALFALFA	1,002,500	956,454	46,046	11,803,821	4642085	7,161,736
ΑΤΟΚΑ	2,111	1,497	614	3,596,095	0	3,596,095
BEAVER	1,912,513	1,607,374	305,139	90,994,441	5,321,706	85,672,735
BECKHAM	691,931	319,985	371,946	93,191,005	375,453	92,815,552
BLAINE	724,613	303,555	421,058	78,754,739	8,929,998	69,824,741
BRYAN CADDO	100,868 3,669,954	100,868 3,293,078	0 376,876	1,860,844 83,521,204	147,279 7,330,413	1,713,565 76,190,791
CADDO	1,377,636	950,629	427,007	89,472,155	19,553,001	69,919,154
CARTER	14,675,166	14,643,033	32,133	23,398,297	16,150,706	7,247,591
CHEROKEE	0	0	02,100	0	0	0
CHOCTAW	0	0	0	0	0	0
CIMARRON	320,888	309,937	10,951	10,123,990	413,068	9,710,922
CLEVELAND	1,413,381	1,406,872	6,509	4,074,745	3,127,725	947,020
COAL	165,134	158,889	6,245	5,775,650	219,840	5,555,810
COMANCHE	208,314	187,331	20,983	6,038,150	243,438	5,794,712
COTTON	340,828 13,943	340,828 13,943	0	50,831 2,224	41,207 0	9,624 2,224
CRAIG	4,336,153	4,321,867	14,286	4,654,296	2,562,012	2,224
CUSTER	1,474,646	141,425	1,333,221	114,585,133	5,439,838	109,145,295
DELAWARE	0	0	0	0	0,100,000	0
DEWEY	1,437,150	1,062,282	374,868	58,081,115	12,650,196	45,430,919
ELLIS	617,180	412,862	204,318	36,571,473	1,838,351	34,733,122
GARFIELD	1,768,308	1,639,677	128,631	32,814,129	18,849,284	13,964,845
GARVIN	5,602,413	5,450,063	152,350	56,715,111	42,859,358	13,855,753
GRADY	5,212,048	4,520,923	691,125	115,327,178	23,929,447	91,397,731
GRANT	1,768,277	1,722,819	45,458	7,415,043	3,840,149	3,574,894
GREER	12,861	12,747	114	274,066	0	274,066
HARMON	23,400	23,400	0	0	0	0
HARPER	<u>390,472</u> 0	234,173 0	156,299	61,098,745	522,267	60,576,478
HASKELL HUGHES	826,826	790,288	0 36,538	48,785,576 12,545,483	269,375 1,175,314	48,516,201 11,370,169
JACKSON	40,620	40,620	0	12,545,465	1,175,514	11,370,109
JEFFERSON	386,987	386,987	0	90,214	70,326	19,888
JOHNSTON	28	0	28	8,264	0	8,264
KAY	1,378,959	1,373,078	5,881	2,824,654	1,532,864	1,291,790
KINGFISHER	2,699,201	2,562,743	136,458	50,793,039	29,626,996	21,166,043
KIOWA	59,583	59,406	177	218,751	4,347	214,404
LATIMER	522	0	522	216,216,461	1,976,330	214,240,131
LEFLORE	(11)	(11)	0	33,124,449	1,587,396	31,537,053
LINCOLN	1,229,304	1,202,988	26,316	7,370,583	3,286,203	4,084,380
LOGAN	1,105,113	1,085,124	19,989	11,756,281	9,023,614	2,732,667
LOVE MCCLAIN	886,703 2,328,508	872,761 2,293,737	<u>13,942</u> 34,771	2,924,692 26,258,889	955,046 19,033,205	1,969,646 7,225,684
MCCURTAIN	2,328,308	2,293,737	0	20,230,009	19,033,205	7,225,084
MCCORTAIN	3,382	2,799	583	5,083,893	20,841	5,063,052
MAJOR	2,958,362	2,372,070	586,292	82,543,581	35,894,259	46,649,322
MARSHALL	521,898	479,566	42,332	6,793,673	3,006,125	3,787,548
MAYES	20,661	20,661	0	6	0	6
MURRAY	1,388,015	1,361,292	26,723	408,662	162,957	245,705
MUSKOGEE	219,516	219,303	213	762,664	80,696	681,968
NOBLE	2,368,364	2,361,576	6,788	6,716,878	5,433,311	1,283,567
NOWATA	591,199	591,199	0	428,296	99,759	328,537
OKFUSKEE	950,054	932,413	17,641 288.462	4,299,207	1,687,589	2,611,618 10,353,572
OKLAHOMA OKMULGEE	3,126,151 1,070,430	2,837,689 1,054,775	15.055	26,125,947	15,772,375	0.000,000
OKMULGEE OSAGE	6,189,828	6,189,515	15,655 313	3,541,031 4,783,537	2,696,772	2,833,266
OTTAWA	0,109,020	0,109,515	0	4,705,557	2,090,772	2,000,705
PAWNEE	1,118,000	1,118,000	0	2,669,335	2,437,218	232,117
PAYNE	1,543,939	1,536,735	7,204	3,774,595	2,902,423	872,172
PITTSBURG	149	0	149	101,949,269	941,230	101,008,039
PONTOTOC	3,450,721	3,450,023	698	727,521	491,573	235,948
POTTAWATOMIE	2,841,710	2,828,740	12,970	5,611,986	5,329,320	282,666
PUSHMATAHA	0	0	0	0	0	160 004 205
ROGER MILLS	1,147,873	378,101	769,772	170,647,447	1,553,142	169,094,305
ROGERS SEMINOLE	96,631 3,392,129	96,631 3,386,066	0 6,063	184,098 2,519,447	35,379 1,384,663	<u>148,719</u> 1,134,784
SEQUOYAH	3,392,129	3,380,000	0,003	10,423,583	251,572	10,172,011
STEPHENS	9,252,252	8,955,740	296,512	45,168,746	16,823,207	28,345,539
TEXAS	2,403,226	2,334,730	68,496	116,795,924	2,709,777	114,086,147
TILLMAN	126,737	126,737	0	0	0	0
TULSA	589,946	589,634	312	979,293	207,475	771,818
WAGONER	176,509	176,055	454	146,344	28,661	117,683
WASHINGTON	749,145	749,145	0	442,753	105,720	337,033
WASHITA	527,048	195,644	331,404	58,216,362	945,513	57,270,849
WOODS	535,769	413,695	122,074	30,915,865	5,542,004	25,373,861
WOODWARD	350,997	174,917	176,080	34,958,741	1,073,455	33,885,286
	107 015 670	00 707 600	0 177 000	2 130 720 500	355 050 640	1 774 077 000
TOTAL FOR YEAR DAILY AVERAGE	107,915,672 295,659	99,737,683 273,254	8,177,989 22,405	2,130,730,500 5,837,618	355,852,618 974,939	1,774,877,882 4,862,679
AVERAGE PRICE FOR YEAR	295,659 \$19.66	273,254 \$19.65	22,405 \$19.79	5,837,618 \$1.46	974,939 \$1.48	4,862,679
	112,321,064	103,476,612	8,844,452	2,263,488,713	366,019,232	1,897,469,481
TOTAL FOR 1 YEAR AGO						
TOTAL FOR 1 YEAR AGO DAILY AVERAGE 1 YEAR AGO	307,729	283,498	24,231	6,201,339	1,002,792	5,198,547

# Oklahoma Corporation Commission Oil and Gas Conservation Division Technical Services Department **1990** Annual Liquids and Gas Runs in Barrels and MCF

County	Total Liquids (1+2)	Crude Oil Product Code 1	Condensate Oil Product Code 2	Total Gas (4+5)	Casinghead Gas Product Code 4	Natural Gas Product Code 5
ADAIR	0	0	0	0	0	0
ALFALFA	981,049	917,114	63,935	12,523,572	5678047	6,845,525
ΑΤΟΚΑ	2,618	2,470	148	5,284,922	2,632	5,282,290
BEAVER	2,077,928	1,777,803	300,125	92,034,659	6,073,843	85,960,816
BECKHAM	938,577	391,928	546,649	97,490,450	645,224	96,845,226
BLAINE	893,607	372,318	521,289	88,777,548	10,210,950	78,566,598
BRYAN	85,271	85,086	185	1,969,467	347,054	1,622,413
CADDO	3,440,677	3,064,799	375,878	87,357,138	5,877,798	81,479,340
CANADIAN	1,666,601	1,143,524	523,077	98,068,094	21,796,121	76,271,973
CARTER	<u>14,515,871</u> 0	14,486,718 0	29,153 0	20,567,958 102	13,752,576 0	6,815,382 102
CHEROKEE CHOCTAW	0	0	0	0	0	0
CIMARRON	399,395	389,630	9,765	10.037.625	372,011	9,665,614
CLEVELAND	1,571,086	1,558,342	12,744	5,226,622	3,412,483	1,814,139
COAL	175,577	174,994	583	4,947,215	272,442	4,674,773
COMANCHE	254,470	230,788	23,682	6,297,285	405,810	5,891,475
COTTON	342,492	342,492	0	118,787	91,372	27,415
CRAIG	4,746	4,746	0	517	0	517
CREEK	4,303,631	4,286,685	16,946	5,086,940	2,851,259	2,235,681
CUSTER	1,736,646	213,150	1,523,496	124,988,839	3,574,250	121,414,589
DELAWARE	0	0	0	0	0	0
DEWEY	1,451,202	1,038,090	413,112	63,383,095	12,402,106	50,980,989
ELLIS	622,106	374,994	247,112	37,833,146	2,255,449	35,577,697
GARFIELD	2,088,178	1,969,891	118,287	35,906,152	20,242,503	15,663,649
GARVIN	5,565,888	5,451,721	114,167	53,797,248	42,079,177	11,718,071
GRADY	5,329,003	4,585,345	743,658	117,722,434	22,879,422	94,843,012
GRANT	2,174,063	2,155,969	18,094	8,276,432	4,853,437	3,422,995
GREER	12,703	12,365	338	273,052	0	273,052
HARMON HARPER	25,964 486,967	25,964 289,583	197,384	63,781,112	742,571	63,038,541
HASKELL	400,307	203,505	0	48,846,135	44,703	48,801,432
HUGHES	798,877	758,918	39,959	13,015,529	1.411.274	11,604,255
JACKSON	41,568	41,568	00,000	0	0	0
JEFFERSON	403,655	403,655	0	130,424	97,882	32,542
JOHNSTON	0	0	0	9,548	0	9,548
KAY	1,156,608	1,149,251	7,357	2,970,025	1,685,818	1,284,207
KINGFISHER	2,783,609	2,654,724	128,885	49,866,302	31,180,426	18,685,876
KIOWA	69,438	68,549	889	356,924	13,277	343,647
LATIMER	141	0	141	207,778,024	1,056,537	206,721,487
LEFLORE	158	158	0	98,282,732	2,247,940	96,034,792
LINCOLN	1,150,525	1,119,432	31,093	7,201,230	2,432,461	4,768,769
LOGAN	1,318,261	1,295,018	23,243	12,970,304	9,920,674	3,049,630
LOVE	940,237	924,733 2,554,492	15,504	3,116,834	1,020,076	2,096,758
MCCLAIN MCCURTAIN	2,597,255	2,554,492	42,763 0	27,394,367	19,278,219 0	<u>8,116,148</u> 0
MCORTAIN	2,440	2,013	427	6,250,033	29,246	6,220,787
MAJOR	3,347,645	2,735,697	611,948	91,326,924	40,474,893	50,852,031
MARSHALL	490,549	453,947	36.602	5,762,381	2,073,501	3,688,880
MAYES	24,203	24,203	0	6	0	6
MURRAY	1,530,413	1,496,682	33,731	703,978	193,767	510,211
MUSKOGEE	227,972	227,674	298	905,181	83,216	821,965
NOBLE	2,134,869	2,121,256	13,613	7,126,268	5,312,754	1,813,514
NOWATA	557,531	557,531	0	499,957	113,143	386,814
OKFUSKEE	960,783	947,437	13,346	4,744,278	1,607,810	3,136,468
OKLAHOMA	3,197,720	3,010,955	186,765	25,703,281	16,442,287	9,260,994
OKMULGEE	1,032,566	1,017,529	15,037	4,258,002	829,670	3,428,332
OSAGE	6,365,756	6,365,756	0	5,445,104	2,967,064	2,478,040
OTTAWA PAWNEE	<u>373</u> 1.220.315	373 1,220,155	0 160	0 3.377.962	0 3,148,593	0 229.369
PAWNEE	1,220,315	1,220,155	5,377	3,377,962	2,608,270	978,526
PATNE	466	1,366,709	308	108,086,401	1,213,073	106,873,328
PONTOTOC	3,725,282	3,724,138	1,144	846,050	549,134	296,916
POTTAWATOMIE	3,294,787	3,279,278	15,509	6,629,410	5,952,376	677,034
PUSHMATAHA	0,201,101	0,210,210	0	0,020,110	0,002,070	0
ROGER MILLS	1,322,145	515,527	806,618	167,823,159	1,119,178	166,703,981
ROGERS	115,259	115,259	0	215,076	22,787	192,289
SEMINOLE	3,544,916	3,537,354	7,562	2,741,144	1,381,320	1,359,824
SEQUOYAH	0	0	0	9,694,882	878	9,694,004
STEPHENS	9,619,381	9,385,169	234,212	42,539,976	16,473,347	26,066,629
TEXAS	2,564,551	2,489,296	75,255	117,572,246	2,880,873	114,691,373
TILLMAN	109,210	109,210	0	0	0	0
TULSA	626,213	622,925	3,288	1,153,282	147,147	1,006,135
WAGONER WASHINGTON	234,366 728,172	233,984	382	244,265 707,408	46,953 90,449	197,312 616,959
VVASHING ( UN		728,172 231,194	351,593	63,633,548	1,000,886	62,632,662
		231,194		33,326,777	6,790,142	26,536,635
WASHITA	<u>582,787</u> 633 793		145 867		0,100,142	20,000,000
WASHITA WOODS	633,793	487,931	145,862 195,774			33,637 498
WASHITA			145,862 195,774	34,896,149	1,258,651	33,637,498
WASHITA WOODS WOODWARD	633,793 347,867	487,931 152,093	195,774	34,896,149	1,258,651	
WASHITA WOODS WOODWARD TOTAL FOR YEAR	633,793 347,867 112,321,064	487,931 152,093 103,476,612	195,774 8,844,452	34,896,149 2,263,488,713	1,258,651 366,019,232	1,897,469,481
WASHITA WOODS WOODWARD	633,793 347,867	487,931 152,093	195,774	34,896,149	1,258,651	
WASHITA WOODS WOODWARD TOTAL FOR YEAR DAILY AVERAGE	633,793 347,867 112,321,064 307,729	487,931 152,093 103,476,612 283,498	195,774 8,844,452 24,231	34,896,149 2,263,488,713 6,201,339	1,258,651 366,019,232 1,002,792	1,897,469,481 5,198,547
WASHITA WOODS WOODWARD TOTAL FOR YEAR DAILY AVERAGE AVERAGE PRICE FOR YEAR	633,793 347,867 112,321,064 307,729 \$22.98	487,931 152,093 103,476,612 283,498 \$22.99	195,774 8,844,452 24,231 \$22.91	34,896,149 2,263,488,713 6,201,339 \$1.56	1,258,651 366,019,232 1,002,792 \$1.57	1,897,469,481 5,198,547 \$1.56

# Oklahoma Corporation Commission Oil and Gas Conservation Division Technical Services Department **1989** Annual Liquids and Gas Runs in Barrels and MCF

County	Total Liquids (1+2)	Crude Oil Product Code 1	Condensate Oil Product Code 2	Total Gas (4+5)	Casinghead Gas Product Code 4	Natural Gas Product Code 5
ADAIR	0	0	0	0	0	0
ALFALFA	928,182	880,874	47,308	12,047,808	5522269	6,525,539
ATOKA	2,705	2,705	0	1,522,086	6,350	1,515,736
BEAVER	2,317,640	2,046,224	271,416	87,510,132	5,866,977	81,643,155
BECKHAM	993,135	439,849	553,286	92,160,551	490,083	91,670,468
BLAINE	1,022,338	401,227	621,111	104,043,014	11,181,361	92,861,653
BRYAN CADDO	66,932 3,440,094	66,394 3,056,396	538 383,698	1,853,644 100,044,068	363,571 5,644,544	1,490,073 94,399,524
CANADIAN	1,864,216	1,304,087	560,129	101,529,527	24,901,247	76,628,280
CARTER	14,748,425	14,712,532	35,893	19,823,569	12,837,888	6,985,681
CHEROKEE	0	0	0	0	0	0
CHOCTAW	0	0	0	0	0	0
CIMARRON	480,269	471,799	8,470	14,265,030	413,880	13,851,150
CLEVELAND	1,715,178	1,705,899	9,279	5,067,903	3,539,737	1,528,166
COAL	173,179	172,572	607	4,335,213	215,888	<u>4,119,325</u> 7.901.248
COMANCHE COTTON	265,243 316,163	240,734 316,126	24,509	8,246,861 188,427	345,613 129,963	7,901,248
CRAIG	2,401	2,401	37	100,427	129,903	114
CREEK	4,492,615	4,483,948	8,667	5,338,337	3,274,953	2,063,384
CUSTER	2,098,840	265,424	1,833,416	142,273,317	3,097,603	139,175,714
DELAWARE	2,000,010	0	0	0	0	0
DEWEY	1,450,590	1,014,703	435,887	64,602,987	13,461,283	51,141,704
ELLIS	776,594	509,781	266,813	40,006,185	4,832,114	35,174,071
GARFIELD	1,854,503	1,720,067	134,436	40,595,006	23,962,939	16,632,067
GARVIN	5,756,684	5,634,163	122,521	55,388,766	44,942,288	10,446,478
GRADY	5,950,850	5,087,262	863,588	118,795,634	22,514,849	96,280,785
GRANT	2,791,225	2,760,546	30,679	13,177,709	7,898,348	5,279,361
GREER	11,873	11,624	249	253,031	0	253,031
HARMON	26,189	26,189	0	356	0	356
HARPER	352,676 0	182,875 0	169,801	60,473,192 49,387,129	810,740	59,662,452
HASKELL HUGHES	905,527	873,327	0 32,200	14,251,119	4,656 1,329,108	49,382,473
JACKSON	46,532	46,532	32,200	14,251,119	1,329,100	12,922,011
JEFFERSON	431,200	431,200	0	209,069	153,642	55,427
JOHNSTON	548	0	548	12,642	40	12,602
KAY	1,190,920	1,186,795	4,125	2,809,819	1,674,897	1,134,922
KINGFISHER	3,138,021	3,001,917	136,104	54,672,474	36,927,329	17,745,145
KIOWA	109,758	108,725	1,033	426,646	13,051	413,595
LATIMER	0	0	0	154,432,682	719,835	153,712,847
LEFLORE	0	0	0	29,398,497	2,771,039	26,627,458
LINCOLN	1,146,490	1,114,659	31,831	8,358,078	2,275,487	6,082,591
LOGAN	1,471,722	1,429,168	42,554	14,247,744	10,897,772	3,349,972
LOVE	1,112,808	1,097,564	15,244	3,176,447	980,820	2,195,627
MCCLAIN MCCURTAIN	2,884,825 0	2,837,569 0	47,256 0	26,236,999 0	19,382,057 0	<u>6,854,942</u> 0
MCCORTAIN	3,030	2,646	384	7,632,059	44,594	7,587,465
MAJOR	3,787,678	3,174,652	613,026	94,318,860	42,827,839	51,491,021
MARSHALL	287,725	262,563	25,162	6,375,830	1,659,219	4,716,611
MAYES	27,189	27,189	0	12	0	12
MURRAY	1,525,900	1,506,383	19,517	756,621	275,409	481,212
MUSKOGEE	229,328	229,177	151	1,277,873	110,818	1,167,055
NOBLE	2,133,290	2,123,353	9,937	6,636,363	5,497,718	1,138,645
NOWATA	515,540	515,540	0	460,793	121,928	338,865
OKFUSKEE	926,924	912,737	14,187	5,252,371	1,570,652	3,681,719
OKLAHOMA	2,983,478	2,807,070	176,408	26,602,205	14,861,737	11,740,468
OKMULGEE	1,106,006	1,086,409	19,597	6,039,821	984,742	5,055,079
OSAGE OTTAWA	6,395,843 0	6,395,688 0	155 0	6,282,865 0	3,365,740 0	2,917,125
PAWNEE	1,514,443	1,514,284	159	5,402,352	5,127,212	275,140
PAYNE	1,472,113	1,469,098	3,015	4,021,152	2,893,770	1,127,382
PITTSBURG	273	226	47	90,348,950	1,249,377	89,099,573
PONTOTOC	3,785,686	3,784,996	690	810,019	616,578	193,441
POTTAWATOMIE	3,566,931	3,556,723	10,208	6,727,229	5,878,209	849,020
PUSHMATAHA	0	0	0	0	0	0
ROGER MILLS	1,480,965	648,145	832,820	176,195,569	1,542,398	174,653,171
ROGERS	118,428	118,349	79	280,698	23,881	256,817
SEMINOLE	3,764,209	3,752,929	11,280	3,409,158	1,763,639	1,645,519
SEQUOYAH	0	0	0	4,928,825	66,960	4,861,865
STEPHENS	9,896,966 2,837,896	9,676,082 2,749,764	220,884	37,894,048 116,147,243	15,416,072 2,353,804	22,477,976
TEXAS TILLMAN	2,837,896 86,660	2,749,764 86,660	88,132 0	116,147,243	2,353,804	<u>113,793,439</u> 0
TULSA	654,686	649,753	4,933	1,185,072	181,333	1,003,739
WAGONER	310,014	309,562	452	336,309	85,548	250,761
WASHINGTON	629,920	629,920	0	645,398	108,405	536,993
WASHITA	588,539	247,796	340,743	69,439,647	1,066,859	68,372,788
WOODS	624,341	451,028	173,313	30,222,934	6,260,023	23,962,911
WOODWARD	379,639	149,844	229,795	36,345,531	1,407,618	34,937,913
TOTAL FOR YEAR	117,970,730	108,482,423	9,488,307	2,197,137,619	390,746,303	1,806,391,316
DAILY AVERAGE	323,207	297,212	25,995	6,019,555	1,070,538	4,949,017
AVERAGE PRICE FOR YEAR	\$18.26	\$18.27	\$18.18	\$1.58	\$1.42	\$1.61
TOTAL FOR 1 YEAR AGO	128,999,366	118,846,470 324,717	10,152,896 27,740	2,118,135,985 5,787,257	409,254,473 1,118,182	1,708,881,512 4,669,075
DAILY AVERAGE 1 YEAR AGO AVERAGE PRICE 1 YEAR AGO	352,457 \$14.88	\$14.89	\$14.73	\$1.54	\$1.44	\$1.56

# Oklahoma Corporation Commission Oil and Gas Conservation Division Technical Services Department **1988** Annual Liquids and Gas Runs in Barrels and MCF

County	Total Liquids (1+2)	Crude Oil Product Code 1	Condensate Oil Product Code 2	Total Gas (4+5)	Casinghead Gas Product Code 4	Natural Gas Product Code 5
ADAIR	0	0	0	0	0	0
ALFALFA	834,151	796,702	37,449	12,474,486	5618944	6,855,542
ΑΤΟΚΑ	3,375	3,208	167	201,098	0	201,098
BEAVER	2,458,162	2,160,042	298,120	85,339,498	5,498,227	79,841,271
BECKHAM	1,056,405	524,342	532,063	72,456,668	407,581	72,049,087
BLAINE	1,145,926	535,330	610,596	109,723,768	13,195,606	96,528,162
BRYAN	78,549	77,852	697	1,562,522	451,393	1,111,129
CADDO	3,769,609	3,316,513	453,096	110,048,356	4,825,286	105,223,070
CANADIAN	2,072,740	1,510,037	562,703	104,566,080	28,116,811	76,449,269
CARTER	14,890,727	14,872,065	18,662	16,326,619	11,890,697	4,435,922
CHEROKEE	0	0	0	0	0	0
CHOCTAW	0	0	0	0	0	0
CIMARRON	680,531	673,056	7,475	9,720,040	448,096	9,271,944
CLEVELAND	2,031,125	2,021,043	10,082	5,132,838	3,925,866	1,206,972
COAL	175,331	175,331	0	3,868,315	179,539	3,688,776
COMANCHE	260,203	237,225	22,978	16,096,172	241,707	15,854,465
COTTON	318,603	318,603	0	145,990	92,034	53,956
CRAIG	3,540	3,540	0	30,612	0	30,612
CREEK	4,722,866	4,720,717	2,149	5,772,002	3,559,971	2,212,031
CUSTER	2,499,992	335,712	2,164,280	150,715,103	2,560,593	148,154,510
DELAWARE	0	0	0	0	0	0
DEWEY	1,767,808	1,264,767	503,041	66,050,293	15,566,082	50,484,211
ELLIS	1,328,510	943,383	385,127	42,986,478	6,308,637	36,677,841
GARFIELD	1,790,301	1,653,613	136,688	41,169,340	24,161,675	17,007,665
GARVIN	6,096,609	6,007,020	89,589	53,886,575	43,784,242	10,102,333
GRADY	7,070,014	6,174,712	895,302	110,510,594	19,513,027	90,997,567
GRANT	3,400,832	3,350,007	50,825	19,649,133	10,618,078	9,031,055
GREER	14,935	14,701	234	191,986	0	191,986
HARMON	47,597	47,597	0	0	0	0
HARPER	361,694	212,120	149,574	49,986,234	441,852	49,544,382
HASKELL	0	0	0	42,820,176	0	42,820,176
HUGHES	1,024,686	995,632	29,054	13,827,980	1,409,375	12,418,605
JACKSON	58,248	58,248	0	0	0	0
JEFFERSON	501,939	501,939	0	222,647	172,070	50,577
JOHNSTON	0	0	0	986	0	986
KAY	1,337,402	1,336,515	887	2,869,859	1,812,200	1,057,659
KINGFISHER	3,468,333	3,300,294	168,039	54,659,200	38,652,913	16,006,287
KIOWA	76,148	66,807	9,341	448,457	5,849	442,608
LATIMER	0	0	0	116,711,355	0	116,711,355
LEFLORE	0	0	0	29,419,497	0	29,419,497
LINCOLN	1,258,947	1,216,743	42,204	10,052,725	3,010,681	7,042,044
LOGAN	1,583,768	1,565,729	18,039	15,480,205	11,730,824	3,749,381
LOVE	1,302,465	1,285,581	16,884	4,161,563	1,226,908	2,934,655
MCCLAIN	3,306,366	3,258,396	47,970	24,495,840	18,546,961	5,948,879
MCCURTAIN	0	0	0	0	0	0
MCINTOSH	2,117	1,772	345	8,764,023	90,976	8,673,047
MAJOR	4,161,210	3,572,516	588,694	92,745,429	45,414,237	47,331,192
MARSHALL	299,701	276,518	23,183	7,062,694	1,860,128	5,202,566
MAYES	23,981	23,981	0	12	0	12
MURRAY	1,522,771	1,522,409	362	281,015	203,739	77,276
MUSKOGEE	240,372	240,062	310	1,045,252	107,458	937,794
NOBLE	2,400,240	2,390,320	9,920	7,635,996	6,521,489	1,114,507
NOWATA	374,510	374,510	0,020	539,117	227,149	311,968
OKFUSKEE	965,618	947,929	17,689	6,573,694	1,426,506	5,147,188
OKLAHOMA	3,289,563	3,078,486	211,077	27,387,360	16,295,499	11,091,861
OKMULGEE	1,204,591	1,186,016	18,575	6,017,234	1,279,463	4,737,771
OSAGE	6,917,186	6,917,186	0	6,273,052	3,493,745	2,779,307
OTTAWA	0,017,100	0,017,100	0	0,270,002	0,100,110	2,110,001
PAWNEE	2,118,846	2,118,531	315	8,533,912	7,912,805	621,107
PAYNE	1,645,145	1,641,452	3,693	3,983,155	2,932,430	1,050,725
PITTSBURG	130	130	3,093	73,003,528	2,932,430	73,003,528
PONTOTOC	4,206,666	4,205,720	946	952,133	715,555	236,578
POTTAWATOMIE	4,037,900	4.029.192	8,708	6,093,968	5,567,132	526,836
PUSHMATAHA	4,037,900	4,023,132	0,700	0,033,300	0	520,050
ROGER MILLS	1,213,324	332,158	881,166	168,628,597	734,779	167,893,818
ROGERS	140,912	140.377	535	306,167	26,084	280.083
		4,259,633	27,517			,
SEMINOLE	4,287,150 0	4,259,633	27,517	3,693,350 1,871,516	1,454,244	2,239,106 1,871,516
SEQUOYAH	-	10,286,981			-	1,871,516
STEPHENS	10,555,894		268,913	40,713,765	21,440,597	
TEXAS	3,180,092	3,084,315	95,777	114,948,060	3,050,009	111,898,051
TILLMAN	71,435	71,435	0	0	0	1 220 565
TULSA	700,981	698,103	2,878	1,388,215	167,650	1,220,565
WAGONER	318,553	313,616	4,937	450,446	110,838	339,608
WASHINGTON	650,584	650,584	0	656,024	152,008	504,016
WASHITA	604,295	286,213	318,082	58,340,821	821,544	57,519,277
WOODS	638,391	467,302	171,089	32,858,219	7,567,652	25,290,567
WOODWARD	428,771	193,901	234,870	33,607,941	1,707,032	31,900,909
TOTAL FOR YEAR	128,999,366	118,846,470	10,152,896	2,118,135,985	409,254,473	1,708,881,512
TOTALTOTTEAT		324,717	27,740	5,787,257	1,118,182	4,669,075
DAILY AVERAGE	352,457	324,717				
	352,457 \$14.88	\$14.89	\$14.73	\$1.54	\$1.44	\$1.56
DAILY AVERAGE				\$1.54 2,029,899,393	\$1.44 430,689,045	
DAILY AVERAGE AVERAGE PRICE FOR YEAR	\$14.88	\$14.89	\$14.73			\$1.56 1,599,210,348 4,381,398

# Oklahoma Corporation Commission Oil and Gas Conservation Division Technical Services Department **1987** Annual Liquids and Gas Runs in Barrels and MCF

County	Total Liquids (1+2)	Crude Oil Product Code 1	Condensate Oil Product Code 2	Total Gas (4+5)	Casinghead Gas Product Code 4	Natural Gas Product Code 5
ADAIR	0	0	0	0	0	0
ALFALFA	711,165	672,317	38,848	14,219,984	6071166	8,148,818
ΑΤΟΚΑ	3,504	3,024	480	170,010	0	170,010
BEAVER	2,632,812	2,297,431	335,381	82,853,579	7,013,598	75,839,981
BECKHAM BLAINE	1,083,184 1,157,844	483,855 545,387	599,329 612,457	75,402,820 104,138,569	760,273 15,194,878	74,642,547 88,943,691
BRYAN	82,315	81,749	566	1,004,529	431,720	572,809
CADDO	4,169,475	3,560,454	609,021	124,517,101	5,389,043	119,128,058
CANADIAN	2,292,542	1,782,001	510,541	101,954,759	30,565,339	71,389,420
CARTER	13,553,707	13,534,752	18,955	16,523,838	13,070,980	3,452,858
CHEROKEE	0	0	0	0	0	0
CHOCTAW	0	0	0	0	0	0
CIMARRON CLEVELAND	660,926 2,277,322	652,689 2,268,478	8,237 8,844	8,729,912 5,258,453	636,662 4,115,586	8,093,250 1,142,867
COAL	174,186	174.103	83	3,717,253	168,038	3,549,215
COMANCHE	248,632	212,957	35,675	9,600,440	208,726	9,391,714
COTTON	341,229	341,229	0	82,478	41,980	40,498
CRAIG	4,284	4,284	0	35,006	0	35,006
CREEK	5,136,555	5,134,581	1,974	7,099,096	4,274,693	2,824,403
CUSTER	2,553,469	384,284	2,169,185	141,718,113	2,845,143	138,872,970
DELAWARE	0	0	0 515,274	0	0	40.050.500
DEWEY	2,080,084 1,484,154	1,564,810 924,512	515,274	65,724,507 38,332,812	16,470,979 4,707,307	49,253,528 33,625,505
GARFIELD	1,959.014	1.791.199	167,815	43,951,312	24,646,651	19,304,661
GARVIN	7,095,151	6,979,369	115,782	55,770,177	45,858,640	9,911,537
GRADY	7,228,334	6,112,970	1,115,364	113,142,982	18,251,092	94,891,890
GRANT	3,639,526	3,610,984	28,542	19,019,803	9,602,374	9,417,429
GREER	15,959	15,705	254	276,591	0	276,591
HARMON	42,318	42,318	0	0	0	0
HARPER	356,512	230,560	125,952	41,320,371	463,555	40,856,816
HASKELL HUGHES	0 1,161,191	0 1,137,478	0 23,713	36,690,904 13,781,499	0 1,423,311	36,690,904 12,358,188
JACKSON	67,569	67,569	23,713	13,781,499	1,423,311	12,336,168
JEFFERSON	532,704	532,704	0	240,633	199,048	41,585
JOHNSTON	0	0	0	995	0	995
KAY	1,338,456	1,338,288	168	3,661,987	1,993,396	1,668,591
KINGFISHER	3,744,597	3,561,587	183,010	57,654,780	41,705,786	15,948,994
KIOWA	76,734	76,121	613	91,783	0	91,783
LATIMER	0	0	0	77,329,576	0	77,329,576
LEFLORE LINCOLN	0 1,388,801	1,325,395	0 63,406	22,330,290 11,664,109	03,604,174	22,330,290 8,059,935
LOGAN	1,697,326	1,677,621	19,705	20,097,269	15,249,751	4,847,518
LOVE	1,524,127	1,512,987	11,140	3,291,877	1,399,753	1,892,124
MCCLAIN	3,687,638	3,645,799	41,839	23,441,363	17,693,308	5,748,055
MCCURTAIN	0	0	0	0	0	0
MCINTOSH	4,558	4,273	285	11,173,233	73,370	11,099,863
MAJOR	3,975,191	3,423,349	551,842	84,370,824	44,280,483	40,090,341
MARSHALL	299,475 24,844	287,668	11,807	4,215,280	1,979,983 0	2,235,297
MAYES MURRAY	1,490,802	24,844 1,490,802	0	12 278,594	239,585	12 39,009
MUSKOGEE	221,922	221,171	751	1,516,335	163,228	1,353,107
NOBLE	2.614.578	2,599,170	15,408	9,592,721	8.100.558	1,492,163
NOWATA	409,056	409,056	0	527,268	186,691	340,577
OKFUSKEE	999,823	967,361	32,462	5,844,273	1,214,981	4,629,292
OKLAHOMA	3,769,992	3,566,406	203,586	27,663,017	16,833,296	10,829,721
OKMULGEE	1,253,679	1,231,336	22,343	6,679,290	1,576,897	5,102,393
OSAGE	6,788,173	6,788,041	132	7,187,633	3,878,934	3,308,699
OTTAWA PAWNEE	0 2,669,551	0 2,668,061	0 1,490	2,493 11,035,086	0 10,323,536	2,493 711,550
PAWNEE	1,757,104	1,747,385	9,719	4,789,679	3,645,575	1,144,104
PITTSBURG	0	1,747,505	0	62,622,413	3,043,373	62,622,413
PONTOTOC	4,365,631	4,363,883	1,748	1,101,967	771,548	330,419
POTTAWATOMIE	4,252,650	4,251,374	1,276	6,379,370	5,734,831	644,539
PUSHMATAHA	0	0	0	0	0	0
ROGER MILLS	933,250	143,190	790,060	168,660,079	473,256	168,186,823
ROGERS	147,792	147,792	0	230,138	3,892	226,246
SEMINOLE	4,012,815	3,982,356 0	30,459 0	3,674,097 1,199,912	1,560,251 0	2,113,846
SEQUOYAH STEPHENS	10,733,233	10,465,214	268,019	43,630,594	22,948,517	1,199,912 20,682,077
TEXAS	3,528,812	3,443,855	84,957	87,790,193	3,439,078	84,351,115
TILLMAN	78,530	78,530	01,001	0	0,100,010	0
TULSA	724,955	724,387	568	1,180,655	165,632	1,015,023
WAGONER	325,400	308,664	16,736	736,075	128,725	607,350
WASHINGTON	662,610	662,610	0	864,708	216,401	648,307
WASHITA	689,789	352,263	337,526	73,955,509	951,337	73,004,172
WOODS	581,429	410,241	171,188	28,299,947	5,897,821	22,402,126
1/10 0 D 1/1		244,229	232,335	29,856,438	1,843,689	28,012,749
WOODWARD	476,564	, -				
			10 706 400	2 020 000 202	130 600 045	1 500 210 240
TOTAL FOR YEAR	133,995,554	123,289,062	10,706,492	2,029,899,393	430,689,045	1,599,210,348
TOTAL FOR YEAR DAILY AVERAGE	133,995,554 367,111	123,289,062 337,778	29,333	5,561,368	1,179,970	4,381,398
TOTAL FOR YEAR	133,995,554	123,289,062				
TOTAL FOR YEAR DAILY AVERAGE AVERAGE PRICE FOR YEAR	133,995,554 367,111 \$17.64	123,289,062 337,778 \$17.67	29,333 \$17.25	5,561,368 \$1.47	1,179,970 \$1.43	4,381,398 \$1.48

# Oklahoma Corporation Commission Oil and Gas Conservation Division Technical Services Department **1986** Annual Liquids and Gas Runs in Barrels and MCF

ADAIR		Product Code 1	Product Code 2	(4+5)	Product Code 4	Product Code 5
	0	0	0	0	0	0
ALFALFA	927,293	875,171	52,122	17,239,721	6893403	10,346,318
ATOKA	1,936	1,635	301	58,823	0	58,823
BEAVER BECKHAM	3,118,825 1,493,067	2,798,994 522.042	319,831 971,025	71,420,944 88,310,027	8,524,552 332,464	62,896,392 87,977,563
BLAINE	1,289,199	594,384	694,815	91,216,588	12,853,156	78,363,432
BRYAN	93,518	93,175	343	956,043	450,149	505,894
CADDO	4,334,337	3,772,551	561,786	115,174,555	3,793,304	111,381,251
CANADIAN CARTER	2,665,187 13,839,072	2,145,863 13,811,409	519,324 27,663	113,865,908 16,774,378	35,632,117 13,398,498	78,233,791 3,375,880
CHEROKEE	13,039,072	13,811,409	27,003	10,774,378	13,396,496	3,373,880
CHOCTAW	0	0	0	0	0	0
CIMARRON	782,518	777,165	5,353	9,620,514	719,801	8,900,713
CLEVELAND	2,251,075 184,553	2,241,780 183,931	9,295 622	5,924,159 3,783,468	4,844,329 168,858	1,079,830 3,614,610
COMANCHE	295,014	248,771	46,243	7,590,747	226,725	7,364,022
COTTON	361,904	361,904	0	160,243	123,684	36,559
CRAIG	6,203	6,203	0	38,203	0	38,203
CREEK	5,762,943 2,778,419	5,758,813 593,701	4,130 2,184,718	9,373,325 136,354,096	5,397,986 5,211,588	3,975,339 131,142,508
DELAWARE	2,110,110	0	0	0	0,211,000	0
DEWEY	2,744,877	2,246,604	498,273	57,683,087	17,668,122	40,014,965
ELLIS	1,189,254	812,993	376,261	31,197,178	4,576,704	26,620,474
GARFIELD GARVIN	2,387,165 7,866,939	2,195,374 7,735,212	191,791 131,727	51,367,801 50,175,305	29,283,789 41,227,736	22,084,012 8,947,569
GRADY	8,004,336	6,642,838	1,361,498	110,105,100	17,690,382	92,414,718
GRANT	2,651,702	2,598,484	53,218	20,466,540	8,400,063	12,066,477
GREER	14,806	14,498	308	174,314	0	174,314
HARMON HARPER	44,179 318,587	44,179 213,223	0 105,364	0 39,634,091	0 758,820	0 38,875,271
HASKELL	0	0	0	29,701,773	55,630	29,646,143
HUGHES	1,422,401	1,407,223	15,178	15,681,091	1,750,645	13,930,446
JACKSON	115,518	115,518	0	0	0	0
JEFFERSON JOHNSTON	745,322 175	745,017 175	305 0	370,950 2,447	370,950 0	0 2,447
KAY	1,540,928	1,540,444	484	4,257,467	2,227,392	2,030,075
KINGFISHER	4,315,654	4,118,998	196,656	63,999,157	45,148,336	18,850,821
KIOWA	110,343	110,343	0	85,155	25,042	60,113
LATIMER	0	0	0	40,461,813 13,905,692	189,396 0	40,272,417 13,905,692
LINCOLN	1,566,490	1,531,134	35,356	12,362,718	4,817,155	7,545,563
LOGAN	2,077,260	2,037,464	39,796	24,480,204	19,586,421	4,893,783
LOVE MCCLAIN	1,862,957 4,149,747	1,846,491 4,111,122	16,466 38,625	3,613,372 23,277,938	1,716,425 17,970,773	1,896,947 5,307,165
MCCURTAIN	4,149,747	4,111,122	36,023	23,211,938	17,970,773	5,307,105
MCINTOSH	10,681	10,497	184	10,860,987	39,154	10,821,833
MAJOR	4,097,472	3,485,261	612,211	77,977,934	41,155,894	36,822,040
MARSHALL MAYES	317,277 22,231	308,108 22,231	9,169 0	3,721,471 0	2,182,699 0	1,538,772 0
MURRAY	1,727,605	1,727,605	0	353,853	330,954	22,899
MUSKOGEE	241,981	241,429	552	1,563,424	237,877	1,325,547
NOBLE	3,548,880	3,488,714	60,166	10,279,772	8,401,452	1,878,320
NOWATA OKFUSKEE	460,039	460,039 1,066,104	0 24,195	838,368 6,793,932	182,847 1,216,755	655,521 5,577,177
OKLAHOMA	4,202,734	4,016,598	186,136	27,870,631	17,082,475	10,788,156
OKMULGEE	1,373,269	1,353,276	19,993	7,065,355	1,548,146	5,517,209
OSAGE	8,312,096	8,312,096	0	8,313,905	4,629,800	3,684,105
OTTAWA PAWNEE	0 3,910,863	0 3,909,907	956	0 12,943,015	0 12,169,409	0 773,606
PAYNE	2,225,079	2,222,611	2,468	5,278,758	3,961,335	1,317,423
PITTSBURG	475	343	132	49,884,685	0	49,884,685
PONTOTOC	4,706,518 4,451,321	4,702,810 4,444,580	3,708 6,741	1,493,855 7,119,067	885,041 6,798,025	608,814 321,042
PUSHMATAHA	4,451,321	4,444,580	0,741	7,119,067	0,790,025	<u> </u>
ROGER MILLS	878,333	170,891	707,442	139,032,781	586,050	138,446,731
ROGERS	141,575	141,575	0	458,118	68,666	389,452
SEMINOLE SEQUOYAH	4,186,517 0	4,175,699 0	10,818 0	4,089,229 1,468,981	2,123,672 0	1,965,557 1,468,981
	11,519,680	11,206,017	313,663	44,535,073	25,551,665	18,983,408
TEXAS	4,277,541	4,189,958	87,583	100,662,083	3,761,616	96,900,467
TILLMAN	114,947	114,947	0	1 382 371	0	0 1,140,599
TULSA WAGONER	846,904 392,113	846,561 374,830	343 17,283	1,382,371 1,094,873	241,772 211,633	1,140,599 883,240
WASHINGTON	811,512	811,512	0	1,347,017	541,079	805,938
WASHITA	944,511	561,854	382,657	69,334,623	1,770,272	67,564,351
WOODS WOODWARD	515,991 463,630	384,143 277,552	131,848 186,078	24,888,169 27,082,144	4,327,347 2,217,160	20,560,822 24,864,984
WOODWARD	403,030	211,332	100,078	21,002,144	2,217,100	24,004,964
TOTAL FOR YEAR 1	49,106,240	137,883,037	11,223,203	1,928,599,409	454,257,190	1,474,342,219
DAILY AVERAGE	408,510	377,762	30,749	5,283,834	1,244,540	4,039,294
AVERAGE PRICE FOR YEAR	\$14.51	\$14.51	\$14.51	\$1.71	\$1.71	\$1.71
TOTAL FOR 1 YEAR AGO 1 DAILY AVERAGE 1 YEAR AGO	62,738,897 445,860	150,623,741 412,668	12,115,156 33,192	1,920,857,773 5,262,624	448,339,607 1,228,328	1,472,518,166 4,034,296
AVERAGE PRICE 1 YEAR AGO	\$26.39	\$26.39	\$26.39	\$2.47	\$2.47	\$2.47

# Oklahoma Corporation Commission Oil and Gas Conservation Division Technical Services Department **1985** Annual Liquids and Gas Runs in Barrels and MCF

ADMR         0	County	Total Liquids (1+2)	Crude Oil Product Code 1	Condensate Oil Product Code 2	Total Gas (4+5)	Casinghead Gas Product Code 4	Natural Gas Product Code 5
ALPALTA         1.103,712         1.034,627         674578         9.48,744           ATOKA         331         331         557         9         5.444         5.159         7.153,377           BELANE         1.494,848         555.95         1.937,06         2.517,58         2.217,442         1.205,207         7.453,377           BELANE         1.494,848         555.95         1.937,56         2.217,544         1.206,207         7.453,377           CALMOUND         3.317,58         2.203,420         594,207         1.182,241         3.207,254         1.207,204         1.207,204         1.207,204         2.202,207         1.208,344         3.206,207         1.208,344         3.206,207         1.208,344         3.206,207         1.208,344         3.206,207         1.208,344         3.206,207         1.208,344         3.206,207         1.208,344         3.206,207         1.208,344         3.206,207         1.208,344         3.206,207         1.208,344         3.207,208         1.208,344         3.207,208         1.208,344         3.207,208         1.208,344         3.207,208         1.208,344         3.207,208         1.208,344         3.207,208         1.208,344         3.207,208         1.208,344         3.207,208         1.208,344         3.207,208         1.208,344 <td>ADAIR</td> <td>0</td> <td>0</td> <td>0</td> <td>0</td> <td>0</td> <td>0</td>	ADAIR	0	0	0	0	0	0
BEAKER         300-355         316-270         493-766         86.664.577         8.515.207         77.145.270           BLANK         1.480.440         554.024         107.10         85.457.22         107.145.210         85.457.22         107.145.210           CANDON         3.397.668         2.803.420         353.11         10.39.897.444         320.271.01         107.153.271           CANDON         3.397.668         2.803.420         359.271         10.39.231         14.570.01         44.572.242.01         137.672           CANDON         3.397.668         2.803.420         359.2764         67.282         10.00.01         0		1,103,712			16,394,552	6745778	9,648,774
BECIGHAM         17.06.798         335.088         1.351.710         85.435.72         191.815         BA23.327           BEYNA         110.804         100.244         1.468         2.155.158         470.045         170.231           CAMDAN         3.397.068         2.053.242         252.257         111.357.014         470.045         177.111           CARTER         13.392.068         2.053.242         252.251         114.570.016         470.245         177.011         477.044         770.044         770.044         770.044         770.044         770.044         770.044         770.044         770.044         770.044         770.044         770.044         770.044         770.044         770.044         770.044         770.044         770.044         770.045         770.047				-		-	
BLANE         1.488.448         954.652         277.766         22.577.34         12.044.206         70.282.158           BKYAN         11.03.90         4.38.731         3.003.420         333.311         103.396.448         3.205.778         72.0045         72.377           CHEDDER         1.307.080         2.001.22         10.807.091         1.4.070.048         72.001.23           CHEDDER         1.307.080         2.001.01         0							
BRVAN         110840         1098342         1366         2185185         470.045         1715.111           CANDON         3.397.686         2.803.420         333.311         1005.884.48         3.267.75.341         700.73.327           CANDON         3.397.686         2.803.420         594.227         111.832.361         337.75.341         700.75.347           CHCLTW         0							
CADOD         41.38.731         3.803.420         338.311         103.984.48         3.265.178         107.32.70           CANTER         13.927.880         23.97         151.252         11.327.044         7.208.217           CANTER         13.927.880         13.875.042         51.225         11.670.044         7.208.217           CHARRON         852.079         819.623         12.466         13.068.322         7765.988         12.2283.341           COLVELAND         2.653.467         2.244.224         5.233         6.550.666         4.972.528         1.667.138           COLD         207.258         226.690         3.86         4.075.511         199.656.66         1.677.537           COLD         207.258         226.690         3.86         4.075.512         1.667.138         10.757.517           COLD         207.758         2.066.853         3.039         11.074.988         6.875.023         1.437.66           COLD         7.769         9.02451         129.4124         12.413.38         4.575.070         1756.312           COLD         7.769         9.02451         129.4484         53.162.850         4.617.524         4.613.050           COLD         7.774.483         55.700         2.077.4483<							
CANADAN         3.397.888         2.803.423         594.257         111.522.361         39.770.344         720.841         4.502.15           CHERNEL         0							
CHERORE         0 </td <td></td> <td></td> <td>2,803,429</td> <td></td> <td></td> <td></td> <td></td>			2,803,429				
CHOCTAW         0 </td <td></td> <td></td> <td>, ,</td> <td></td> <td></td> <td></td> <td></td>			, ,				
CIMAREON         832.079         819.623         12.468         13.095.822         778.588         12.293.344           CIEVELAND         2.475.46         5.233         6.653.666         4.972.281         1.662.138           COMANCHE         2.207.556         2.26.800         3.66         4.977.811         199.556         4.778.91         1.77.99         0         4.37.55         1.531.16         193.557         1.652.138         1.621.137         1.652.138         1.621.137         1.657.623         4.398.873           CUSTER         2.509.075         554.951         1.924.124         1.221.43.322         4.575.070         4.575.331         4.575.376         1.775.932         4.257.546         1.617.144         4.513.319         1.775.932         4.257.546         1.617.144         4.521.435         1.617.144         4.513.319         1.775.932         4.257.536         1.93.095.511         1.775.932         4.257.536         4.255.538         9.09.095.511         1.617.144         4.257.536         1.228.5364         4.267.111         1.228.5364         1.03.043.123         1.228.5364         1.03.043.123         1.228.5364         1.03.042.123         1.228.5364         1.03.043.123         1.228.5364         1.03.043.123         1.228.5364         1.03.043.123         1.228.5364         1.2						-	÷
CLEVELAND         2.453.467         2.448.234         5.233         6.635.068         4.972.531         1.662.138           COMANCHE         286.544         262.7650         2.33.052         1.985.555         4.777.8316           COMANCHE         286.544         262.7650         2.33.052         1.981.565         4.778.916           CONCERN         6.889.977         6.089.877         6.089.877         6.089.877         6.089.877         6.089.877         6.089.877         6.089.877         6.089.877         6.089.877         6.089.877         6.089.877         6.089.877         6.089.877         6.089.877         6.089.877         6.089.878         6.071.021         7.758.372           DELWARE         0						-	÷
COAL         207.586         206.590         368         4.978.511         199.595         4.778.516           COMMACH         286.524         282.760         28.774.66         8873.166         281.033         8.612.073           COTTON         477.999         7.009         0.         283.052         139.164         113.885           COMER         6.250.076         6.866.031         1.82.021         110.776.89         6.677.600         4.386.51           COMER         6.250.076         6.866.01         1.82.721         110.776.89         4.577.617         4.386.51           DELWARE         0.80.01         1.927.64         3.512.2830         4.915.244         3.527.55           GAARVIN         6.307.672         6.614.149         1.4237.111         105.724.759         14.855.266         3.042.55         8.281.183           GHADM         6.307.672         6.614.149         1.4237.111         105.724.759         14.855.266         3.042.55         8.281.183         1.065.724.759         14.852.266         3.0481.257         8.281.183         1.065.724.759         14.852.266         3.0481.257         1.028.49         3.042.55         8.281.183         1.057.247.59         1.1351.74         4.937.507.77         1.3351.41         1.207.596.1452.21 <td></td> <td></td> <td></td> <td></td> <td></td> <td></td> <td></td>							
COMMACHE         28524         222,760         23744         8.873.166         281.052         133.164         113.888           COTTON         A77.989         77.999         0         43.755         0         43.755         0         43.755         0         43.755         0         43.755         0         43.755         0         43.755         0         43.755         0         43.755         0         43.755         0         43.755         0         43.755         0         43.755         0         43.755         0         43.755         0         43.755         0         43.755         0         43.755         0         43.755         0         43.757         17.754.451         52.774.751         17.754.451         52.774.751         17.754.451         52.754.752         44.771         22.255.584         0         0         17.225.554         0         0         12.255.524         0         0         12.255.544         0         12.255.544         0         12.255.544         0         12.255.544         0         12.255.544         0         12.255.544         0         12.255.544         0         12.255.544         0         12.255.544         0         12.255.544         0         12.255.544 </td <td></td> <td></td> <td></td> <td></td> <td></td> <td></td> <td></td>							
CRAG         7.609         7.609         0         43.765         0         43.765           CUSTER         2.66.075         658.637         1.924.124         122.143.382         4.575.001         117.568.312           DELAVARE         2.66.075         658.4551         1.924.124         122.143.382         4.575.001         117.568.312           DELAVARE         2.165.700         2.448.20         277.04         8.252.330         40.775.244         40.727.541           DELAVARE         3.107.152         2.776.04         32.552.354         40.727.541         40.727.541         40.727.541         40.727.541         40.727.541         40.727.541         40.727.541         40.727.541         40.727.541         40.727.541         40.727.541         40.727.541         40.727.541         40.727.541         40.727.541         40.727.541         40.756.00         12.235.352         40.727.541         40.756.00         10.727.757         13.501.41         10         0         0         0         10.798.91         40.756.00         11.235.440         11.928.441         10         10         0         0         7.999         40.7721         1.706.759         40.7721         1.706.759         40.7721         1.706.759         40.7721         1.706.759         40.7721		286,524					
CREEK         6.888.878         0.309         11.074.886         6.676.023         4.398.873           CUUSTER         2.509.075         584.955         11.924.124         122.145.328         4.575.070         117.565.312           DELAWARE         0 <td< td=""><td></td><td></td><td></td><td></td><td></td><td></td><td></td></td<>							
CUSTER         2.060.075         584.051         1.924.124         122.143.382         4.95.700         117.588.312           DELAWARE         0 <td></td> <td></td> <td></td> <td></td> <td></td> <td></td> <td></td>							
DELWARE         0 </td <td></td> <td></td> <td></td> <td></td> <td></td> <td></td> <td></td>							
DEVEY         3,156,703         2,448,255         707,448         62,257,483         16,107,164         46,150,317           GARFIELD         3,007,162         2,780,493         226,669         60,683,065         3,427,711         26,255,344           GRARVIN         6,134,689         7,974,483         156,060         36,630,418         30,666,225         8,261,183           GRARVIN         6,037,873         6,614,149         1,423,731         106,724,759         14,855,228         90,069,501           HARRED         1,247,452         2,220,325         150,561,227         1,311,174         49,376,078           HARRED         1,513,049         1,510,282         7,767         13,501,141         2,202,692         1,313,174         49,376,078           HARRED         1,510,322         7,767         13,501,141         2,202,690         11,392,444           JACKSON         1,510,322         7,767         13,501,141         2,202,690         2,90           JOHNSTON         0         0         0         0         7,990         0         7,990           JOHNSTON         0         0         0         3,950,173         6,173         2,171,716,713           LIATLOPE         0         0         0 <td></td> <td></td> <td></td> <td>, ,</td> <td></td> <td></td> <td></td>				, ,			
ELLIS         1197.095         902.451         294.644         35.182.830         4.915.441         30.267.586           GARFIELD         3.007.182         2.780.493         126.553.944         6.830.4718         30.280.235         8.261.183           GRAVN         8.134.089         7.974.483         1159.606         38.630.418         30.890.235         8.261.183           GRAVN         2.437.452         2.422.997         66.41.414         14.237.501         14.855.256         60.665.501           GREEK         14.245         13.914         381         150.066         151.130         60.514.120         11.75.199         29.278.900           HURSEL         410.440         2250.600         151.202         7.767         13.501.141         2.220.2692         11.284.449           JOHNSTON         0         0         0         9.900         9.00.22         0.02           JOHNSTON         0         0         0         7.990         9.0         7.990           KAV         1.668.398         1.667.234         1.164         3.166.030         1.476.972         1.778.751           HURSEL         1.962.825         2.900         2.03.565         567.73         155.183         1.778.64         1.7766		-					
GARPIELD         30:07:182         27:04:49         226:689         60:083:065         34:47:701         22:55:34           GRADY         8.037:879         6.61:41:48         1156:066         38:63:04:18         30:39:235         6:28:13:33           GRADY         2.487:452         2.422:97         64:455         21:05:994         8:85:568         90:685:501           GRAT         2.487:452         1.39:14         381         150:968         0         150:968           HARMON         83:119         0         0         0         0         10:30:118:174         49:376:078           HARMON         151:19:041         1:51:20:2         7:767         11:30:01:141         22:02:082         11:38:440           JUPHETON         1:18:74:40         0         0         59:01:29         0         0           JUPHETON         1:16:74:40         0         0         23:36:56:17         10:38:37:073         0         39:750:173           LEFERSON         1:16:74:40         0         0         0:35:50:44         4:76:51:23         1:770:80:173           MINOFINEE         5:02:52:44         4:74:50:52:24         1:47:70:173:51:33         14:45:57:173         1:48:37:571:73         1:48:37:571:73         1:48:37:571:73 <td></td> <td></td> <td></td> <td></td> <td></td> <td></td> <td></td>							
GRADY         8.037,879         6.6414.48         1.423,731         105,724,759         14.855,258         0.0865,01           GRADY         2.487,452         2.422,997         64,455         2.150,988         0         152,952           GRADY         3.811         150,968         0         100,968         0							
GRANT         2.437,452         2.422,997         64.455         271,050,994         68.815,669         12.228,325           GREER         14.295         13.914         38.119         0         0         0         0         150,968           HARNOK         83.119         0         <							
GREER         14,295         13,914         381         150,398         0         150,398           HARMON         83,119         0         0         0         0         0         0         0         0           HASKELL         0         0         0         22,789,806         11,11,119         29,617,07           HUGHES         1,518,049         1,510,282         7,767         13,501,141         2,202,692         11,289,449           JACKSON         1187,440         0         590,129         0         0         7,990           JGHEST         5,022,354         4,746,560         280,604         69,357,924         4,745,127         1,708,759           KINGYISHER         0         0         0         32,93,56         56,173         135,183           LATIMER         0         0         0         36,763,173         0         38,750,173           LINCOLM         1786,112         1,749,276         36,838         12,25,624         4,220,439         8,313,086           LINCOLM         1,786,111         1,626,925         1,706         4,700,477         2,034,443         2,665,994           MICOLM         1,846,611         1,962,925         1,916 <td< td=""><td></td><td></td><td></td><td></td><td></td><td></td><td></td></td<>							
HARPER         410,445         258,606         151,39         50,514,252         1,138,174         49,376,078           HASKELL         0         0         0         129,798,906         117,199         29,881,907           HUGHES         1,518,049         1,510,249         1,71,719         29,881,707           JACKSON         185,911         155,914         0							
HARPER         410.445         2256.006         151.839         50.514.252         11.38.174         49.376.078           HUSHELL         0         0         0         29.798.066         117.199         29.861.707           HUGHES         1.518.049         1.510.282         7.767         13.501.141         2.202.692         11.298.449           JACKSON         1.187.440         0         0         0         0         0         0         7.990           JOHNSTON         0         0         0         0         7.990         0         7.7990           KAY         1.668.398         1.1667.234         1.164         3.166.030         1.457.271         1.708.759           KINOFISHER         5.026.264         4.745.650         280.604         69.377.924         47.454.512         21.717.2801           KINOFISHER         0         0         0         39.750.173         0         39.750.173           LATIMER         0         0         0         0         136.366.21         22.014.348         2.665.944           LINCOLN         1.786.114         1.962.905         21.706         4.700.477         2.034.483         2.665.944           MCCLARN         0         0<							
HASKELL         0         0         0         28,788,906         117,199         29,681,207           HUGHES         1,551,049         1,512,049         1,512,049         1,208,449         0 <td< td=""><td></td><td></td><td></td><td></td><td></td><td></td><td></td></td<>							
HUGHES         1,518,049         1,510,282         7,767         13,501,141         2,202,682         11,298,449           JACKSON         11,87,440         0         590,129         0         0         0           JOHNSTON         0         0         0         7,990         0         7,990         0         7,990           KAY         1,666,388         1,667,234         1,164         3,166,030         1,457,271         1,708,759           KINOFISHER         5,026,224         4,745,650         280,604         63,357,924         47,645,123         21,712,801           LATIMER         0         0         0         3,750,173         0         33,750,173           LATIMER         0         0         0         0         1,835,621         0         1,835,621           LINCOLIN         1,766,111         1,62,905         21,706         4,700,477         2,034,483         2,665,994           MCCUATIN         0         <							
JEFERSON         1,187,440         0         590,129         590,129         0           NAN         1,688,398         1,667,234         1,164         3,166,030         1,457,271         1,708,759           KINGFISHER         502,624         47,456,650         280,604         63,357,924         47,645,123         21,712,801           LATIMER         196,282         196,282         0         203,356         56,173         10         33,750,173           LATIMER         0         0         0         0         16,358,621         0         16,358,621           LINCOLIN         1,788,112         1,749,774         26,321,524         4,220,438         80,31966           LINCOLIN         1,788,112         1,749,776         36,856         12,251,524         4,220,438         26,652,934           MCLUMI         1,984,611         1,962,905         21,706         4,700,477         2,034,483         2,665,233           MCLURIAN         0	HUGHES	1,518,049	1,510,282	7,767			
JOHNSTON         0         0         0         7,990         0         7,790           KNOFISHER         5,026,254         4,745,650         280,664         68,357,924         47,645,123         21,712,801           NIOWA         196,282         196,282         0         209,356         55,173         153,183           LATIMER         0         0         0         33,750,173         0         33,750,173           LEFLORE         0         0         0         16,5546,821         0         16,3546,821           LINCLIN         1,748,112         1,749,276         36,863         12,251,524         4,220,438         16,031,666           LOVE         1,984,611         1,962,905         21,706         4,700,477         2,034,483         2,665,944           MCLAIN         4,882,901         4,144,597         4,3612         2,0731,228         14,930,815         5,682,313           MCURTAIN         0         0         0         0         0         0         0         0           MAIDR         46,24,501         3,901,684         722,837         86,692,924         42,738,753         42,965,842           MAIDR         46,24,501         3,901,684         722,837							0
KNY         1.668.398         1.667.234         1.164         3.166.030         1.457.271         1.708.759           KINGFISHER         5.026.254         4.745.660         200.604         69.357.924         47.645.123         127.712.801           LATMURE         0         0         0         39.750.173         0         39.750.173           LEFLORE         0         0         0         39.750.173         0         39.750.173           LINCOLN         1.768.112         1.749.276         38.836.12         22.51.824         4.220.438         80.31.066           LOCK         1.984.611         1.962.905         21.706         4.700.477         2.034.483         2.266.549           MCLANN         4.188.209         4.144.597         43.612         2.0793.128         14.330.815         5.862.213           MCLANTAIN         8.570         8.096         474         11.187.689         34.666         11.153.223           MAALOR         4.624.601         3.901.664         722.837         85.696.263         42.786.753         42.965.42           MARYEN         1.562.226         1.591.828         3.06         0         0         0         0         0         0         0         0         0<							÷
KINGPISHER         5.026.254         4.745.650         280.604         69.357.924         47.645.123         21.712.801           LATIMER         0         0         0         0         39.750.173         0         39.750.173           LEFLORE         0         0         0         61.8358.621         0         16.8358.621           LINCOLN         1.786.112         1.749.276         38.836         12.251.224         4.220.438         60.61.977.82           LOCAN         2.549.473         2.444.854         64.612         26.327.194         20.129.402         61.977.82           MCCLRTAN         0         <						-	
NOWA         196,282         0         209,365         56,173         153,183           LETURE         0         0         0         39,750,173         0         39,750,173           LEFLORE         0         0         0         16,358,621         0         16,358,621           LLOCAN         2,549,473         2,484,854         66,619         12,251,524         4,220,438         80,031,066           LOCAN         2,549,473         2,484,854         66,619         22,073,124         42,004,443         2,665,994           MCLALAN         4,182,09         4,144,597         43,612         2,0793,124         43,030,15         5,682,313           MCCURTAN         0 </td <td></td> <td></td> <td></td> <td></td> <td></td> <td></td> <td></td>							
LATIMER         0         0         0         39,750,173         0         39,750,173           LEFLORE         0         0         0         16,358,621         0         16,358,621         0         16,358,621           LUNCOLN         1,766,112         1,749,276         38,836         12,251,224         4,220,438         8,031,086           LOVE         1,984,611         1,962,905         21,706         4,700,477         2,034,483         2,665,994           MCCURTAIN         0				,			
LEFLORE         0         0         0         16,388,621         0         16,388,621           LUNCOLN         1.786,112         1.749,276         38,836         12,251,524         4,220,438         8,031,086           LOGAN         2.549,473         2.484,854         64,619         26,327,194         20,129,402         6,197,792           LOVE         1,984,611         1,962,905         21,706         4,700,477         2,034,483         2,665,934           MCLTORSH         8,570         8,096         474         11,137,889         3,4666         11,153,223           MAUOR         4,624,501         3,901,664         722,837         85,652,525         42,738,753         42,965,642           MARSHALL         365,080         349,000         16,080         6,290,165         2,250,310         4,039,855           MURRY         1,592,226         1,511,828         336         335,488         306,112         29,376           MUKROGEE         302,700         301,360         1,340         1,449,310         303,2588         1,146,932           NOWATA         489,425         0         81,3129         96,577         714,552           OKUSKKE         1,217,053         1,200,023         17,030		,	,			,	
LOGAN         2.549.473         2.4248.654         64.619         26.327.194         20.129.402         6.197.782           LOVE         1.986.205         21.706         4.700.477         2.034.483         2.665.994           MCCLAIN         4.188.209         4.144.597         43.612         20.793.128         14.930.815         5.862.313           MCCLAIN         0         0         0         0         0         0         0         0           MCNTOSH         8.570         8.096         474         11.187.889         3.4.666         11.153.223           MALDOR         4.624.501         3.901.664         722.837         8.659.25         42.738.753         42.965.422           MARSHALL         365.080         349.000         16.080         6.290.165         2.250.310         4.039.855           MARSHALL         365.080         349.000         10.00         0 <td< td=""><td></td><td>0</td><td></td><td></td><td></td><td></td><td></td></td<>		0					
LOVE         1.984.611         1.962.905         21,706         47,700.477         2.034.483         2.665.994           MCCURTAIN         0							
MCCLAIN         4,188,209         4,144,597         43,612         20,793,128         14,930,815         5,682,313           MCURTAN         0							
MCCURTAIN         0         0         0         0         0         0         0           MCINTOSH         6.570         8.096         474         11.187.889         34.666         11.153.233           MAJOR         4.624,501         3.901,664         722,837         85,695,295         42,738,753         42,956,542           MARSHALL         365,080         349,000         16,080         6,290,165         2,250,310         4,039,885           MWRRAY         1,592,226         1,591,828         398         335,488         306,112         2.9376           MUSKOEE         302,700         301,360         1,340         1,449,310         302,585         1,146,952           OKUSKEE         1,217,053         1,200,023         17,030         6,966,285         1,005,460         5,900,825           OKLAHOMA         3,883,031         3,796,858         86,173         27,029,938         16,258,199         10,771,739           OKALAHOMA         0 <td></td> <td></td> <td></td> <td></td> <td></td> <td></td> <td></td>							
MCINTOSH         8.570         8.096         474         11.187.889         34.666         11.153.223           MANDR         4,424.501         3.901.664         722.837         85.695.295         42.738.753         42.986.542           MARSHALL         365.080         349.000         16.080         6.290.165         2.250.310         44.039.855           MAYES         26.738         26.738         0 <td></td> <td></td> <td>, ,</td> <td></td> <td></td> <td></td> <td>5,002,313</td>			, ,				5,002,313
MAJOR         4.624,501         3.901,664         T22,837         88,595,295         42,738,753         42,956,542           MARSHALL         366,080         349,000         16,080         6,290,165         2,250,310         4,039,855           MARSH         2,6,738         0         0         0         0         0         0         0           MURRAY         1,592,226         1,591,828         398         335,488         306,112         2,9,376           MUSKOGEE         302,700         301,360         1,340         1,49,310         302,358         1,146,952           NOBLE         4,342,981         4,289,748         53,233         12,024,803         10,046,617         1,978,186           NOWATA         489,425         0         813,129         98,677         714,552           OKFUSKEE         1,217,053         1,200,023         17,030         6,996,285         1,095,460         5,900,825           OKALHOMA         3,883,031         3,796,858         86,173         2,7029,938         16,258,199         10,771,739           OKALAHOMA         0         0         0         0         0         0         0         0         0         0         0         0 <td< td=""><td></td><td>-</td><td>-</td><td>-</td><td>-</td><td>-</td><td>11.153.223</td></td<>		-	-	-	-	-	11.153.223
MAYES         26,738         26,738         0							
MURRAY         1.592.226         1.591.828         398         335.488         306.112         29.376           MUSKOGEE         302,700         301,360         1,340         1,449,310         302,358         1,146,952           NOBLE         4,342,981         4,289,748         53,233         12,024,803         10,046,617         1,978,186           NOWATA         449,425         489,425         0         813,129         98,577         714,552           OKFLISVEKEE         1,217,053         1,200,023         17,030         6,996,285         1,095,460         5,900,825           OKLAHOMA         3,883,031         3,796,858         86,173         27,029,938         16,258,199         10,771,739           OKMULGEE         1,449,997         1,474,334         15,663         7,226,094         1,434,150         5,791,944           OSAGE         9,277,544         9,277,029         515         9,632,751         5,422,6861         4,205,890           OTTAWA         0 <td>MARSHALL</td> <td></td> <td></td> <td>16,080</td> <td>6,290,165</td> <td>2,250,310</td> <td>4,039,855</td>	MARSHALL			16,080	6,290,165	2,250,310	4,039,855
MUSKOGEE         302,700         301,360         1,340         1,449,310         302,358         1,146,952           NOBLE         4,342,981         4,289,748         53,233         12,024,803         10,046,617         1,978,186           NOWWTA         489,425         0         813,129         98,577         714,552           OKFUSKEE         1,217,053         1,200,023         17,030         6,996,285         1,095,460         5,900,825           OKLAHOMA         3,883,031         3,796,858         86,173         27,029,938         16,258,199         10,771,739           OKMULGEE         1,489,997         1,474,334         15,663         7,226,094         1,434,150         5,719,144           OSAGE         9,277,544         9,277,029         515         9,632,751         5,426,861         4,205,890           OTTAWA         0         0         0         0         0         0         0         0           PANNEE         4,184,788         4,182,857         1,931         9,050,878         8,214,607         836,271           PANNE         2,683,699         2,682,887         812         5,743,702         4,403,761         1,339,941           PONTAWATOMIE         5,060,317						-	•
NOBLE         4,342,981         4,289,748         53,233         12,024,803         10,046,617         1,978,186           NOWATA         489,425         489,425         0         813,129         98,577         714,552           OKFUSKEE         1,217,053         1,200,023         17,030         6,996,285         1,095,460         5,900,825           OKLAHOMA         3,883,031         3,796,858         86,173         27,029,938         16,258,199         10,771,739           OKMULGEE         1,489,997         1,474,334         15,663         7,226,094         1,434,150         5,791,944           OSAGE         9,277,544         9,277,029         515         9,632,751         5,426,861         4,205,890           OTTAWA         0 <td< td=""><td></td><td>,,</td><td></td><td></td><td></td><td></td><td></td></td<>		,,					
NOWATA         489,425         489,425         0         81,129         98,577         714,552           OKKUSKEE         1,217,053         1,200,023         17,030         6,996,825         1,095,460         5,900,825           OKLAHOMA         3,883,031         3,796,858         86,173         27,029,938         16,258,199         10,771,739           OKMULGEE         1,489,997         1,474,334         15,663         7,226,094         1,434,150         5,791,944           OSAGE         9,277,544         9,277,029         515         9,632,751         5,426,861         4,205,800           OTTAWA         0         0         0         0         0         0         0           PAWNEE         4,184,788         4,182,857         1,931         9,050,878         8,214,607         836,271           PAVNE         2,683,099         2,682,887         812         5,743,702         4,403,761         1,339,941           PONTOTOC         5,060,317         5,051,852         8,465         1,336,163         795,471         540,692           POTTAWATOMIE         5,087,339         5,084,597         2,742         7,126,976         6,809,674         317,302           PUSHMATAHA         0         0					1,449,310		
OKFUSKEE         1,217,053         1,200,023         17,030         6.996,285         1.095,460         5.900,825           OKLAHOMA         3,83,031         3,796,858         86,173         27,029,938         16,258,199         10,771,739           OKMULGEE         1,489,997         1,474,334         15,663         7,226,094         1,434,150         5,791,944           OSAGE         9,277,544         9,277,029         515         9,632,751         5,426,861         4,205,890           OTTAWA         0         0         0         0         0         0         0           PAVINEE         4,184,788         4,182,857         1,931         9,050,878         8,214,607         836,271           PAYNE         2,683,699         2,682,887         812         5,743,702         4,403,761         1,339,941           POITTOTOC         5,060,317         5,051,852         8,465         1,336,163         795,471         540,692           POTTAWATOMIE         5,087,339         5,084,597         2,742         7,126,976         6,809,674         317,302           PUSHMATAHA         0         0         0         0         0         0         0         0         0         0         2,046,735							
OKLAHOMA         3,883,031         3,796,858         86,173         27,029,938         16,258,199         10,771,739           OKMULGEE         1,489,997         1,474,334         15,663         7,226,094         1,434,150         5,791,944           OSAGE         9,277,544         9,277,029         515         9,632,751         5,426,861         4,205,890           OTTAWA         0         0         0         0         0         0         0           PAWNEE         4,184,788         4,182,857         1,931         9,050,878         8,214,607         836,271           PAYNE         2,683,699         2,682,887         812         5,743,702         4,403,761         1,339,941           PITSBURG         930         0         930         63,130,774         0         63,130,774           PONTOTOC         5,067,339         5,084,597         2,742         7,126,976         6,809,674         317,302           PUSHMATAHA         0         0         0         0         0         0         0         0           ROGER MILLS         1,031,257         187,932         843,325         123,449,895         495,875         122,954,020           ROGERS         160,980         0 </td <td></td> <td></td> <td></td> <td></td> <td></td> <td></td> <td></td>							
OSAGE         9,277,544         9,277,029         515         9,632,751         5,426,861         4,205,890           OTTAWA         0			, ,				
OTTAWA         0 <td>OKMULGEE</td> <td></td> <td></td> <td></td> <td></td> <td>, - ,</td> <td>- / - /-</td>	OKMULGEE					, - ,	- / - /-
PAWNEE         4,184,788         4,182,857         1,931         9,050,878         8,214,607         836,271           PAYNE         2,683,699         2,682,887         812         5,743,702         4,403,761         1,339,941           PHTESBURG         930         0         930         63,130,774         0         63,130,774           PONTOTOC         5,060,317         5,051,852         8,465         1,336,163         795,471         540,692           POTTAWATOMIE         5,087,339         5,084,597         2,742         7,126,976         6,809,674         317,302           PUSHMATAHA         0         2,046,735         0         2,046,735         0         2,046,735         0         0         0         0         0         0         0         0         0         0         0         0         0         0         0         0         0         0         0		, ,					
PAYNE         2,683,699         2,682,887         812         5,743,702         4,403,761         1,339,941           PITTSBURG         930         0         930         63,130,774         0         63,130,774           PONTOTOC         5,060,317         5,051,852         8,465         1,336,163         795,471         540,692           POTTAWATOMIE         5,087,339         5,084,597         2,742         7,126,976         6,809,674         317,302           PUSHMATAHA         0         0         0         0         0         0         0         0           ROGER MILLS         1,031,257         187,932         843,325         123,449,895         495,875         122,954,020           ROGERS         160,980         160,980         0         512,269         55,005         457,264           SEQUOYAH         0         0         0         2,046,735         0         2,046,735           STEPHENS         12,798,193         12,562,061         236,132         42,277,627         24,674,357         17,603,270           TELAAS         4,849,566         4,745,449         104,117         95,016,188         4,960,705         90,055,483           TILLMAN         144,953         0							
PITTSBURG         930         0         930         66,130,774         0         63,130,774           PONTOTOC         5,060,317         5,051,852         8,465         1,336,163         795,471         540,692           POTTAWATOMIE         5,087,339         5,084,597         2,742         7,126,976         6,809,674         317,302           PUSHMATAHA         0         0         0         0         0         0         0         0           ROGER MILLS         1,031,257         187,932         843,325         123,449,895         495,875         122,954,020           ROGERS         160,980         160,980         0         512,269         55,005         457,264           SEMINOLE         4,754,653         4,753,476         1,177         4,144,98         2,283,971         1,860,527           SEQUOYAH         0         0         0         0         2,046,735         0         2,046,735           TILLMAN         144,953         144,953         0         0         0         0         0         0           TULSA         1,012,689         1,012,381         308         1,389,724         380,045         1,009,679           WAGONER         303,150				,			
PONTOTOC         5,060,317         5,051,852         8,465         1,336,163         795,471         540,692           POTTAWATOMIE         5,087,339         5,084,597         2,742         7,126,976         6,809,674         317,302           PUSHMATAHA         0         0         0         0         0         0         0         0           ROGER MILLS         1,031,257         187,932         843,325         123,449,895         495,875         122,954,020           ROGERS         160,980         160,980         0         512,269         55,005         457,264           SEMINOLE         4,754,653         4,753,476         1,177         4,144,498         2,283,971         1,860,527           SEQUOYAH         0         0         0         0         2,046,735         0         2,046,735           STEPHENS         12,798,193         12,652,061         236,132         42,277,627         24,674,357         17,603,270           TEXAS         4,849,566         4,745,449         104,117         95,016,188         4,960,705         90,055,483           TILLMAN         144,953         144,953         0         0         0         0         0         0           WAGONER		,,	, ,			, ,	
POTTAWATOMIE         5,087,339         5,084,597         2,742         7,126,976         6,809,674         317,302           PUSHMATAHA         0         2,046,735         0         2,046,735         0         2,046,735         0         2,046,735         0         2,046,735         0         2,046,735         0         2,046,735         0         2,046,735         0         2,046,735         0         2,046,735         0         2,046,735         0         2,046,735         0         2,046,735         0         2,046,735         0         0         0         0         0         0         0         0         0         0         0							
ROGER MILLS         1,031,257         187,932         843,325         123,449,895         495,875         122,954,020           ROGERS         160,980         160,980         0         512,269         55,005         457,264           SEMINOLE         4,754,653         4,753,476         1,177         4,144,498         2,283,971         1,860,527           SEQUOYAH         0         0         0         2,046,735         0         2,046,735           STEPHENS         12,798,193         12,562,061         236,132         42,277,627         24,674,357         17,603,270           TEXAS         4,849,566         4,745,449         104,117         95,016,188         4,960,705         90,055,483           TILLMAN         144,953         144,953         0<					7,126,976		
ROGERS         160,980         160,980         0         512,269         55,005         457,264           SEMINOLE         4,754,653         4,753,476         1,177         4,144,498         2,283,971         1,860,527           SEQUOYAH         0         0         0         2,046,735         0         2,246,735           STEPHENS         12,798,193         12,662,061         236,132         42,277,627         24,674,357         17,603,270           TEXAS         4,849,566         4,745,449         104,117         95,016,188         4,960,705         90,055,483           TILLMAN         144,953         144,953         0         0         0         0         0         0           WAGONER         303,150         302,362         788         581,034         90,278         490,756           WASHINGTON         914,967         0         1,581,158         718,878         862,280           WASHINGTON         914,967         0         1,581,158         718,878         862,280           WOODS         482,973         344,771         134,202         22,763,041         3,503,629         19,259,412           WOODWARD         515,495         341,014         174,481         27,866,667<		-	-			-	
SEMINOLE         4,754,653         4,753,476         1,177         4,144,498         2,283,971         1,860,527           SEQUOYAH         0         0         0         0,2046,735         0         2,046,735           STEPHENS         12,798,193         12,662,061         236,132         42,277,627         24,674,357         17,603,270           TEXAS         4,849,566         4,745,449         104,117         95,016,188         4,960,705         90,055,483           TILLMAN         144,953         144,953         0         0         0         0           TULSA         1,012,689         1,012,381         308         1,389,724         380,045         1,009,679           WAGONER         303,150         302,362         788         581,034         90,278         490,756           WASHINGTON         914,967         0         1,581,158         718,878         862,280           WASHING TON         914,967         0         1,581,158         718,878         862,280           WOODWARD         515,495         344,014         174,481         27,866,667         2,018,452         25,848,215           WOODWARD         515,495         344,014         174,481         27,866,667         2,018,							
SEQUOYAH         0         0         0         2,046,735         0         2,046,735           STEPHENS         12,798,193         12,562,061         236,132         42,277,627         24,674,357         17,603,270           TEXAS         4,849,566         4,745,449         104,117         95,016,188         4,960,705         90,055,483           TILLMAN         144,953         144,953         0         0         0         0         0           WAGONER         303,150         302,362         788         581,034         90,278         490,756           WASHINGTON         914,967         0         1,581,158         718,878         862,280           WASHITA         1,193,857         659,142         534,715         58,941,876         1,683,207         57,258,669           WOODS         482,973         348,771         134,202         22,763,041         3,503,629         19,259,412           WOODWARD         515,495         341,014         174,481         27,866,667         2,018,452         25,848,215           WOODWARD         515,495         341,014         174,481         27,866,667         2,018,452         25,848,215           TOTAL FOR YEAR         162,738,897         150,623,741							
STEPHENS         12,798,193         12,562,061         236,132         42,277,627         24,674,357         17,603,270           TEXAS         4,849,566         4,745,449         104,117         95,016,188         4,960,705         90,055,483           TILLMAN         144,953         144,953         0         0         0         0         0           TULSA         1,012,689         1,012,81         308         1,389,724         380,045         1,009,679           WAGONER         303,150         302,362         788         581,034         90,278         490,756           WASHINGTON         914,967         914,967         0         1,581,158         718,878         862,280           WASHINGTON         914,967         914,967         0         1,581,158         718,878         862,280           WASHINGTON         914,967         914,967         0         1,581,458         718,878         862,280           WOODS         482,973         348,771         134,202         22,763,041         3,503,629         19,259,412           WOODWARD         515,495         341,014         174,481         27,866,667         2,018,452         25,848,215           MOODWARD         515,495         341							
TEXAS         4,849,566         4,745,449         104,117         95,016,188         4,960,705         90,055,483           TILLMAN         144,953         144,953         0			-				
TULSA         1,012,689         1,012,381         308         1,389,724         380,045         1,009,679           WAGONER         303,150         302,362         788         581,034         90,278         490,756           WASHINGTON         914,967         914,967         0         1,581,158         718,878         862,280           WASHINGTON         914,967         659,142         534,715         58,941,876         1,683,207         57,258,669           WOODS         482,973         348,771         134,202         22,763,041         3,503,629         19,259,412           WOODWARD         515,495         341,014         174,481         27,866,667         2,018,452         25,848,215           WOODWARD         515,495         341,014         174,481         27,866,667         2,018,452         25,848,215           WOODWARD         515,495         341,014         174,481         27,866,667         2,018,452         25,848,215           TOTAL FOR YEAR         162,738,897         150,623,741         12,115,156         1,920,857,773         448,339,607         1,472,518,166           DAILY AVERAGE         445,860         412,668         33,192         5,262,624         1,228,328         4,034,296 <t< td=""><td></td><td></td><td></td><td></td><td></td><td></td><td></td></t<>							
WAGONER         303,150         302,362         788         581,034         90,278         490,756           WASHINGTON         914,967         914,967         0         1,581,158         718,878         862,280           WASHINGTON         914,967         914,967         0         1,581,158         718,878         862,280           WASHINA         1,193,857         659,142         534,715         58,941,876         1,683,207         57,258,669           WOODS         482,973         348,771         134,202         22,763,041         3,503,629         19,259,412           WOODWARD         515,495         341,014         174,481         27,866,667         2,018,452         25,848,215           TOTAL FOR YEAR         162,738,897         150,623,741         12,115,156         1,920,857,773         448,339,607         1,472,518,166           DAILY AVERAGE         445,860         412,668         33,192         5,262,624         1,228,328         4,034,296           AVERAGE PRICE FOR YEAR         \$26.39         \$26.39         \$2.47         \$2.47         \$2.47         \$2.47           TOTAL FOR 1 YEAR AGO         168,603,873         156,511,590         12,092,283         2,094,231,845         456,886,223         1,637,345,622 </td <td></td> <td></td> <td></td> <td>-</td> <td>-</td> <td></td> <td></td>				-	-		
WASHINGTON         914,967         914,967         0         1,581,158         718,878         862,280           WASHITA         1,193,857         659,142         534,715         58,941,876         1,683,207         57,258,669           WOODS         482,973         348,771         134,202         22,763,041         3,503,629         19,259,412           WOODWARD         515,495         341,014         174,481         27,866,667         2,018,452         25,848,215           TOTAL FOR YEAR         162,738,897         150,623,741         12,115,156         1,920,857,773         448,339,607         1,472,518,166           DAILY AVERAGE         445,860         412,668         33,192         5,262,624         1,228,328         4,034,296           AVERAGE PRICE FOR YEAR         \$26.39         \$26.39         \$24.77         \$2.47         \$2.47           TOTAL FOR 1 YEAR AGO         168,603,873         156,511,590         12,092,283         2,094,231,845         456,886,223         1,637,345,622           DAILY AVERAGE 1 YEAR AGO         461,928         427,627         33,039         5,737,621         1,248,323         4,473,622		, ,	, ,			,	1
WASHITA         1,193,857         659,142         534,715         58,941,876         1,683,207         57,258,669           WOODS         482,973         348,771         134,202         22,763,041         3,503,629         19,259,412           WOODWARD         515,495         341,014         174,481         27,866,667         2,018,452         25,848,215           TOTAL FOR YEAR         162,738,897         150,623,741         12,115,156         1,920,857,773         448,339,607         1,472,518,166           DAILY AVERAGE         445,860         412,668         33,192         5,262,624         1,228,328         4,034,296           AVERAGE PRICE FOR YEAR         \$26.39         \$26.39         \$26.39         \$2.47         \$2.47         \$2.47           TOTAL FOR 1 YEAR AGO         168,603,873         156,511,590         12,092,283         2,094,231,845         456,886,223         1,637,345,622           DAILY AVERAGE 1 YEAR AGO         461,928         427,627         33,039         5,737,621         1,248,323         4,473,622							
WOODS         482,973         348,771         134,202         22,763,041         3,503,629         19,259,412           WOODWARD         515,495         341,014         174,481         27,866,667         2,018,452         25,848,215           TOTAL FOR YEAR         162,738,897         150,623,741         12,115,156         1,920,857,773         448,339,607         1,472,518,166           DAILY AVERAGE         445,860         412,668         33,192         5,262,624         1,228,328         4,034,296           AVERAGE PRICE FOR YEAR         \$26.39         \$26.39         \$2,477							,
WOODWARD         515,495         341,014         174,481         27,866,667         2,018,452         25,848,215           TOTAL FOR YEAR         162,738,897         150,623,741         12,115,156         1,920,857,773         448,339,607         1,472,518,166           DAILY AVERAGE         445,860         412,668         33,192         5,262,624         1,228,328         4,034,296           AVERAGE PRICE FOR YEAR         \$26.39         \$26.39         \$2,47         \$2,47         \$2,47           TOTAL FOR 1 YEAR AGO         168,603,873         156,511,590         12,092,283         2,094,231,845         456,886,223         1,637,345,622           DAILY AVERAGE 1 YEAR AGO         461,928         427,627         33,039         5,737,621         1,248,323         4,473,622							
TOTAL FOR YEAR         162,738,897         150,623,741         12,115,156         1,920,857,773         448,339,607         1,472,518,166           DAILY AVERAGE         445,860         412,668         33,192         5,262,624         1,228,328         4,034,296           AVERAGE PRICE FOR YEAR         \$26.39         \$26.39         \$2,47         \$2,47         \$2,47           TOTAL FOR 1 YEAR AGO         168,603,873         156,511,590         12,092,283         2,094,231,845         456,886,223         1,637,345,622           DAILY AVERAGE 1 YEAR AGO         461,928         427,627         33,039         5,737,621         1,248,323         4,473,622							
DAILY AVERAGE         445,860         412,668         33,192         5,262,624         1,228,328         4,034,296           AVERAGE PRICE FOR YEAR         \$26.39         \$26.39         \$26.39         \$2.47         \$2.47         \$2.47           TOTAL FOR 1 YEAR AGO         168,603,873         156,511,590         12,092,283         2,094,231,845         456,886,223         1,637,345,622           DAILY AVERAGE 1 YEAR AGO         461,928         427,627         33,039         5,737,621         1,248,323         4,473,622							
AVERAGE PRICE FOR YEAR         \$26.39         \$26.39         \$26.39         \$2.47         \$2.47           TOTAL FOR 1 YEAR AGO         168,603,873         156,511,590         12,092,283         2,094,231,845         456,886,223         1,637,345,622           DAILY AVERAGE 1 YEAR AGO         461,928         427,627         33,039         5,737,621         1,248,323         4,473,622							
TOTAL FOR 1 YEAR AGO         168,603,873         156,511,590         12,092,283         2,094,231,845         456,886,223         1,637,345,622           DAILY AVERAGE 1 YEAR AGO         461,928         427,627         33,039         5,737,621         1,248,323         4,473,622							
DAILY AVERAGE 1 YEAR AGO         461,928         427,627         33,039         5,737,621         1,248,323         4,473,622							
	AVERAGE PRICE 1 YEAR AGO	\$29.09	\$29.09	\$29.09	\$2.67	\$2.67	4,473,622 \$2.67

# Oklahoma Corporation Commission Oil and Gas Conservation Division Technical Services Department **1984** Annual Liquids and Gas Runs in Barrels and MCF

County	Total Liquids (1+2)	Crude Oil Product Code 1	Condensate Oil Product Code 2	Total Gas (4+5)	Casinghead Gas Product Code 4	Natural Gas Product Code 5
ADAIR	0	0	0	48,225	0	48,225
ALFALFA	1,020,424	961,094	59,330	17,419,722	7426201	9,993,521
ATOKA BEAVER	1,669 4,445,486	1,669 3,856,364	0 589,122	4,328 100,143,392	0 7,141,680	4,328 93,001,712
BECKHAM	1,016,541	205,664	810,877	82,687,135	75,152	82,611,983
BLAINE	1,610,442	733,489	876,953	82,749,986	12,238,720	70,511,266
BRYAN	138,348	136,188	2,160	2,380,360	474,723	1,905,637
CADDO	4,383,443	4,061,362	322,081	100,590,954	3,635,257	96,955,697
CANADIAN CARTER	4,433,300 14,493,956	3,750,549 14,403,616	682,751 90,340	121,714,127 20,377,694	42,903,492 15,440,380	78,810,635 4,937,314
CHEROKEE	0	0	0	20,377,034	0	0
CHOCTAW	0	0	0	0	0	0
CIMARRON	651,427	635,724	15,703	15,210,438	1,243,006	13,967,432
CLEVELAND	2,571,806 236,925	2,559,501 236,778	12,305 147	7,606,266 6,306,327	6,309,248 699,757	1,297,018 5,606,570
COMANCHE	380,312	366,396	13,916	11,859,137	310,773	11,548,364
COTTON	463,446	462,763	683	360,161	126,577	233,584
CRAIG	10,018	10,018	0	43,457	0	43,457
CREEK	7,274,006	7,270,941	3,065	17,414,197	12,198,254 4,596,905	5,215,943
CUSTER DELAWARE	2,381,915 536	535,339 536	1,846,576 0	112,123,788 0	4,596,905	107,526,883
DEWEY	3,366,935	2,561,970	804,965	78,509,978	16,662,473	61,847,505
ELLIS	1,284,538	975,447	309,091	32,912,623	3,588,467	29,324,156
GARFIELD	3,974,870	3,679,031	295,839	74,056,775	38,237,797	35,818,978
GARVIN	7,511,949	7,325,311	186,638	30,570,151	20,428,755	10,141,396
GRADY GRANT	7,900,272 2,114,728	6,437,046 2,090,580	1,463,226 24,148	108,954,589 13,608,941	13,968,880 7,906,657	94,985,709 5,702,284
GREER	14,476	13,659	817	324,985	1,142	323,843
HARMON	128,962	128,962	0	0	0	0
HARPER	444,812	304,565	140,247	56,595,399	1,304,923	55,290,476
HASKELL HUGHES	0 1,451,585	0 1,445,126	0 6,459	36,436,124 14,448,379	125,727 1,626,622	36,310,397 12,821,757
JACKSON	217.908	217,908	0,459	14,446,379	1,020,022	12,021,757
JEFFERSON	2,228,592	2,228,592	0	836,380	836,380	0
JOHNSTON	203	203	0	63,132	0	63,132
KAY	1,605,690	1,603,968	1,722	2,410,827	915,949	1,494,878
KINGFISHER KIOWA	5,970,638 135,402	5,550,168 135,402	420,470 0	74,096,234 292,556	49,290,819 0	24,805,415 292,556
LATIMER	135,402	135,402	0	45,375,785	0	45,375,785
LEFLORE	0	0	0	18,948,596	37	18,948,559
LINCOLN	1,883,977	1,838,444	45,533	17,369,294	4,294,410	13,074,884
LOGAN	3,116,975	3,030,449	86,526	26,991,293	19,685,890	7,305,403
LOVE MCCLAIN	2,040,258 4,246,236	2,019,533 4,179,585	20,725 66,651	5,429,509 22,018,262	2,213,412 15,297,451	3,216,097 6,720,811
MCCURTAIN	1,449	1,449	00,001	4,952	0	4,952
MCINTOSH	11,219	10,688	531	10,676,865	627,394	10,049,471
MAJOR	4,800,536	3,965,958	834,578	84,687,098	41,189,404	43,497,694
MARSHALL MAYES	404,286 77,203	376,384 77,203	27,902 0	8,237,018 0	2,483,530 0	5,753,488 0
MURRAY	1,681,378	1,681,378	0	489,013	375,891	113,122
MUSKOGEE	372,969	371,711	1,258	2,102,466	382,554	1,719,912
NOBLE	4,127,426	4,109,371	18,055	12,240,792	10,184,109	2,056,683
NOWATA	542,940	542,778	162 9,498	956,575	86,480	870,095
OKFUSKEE OKLAHOMA	1,142,920 3,605,903	1,133,422 3,552,772	53.131	34,636,956 39,631,217	1,197,826 15,037,255	33,439,130 24,593,962
OKLAHOMA	1,595,981	1,592,663	3,318	12,272,947	1,421,669	10,851,278
OSAGE	9,850,723	9,849,806	917	9,777,931	5,014,448	4,763,483
OTTAWA	3	3	0	0	0	0
PAWNEE	2,988,837	2,986,692	2,145	7,452,760	6,420,824	1,031,936
PAYNE PITTSBURG	2,661,755 167	2,649,921 167	<u>11,834</u> 0	6,435,665 60,582,103	4,175,305 0	2,260,360 60,582,103
PONTOTOC	5,236,309	5,223,579	12,730	6,416,694	5,515,326	901,368
POTTAWATOMIE	5,256,491	5,246,430	10,061	5,916,623	5,670,512	246,111
PUSHMATAHA	0	0	0	0	0	0
ROGER MILLS	1,088,775	189,143	899,632	145,749,029 887,288	2,163,976	143,585,053
ROGERS SEMINOLE	204,387 4,888,115	204,344 4,886,822	43 1,293	3,955,324	57,857 2,086,487	829,431 1,868,837
SEQUOYAH	2,581	2,581	0	2,252,578	2,000,107	2,252,578
STEPHENS	13,077,991	12,894,139	183,852	45,444,984	27,614,363	17,830,621
TEXAS	5,326,338	5,176,585	149,753	109,891,494	5,263,677	104,627,817
TILLMAN TULSA	185,744 1,113,658	185,744 1,112,914	0 744	0 1,477,826	0 214,863	0 1,262,963
WAGONER	227,415	227,303	112	908,534	175,416	733,118
WASHINGTON	1,039,044	1,039,044	0	1,733,023	812,489	920,534
WASHITA	902,743	574,814	327,929	59,180,838	1,418,997	57,761,841
WOODS	506,608	353,344	153,264	28,147,500	3,866,027	24,281,473
WOODWARD	528,973	338,498	190,475	32,796,246	2,223,628	30,572,618
TOTAL FOR YEAR	168,603,873	156,511,590	12,092,283	2,094,231,845	456,886,223	1,637,345,622
DAILY AVERAGE	460,666	427,627	33,039	5,721,945	1,248,323	4,473,622
AVERAGE PRICE FOR YEAR	\$29.09	\$29.09	\$29.09	\$2.67	\$2.67	\$2.67
TOTAL FOR 1 YEAR AGO	158,664,705	148,386,570	10,278,135	1,740,508,236	407,674,390	1,332,833,846
DAILY AVERAGE 1 YEAR AGO	434,698	406,539	28,159	4,768,516	1,116,916	3,651,600
AVERAGE PRICE 1 YEAR AGO	\$29.84	\$29.84	\$29.84	\$2.80	\$2.80	\$2.80

# Oklahoma Corporation Commission Oil and Gas Conservation Division Technical Services Department **1983** Annual Liquids and Gas Runs in Barrels and MCF

County	Total Liquids (1+2)	Crude Oil Product Code 1	Condensate Oil Product Code 2	Total Gas (4+5)	Casinghead Gas Product Code 4	Natural Gas Product Code 5
ADAIR	0	0	0	181,188	362	180,826
ALFALFA	1,175,868	1,118,179	57,689	15,619,477	7562001	8,057,476
ATOKA	428	428	0	9,346	0	9,346
BEAVER BECKHAM	2,868,244 603,658	2,508,992 60,598	359,252 543,060	76,303,246 49,071,619	5,182,732 213,563	71,120,514 48,858,056
BLAINE	1,416,422	648,560	767,862	78,175,419	7,974,953	70,200,466
BRYAN	135,692	133,707	1,985	2,221,399	277,755	1,943,644
CADDO	4,121,091	3,834,759	286,332	89,262,981	4,378,655	84,884,326
CANADIAN	4,539,739	3,880,291	659,448	117,365,890	36,583,818	80,782,072
CARTER CHEROKEE	14,033,808 0	13,996,612 0	37,196 0	<u>18,771,961</u> 0	14,870,358 0	3,901,603 0
CHOCTAW	0	0	0	0	0	0
CIMARRON	453,865	442,866	10,999	15,668,024	3,124,246	12,543,778
CLEVELAND	2,815,377	2,809,661	5,716	8,117,919	6,784,679	1,333,240
COAL	219,542	219,377	165	6,431,836	165,588	6,266,248
COMANCHE	446,144	433,753	12,391 784	8,168,093	216,748	7,951,345
COTTON CRAIG	439,241 10,688	438,457 10,688	0	597,573 46,250	153,252 0	444,321 46,250
CREEK	7,043,415	7,044,141	(726)	9,534,421	5,886,867	3,647,554
CUSTER	1,879,792	392,204	1,487,588	91,369,856	1,934,323	89,435,533
DELAWARE	0	0	0	0	0	0
DEWEY	3,418,618	2,608,992	809,626	63,257,480	14,011,293	49,246,187
ELLIS	1,112,310	814,024	298,286	25,288,669	1,952,913	23,335,756
GARFIELD GARVIN	3,955,517 6,849,482	3,746,980 6,690,558	208,537 158,924	33,912,984 26,891,756	38,450,500 19,342,875	(4,537,516) 7,548,881
GRADY	7,534,138	6,215,660	1,318,478	97,167,640	10,579,906	86,587,734
GRANT	2,080,308	2,065,426	14,882	8,902,633	5,125,390	3,777,243
GREER	15,615	15,464	151	262,294	1,442	260,852
HARMON	142,799	142,799	0	0	0	0
HARPER	525,818	390,844	134,974	49,994,337	1,562,816	48,431,521
HASKELL HUGHES	0 1,369,526	0 1,365,721	0 3,805	29,225,128 23,016,770	250,038 1,123,618	28,975,090 21,893,152
JACKSON	70,611	70,611	3,003	23,010,770	1,123,010	21,033,132
JEFFERSON	2,300,440	2,300,440	0	236,544	236,544	0
JOHNSTON	1,323	1,323	0	9,295	0	9,295
KAY	1,486,129	1,484,729	1,400	4,689,598	1,621,259	3,068,339
KINGFISHER	6,368,866	6,033,061	335,805	70,499,509	46,889,587	23,609,922
KIOWA LATIMER	84,733 0	<u>84,733</u> 0	0	35,470 39,543,219	0 404,188	35,470 39,139,031
LEFLORE	0	0	0	16,997,448	2,851	16,994,597
LINCOLN	1,914,678	1,886,941	27,737	10,993,709	3,688,795	7,304,914
LOGAN	2,681,634	2,597,766	83,868	25,556,439	19,357,589	6,198,850
LOVE	2,172,536	2,149,047	23,489	6,074,021	2,496,406	3,577,615
MCCLAIN MCCURTAIN	3,765,342 173	3,703,204 173	62,138 0	<u>19,899,954</u> 0	13,915,706 0	5,984,248
MCINTOSH	2,126	1,774	352	19,149,424	89,164	19,060,260
MAJOR	4,562,951	3,895,393	667,558	78,376,311	40,868,723	37,507,588
MARSHALL	436,218	402,527	33,691	6,698,742	2,269,989	4,428,753
MAYES	52,865	52,865	0	0	0	0
MURRAY	1,764,730	1,764,730	0	554,284	432,045	122,239
MUSKOGEE NOBLE	458,853 3,838,701	458,340 3,817,377	513 21.324	1,567,163 9,584,758	163,502 7.544,405	1,403,661 2.040.353
NOWATA	581,455	580,563	892	944,438	115,339	829,099
OKFUSKEE	1,015,006	1,003,739	11,267	8,914,771	1,188,542	7,726,229
OKLAHOMA	3,172,442	3,124,913	47,529	18,990,147	13,163,313	5,826,834
OKMULGEE	1,493,795	1,491,506	2,289	8,417,274	1,228,271	7,189,003
OSAGE	9,818,201	9,815,997	2,204	10,010,004	4,754,578	5,255,426
OTTAWA PAWNEE	0 1,755,194	0 1,751,163	0 4,031	0 2,566,098	0 1,865,359	0 700,739
PAVINEE	2,341,705	2,340,449	1,256	6,058,205	3,784,438	2,273,767
PITTSBURG	397	397	0	51,560,054	185	51,559,869
PONTOTOC	5,216,676	5,208,063	8,613	2,243,297	1,490,361	752,936
POTTAWATOMIE	4,842,869	4,842,391	478	6,119,805	5,688,351	431,454
PUSHMATAHA ROGER MILLS	1,477 1,105,133	1,477 227,178	0 877,955	0 122,691,579	0 476,232	0 122,215,347
ROGER MILLS	206,045	205,958	87	365,190	34,584	330,606
SEMINOLE	4,555,105	4,553,965	1,140	3,204,398	2,623,263	581,135
SEQUOYAH	1,472	1,472	0	2,148,175	0	2,148,175
STEPHENS	12,890,600	12,787,263	103,337	45,501,590	30,123,489	15,378,101
TEXAS TILLMAN	4,606,101	4,491,896	114,205	84,057,187	3,786,551	80,270,636
LILL MAN	212,320 1,109,293	212,320 1,108,154	0 1,139	0 1,419,538	0 176,862	0 1,242,676
			6,078	1,203,601	148,265	1,055,336
TULSA		151.5/1			2,601,947	743,676
	157,649 917,131	151,571 916,967	164	3,345,623	2,001,947	
TULSA WAGONER	157,649 917,131 557,641	916,967 183,952	373,689	49,993,706	468,397	49,525,309
TULSA WAGONER WASHINGTON WASHITA WOODS	157,649 917,131 557,641 445,118	916,967 183,952 333,930	373,689 111,188	49,993,706 25,755,774	468,397 4,359,679	49,525,309 21,396,095
TULSA WAGONER WASHINGTON WASHITA	157,649 917,131 557,641	916,967 183,952	373,689	49,993,706	468,397	49,525,309
TULSA WAGONER WASHINGTON WASHITA WOODS WOODWARD	157,649 917,131 557,641 445,118 491,826	916,967 183,952 333,930 316,511	373,689 111,188 175,315	49,993,706 25,755,774 29,695,705	468,397 4,359,679 1,904,940	49,525,309 21,396,095 27,790,765
TULSA WAGONER WASHINGTON WASHITA WOODS WOODWARD TOTAL FOR YEAR	157,649 917,131 557,641 445,118 491,826 158,664,705	916,967 183,952 333,930 316,511 148,386,570	373,689 111,188 175,315 10,278,135	49,993,706 25,755,774 29,695,705 1,740,508,236	468,397 4,359,679 1,904,940 407,674,390	49,525,309 21,396,095 27,790,765 1,332,833,846
TULSA WAGONER WASHINGTON WASHITA WOODS WOODWARD	157,649 917,131 557,641 445,118 491,826	916,967 183,952 333,930 316,511	373,689 111,188 175,315	49,993,706 25,755,774 29,695,705	468,397 4,359,679 1,904,940	49,525,309 21,396,095 27,790,765
TULSA WAGONER WASHINGTON WASHINGTON WOODS WOODWARD TOTAL FOR YEAR DAILY AVERAGE AVERAGE PRICE FOR YEAR TOTAL FOR 1 YEAR AGO	157,649 917,131 557,641 445,118 491,826 158,664,705 434,698 \$29,84 158,227,252	916,967 183,952 333,930 316,511 148,386,570 406,539 \$29,84 147,923,464	373,689 111,188 175,315 10,278,135 28,159 \$29,84 10,303,788	49,993,706 25,755,774 29,695,705 1,740,508,236 4,768,516 \$1.77 1,936,725,004	468,397 4,359,679 1,904,940 407,674,390 1,116,916 \$2.80 447,086,793	49,525,309 21,396,095 27,790,765 1,332,833,846 3,651,600 \$1.46 1,489,638,211
TULSA WAGONER WASHINGTON WASHITA WOODS WOODWARD TOTAL FOR YEAR DAILY AVERAGE AVERAGE PRICE FOR YEAR	157,649 917,131 557,641 445,118 491,826 158,664,705 434,698 \$29,84 158,227,252 433,499	916,967 183,952 333,930 316,511 148,386,570 406,539 \$29.84	373,689 111,188 175,315 10,278,135 28,159 \$29.84	49,993,706 25,755,774 29,695,705 1,740,508,236 4,768,516 \$1.77	468,397 4,359,679 1,904,940 407,674,390 1,116,916 \$2.80	49,525,309 21,396,095 27,790,765 1,332,833,846 3,651,600 \$1.46

# Oklahoma Corporation Commission Oil and Gas Conservation Division Technical Services Department **1982** Annual Liquids and Gas Runs in Barrels and MCF

County	Total Liquids (1+2)	Crude Oil Product Code 1	Condensate Oil Product Code 2	Total Gas (4+5)	Casinghead Gas Product Code 4	Natural Gas Product Code 5
ADAIR	1,297	1,297	0	41,602	253	41,349
ALFALFA	1,370,609	1,312,047	58,562	17,870,552	8876880	8,993,672
ATOKA BEAVER	33,583 2,621,656	33,046 2,327,418	537 294,238	129,887 80,916,672	110,571 4,782,573	19,316 76,134,099
BECKHAM	442,415	69,122	373,293	56,318,905	4,782,573	55,028,338
BLAINE	1,656,213	800,044	856,169	81,026,665	7,818,277	73,208,388
BRYAN	108,776	106,639	2,137	3,245,251	154,294	3,090,957
CADDO	3,625,678	3,378,576	247,102	78,711,780	5,072,059	73,639,721
CANADIAN CARTER	4,378,582 15,232,136	3,584,876 15,192,378	793,706 39,758	140,378,126 18,224,417	48,988,955 15,055,034	91,389,171 3,169,383
CHEROKEE	15,232,130	15,192,578	0	10,224,417	15,055,034	3,109,383
CHOCTAW	126	126	0	83	0	83
CIMARRON	411,019	397,165	13,854	17,772,832	1,014,544	16,758,288
CLEVELAND	3,461,431	3,448,136	13,295	9,017,065	7,291,302	1,725,763
COAL COMANCHE	222,139 278,096	220,999 263,507	1,140 14,589	6,456,441 5,605,553	188,760 261,839	6,267,681 5,343,714
COMANCHE	451,359	450,766	593	658,523	102,152	556,371
CRAIG	8,919	8,919	0	58,636	0	58,636
CREEK	6,688,857	6,681,169	7,688	8,160,357	4,521,086	3,639,271
CUSTER	1,880,503	366,110	1,514,393	88,519,534	3,431,839	85,087,695
DELAWARE	0	0	0	37,033	0	37,033
DEWEY ELLIS	3,510,153 757,029	2,751,931 496,059	758,222 260,970	75,739,400 29,161,799	11,551,461 1,664,546	64,187,939 27,497,253
GARFIELD	4,645,497	4,402,175	243,322	94,613,132	70,408,590	24,204,542
GARVIN	6,985,476	6,843,040	142,436	32,227,057	19,240,226	12,986,831
GRADY	7,201,209	5,992,971	1,208,238	106,760,320	8,959,877	97,800,443
GRANT	1,383,836	1,373,207	10,629	9,026,020	4,297,185	4,728,835
GREER	7,971	7,669	302	515,374	3,551	511,823
HARMON	107,507 630,474	107,507 452,803	0 177.671	0 61,194,729	0 1,531,884	0 59,662,845
HARPER HASKELL	3,025	452,803	0	32,204,448	515,204	31.689.244
HUGHES	1,189,627	1,186,239	3,388	11,171,273	1,244,627	9,926,646
JACKSON	68,257	68,257	0	0	0	0
JEFFERSON	674,080	674,065	15	121,577	120,257	1,320
JOHNSTON	10,539	10,408	131	13,009	0	13,009
KAY	1,522,623	1,521,697	926	6,857,557	932,945	5,924,612
KINGFISHER KIOWA	7,914,132 88,310	7,576,278 87,084	337,854 1,226	84,058,267 (86,116)	53,869,862 93	30,188,405 (86,209)
LATIMER	00,010	07,004	0	44,356,065	773,920	43,582,145
LEFLORE	130	130	0	21,690,311	6,014	21,684,297
LINCOLN	1,934,168	1,903,344	30,824	10,813,484	3,563,239	7,250,245
LOGAN	2,905,720	2,790,722	114,998	23,871,963	17,393,167	6,478,796
LOVE MCCLAIN	2,488,215 3,536,467	2,442,591 3,469,599	45,624 66,868	6,239,286 18,203,678	2,372,726 11,995,148	3,866,560 6,208,530
MCCURTAIN	14,290	14,290	00,008	6,114	0	6,114
MCINTOSH	2,576	2,043	533	1,847,398	12,782	1,834,616
MAJOR	5,390,361	4,746,702	643,659	88,981,061	43,693,756	45,287,305
MARSHALL	119,041	106,931	12,110	2,277,231	621,325	1,655,906
MAYES	120,693	120,693	0	0	0	0
MURRAY MUSKOGEE	1,875,060 426,713	1,875,060 426,494	0 219	387,321 836,792	309,619 81,302	77,702 755,490
NOBLE	3.236.244	3,211,562	24,682	9,016,044	6,496,568	2,519,476
NOWATA	613,639	613,608	31	1,014,451	31,603	982,848
OKFUSKEE	1,145,964	1,126,850	19,114	7,933,528	1,651,221	6,282,307
OKLAHOMA	2,607,510	2,597,968	9,542	13,813,935	9,088,704	4,725,231
OKMULGEE	1,439,418	1,437,042	2,376	8,582,185	1,452,885	7,129,300
OSAGE OTTAWA	8,050,833 0	8,046,977 0	3,856 0	9,723,227 1,150	3,899,337 0	5,823,890 1,150
PAWNEE	1,340,813	1,336,406	4,407	2,425,168	1,187,731	1,237,437
PAYNE	2,630,720	2,627,552	3,168	5,743,561	3,962,916	1,780,645
PITTSBURG	7,850	7,535	315	52,737,716	0	52,737,716
PONTOTOC	5,548,177	5,548,102	75	1,235,678	819,586	416,092
POTTAWATOMIE	4,817,942	4,814,880	3,062	4,255,182	3,769,397	485,785
PUSHMATAHA ROGER MILLS	1,597 1,044,138	1,597 101,978	0 942,160	2,000 128,652,238	0 454.883	2,000 128,197,355
ROGERS	252,267	251,850	<u>942,100</u> 417	616,152	52.112	564,040
SEMINOLE	4,636,709	4,633,285	3,424	3,555,799	1,822,629	1,733,170
SEQUOYAH	500,438	500,242	196	2,659,491	0	2,659,491
STEPHENS	13,171,915	13,085,764	86,151	52,964,226	35,465,506	17,498,720
TEXAS		4,455,587	111,726 0	106,406,105	4,323,397	102,082,708
<b>THILLS</b>	4,567,313			55,162	0	55,162
TILLMAN TULSA	256,576	256,576			164 504	1 808 172
TULSA	256,576 1,097,864	256,576 1,097,467	397	1,972,677	164,504 50,323	1,808,173 760,180
	256,576	256,576			164,504 50,323 959,889	1,808,173 760,180 967,496
TULSA WAGONER WASHINGTON WASHITA	256,576 1,097,864 113,898 1,084,228 507,169	256,576 1,097,467 112,499 1,058,699 56,106	397 1,399 25,529 451,063	1,972,677 810,503 1,927,385 83,246,172	50,323 959,889 526,707	760,180 967,496 82,719,465
TULSA WAGONER WASHINGTON WASHITA WOODS	256,576 1,097,864 113,898 1,084,228 507,169 501,475	256,576 1,097,467 112,499 1,058,699 56,106 380,066	397 1,399 25,529 451,063 121,409	1,972,677 810,503 1,927,385 83,246,172 29,023,241	50,323 959,889 526,707 5,021,621	760,180 967,496 82,719,465 24,001,620
TULSA WAGONER WASHINGTON WASHITA	256,576 1,097,864 113,898 1,084,228 507,169	256,576 1,097,467 112,499 1,058,699 56,106	397 1,399 25,529 451,063	1,972,677 810,503 1,927,385 83,246,172	50,323 959,889 526,707	760,180 967,496 82,719,465
TULSA WAGONER WASHINGTON WASHITA WOODS WOODWARD	256,576 1,097,864 113,898 1,084,228 507,169 501,475 665,982	256,576 1,097,467 112,499 1,058,699 56,106 380,066 467,912	397 1,399 25,529 451,063 121,409 198,070	1,972,677 810,503 1,927,385 83,246,172 29,023,241 32,113,564	50,323 959,889 526,707 5,021,621 1,760,983	760,180 967,496 82,719,465 24,001,620 30,352,581
TULSA WAGONER WASHINGTON WASHITA WOODS WOODWARD TOTAL FOR YEAR	256,576 1,097,864 113,898 1,084,228 507,169 501,475 665,982 158,227,252	256,576 1,097,467 112,499 1,058,699 56,106 380,066 467,912 147,923,464	397 1,399 25,529 451,063 121,409 198,070 10,303,788	1,972,677 810,503 1,927,385 83,246,172 29,023,241 32,113,564 1,936,725,004	50,323 959,889 526,707 5,021,621 1,760,983 447,086,793	760,180 967,496 82,719,465 24,001,620 30,352,581 1,489,638,211
TULSA WAGONER WASHINGTON WASHITA WOODS WOODWARD TOTAL FOR YEAR DAILY AVERAGE	256,576 1,097,864 113,898 1,084,228 507,169 501,475 665,982 158,227,252 433,499	256,576 1,097,467 112,499 1,058,699 56,106 380,066 467,912 147,923,464 405,270	397 1,399 25,529 451,063 121,409 198,070 10,303,788 28,230	1,972,677 810,503 1,927,385 83,246,172 29,023,241 32,113,564 1,936,725,004 5,306,096	50,323 959,889 526,707 5,021,621 1,760,983 447,086,793 1,224,895	760,180 967,496 82,719,465 24,001,620 30,352,581 1,489,638,211 4,081,201
TULSA WAGONER WASHINGTON WASHITA WOODS WOODWARD TOTAL FOR YEAR	256,576 1,097,864 113,898 1,084,228 507,169 501,475 665,982 158,227,252	256,576 1,097,467 112,499 1,058,699 56,106 380,066 467,912 147,923,464	397 1,399 25,529 451,063 121,409 198,070 10,303,788	1,972,677 810,503 1,927,385 83,246,172 29,023,241 32,113,564 1,936,725,004	50,323 959,889 526,707 5,021,621 1,760,983 447,086,793	760,180 967,496 82,719,465 24,001,620 30,352,581 1,489,638,211
TULSA WAGONER WASHINGTON WASHITA WOODS WOODWARD TOTAL FOR YEAR DAILY AVERAGE AVERAGE PRICE FOR YEAR	256,576 1,097,864 113,898 1,084,228 507,169 501,475 665,982 158,227,252 433,499 \$32,74 153,140,972 419,564	256,576 1,097,467 112,499 1,058,699 56,106 380,066 467,912 147,923,464 405,270 \$32.74	397 1,399 25,529 451,063 121,409 198,070 10,303,788 28,230 \$32.74	1,972,677 810,503 1,927,385 83,246,172 29,023,241 32,113,564 1,936,725,004 5,306,096 \$2.73	50,323 959,889 526,707 5,021,621 1,760,983 447,086,793 1,224,895 \$2.73	760,180 967,496 82,719,465 24,001,620 30,352,581 1,489,638,211 4,081,201 \$2.73

# Oklahoma Corporation Commission Oil and Gas Conservation Division Technical Services Department **1981** Annual Liquids and Gas Runs in Barrels and MCF

County	Total Liquids (1+2)	Crude Oil Product Code 1	Condensate Oil Product Code 2	Total Gas (4+5)	Casinghead Gas Product Code 4	Natural Gas Product Code 5
ADAIR	2,847	2,847	0	795,427	790,907	4,520
ALFALFA	1,295,638	1,243,010	52,628	19,442,783	9280475	10,162,308
ATOKA	3,334	3,334	0	16,412	0	16,412
BEAVER	2,818,633	2,514,539	304,094	83,986,682	3,927,356	80,059,326
BECKHAM BLAINE	337,083 1,803,188	85,024 887,895	252,059 915,293	74,300,183 83,629,208	2,368,420 7,275,716	71,931,763 76,353,492
BRYAN	128,648	118,574	10,074	4,561,798	1,490,708	3,071,090
CADDO	3,620,356	3,384,530	235,826	57,514,103	5,368,904	52,145,199
CANADIAN	4,548,454	3,554,585	993,869	147,064,862	48,567,681	98,497,181
CARTER	15,236,435	15,180,798	55,637	19,110,462	15,930,170	3,180,292
CHEROKEE	52	52	0	0	0	0
CHOCTAW CIMARRON	0 360,578	0 345,667	0 14,911	0 21,254,731	0 1,750,628	0 19,504,103
CLEVELAND	3,181,743	3,153,709	28,034	6,628,591	4,866,501	1,762,090
COAL	241,094	231,564	9,530	8,922,978	196,355	8,726,623
COMANCHE	233,120	218,145	14,975	4,489,703	296,047	4,193,656
COTTON	457,760	457,760	0	101,690	27,662	74,028
CRAIG	7,928	7,928	0	63,567	0	63,567
CREEK	6,309,660	6,308,118	1,542	5,991,947	3,216,866	2,775,081
CUSTER	1,608,417 1,505	272,647 1,505	1,335,770	64,851,954 0	2,829,992	62,021,962 0
DELAWARE DEWEY	3,012,149	2,128,046	0 884,103	88,730,857	10,905,196	77,825,661
ELLIS	764,653	529,002	235,651	32,322,687	1,972,626	30,350,061
GARFIELD	4,601,797	4,333,335	268,462	70,562,332	43,770,838	26,791,494
GARVIN	7,337,639	7,169,182	168,457	27,047,880	18,799,727	8,248,153
GRADY	7,278,297	6,029,031	1,249,266	112,627,846	8,904,323	103,723,523
GRANT	818,255	806,151	12,104	6,798,742	2,678,602	4,120,140
GREER	19,848	17,623	2,225	2,947,423	3,353	2,944,070
HARMON HARPER	60,639	60,639	0	0	0	0
HARPER	665,203 2,704	460,843 2,704	204,360 0	68,566,191 36,394,933	1,422,987	67,143,204 36,394,933
HUGHES	1,078,218	1,075,208	3,010	12,491,839	854,609	11,637,230
JACKSON	71,512	71,512	0,010	16,533	0	16,533
JEFFERSON	409,179	409,052	127	71,505	54,187	17,318
JOHNSTON	3,256	3,256	0	22,476	312	22,164
KAY	1,466,379	1,456,778	9,601	19,987,967	781,658	19,206,309
KINGFISHER	7,525,622	7,212,516	313,106	84,355,901	52,916,913	31,438,988
KIOWA LATIMER	49,150 2,856	49,150 2,856	0	160,140 46,829,610	2,705 587,390	157,435 46,242,220
LEFLORE	2,650	2,650	0	27,018,914	288	27,018,626
LINCOLN	1,914,491	1,903,385	11,106	10,269,985	4,535,424	5,734,561
LOGAN	1,844,836	1,836,316	8,520	4,478,703	2,147,581	2,331,122
LOVE	1,747,745	1,661,610	86,135	5,481,532	1,257,453	4,224,079
MCCLAIN	3,021,105	2,966,249	54,856	18,083,837	11,095,239	6,988,598
MCCURTAIN	19,675	18,966	709	0	0	0
MCINTOSH MAJOR	19,796 5,247,120	18,948 4,528,249	848 718,871	2,635,693 93,598,458	41,623,895	2,635,693 51,974,563
MASON	525,767	451,311	74,456	12,173,976	2,535,297	9,638,679
MAYES	117,372	117,372	0	0	0	0
MURRAY	1,905,655	1,905,655	0	321,078	314,098	6,980
MUSKOGEE	376,884	376,197	687	1,274,393	514,348	760,045
NOBLE	2,788,153	2,728,908	59,245	7,246,643	5,170,453	2,076,190
NOWATA	609,084 982,729	609,084 974,310	0 8,419	847,308 6,114,667	16 917,563	847,292 5,197,104
OKFUSKEE OKLAHOMA	2,048,776	2,043,954	4,822	9,425,825	6,949,474	2,476,351
OKEAHOMA	1,379,556	1.378.211	1,345	7,641,951	1,179,401	6,462,550
OSAGE	9,975,631	9,943,372	32,259	10,377,488	4,363,759	6,013,729
OTTAWA	161	161	0	0	0	0
PAWNEE	1,336,670	1,306,948	29,722	8,084,228	7,318,202	766,026
PAYNE	2,536,136	2,524,768	11,368	4,903,288	3,362,835	1,540,453
PITTSBURG	6,539	6,539	0	57,665,589	0	57,665,589
PONTOTOC POTTAWATOMIE	5,560,819 3,500,248	5,559,739 3,476,781	1,080 23,467	1,387,570 2,501,976	814,724 1,759,811	572,846 742,165
PUSHMATAHA	3,500,248	3,470,781	23,407	2,501,976	1,759,611	142,165
ROGER MILLS	678,677	129,788	548,889	132,685,206	1,607,366	131,077,840
ROGERS	239,717	239,717	0	1,912,375	165,744	1,746,631
SEMINOLE	4,371,989	4,359,880	12,109	2,618,419	1,627,739	990,680
SEQUOYAH	3,472	2,435	1,037	3,411,790	10,015	3,401,775
STEPHENS	14,300,980 4,951,484	14,238,573	62,407	54,209,204 190,401,986	38,299,274	15,909,930
TEXAS		4,821,733 293,957	129,751 281	190,401,986	4,285,173	186,116,813 12,001
ΤΗ Ι ΜΔΝΙ	294 238			1,214,670	116,625	1,098,045
TILLMAN TULSA	294,238 917.389		3.268			
	294,238 917,389 87,607	914,121 87,607	3,268 0	7,412	12	7,400
TULSA	917,389	914,121	,			7,400 5,650,437
TULSA WAGONER WASHINGTON WASHITA	917,389 87,607 1,039,031 272,260	914,121 87,607 1,025,765 80,852	0 13,266 191,408	7,412 5,916,373 41,235,273	12 265,936 698,325	5,650,437 40,536,948
TULSA WAGONER WASHINGTON WASHITA WOODS	917,389 87,607 1,039,031 272,260 529,751	914,121 87,607 1,025,765 80,852 391,369	0 13,266 191,408 138,382	7,412 5,916,373 41,235,273 36,620,042	12 265,936 698,325 5,441,829	5,650,437 40,536,948 31,178,213
TULSA WAGONER WASHINGTON WASHITA	917,389 87,607 1,039,031 272,260	914,121 87,607 1,025,765 80,852	0 13,266 191,408	7,412 5,916,373 41,235,273	12 265,936 698,325	5,650,437 40,536,948
TULSA WAGONER WASHINGTON WASHITA WOODS WOODWARD	917,389 87,607 1,039,031 272,260 529,751 625,600	914,121 87,607 1,025,765 80,852 391,369 432,798	0 13,266 191,408 138,382 192,802	7,412 5,916,373 41,235,273 36,620,042 35,412,048	12 265,936 698,325 5,441,829 1,287,055	5,650,437 40,536,948 31,178,213 34,124,993
TULSA WAGONER WASHINGTON WASHINGTON WOODS WOODWARD TOTAL FOR YEAR	917,389 87,607 1,039,031 272,260 529,751 625,600 153,140,972	914,121 87,607 1,025,765 80,852 391,369 432,798 143,144,743	0 13,266 191,408 138,382 192,802 9,996,229	7,412 5,916,373 41,235,273 36,620,042 35,412,048 2,009,851,844	12 265,936 698,325 5,441,829 1,287,055 401,504,768	5,650,437 40,536,948 31,178,213 34,124,993 1,608,347,076
TULSA WAGONER WASHINGTON WASHITA WOODS WOODWARD TOTAL FOR YEAR DAILY AVERAGE	917,389 87,607 1,039,031 272,260 529,751 625,600 153,140,972 419,564	914,121 87,607 1,025,765 80,852 391,369 432,798 143,144,743 392,177	0 13,266 191,408 138,382 192,802 9,996,229 27,387	7,412 5,916,373 41,235,273 36,620,042 35,412,048 2,009,851,844 5,506,443	12 265,936 698,325 5,441,829 1,287,055 401,504,768 1,100,013	5,650,437 40,536,948 31,178,213 34,124,993 1,608,347,076 4,406,430
TULSA WAGONER WASHINGTON WASHINGTON WOODS WOODWARD TOTAL FOR YEAR	917,389 87,607 1,039,031 272,260 529,751 625,600 153,140,972 419,564 \$35.18	914,121 87,607 1,025,765 80,852 391,369 432,798 143,144,743	0 13,266 191,408 138,382 192,802 9,996,229	7,412 5,916,373 41,235,273 36,620,042 35,412,048 2,009,851,844	12 265,936 698,325 5,441,829 1,287,055 401,504,768	5,650,437 40,536,948 31,178,213 34,124,993 1,608,347,076
TULSA WAGONER WASHINGTON WASHINGTON WOODS WOODWARD TOTAL FOR YEAR DAILY AVERAGE AVERAGE PRICE FOR YEAR	917,389 87,607 1,039,031 272,260 529,751 625,600 153,140,972 419,564 \$35,18	914,121 87,607 1,025,765 80,852 391,369 432,798 143,144,743 392,177 \$35.18	0 13,266 191,408 138,382 192,802 9,996,229 27,387 \$35.18	7,412 5,916,373 41,235,273 36,620,042 35,412,048 2,009,851,844 5,506,443 \$1.87	12 265,936 698,325 5,441,829 1,287,055 401,504,768 1,100,013 \$1.87	5,650,437 40,536,948 31,178,213 34,124,993 1,608,347,076 4,406,430 \$1.87

# Oklahoma Corporation Commission Oil and Gas Conservation Division Technical Services Department **1980** Annual Liquids and Gas Runs in Barrels and MCF

County	Total Liquids (1+2)	Crude Oil Product Code 1	Condensate Oil Product Code 2	Total Gas (4+5)	Casinghead Gas Product Code 4	Natural Gas Product Code 5
ADAIR	0	0	0	0	0	0
ALFALFA	1,118,270	1,075,161	43,109	19,110,825	9742013	9,368,812
ATOKA	359	359	0	0	0	0
BEAVER BECKHAM	2,819,890 179,327	2,430,930 87,098	<u>388,960</u> 92,229	96,024,053 58,273,927	5,529,831 3,653,990	90,494,222 54,619,937
BLAINE	1,624,884	869,363	755,521	89,831,015	3,233,795	86,597,220
BRYAN	149,055	139,687	9,368	5,598,318	1,931,835	3,666,483
CADDO	3,951,629	3,804,239	147,390	53,416,239	4,154,636	49,261,603
CANADIAN	4,860,924	4,103,009	757,915	141,398,188	36,471,468	104,926,720
CARTER	16,031,513	15,964,040	67,473	19,939,109	15,482,928	4,456,181
CHEROKEE	0	0	0	0	0	0
CHOCTAW	0 407,491	0	0	0	0 5,336,450	0
CIMARRON CLEVELAND	2,332,793	395,996 2,312,463	11,495 20,330	28,009,931 4,274,822	2,514,609	22,673,481 1,760,213
COAL	2,552,795	2,312,403	733	12,991,439	216,925	12,774,514
COMANCHE	203,056	188,901	14,155	4,193,783	111,398	4,082,385
COTTON	415,806	415,806	0	161,701	3,500	158,201
CRAIG	8,508	8,508	0	137,157	0	137,157
CREEK	5,888,598	5,887,798	800	4,665,042	2,231,074	2,433,968
CUSTER	1,705,420	510,352	1,195,068	39,171,775	1,319,497	37,852,278
DELAWARE DEWEY	0 2,068,645	0 1,390,727	0 677,918	0 84,600,942	0 9,808,132	0 74,792,810
ELLIS	2,008,045	509,876	157,621	29,353,564	878,990	28,474,574
GARFIELD	3,881,103	3,592,057	289,046	74,140,592	45,407,912	28,732,680
GARVIN	8,385,805	8,322,557	63,248	27,215,914	18,065,220	9,150,694
GRADY	7,733,064	6,461,910	1,271,154	122,617,960	9,209,781	113,408,179
GRANT	725,946	719,365	6,581	6,274,417	2,564,721	3,709,696
GREER	7,600	7,600	0	1,007,657	0	1,007,657
HARMON	7,558	7,558	0	0	0	0
HARPER	206,081 0	131,068 0	75,013 0	22,349,847 37,751,147	324,667	22,025,180
HASKELL HUGHES	779,483	777,911	1,572	11,184,470	26,521 1,903,513	37,724,626 9,280,957
JACKSON	75,949	75,949	1,372	11,104,470	1,903,513	9,200,957
JEFFERSON	428,849	428,849	0	21,065	18,023	3,042
JOHNSTON	4,262	4,262	0	19,555	0	19,555
KAY	1,500,134	1,497,599	2,535	4,794,970	2,010,945	2,784,025
KINGFISHER	6,021,564	5,906,602	114,962	73,601,715	50,449,579	23,152,136
KIOWA	49,786	49,786	0	192,645	21,577	171,068
LATIMER LEFLORE	7	7	0	51,285,239 27,769,897	1,908,785 0	49,376,454 27,769,897
LINCOLN	2,041,299	2,031,652	9,647	7,618,013	2,661,568	4,956,445
LOGAN	2,347,134	2,282,618	64,516	22,435,744	15,293,431	7,142,313
LOVE	1,378,361	1,335,102	43,259	5,569,616	1,296,550	4,273,066
MCCLAIN	2,822,916	2,795,482	27,434	17,723,067	11,898,076	5,824,991
MCCURTAIN	619	619	0	135,961	0	135,961
MCINTOSH	4,491	3,814	677	3,247,767	5,100	3,242,667
MAJOR	4,922,572	4,265,585 858,675	656,987	88,981,816	36,171,666	52,810,150
MARSHALL MAYES	900,011 23,423	23,423	41,336 0	8,013,019 0	2,163,982	5,849,037
MURRAY	1,776,504	1,776,348	156	270,518	239,457	31,061
MUSKOGEE	266,299	265,817	482	1,887,437	38,529	1,848,908
NOBLE	2,277,327	2,275,437	1,890	5,448,403	4,363,018	1,085,385
NOWATA	558,017	558,017	0	789,744	0	789,744
OKFUSKEE	795,358	793,478	1,880	5,641,393	1,071,217	4,570,176
OKLAHOMA	2,132,544	2,120,256	12,288	9,831,444	6,458,408	3,373,036
OKMULGEE	1,228,544 10,919,432	1,228,286	258 954	7,873,734	5,037,080	7,198,693
OSAGE	10,919,432	10,918,478	954	10,159,130 0	5,037,080	5,122,050
PAWNEE	1,067,454	1,067,454	0	1,310,829	690,800	620,029
PAYNE	1,993,951	1,992,882	1,069	4,117,176	3,135,811	981,365
PITTSBURG	683	683	0	55,311,773	32,637	55,279,136
PONTOTOC	5,554,874	5,554,874	0	1,246,740	838,723	408,017
POTTAWATOMIE	2,353,406	2,353,009	397	1,449,510	1,059,246	390,264
PUSHMATAHA	0	0	0	9,239	625.024	9,239
ROGER MILLS ROGERS	306,687 185,494	191,944 185,494	<u>114,743</u> 0	102,709,334 4,302,195	635,024 47,924	<u>102,074,310</u> 4.254.271
SEMINOLE	4,222,978	4,220,315	2,663	2,436,806	1,519,275	4,254,271 917,531
SEQUOYAH	1,325	1,125	2,003	4,340,888	1,515,275	4,340,888
STEPHENS	15,913,655	15,846,474	67,181	56,204,379	40,483,881	15,720,498
TEXAS	6,059,977	5,909,412	150,565	160,416,660	4,135,524	156,281,136
TILLMAN	203,276	202,675	601	0	0	0
TULSA	810,785	810,624	161	332,199	26,255	305,944
WAGONER	67,879	67,879	0	15,256	0	15,256
WASHINGTON	771,125	771,125	0	1,673,874	99,792	1,574,082
WASHITA WOODS	143,147 537,003	123,549 444,805	19,598 92,198	12,717,028 38,018,928	575,153 5,278,225	<u>12,141,875</u> 32,740,703
WOODS	655,868	444,805	237,003	33,360,185	5,278,225	32,740,703
WOODWARD	000,000	+10,000	201,000	00,000,100	00-7,000	52,100,031
TOTAL FOR YEAR	149,700,286	141,987,947	7,712,339	1,826,978,725	381,117,796	1,445,860,929
DAILY AVERAGE	409,017	387,945	21,072	4,991,745	1,041,305	3,950,440
AVERAGE PRICE FOR YEAR	\$27.38	\$27.38	\$27.38	\$1.49	\$1.49	\$1.49
		407 000 044	6 224 022	1 0 4 2 2 1 0 6 1 7	344,489,298	1,498,829,319
TOTAL FOR 1 YEAR AGO		137,289,941	6,321,933	1,843,318,617		
TOTAL FOR 1 YEAR AGO DAILY AVERAGE 1 YEAR AGO AVERAGE PRICE 1 YEAR AGO	143,611,874 393,457 \$15.03	137,289,941 376,137 \$15.03	0,321,933 17,320 \$15.03	5,050,188 \$1.11	943,806 \$1.11	4,106,382 \$1.11

# Oklahoma Corporation Commission Oil and Gas Conservation Division Technical Services Department **1979** Annual Liquids and Gas Runs in Barrels and MCF

County	Total Liquids (1+2)	Crude Oil Product Code 1	Condensate Oil Product Code 2	Total Gas (4+5)	Casinghead Gas Product Code 4	Natural Gas Product Code 5
ADAIR	0	0	0	0	0	0
ALFALFA	1,049,493	1,013,280	36,213	16,289,837	9420733	6,869,104
ATOKA BEAVER	229 2,794,523	229 2,516,092	0 278,431	0 105,575,242	0 7,067,195	0 98,508,047
BECKHAM	110,585	88,310	22,275	50,606,649	2,871,493	47,735,156
BLAINE	1,314,353	617,187	697,166	86,253,320	2,215,694	84,037,626
BRYAN CADDO	166,661 4,200,040	157,901 4,129,903	8,760 70,137	5,971,164 44,066,357	865,763 4,042,357	5,105,401 40,024,000
CANADIAN	3,466,758	2,960,441	506,317	104,614,036	18,179,844	86,434,192
CARTER	16,031,513	15,964,040	67,473	19,939,109	15,482,928	4,456,181
CHEROKEE	0	0	0	0	0	0
CHOCTAW CIMARRON	0 448,202	0 440,750	0 7,452	0 22,915,893	0 1,697,137	0 21,218,756
CLEVELAND	1,930,569	1,927,394	3,175	3,409,164	2,174,510	1,234,654
COAL	316,882	315,032	1,850	7,173,708	293,369	6,880,339
COMANCHE COTTON	164,667 389,113	157,429 389,113	7,238	2,061,065 148,983	105,485 2,750	1,955,580 146,233
CRAIG	5,340	5,340	0	128,304	2,730	128,304
CREEK	5,852,740	5,852,034	706	3,705,347	2,277,394	1,427,953
CUSTER	1,606,160	301,815	1,304,345	35,741,242	1,051,793	34,689,449
DELAWARE DEWEY	0 1,770,407	0 1,359,412	0 410,995	0 95,238,869	0 9,645,085	0 85,593,784
ELLIS	683,365	590,834	92,531	34,139,759	1,207,036	32,932,723
GARFIELD	3,591,854	3,254,707	337,147	76,045,410	46,423,758	29,621,652
GARVIN	7,836,512	7,782,554	53,958	24,719,921	16,855,713	7,864,208
GRADY GRANT	7,610,701 693,261	6,542,310 687,397	1,068,391 5,864	106,405,374 6,592,281	11,202,182 2,127,409	95,203,192 4,464,872
GREER	8,097	8,040	57	1,453,938	98,675	1,355,263
HARMON	24	24	0	5,449	0	5,449
HARPER	626,134	513,740	112,394	91,722,797	1,467,047	90,255,750
HASKELL HUGHES	0 693,956	0 693,286	0 670	33,433,322 9,668,035	94,332 661,147	33,338,990 9,006,888
JACKSON	84,426	84,426	0/0	5.573	001,147	5,573
JEFFERSON	422,716	422,716	0	39,201	25,864	13,337
JOHNSTON	3,803	3,803	0	5,444	0	5,444
KAY KINGFISHER	1,387,182 5,495,287	1,386,587 5,415,999	595 79,288	2,952,150 64,975,093	1,055,210 42,823,282	1,896,940 22,151,811
KINGFISHER	43,101	43,101	0	265,503	31,853	233,650
LATIMER	0	0	0	53,165,688	553,380	52,612,308
LEFLORE	0	0	0	26,855,217	0	26,855,217
LINCOLN LOGAN	1,560,354 2,406,721	1,545,749 2,338,361	14,605 68,360	6,192,869 19,325,469	2,471,837 14,387,906	3,721,032 4,937,563
LOVE	951,872	900,656	51,216	7,207,704	1,775,842	5,431,862
MCCLAIN	2,960,222	2,933,816	26,406	18,440,349	11,955,336	6,485,013
MCCURTAIN	0	0	0	17,618	17,618	0
MCINTOSH MAJOR	247 3,886,057	247 3,460,592	0 425,465	3,415,347 87,078,719	(1,911) 27,803,847	3,417,258 59,274,872
MASON	1,084,932	1,080,393	4,539	3,587,330	1,944,477	1,642,853
MAYES	2,107	2,107	0	0	0	0
MURRAY	1,774,335	1,759,899	14,436	266,629	136,966	129,663
MUSKOGEE	195,534 1,903,128	195,534 1,901,793	0 1,335	17,750,295 4,471,756	15,249 3,611,338	17,735,046 860,418
NOBLE	486,307	486,307	0	683,716	0	683,716
OKFUSKEE	789,456	786,116	3,340	5,105,402	792,803	4,312,599
OKLAHOMA	2,154,623	2,137,119	17,504	9,181,876	5,594,531	3,587,345
OKMULGEE OSAGE	1,198,343 10,570,933	1,198,146 10,570,933	197 0	5,759,626 14,268,856	431,391 9,683,805	5,328,235 4,585,051
OTTAWA	0	0	0	0	0,000,000	0
PAWNEE	924,146	924,146	0	892,885	261,978	630,907
PAYNE	1,704,800	1,702,911	1,889	2,878,293 48,393,314	2,326,523	551,770
PITTSBURG PONTOTOC	279 5,254,334	279 5,254,334	0	1,240,824	0 795,188	48,393,314 445,636
POTTAWATOMIE	2,208,277	2,204,595	3,682	1,587,040	1,220,165	366,875
PUSHMATAHA	73	0	73	44,561	0	44,561
ROGER MILLS ROGERS	200,353	163,260	37,093	104,037,936	914,948	103,122,988
SEMINOLE	<u>141,204</u> 4,204,119	141,204 4,201,716	0 2,403	319,837 2,522,711	2,089 1.541.637	317,748 981,074
SEQUOYAH	300	0	300	4,379,308	0	4,379,308
STEPHENS	17,273,954	17,202,345	71,609	57,940,375	43,218,179	14,722,196
TEXAS	5,551,126 472,019	5,391,460 472.019	159,666 0	189,149,721 0	4,898,025	184,251,696 0
TILLMAN TULSA	750,976	750,976	0	189,691	10,279	179,412
WAGONER	56,856	56,856	0	7,515	0	7,515
WASHINGTON	769,882	769,882	0	160,193	33,361	126,832
WASHITA WOODS	75,639 527,463	72,481 449,279	3,158 78,184	11,507,082 41,011,924	1,240,011 4,881,725	10,267,071 36,130,199
WOODS	772,249	609,204	163,045	38,013,402	4,001,725	37,509,665
	143,611,874	137,289,941	6,321,933	1,843,318,617	344,489,298	1,498,829,319
TOTAL FOR YEAR						4 400 000
DAILY AVERAGE	393,457	376,137 \$15.03	17,320 \$15.03	5,050,188 \$1.11	943,806	4,106,382
DAILY AVERAGE AVERAGE PRICE FOR YEAR	393,457 \$15.03	\$15.03	\$15.03	\$1.11	\$1.11	\$1.11
DAILY AVERAGE	393,457					

# Oklahoma Corporation Commission Oil and Gas Conservation Division Technical Services Department **1978** Annual Liquids and Gas Runs in Barrels and MCF

ADAIR ALFALFA ATOKA BEAVER BECKHAM BLAINE BRYAN CADDO CANADIAN	0 1,214,436 188	0 1,173,142	0	0	0	
ATOKA BEAVER BECKHAM BLAINE BRYAN CADDO CANADIAN	188	1 173 1/12			0	0
BEAVER BECKHAM BLAINE BRYAN CADDO CANADIAN			41,294	17,369,085	9850731	7,518,354
BECKHAM BLAINE BRYAN CADDO CANADIAN	2 1 0 0 2 0 1	188 2,951,946	0 228,355	0 103,750,672	0 7,119,470	96,631,202
BLAINE BRYAN CADDO CANADIAN	3,180,301 107,680	2,951,946 87,121	228,355	31,180,933	1,423,792	29,757,141
CADDO CANADIAN	1,331,066	721,564	609,502	80,785,890	2,310,736	78,475,154
CANADIAN	188,629	183,999	4,630	5,147,121	537,449	4,609,672
	4,941,055	4,860,038	81,017	46,976,566	5,130,005	41,846,561
CARTER	2,891,821 16,677,655	2,443,207 16,647,060	448,614 30,595	91,238,527 23,873,380	11,276,118 18,417,922	79,962,409 5,455,458
CHEROKEE	0	00,047	0	23,073,300	0	0
CHOCTAW	0	0	0	0	0	0
CIMARRON	605,242	597,064	8,178	24,755,972	1,959,059	22,796,913
CLEVELAND	1,880,049 238,837	1,879,106 238,707	943 130	3,045,389 7,753,773	1,844,092 350,148	1,201,297 7,403,625
COAL	157.220	156,350	870	1,063,363	184,643	878,720
COTTON	443,506	439,543	3,963	27,755	2,750	25,005
CRAIG	1,817	1,810	7	106,041	0	106,041
CREEK	5,781,119	5,780,139	980	3,109,085	1,956,019	1,153,066
CUSTER DELAWARE	1,876,174 0	441,660 0	1,434,514 0	26,308,272 0	1,020,739 0	25,287,533
DEWEY	2,369,412	2,013,268	356,144	100,233,338	11,797,961	88,435,377
ELLIS	855,657	774,228	81,429	32,587,077	1,703,862	30,883,215
GARFIELD	3,597,118	3,200,392	396,726	69,929,152	41,722,277	28,206,875
GARVIN	8,353,945	8,298,183	55,762	26,581,074	18,027,366	8,553,708
GRADY GRANT	8,332,268 704,504	7,252,789 695,999	1,079,479 8,505	97,647,545 6,736,202	11,878,809 2,310,100	85,768,736 4,426,102
GREER	7,475	7,475	0,505	1,720,778	44,134	1,676,644
HARMON	0	0	0	0	0	0
HARPER	575,435	452,497	122,938	102,190,337	263,688	101,926,649
HASKELL	324 707,829	324 707,178	0	32,265,466 8,501,297	0	32,265,466 7,920,916
HUGHES JACKSON	107,829	104,297	651 0	0,501,297	580,381 0	7,920,916
JEFFERSON	418,766	418,766	0	50,237	36,341	13,896
JOHNSTON	6,238	6,238	0	13,496	0	13,496
KAY	1,385,952	1,384,402	1,550	2,073,530	622,051	1,451,479
KINGFISHER KIOWA	5,751,938 48,855	5,680,449 48,855	71,489 0	66,196,428 257,323	44,297,689 26,048	21,898,739 231,275
LATIMER	40,000	46,655	0	54,503,349	214,314	54,289,035
LEFLORE	0	0	0	27,725,009	0	27,725,009
LINCOLN	1,578,757	1,571,360	7,397	5,304,318	2,367,468	2,936,850
LOGAN	2,525,887	2,491,884	34,003	18,289,819	14,046,580	4,243,239
LOVE	782,985 2,789,478	710,067 2,741,571	72,918 47,907	7,695,630 20,571,767	2,322,774 13,767,930	5,372,856 6,803,837
MCCURTAIN	0	0	0	4,417	4,417	0,000,001
MCINTOSH	105	105	0	3,261,577	0	3,261,577
MAJOR	3,710,418	3,295,317	415,101	87,878,392	29,190,586	58,687,806
MARSHALL MAYES	828,823 185	821,936 185	6,887 0	4,200,550 0	2,172,986	2,027,564
MURRAY	1,989,931	1,958,926	31,005	141.411	126,761	14,650
MUSKOGEE	177,539	177,539	0	345,294	0	345,294
NOBLE	1,580,332	1,569,347	10,985	3,921,841	3,154,756	767,085
NOWATA	533,975	533,975	0 4,626	265,908	0	265,908
OKFUSKEE OKLAHOMA	658,802 2,383,819	654,176 2,364,983	4,626	3,531,738 10,278,960	674,695 6,690,621	2,857,043 3,588,339
OKEAHOMA	1.205.334	1.205.334	0	5,001,994	690,164	4,311,830
OSAGE	11,295,292	11,295,289	3	11,163,031	6,723,852	4,439,179
OTTAWA	0	0	0	0	0	0
PAWNEE	930,877	930,239	638	461,708	166,448	295,260
PAYNE PITTSBURG	1,793,806 175	1,790,648 175	3,158 0	2,755,593 47,542,705	1,925,001 0	830,592
PONTOTOC	5,092,763	5,092,449	314	1,540,035	1,075,827	464,208
POTTAWATOMIE	2,479,463	2,478,049	1,414	1,074,962	884,028	190,934
PUSHMATAHA	0	0	0	85,527	0	85,527
ROGER MILLS	174,444	155,229	19,215	65,567,265 4,574,334	505,574	65,061,691
ROGERS	108,186 4,437,112	108,099 4,435,460	87 1,652	4,574,334 2,156,882	4,604 1,296,050	4,569,730 860,832
SEQUOYAH	0		0	4,795,349	1,230,030	4,795,349
STEPHENS	20,270,945	20,187,436	83,509	68,048,658	51,665,959	16,382,699
TEXAS	6,015,622	5,833,054	182,568	217,271,635	13,255,835	204,015,800
TILLMAN TULSA	96,737 839,473	96,737 839,473	0	0 193,557	0 10.771	182.786
WAGONER	839,473 59,965	839,473 59,965	0	193,557 2,333	10,771	2,333
WASHINGTON	722,425	722,425	0	12,264	802	11,462
WASHITA	22,469	19,304	3,165	10,123,933	233,910	9,890,023
WOODS	577,698	493,994	83,704	40,377,319	5,049,708	35,327,611
WOODWARD	496,004	336,244	159,760	39,124,771	250,495	38,874,276
TOTAL FOR YEAR	150,896,634	144,618,958	6,277,676	1,783,268,939	355,167,296	1,428,101,643
DAILY AVERAGE	413,415	396,216	17,199	4,885,668	973,061	3,912,607
AVERAGE PRICE FOR YEAR	\$10.90	\$10.90	\$10.90	\$0.90	\$0.90	\$0.90
TOTAL FOR 1 YEAR AGO	156,381,884	151,414,069	4,967,815	1,779,140,685	335,091,307	1,444,049,378
DAILY AVERAGE 1 YEAR AGO	428,444 \$9.94	414,833 \$9.94	13,610 \$9.94	4,874,358 \$0.79	918,058 \$0.79	3,956,300 \$0.79

# Oklahoma Corporation Commission Oil and Gas Conservation Division Technical Services Department **1977** Annual Liquids and Gas Runs in Barrels and MCF

County	Total Liquids (1+2)	Crude Oil Product Code 1	Condensate Oil Product Code 2	Total Gas (4+5)	Casinghead Gas Product Code 4	Natural Gas Product Code 5
ADAIR	0	0	0	0	0	0
ALFALFA	1,290,134	1,239,875	50,259	23,014,146	10544539	12,469,607
ΑΤΟΚΑ	1,087	1,087	0	0	0	0
BEAVER BECKHAM	3,533,136 99,721	3,326,167 98,550	206,969 1,171	102,531,480 21,174,274	6,897,364 88,289	95,634,116 21,085,985
BLAINE	1,490,739	98,550	571,962	87,567,113	3,037,127	84,529,986
BRYAN	216,074	214,061	2,013	4,764,077	539,076	4,225,001
CADDO	4,969,679	4,908,128	61,551	50,663,771	3,727,594	46,936,177
CANADIAN	2,163,110	1,915,239	247,871	89,326,109	6,314,891	83,011,218
CARTER	18,050,418	18,017,281	33,137	28,329,636	21,107,627	7,222,009
CHEROKEE	0	0	0	0	0	0
CHOCTAW CIMARRON	0 642,216	0 631,591	0 10,625	0 27,813,752	0 2,256,241	0 25,557,511
CLEVELAND	1,911,504	1,911,192	312	2,779,323	1,516,057	1,263,266
COAL	276,376	276,286	90	5,307,817	379,574	4,928,243
COMANCHE	190,480	189,482	998	1,318,180	243,115	1,075,065
COTTON	499,283	499,283	0	21,850	2,750	19,100
CRAIG	2,803	2,803	0	7,108	0	7,108
CREEK CUSTER	5,801,397 707,323	5,800,451 407,331	946 299,992	3,166,461 21,515,442	2,222,897 767,635	943,564 20,747,807
DELAWARE	01,525	407,331	235,332	21,313,442	101,033	20,747,007
DEWEY	2,675,635	2,281,546	394,089	103,718,819	10,674,203	93,044,616
ELLIS	1,194,260	1,103,283	90,977	34,979,569	1,429,122	33,550,447
GARFIELD	3,941,685	3,591,022	350,663	65,075,858	37,386,425	27,689,433
GARVIN	8,799,944	8,748,992	50,952	26,783,625	18,164,770	8,618,855
GRADY GRANT	8,096,585 981,033	6,886,919 972,182	1,209,666 8,851	100,700,817 5,700,640	10,717,156 2,481,753	89,983,661 3,218,887
GRANT	6,677	6,677	0,001	2,509,842	2,401,755	2,509,842
HARMON	0,077	0,077	0	2,303,042	0	2,000,042
HARPER	471,255	354,942	116,313	92,229,794	118,200	92,111,594
HASKELL	0	0	0	37,542,977	0	37,542,977
HUGHES	675,744	675,744	0	8,130,279	713,267	7,417,012
JACKSON	135,588	135,588	0	0 85.761	0 49.024	0
JEFFERSON JOHNSTON	433,387 6.982	433,387 6,982	0	85,761	49,024	36,737
JOHNSTON KAY	1,541,787	1,540,726	1,061	1,592,309	463,569	1,128,740
KINGFISHER	6,826,683	6,731,510	95,173	72,926,251	48,738,955	24,187,296
KIOWA	48,948	48,948	0	125,594	0	125,594
LATIMER	0	0	0	66,964,526	0	66,964,526
LEFLORE	0	0	0	26,318,809	0	26,318,809
LINCOLN	1,775,348 2,397,254	1,772,533 2,360,353	2,815 36,901	3,801,677 14,905,453	2,112,502 10,312,913	1,689,175 4,592,540
LOGAN	720,691	640,931	79,760	8,190,840	2,018,422	6,172,418
MCCLAIN	2,832,484	2,771,547	60,937	22,301,348	14,495,292	7,806,056
MCCURTAIN	0	0	0	0	0	0
MCINTOSH	112	112	0	3,353,394	8,683	3,344,711
MAJOR	3,555,931	3,196,429	359,502	91,144,053	27,346,329	63,797,724
MARSHALL MAYES	629,267 150	622,686 150	6,581 0	4,820,867	2,235,825	2,585,042
MURRAY	1,736,001	1,723,181	12,820	112,508	112,508	0
MUSKOGEE	200,823	200,823	0	715,492	0	715,492
NOBLE	1,548,054	1,546,345	1,709	4,402,966	3,259,712	1,143,254
NOWATA	408,057	408,057	0	11,779	0	11,779
OKFUSKEE	665,143	651,005	14,138	3,054,288	707,527	2,346,761 3.452,144
OKLAHOMA OKMULGEE	2,772,586 816,273	2,755,480 816,273	17,106	10,029,993 4,110,082	6,577,849 63,261	4,046,821
OSAGE	11,151,429	11,149,618	1,811	9,166,485	4,353,120	4,813,365
OTTAWA	0	0	0	0	0	0
PAWNEE	1,046,081	1,045,908	173	254,495	28,570	225,925
PAYNE	1,825,906	1,825,744	162	2,845,960	2,034,264	811,696
PITTSBURG	291 5 021 744	291	0	48,233,312	9,711	48,223,601
PONTOTOC POTTAWATOMIE	5,031,744 2,131,636	5,031,744 2,130,765	0 871	1,608,488 1,681,602	1,060,301 1,521,413	548,187 160,189
PUSHMATAHA	2,131,030	2,130,705	0	1,001,002	1,521,413	0
ROGER MILLS	187,797	173,700	14,097	45,788,024	353,184	45,434,840
ROGERS	127,898	127,898	0	4,383,547	0	4,383,547
SEMINOLE	5,602,241	5,601,181	1,060	2,248,973	1,568,358	680,615
SEQUOYAH	27,891	27,891	0	3,954,534	0	3,954,534
STEPHENS TEXAS	21,815,596 6,910,063	21,701,001 6,708,757	114,595 201,306	71,287,771 209,049,481	52,799,800 6,693,209	18,487,971 202,356,272
TILLMAN	102,739	102,739	201,300	209,049,461	0,093,209	202,000,272
TULSA	835,308	835,292	16	176,943	3,939	173,004
WAGONER	64,015	64,015	0	0	0	0
WASHINGTON	738,321	738,286	35	4,742	0	4,742
WASHITA	20,797	16,723	4,074	5,801,875	55,030	5,746,845
WOODS WOODWARD	608,676	528,341	80,335	40,648,146	4,561,349	36,086,797
WOODWARD	413,608	262,238	151,370	46,365,558	217,016	46,148,542
TOTAL FOR YEAR	156,381,884	151,414,069	4,967,815	1,779,140,685	335,091,307	1,444,049,378
DAILY AVERAGE	428,444	414,833	13,610	4,874,358	918,058	3,956,300
AVERAGE PRICE FOR YEAR	\$9.94	\$9.94	\$9.94	\$0.79	\$0.79	\$0.79
TOTAL FOR 4 VEAR ACO	161,425,884	157,118,404	4,307,480	1,735,941,159	322,578,638	1,413,362,521
TOTAL FOR 1 YEAR AGO						
DAILY AVERAGE 1 YEAR AGO AVERAGE PRICE 1 YEAR AGO	441,054 \$9.19	429,285 \$9.19	11,769 \$9.19	4,743,009 \$0.50	881,362 \$0.50	3,861,646 \$0.50

# Oklahoma Corporation Commission Oil and Gas Conservation Division Technical Services Department **1976** Annual Liquids and Gas Runs in Barrels and MCF

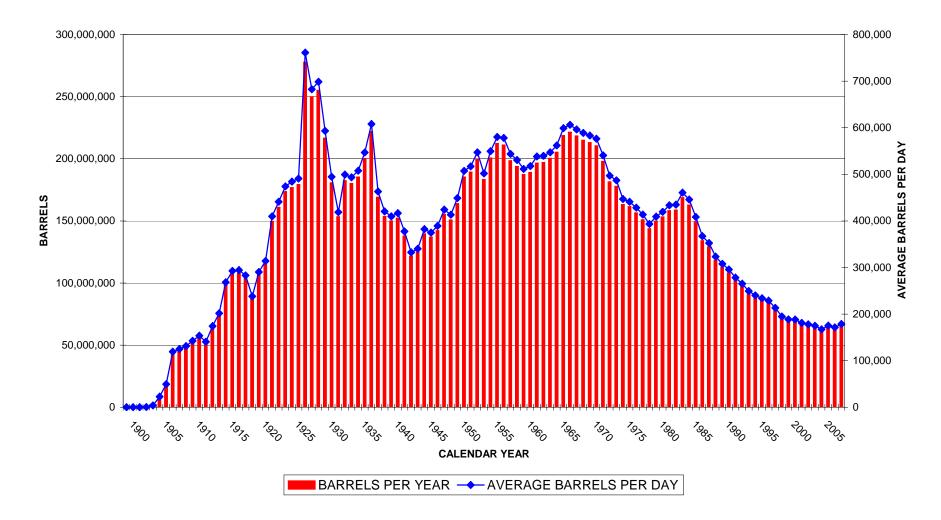
County	Total Liquids (1+2)	Crude Oil Product Code 1	Condensate Oil Product Code 2	Total Gas (4+5)	Casinghead Gas Product Code 4	Natural Gas Product Code 5
ADAIR	0	0	0	0	0	0
ALFALFA	1,511,737	1,454,948	56,789	20,140,281	10434795	9,705,486
ATOKA	3,244	3,244	0	(215,150)	0	(215,150)
BEAVER BECKHAM	3,730,837 67,886	3,542,198 65,751	188,639 2,135	111,055,560 18,020,729	5,377,174 125,405	105,678,386 17,895,324
BLAINE	1,575,342	1,080,962	494,380	86,644,731	3,475,827	83,168,904
BRYAN	207,724	207,468	256	5,118,083	575,608	4,542,475
CADDO	6,076,550	6,021,765	54,785	46,951,450	3,271,208	43,680,242
CANADIAN	1,678,295	1,461,086	217,209	76,683,215	4,640,413	72,042,802
CARTER	20,334,215	20,313,251	20,964	29,631,535	20,709,714	8,921,821
CHEROKEE	0	0	0	0	0	0
CHOCTAW CIMARRON	0 679,120	0 672,431	0 6,689	0 33,127,920	0 1,972,207	0 31.155.713
CIMARRON	2,076,513	2,075,496	1,017	3,231,924	2,023,032	1,208,892
COAL	315,776	315,198	578	4,328,857	690,208	3,638,649
COMANCHE	160,168	159,153	1,015	1,569,461	77,389	1,492,072
COTTON	496,466	496,466	0	10,930	3,000	7,930
CRAIG	3,853	3,853	0	13,905	0	13,905
CREEK	5,861,320	5,860,029	1,291	3,423,206	2,380,874	1,042,332
CUSTER	242,545	182,540	60,005	20,045,786	736,465	19,309,321
DELAWARE DEWEY	0 2,617,735	0 2,233,064	0 384,671	093,408,456	0 10,596,205	82,812,251
ELLIS	753,211	666,340	86.871	38,068,167	685,894	37,382,273
GARFIELD	3,930,329	3,703,988	226.341	54,846,457	29.744.849	25,101,608
GARVIN	10,421,091	10,381,908	39,183	25,982,073	18,959,195	7,022,878
GRADY	6,800,023	5,806,366	993,657	83,660,291	11,197,254	72,463,037
GRANT	774,035	766,140	7,895	4,800,485	2,101,194	2,699,291
GREER	7,873	7,873	0	1,228,244	0	1,228,244
HARMON	0	0	0	0	0	0
HARPER HASKELL	460,175 0	343,955 0	116,220 0	96,531,421 40,140,658	48,693 0	96,482,728 40,140,658
HASKELL	695,793	695,588	205	8,487,258	627,676	7,859,582
JACKSON	206,626	206,626	0	0,407,230	027,070	1,000,002
JEFFERSON	463,410	463,410	0	119,948	117,563	2,385
JOHNSTON	6,907	6,907	0	0	0	0
KAY	1,727,717	1,727,320	397	1,509,577	734,331	775,246
KINGFISHER	7,617,412	7,475,058	142,354	78,864,846	53,081,181	25,783,665
KIOWA	539,412	539,412	0	122,976	0	122,976
LATIMER LEFLORE	0	0	0	79,274,182 25,938,449	900	79,273,282 25,938,449
LINCOLN	1,768,216	1,764,904	3,312	3,772,622	2,165,931	1,606,691
LOGAN	1,480,825	1,463,993	16,832	12,266,967	8,056,142	4,210,825
LOVE	717,242	623,081	94,161	9,496,913	2,227,547	7,269,366
MCCLAIN	3,033,540	2,987,609	45,931	24,395,227	15,229,680	9,165,547
MCCURTAIN	0	0	0	0	0	0
MCINTOSH	0	0	0	2,983,197	5,615	2,977,582
MAJOR	3,443,817 554,052	3,089,010 536,784	354,807 17,268	93,127,380 4,670,706	27,677,036 2,382,412	65,450,344 2,288,294
MARSHALL MAYES	289	289	0	4,670,706	2,362,412	2,200,294
MURRAY	1.539.871	1,529,678	10.193	163,153	152,127	11,026
MUSKOGEE	199,357	199,357	0	82,916	0	82,916
NOBLE	1,522,622	1,521,057	1,565	4,311,359	2,858,027	1,453,332
NOWATA	414,530	414,530	0	19,467	0	19,467
OKFUSKEE	720,382	720,382	0	1,842,500	909,639	932,861
OKLAHOMA	2,762,329	2,746,129	16,200	9,783,687	6,615,450	3,168,237
OKMULGEE	864,633	864,561	72	2,226,703	18,198	2,208,505
OSAGE OTTAWA	10,819,203 0	10,815,697 0	3,506 0	4,746,005	1,494,511 0	3,251,494
PAWNEE	1,032,123	1,032,123	0	150,815	37,709	113,106
PAYNE	1,968,739	1,968,739	0	2,251,247	1,637,634	613,613
PITTSBURG	0	0	0	49,850,027	1,253	49,848,774
PONTOTOC	4,766,086	4,766,086	0	1,706,543	1,276,785	429,758
POTTAWATOMIE	2,030,888	2,030,888	0	1,023,611	784,137	239,474
PUSHMATAHA	0	0	0	0	0	0
ROGER MILLS	207,170	195,700	11,470	26,778,227	442,427	26,335,800
ROGERS			~	440 471	-	
	135,256	135,256	0	113,174	0	113,174 597 285
SEMINOLE	135,256 5,307,493	135,256 5,303,472	4,021	2,226,008	1,628,723	597,285
SEQUOYAH	135,256 5,307,493 0	135,256 5,303,472 0	4,021 0	2,226,008 3,573,278	1,628,723 0	597,285 3,573,278
	135,256 5,307,493	135,256 5,303,472	4,021	2,226,008	1,628,723	597,285
SEQUOYAH STEPHENS	135,256 5,307,493 0 23,940,345 7,389,108 106,441	135,256 5,303,472 0 23,786,812	4,021 0 153,533	2,226,008 3,573,278 66,392,250	1,628,723 0 49,353,660	597,285 3,573,278 17,038,590
SEQUOYAH STEPHENS TEXAS TILLMAN TULSA	135,256 5,307,493 0 23,940,345 7,389,108 106,441 881,228	135,256 5,303,472 0 23,786,812 7,162,320 106,441 881,203	4,021 0 153,533 226,788 0 25	2,226,008 3,573,278 66,392,250 224,739,838 0 67,483	1,628,723 0 49,353,660 9,925,606 0 0	597,285 3,573,278 17,038,590 214,814,232 0 67,483
SEQUOYAH STEPHENS TEXAS TILLMAN TULSA WAGONER	135,256 5,307,493 0 23,940,345 7,389,108 106,441 881,228 59,746	135,256 5,303,472 0 23,786,812 7,162,320 106,441 881,203 59,746	4,021 0 153,533 226,788 0 25 0	2,226,008 3,573,278 66,392,250 224,739,838 0 67,483 29,133	1,628,723 0 49,353,660 9,925,606 0 0 0	597,285 3,573,278 17,038,590 214,814,232 0 67,483 29,133
SEQUOYAH STEPHENS TEXAS TILLMAN TULSA WAGONER WASHINGTON	135,256 5,307,493 0 23,940,345 7,389,108 106,441 881,228 59,746 670,342	135,256 5,303,472 0 23,786,812 7,162,320 106,441 881,203 59,746 670,342	4,021 0 153,533 226,788 0 255 0 0 0	2,226,008 3,573,278 66,392,250 224,739,838 0 67,483 229,133 4,247	1,628,723 0 49,353,660 9,925,606 0 0 0 0 0 0	597,285 3,573,278 17,038,590 214,814,232 0 67,483 29,133 4,247
SEQUOYAH STEPHENS TEXAS TILIMAN TULSA WAGONER WASHINGTON WASHITA	135,256 5,307,493 0 23,940,345 7,389,108 106,441 881,228 59,746 670,342 20,413	135,256 5,303,472 0 23,786,812 7,162,320 106,441 881,203 59,746 670,342 16,429	4,021 0 153,533 226,788 0 25 0 0 0 3,984	2,226,008 3,573,278 66,392,250 224,739,838 0 67,483 29,133 4,247 3,433,974	1,628,723 0 49,353,660 9,925,666 0 0 0 0 173,477	597,285 3,573,278 17,038,590 214,814,232 0 67,483 29,133 4,247 3,260,497
SEQUOYAH STEPHENS TEXAS TILLMAN TULSA WAGONER WASHINGTON WASHINGTON WASHING	135,256 5,307,493 0 23,940,345 7,389,108 106,441 881,228 59,746 670,342 20,413 553,636	135,256 5,303,472 0 23,786,812 7,162,320 106,441 881,203 59,746 670,342 16,429 479,758	4,021 0 153,533 226,788 0 25 0 0 3,984 73,878	2,226,008 3,573,278 66,392,250 224,739,838 0 67,483 29,133 4,247 3,433,974 34,549,871	1,628,723 0 49,353,660 9,925,606 0 0 0 0 173,477 2,673,011	597,285 3,573,278 17,038,590 214,814,232 0 67,483 29,133 4,247 3,260,497 31,876,860
SEQUOYAH STEPHENS TEXAS TILIMAN TULSA WAGONER WASHINGTON WASHITA	135,256 5,307,493 0 23,940,345 7,389,108 106,441 881,228 59,746 670,342 20,413	135,256 5,303,472 0 23,786,812 7,162,320 106,441 881,203 59,746 670,342 16,429	4,021 0 153,533 226,788 0 25 0 0 0 3,984	2,226,008 3,573,278 66,392,250 224,739,838 0 67,483 29,133 4,247 3,433,974	1,628,723 0 49,353,660 9,925,666 0 0 0 0 173,477	597,285 3,573,278 17,038,590 214,814,232 0 67,483 29,133 4,247 3,260,497
SEQUOYAH STEPHENS TEXAS TILLMAN TULSA WAGONER WASHINGTON WASHINGTON WASHINGTON WOODS WOODWARD	135,256 5,307,493 0 23,940,345 7,389,108 106,441 881,228 59,746 670,342 20,413 553,636 472,622	135,256 5,303,472 0 23,786,812 7,162,320 106,441 881,203 59,746 670,342 16,429 479,758 306,234	4,021 0 153,533 226,788 0 0 0 0 0 0 0 0 3,984 73,878 166,388	2,226,008 3,573,278 66,392,250 224,739,838 0 67,483 29,133 4,247 3,433,974 34,549,871 52,396,720	1,628,723 0 49,353,660 9,925,606 0 0 0 173,477 2,673,011 463,647	597,285 3,573,278 17,038,590 214,814,232 0 67,483 29,133 4,247 3,260,497 31,876,860 51,933,073
SEQUOYAH STEPHENS TEXAS TILLMAN ULSA WAGONER WASHINGTON WASHITA WASHITA WOODS WOODWARD TOTAL FOR YEAR	135,256 5,307,493 0 23,940,345 7,389,108 106,441 881,228 59,746 670,342 20,413 553,636 472,622 161,425,884	135,256 5,303,472 0 23,786,812 7,162,320 106,441 881,203 59,746 670,342 16,429 479,758 306,234 157,118,404	4,021 0 153,533 226,788 0 225 0 0 0 3,984 73,878 166,388 4,307,480	2,226,008 3,573,278 66,392,250 224,739,838 0 67,483 29,133 4,247 3,433,974 34,549,871 52,396,720 1,735,941,159	1,628,723 0 49,353,660 9,925,606 0 0 0 0 173,477 2,673,011 463,647 322,578,638	597,285 3,573,278 17,038,590 214,814,232 0 67,483 29,133 4,247 3,260,497 31,876,860 51,933,073 1,413,362,521
SEQUOYAH STEPHENS TEXAS TILLMAN TULSA WAGONER WASHINGTON WASHINGTON WASHINGTON WOODS WOODWARD	135,256 5,307,493 0 23,940,345 7,389,108 106,441 881,228 59,746 670,342 20,413 553,636 472,622	135,256 5,303,472 0 23,786,812 7,162,320 106,441 881,203 59,746 670,342 16,429 479,758 306,234	4,021 0 153,533 226,788 0 0 0 0 0 0 0 0 3,984 73,878 166,388	2,226,008 3,573,278 66,392,250 224,739,838 0 67,483 29,133 4,247 3,433,974 34,549,871 52,396,720	1,628,723 0 49,353,660 9,925,606 0 0 0 173,477 2,673,011 463,647	597,285 3,573,278 17,038,590 214,814,232 0 67,483 29,133 4,247 3,260,497 31,876,860 51,933,073
SEQUOYAH STEPHENS TEXAS TILLMAN ULSA WAGONER WASHINGTON WASHITA WOODS WOODWARD TOTAL FOR YEAR DAILY AVERAGE	135,256 5,307,493 0 23,940,345 7,389,108 106,441 881,228 59,746 670,342 20,413 553,636 472,622 161,425,884 441,054	135,256 5,303,472 0 23,786,812 7,162,320 106,441 881,203 59,746 670,342 16,429 479,758 306,234 157,118,404 429,285	4,021 0 153,533 226,788 0 25 0 0 3,984 73,878 166,388 4,307,480 11,769	2,226,008 3,573,278 66,392,250 224,739,838 0 67,483 29,133 4,247 3,433,974 34,549,871 52,396,720 1,735,941,159 4,743,009	1,628,723 0 49,353,660 9,925,660 0 0 0 173,477 2,673,011 463,647 322,578,638 881,362	597,285 3,573,278 17,038,590 214,814,232 0 67,483 29,133 4,247 3,260,497 31,876,860 51,933,073 1,413,362,521 3,861,646
SEQUOYAH STEPHENS TEXAS TILLMAN TULSA WAGONER WASHINGTON WASHINGTON WASHINGTON WASHINGTON WOODWARD TOTAL FOR YEAR DAILY AVERAGE AVERAGE PRICE FOR YEAR	135,256 5,307,493 0 23,940,345 7,389,108 106,441 881,228 59,746 670,342 20,413 553,636 472,622 161,425,884 441,054 \$9,19	135,256 5,303,472 0 23,786,812 7,162,320 106,441 881,203 59,746 670,342 16,429 479,758 306,234 157,118,404 429,285 \$9,19	4,021 0 153,533 226,788 0 0 0 0 0 3,984 73,878 166,388 4,307,480 11,769 \$9.19	2,226,008 3,573,278 66,392,250 224,739,838 0 67,483 29,133 4,247 3,433,974 34,549,871 52,396,720 1,735,941,159 4,743,009 \$0.50	1,628,723 0 49,353,660 9,925,660 0 0 0 173,477 2,673,011 463,647 322,578,638 881,362 \$0.50	597,285 3,573,278 17,038,590 214,814,232 0 67,483 29,133 4,247 3,260,497 31,876,860 51,933,073 1,413,362,521 3,861,646 \$0.50

# Oklahoma Corporation Commission Oil and Gas Conservation Division Technical Services Department **1975** Annual Liquids and Gas Runs in Barrels and MCF

County	Total Liquids (1+2)	Crude Oil Product Code 1	Condensate Oil Product Code 2	Total Gas (4+5)	Casinghead Gas Product Code 4	Natural Gas Product Code 5
ADAIR	0	0	0	0	0	0
ALFALFA	1,428,005	1,380,187	47,818	17,001,174	9482781	7,518,393
ATOKA BEAVER	5,325 3,431,528	5,325 3,219,922	0 211,606	0 124,084,662	0 5,217,200	0 118,867,462
BECKHAM	88,452	85,783	2,669	16,891,849	190,320	16,701,529
BLAINE	1,606,942	1,040,771	566,171	88,218,174	2,105,266	86,112,908
BRYAN	239,858	239,219	639	5,280,450	804,344	4,476,106
CADDO	4,818,408	4,777,124	41,284	35,059,408	1,752,333	33,307,075
CANADIAN CARTER	1,642,082 22,673,924	1,409,249 22,652,005	232,833 21,919	70,428,298 27,030,275	4,770,170 18,610,375	65,658,128 8,419,900
CHEROKEE	0	0	0	0	0	0,410,000
CHOCTAW	0	0	0	0	0	0
CIMARRON	757,345	748,360	8,985	29,871,816	2,303,100	27,568,716
CLEVELAND	2,286,767	2,285,965	802	3,502,904	2,198,789	1,304,115
COAL COMANCHE	314,141 126,654	314,141 125,012	0 1,642	4,841,554 1,545,125	301,482 39,148	4,540,072 1,505,977
COTTON	553,243	553,243	0	196,818	177,223	19,595
CRAIG	12,654	12,654	0	30,157	0	30,157
CREEK	6,208,052	6,207,063	989	3,701,268	2,828,176	873,092
CUSTER	144,108	122,384	21,724	16,346,470	682,310	15,664,160
DELAWARE DEWEY	0 2,590,770	0 2,112,990	0 477,780	0 89,618,328	0 7,873,613	81,744,715
ELLIS	542,486	437,845	104,641	41,212,315	668,582	40,543,733
GARFIELD	3,031,636	2,835,173	196,463	48,896,541	22,803,243	26,093,298
GARVIN	12,259,026	12,226,954	32,072	24,805,718	17,942,025	6,863,693
GRADY	5,060,235	4,166,893	893,342	56,467,751	9,873,794	46,593,957
GRANT GREER	758,136 5,760	748,910 5,760	9,226 0	6,111,387 1,047,685	2,114,800 0	3,996,587 1,047,685
HARMON	0,700	0,700	0	0	0	0
HARPER	415,826	280,107	135,719	94,695,429	148,388	94,547,041
HASKELL	0	0	0	44,186,470	0	44,186,470
HUGHES	684,011 153,988	683,800 153,988	211 0	7,857,245	465,052 0	7,392,193
JACKSON JEFFERSON	551,046	550,751	295	110,529	110,529	0
JOHNSTON	10,946	10,946	0	0	0	0
KAY	1,842,841	1,842,556	285	1,452,128	772,618	679,510
KINGFISHER	8,687,996	8,613,620	74,376	84,400,469	54,200,340	30,200,129
KIOWA LATIMER	43,457 0	43,457 0	0	189,987 84,184,265	0 450	189,987 84,183,815
LEFLORE	0	0	0	27,547,839	430	27,547,839
LINCOLN	1,727,726	1,723,750	3,976	3,706,090	1,726,243	1,979,847
LOGAN	1,059,186	1,039,636	19,550	10,522,316	7,382,425	3,139,891
LOVE	769,469 3,297,586	668,306 3,251,509	101,163 46,077	9,697,681	2,744,144 16,267,989	6,953,537 9,380,918
MCCLAIN MCCURTAIN	3,297,566	3,251,509	40,077	25,648,907 11,545	10,207,909	9,360,918
MCINTOSH	75	15	60	3,579,223	0	3,579,223
MAJOR	3,707,962	3,353,528	354,434	100,005,092	30,343,612	69,661,480
MARSHALL	619,779	610,908	8,871	4,797,966	2,855,883	1,942,083
MAYES MURRAY	349 1,156,262	349 1,155,636	0 626	0 242,387	0 216,762	0 25,625
MUSKOGEE	199,943	199,943	020	35,306	210,702	35,306
NOBLE	1,499,162	1,496,952	2,210	4,033,372	2,882,691	1,150,681
NOWATA	386,611	386,611	0	42,946	0	42,946
OKFUSKEE	715,095	714,957	138	1,740,282	903,292	836,990
OKLAHOMA OKMULGEE	2,964,100	2,948,518	15,582	10,650,691	7,333,764	3,316,927
OKMOLGEE	826,168 10,267,829	10,266,900	929	1,176,984 2,899,828	29,554 825,148	1,147,430 2,074,680
OTTAWA	0	0	0	0	0	0
PAWNEE	947,654	947,654	0	219,950	34,097	185,853
PAYNE	1,804,614	1,804,614	0	1,686,432	928,605	757,827
PITTSBURG PONTOTOC	130 4,404,908	130 4,404,908	0	49,495,340 1,570,676	1,654 927,719	49,493,686 642,957
POTTAWATOMIE	2,055,474	2,055,474	0	1,105,806	751,284	354,522
PUSHMATAHA	0	0	0	0	0	0
ROGER MILLS	233,121	217,620	15,501	20,188,154	599,357	19,588,797
ROGERS	152,652	152,652	0	612	0	612
SEMINOLE SEQUOYAH	5,600,841 0	5,597,192 0	3,649 0	2,554,620 3,860,339	1,904,702	649,918 3,860,339
STEPHENS	25,242,504	25,069,615	172,889	68,749,833	49,773,986	18,975,847
TEXAS	7,717,301	7,467,595	249,706	254,095,882	8,803,951	245,291,931
TILLMAN	108,192	108,192	0	0	0	0
TULSA	843,224	843,224	0	67,425	0	67,425
WAGONER	61,578 585,627	61,267 585,627	311 0	73,744 8,329	0 425	73,744 7,904
WASHINGTON			4,989	2,271,295	127,418	2,143,877
WASHINGTON WASHITA	17,452	12,463		_, ,		
		12,463 618,823	68,801	36,150,019	3,434,417	32,715,602
WASHITA	17,452			36,150,019 52,139,689	3,434,417 506,893	32,715,602 51,632,796
WASHITA WOODS WOODWARD	17,452 687,624 480,799	618,823 298,829	68,801 181,970	52,139,689	506,893	51,632,796
WASHITA WOODS WOODWARD TOTAL FOR YEAR	17,452 687,624 480,799 163,116,645	618,823 298,829 158,781,722	68,801 181,970 4,334,923	52,139,689 1,729,843,249	506,893 309,742,466	51,632,796 1,420,100,783
WASHITA WOODS WOODWARD TOTAL FOR YEAR DAILY AVERAGE	17,452 687,624 480,799 163,116,645 446,895	618,823 298,829 158,781,722 435,018	68,801 181,970 4,334,923 11,877	52,139,689 1,729,843,249 4,739,297	506,893 309,742,466 848,609	51,632,796 1,420,100,783 3,890,687
WASHITA WOODS WOODWARD TOTAL FOR YEAR	17,452 687,624 480,799 163,116,645 446,895 \$8.52	618,823 298,829 158,781,722	68,801 181,970 4,334,923	52,139,689 1,729,843,249	506,893 309,742,466	51,632,796 1,420,100,783
WASHITA WOODS WOODWARD TOTAL FOR YEAR DAILY AVERAGE AVERAGE PRICE FOR YEAR	17,452 687,624 480,799 163,116,645 446,895 \$8.52 177,778,187 487,064	618,823 298,829 158,781,722 435,018 \$8.52	68,801 181,970 4,334,923 11,877 \$8.52	52,139,689 1,729,843,249 4,739,297 \$0.32	506,893 309,742,466 848,609 \$0.32	51,632,796 1,420,100,783 3,890,687 \$0.32

## **OKLAHOMA OIL PRODUCTION**

BY YEAR (1900-2008)



### **OKLAHOMA CORPORATION COMMISSION**

**OIL & GAS CONSERVATION DIVISION** 

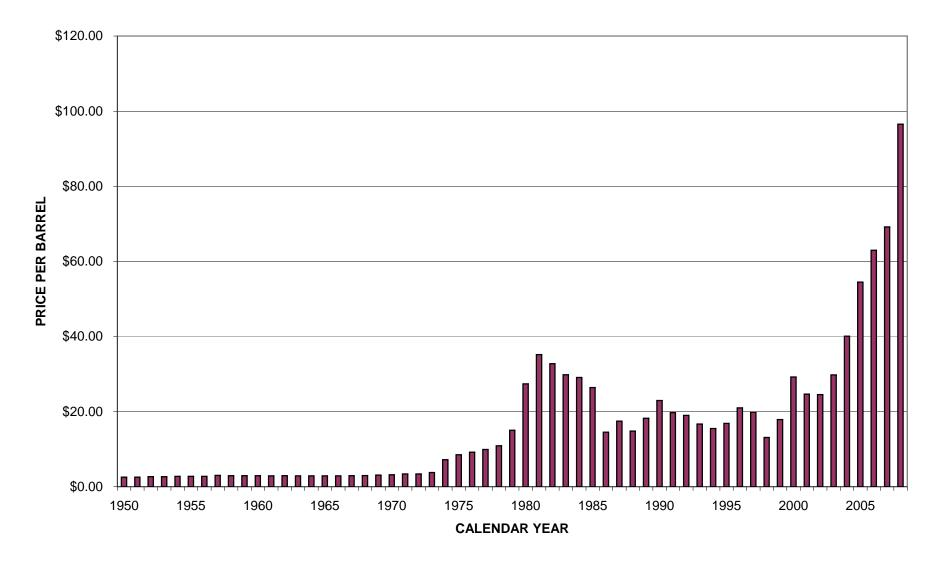
#### STATISTICAL DEPARTMENT

#### **OIL PRODUCTION HISTORY-CRUDE/CONDENSATE**

#### (1891 - 2008)

	TOTAL LIQUID		TOTAL LIQUID		TOTAL LIQUID
YEAR	<b>PRODUCTION (BBLS)</b>	YEAR	<b>PRODUCTION (BBLS)</b>	YEAR	PRODUCTION (BBLS)
1891-1899	4,000	1936	6 200,180,000	1973	181,425,000
1900	6,000	1937	221,946,000	1974	177,778,187
1901	10,000	1938	3 168,949,000	1975	163,116,645
1902	37,000	1939	153,497,000	1976	161,425,884
1903	139,000	1940	149,992,000	1977	156,381,884
1904	1,367,000	194 <i>°</i>	152,100,000	1978	150,896,634
1905	8,264,000	1942	2 137,831,000	1979	143,611,874
1906	18,091,000	1943	3 121,418,000	1980	149,700,286
1907	43,524,000	1944	124,405,000	1981	153,140,972
1908	45,799,000	1945	5 139,563,000	1982	158,227,252
1909	47,859,000	1946		1983	158,664,705
1910	52,029,000	1947		1984	168,603,873
1911	56,070,000	1948	3 155,245,000	1985	162,738,897
1912	51,427,000	1949		1986	149,106,240
1913	63,579,000	1950	163,848,000	1987	133,995,554
1914	73,632,000	195 <i>°</i>	185,183,000	1988	128,999,366
1915	97,915,000	1952	2 189,183,000	1989	117,970,730
1916		1953		1990	112,321,064
1917	107,507,000	1954	, ,	1991	107,915,672
1918	103,347,000	1955	5 200,578,000	1992	101,833,599
1919		1956		1993	96,819,609
1920	106,206,000	1957	210,980,000	1994	90,998,504
1921	114,634,000	1958	3 198,426,000	1995	87,656,951
1922	149,571,000	1959	9 193,764,000	1996	85,623,872
1923	160,929,000	1960		1997	83,445,148
1924	173,538,000	196 <i>°</i>	, ,	1998	77,796,579
1925	176,768,000	1962	196,468,000	1999	71,047,405
1926	179,195,000	1963	3 196,942,000	2000	69,018,135
1927	277,775,000	1964		2001	68,725,026
1928		1965		2002	66,030,455
1929		1966		2003	64,915,671
1930	216,486,000	1967		2004	63,974,052
1931	180,574,000	1968		2005	61,058,028
1932	153,244,000	1969	214,898,000	2006	63,954,336
1933		1970		2007	62,539,878
1934		197 <i>°</i>		2008	65,165,925
1935	185,288,000	1972	197,863,000		

#### OKLAHOMA AVERAGE OIL PRICE (1950 - 2008)



46

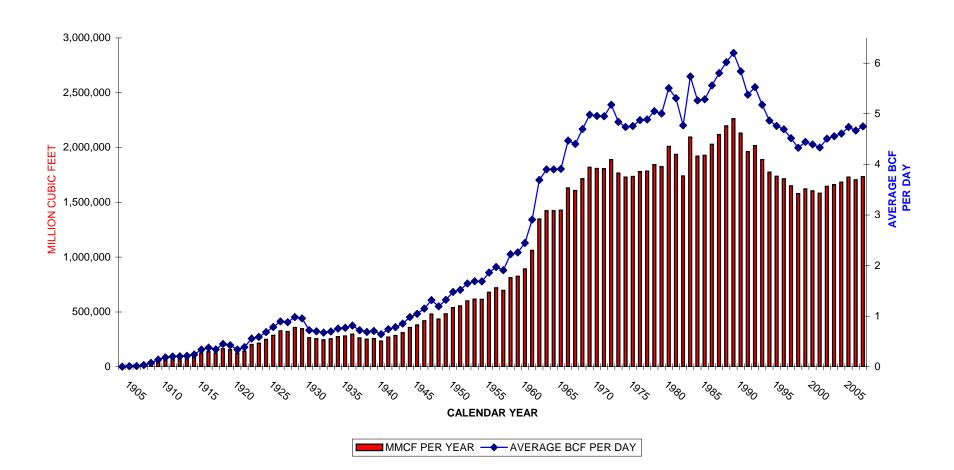
#### OKLAHOMA CORPORATION COMMISSION OIL & GAS CONSERVATION DIVISION STATISTICAL DEPARTMENT

#### OKLAHOMA ANNUAL AVERAGE OIL PRICE (CRUDE & CONDENSATE) 1950 THRU 2008 DOLLARS PER BARREL

Veer	Price per	Veer	Price per
Year	Barrel	Year	Barrel
1950	\$2.57	1980	\$27.38
1951	\$2.56	1981	\$35.18
1952	\$2.70	1982	\$32.74
1953	\$2.70	1983	\$29.84
1954	\$2.79	1984	\$29.09
1955	\$2.79	1985	\$26.39
1956	\$2.78	1986	\$14.51
1957	\$3.03	1987	\$17.46
1958	\$2.96	1988	\$14.81
1959	\$2.92	1989	\$18.23
1960	\$2.92	1990	\$22.95
1961	\$2.91	1991	\$19.72
1962	\$2.92	1992	\$18.99
1963	\$2.91	1993	\$16.71
1964	\$2.90	1994	\$15.51
1965	\$2.89	1995	\$16.85
1966	\$2.91	1996	\$21.02
1967	\$2.93	1997	\$19.83
1968	\$2.99	1998	\$13.12
1969	\$3.12	1999	\$17.89
1970	\$3.19	2000	\$29.20
1971	\$3.40	2001	\$24.67
1972	\$3.41	2002	\$24.55
1973	\$3.78	2003	\$29.79
1974	\$7.18	2004	\$40.08
1975	\$8.52	2005	\$54.50
1976	\$9.19	2006	\$62.97
1977	\$9.94	2007	\$69.17
1978	\$10.90	2008	\$96.53
1979	\$15.03		

## **OKLAHOMA GAS PRODUCTION**

BY YEAR (1905-2008)



### **OKLAHOMA CORPORATION COMMISSION**

OIL AND GAS CONSERVATION DIVISION

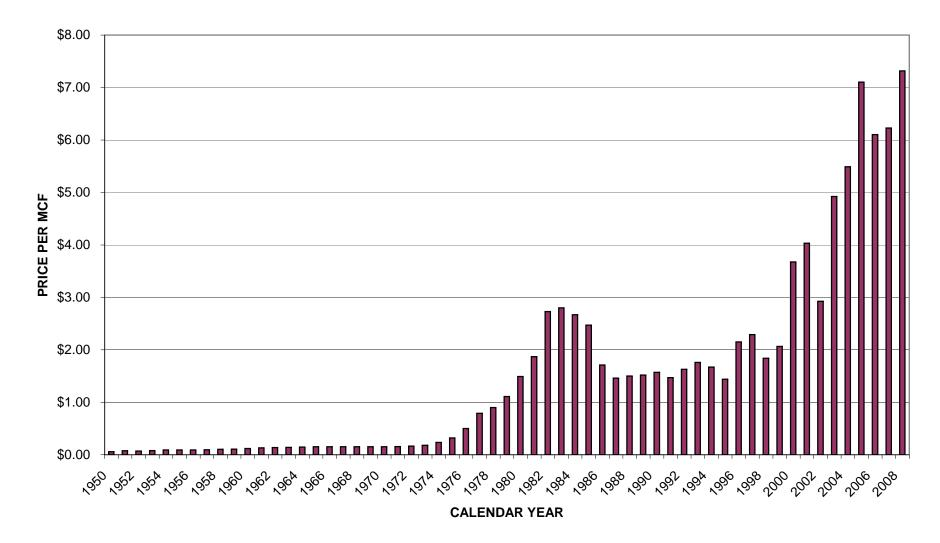
STATISTICAL DEPARTMENT

GAS PRODUCTION HISTORY-CASINGHEAD/NATURAL GAS

(1905 - 2008)

,	CUBIC FEET		CUBIC FEET		CUBIC FEET
YEAR	IN MILLIONS	YEAR	IN MILLIONS	YEAR	IN MILLIONS
	(MMCF)		(MMCF)		(MMCF)
1905	0	1940	257,626	1975	1,729,843
1906	3,520	1941	234,054	1976	1,735,941
1907	4,867	1942	269,704	1977	1,779,141
1908	11,925	1943	285,045	1978	1,783,269
1909	28,037	1944	310,888	1979	1,843,319
1910	50,430	1945	357,530	1980	1,826,979
1911	67,276	1946	380,938	1981	2,009,852
1912	73,799	1947	419,010	1982	1,936,725
1913	75,018	1948	480,573	1983	1,740,508
1914	78,167	1949	435,262	1984	2,094,232
1915	87,517	1950	482,360	1985	1,920,858
1916	123,517	1951	538,756	1986	1,928,599
1917	137,617	1952	554,033	1987	2,029,899
1918	124,317	1953	599,955	1988	2,118,136
1919	163,649	1954	616,355	1989	2,197,138
1920	154,467	1955	614,976	1990	2,263,489
1921	124,058	1956	678,603	1991	2,130,731
1922	140,631	1957	719,794	1992	1,962,533
1923	203,082	1958	696,504	1993	2,016,923
1924	214,452	1959	811,508	1994	1,889,517
1925	249,285	1960	824,266	1995	1,775,429
1926	286,421	1961	892,697	1996	1,737,460
1927	326,864	1962	1,060,717	1997	1,713,192
1928	320,861	1963	1,347,000	1998	1,649,110
1929	357,893	1964	1,423,235	1999	1,579,426
1930	348,116	1965	1,424,000	2000	1,621,697
1931	263,685	1966	1,427,461	2001	1,603,733
1932	255,487	1967	1,631,193	2002	1,581,846
1933	245,759	1968	1,606,582	2003	1,645,174
1934	254,457	1969	1,714,803	2004	1,662,029
1935	274,313	 1970	1,818,816	2005	1,682,573
1936	280,481	1971	1,809,091	2006	1,729,583
1937	296,260	1972	1,806,907	2007	1,704,414
1938	263,164	1973	1,889,751	2008	1,734,285
1939	250,875	1974	1,766,162		

### OKLAHOMA AVERAGE GAS PRICE (1950 - 2008)

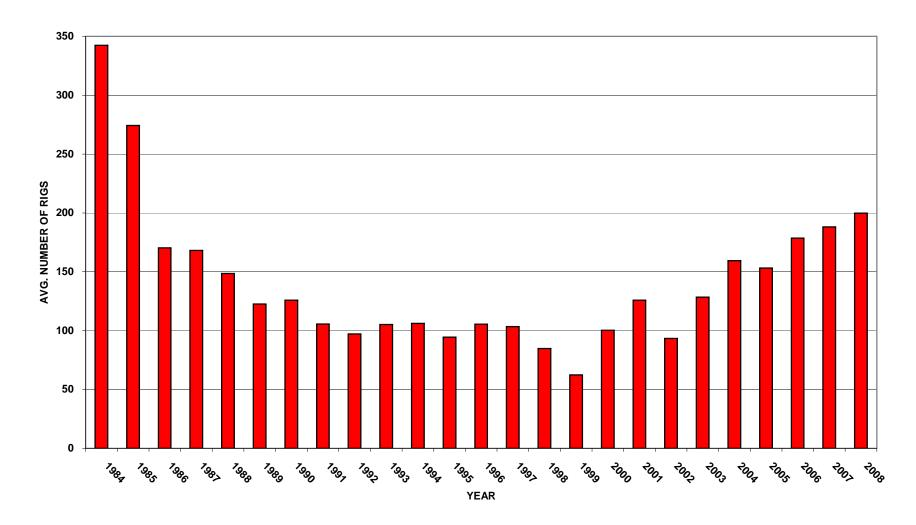


#### OKLAHOMA CORPORATION COMMISSION OIL & GAS CONSERVATION DIVISION STATISTICAL DEPARTMENT

#### OKLAHOMA ANNUAL AVERAGE GAS PRICE (CASINGHEAD & NATURAL) 1950 THRU 2008 DOLLARS PER MCF

Year	Price per MCF	Year	Price per MCF
1950	\$0.06	1980	\$1.49
1951	\$0.08	1981	\$1.87
1952	\$0.07	1982	\$2.73
1953	\$0.08	1983	\$2.80
1954	\$0.09	1984	\$2.67
1955	\$0.09	1985	\$2.47
1956	\$0.09	1986	\$1.71
1957	\$0.10	1987	\$1.46
1958	\$0.10	1988	\$1.50
1959	\$0.11	1989	\$1.52
1960	\$0.12	1990	\$1.57
1961	\$0.13	1991	\$1.47
1962	\$0.14	1992	\$1.63
1963	\$0.14	1993	\$1.76
1964	\$0.15	1994	\$1.67
1965	\$0.15	1995	\$1.44
1966	\$0.15	1996	\$2.15
1967	\$0.15	1997	\$2.29
1968	\$0.15	1998	\$1.84
1969	\$0.15	1999	\$2.06
1970	\$0.15	2000	\$3.67
1971	\$0.16	2001	\$4.03
1972	\$0.17	2002	\$2.93
1973	\$0.18	2003	\$4.92
1974	\$0.23	2004	\$5.49
1975	\$0.32	2005	\$7.10
1976	\$0.50	2006	\$6.10
1977	\$0.79	2007	\$6.23
1978	\$0.90	2008	\$7.32
1979	\$1.11		

### AVERAGE NUMBER OF RIGS (1984 - 2008)

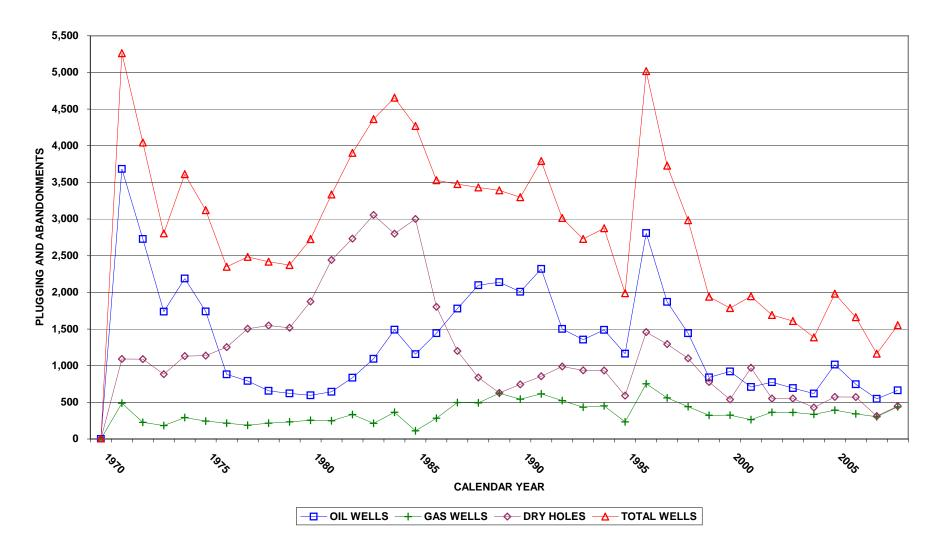


#### AVERAGE MONTHLY RIG COUNT FOR THE YEARS 1984 TO 2008

YEAR	JANUARY	FEBRUARY	MARCH	APRIL	MAY	JUNE	JULY	AUGUST	SEPTEMBER	OCTOBER	NOVEMBER	DECEMBER	AVERAGE PER MONTH
1984	402	395	368	310	366	365	348	300	307	285	325	338	342
1985	339	304	235	285	257	274	269	273	283	256	258	258	274
1986	346	255	185	177	139	114	120	129	115	129	160	174	170
1987	198	150	139	171	156	134	159	179	184	178	188	181	168
1988	143	155	152	161	146	144	139	149	149	140	151	154	149
1989	135	122	111	124	121	91	103	114	136	137	131	147	123
1990	139	122	104	121	114	123	132	126	123	130	135	141	126
1991	128	118	121	115	103	101	101	98	92	103	99	88	106
1992	88	91	84	83	88	76	89	87	97	117	124	143	97
1993	117	117	94	98	95	101	99	98	103	113	113	114	105
1994	104	108	111	105	106	106	99	98	112	105	110	110	106
1995	94	93	90	91	92	94	92	102	82	97	100	107	95
1996	92	92	105	124	105	113	99	99	102	111	110	113	105
1997	105	106	115	104	112	115	117	103	95	93	90	86	103
1998	99	101	75	96	84	85	79	94	85	80	72	68	85
1999	66	65	62	56	51	53	53	53	65	62	77	86	62
2000	76	68	77	80	97	93	108	115	122	125	111	132	100
2001	131	130	131	144	158	157	157	139	122	91	81	69	126
2002	75	73	80	81	107	104	105	107	96	92	98	102	93
2003	101	114	117	124	128	129	130	138	139	140	141	141	129
2004	149	149	154	165	158	168	172	170	167	159	158	145	160
2005	153	154	155	153	150	150	149	159	155	155	153	152	153
2006	153	169	167	174	179	182	188	195	193	184	181	179	179
2007	175	179	182	177	186	188	189	192	195	194	203	198	188
2008	192	196	206	211	208	207	205	210	212	196	188	167	200
													<b></b>
AVERAGE	152	145	137	141	140	139	140	141	141	139	142	144	142

Source: Baker Hughes

### PLUGGING & ABANDONMENT (1970 - 2008)

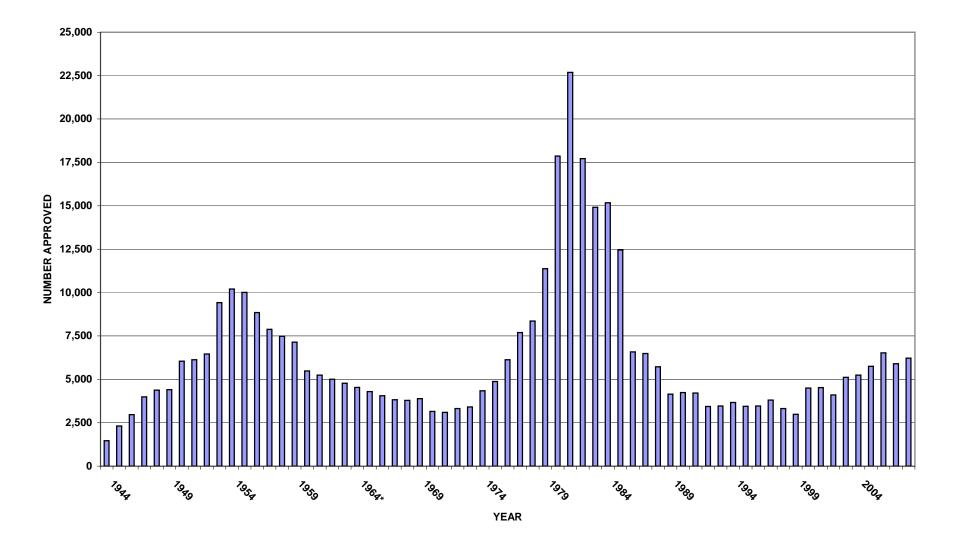


#### PLUGGING & ABANDONMENTS FOR THE YEARS OF 1970 TO 2008

YEAR	FORMER OIL WELLS	PERCENT OF TOTAL	FORMER GAS WELLS	PERCENT OF TOTAL	DRY HOLES	PERCENT OF TOTAL	TOTAL P&A WELLS
1070		0.000/		0.000/		0.000/	
1970	0	0.00%	0	0.00%	0	0.00%	0
1971	3,684	70.00%	488	9.27%	,	20.73%	
1972	2,728	67.44%	228	5.64%		26.92%	
1973	1,737	61.95%	184	6.56%		31.49%	
1974	2,188	60.58%	293	8.11%		31.31%	
1975	1,739	55.72%	245	7.85%		36.43%	
1976	881	37.51%	215	9.15%		53.34%	
1977	793	31.92%	188	7.57%		60.51%	
1978	656	27.12%	216	8.93%		63.95%	
1979	623	26.26%	233	9.82%		63.91%	
1980	596	21.86%	255	9.35%		68.78%	
1981	644	19.31%	248	7.44%		73.25%	3,335
1982	835	21.40%	334	8.56%	2,733	70.04%	3,902
1983	1,093	25.06%	213	4.88%	3,056	70.06%	4,362
1984	1,491	32.02%	365	7.84%	2,800	60.14%	4,656
1985	1,156	27.09%	111	2.60%	3,001	70.31%	4,268
1986	1,442	40.86%	284	8.05%	1,803	51.09%	3,529
1987	1,779	51.16%	497	14.29%	1,201	34.54%	3,477
1988	2,098	61.17%	493	14.37%	839	24.46%	3,430
1989	2,138	63.05%	625	18.43%	628	18.52%	3,391
1990	2,008	60.90%	544	16.50%	745	22.60%	3,297
1991	2,320	61.20%	615	16.22%	856	22.58%	3,791
1992	1,501	49.80%	524	17.39%	989	32.81%	3,014
1993	1,356	49.71%	435	15.95%	937	34.35%	2,728
1994	1,489	51.79%	452	15.72%	934	32.49%	2,875
1995	1,164	58.52%	234	11.76%	591	29.71%	1,989
1996	2,808	55.96%	752	14.99%	1,458	29.06%	5,018
1997	1,871	50.19%	562	15.08%	1,295	34.74%	3,728
1998	1,442	48.34%	440	14.75%	1,101	36.91%	2,983
1999	841	43.33%	323	16.64%	777	40.03%	1,941
2000	922	51.65%	325	18.21%	538	30.14%	
2001	710	36.49%	265	13.62%	971	49.90%	1,946
2002	774	45.77%		21.58%		32.64%	
2003	694	43.13%	362	22.50%	553	34.37%	1,609
2004	619	44.66%	337	24.31%	430	31.02%	1,386
2005	1,015	51.24%	392	19.79%	574	28.98%	1,981
2006	747	44.95%	343	20.64%	572	34.42%	1,662
2007	548	47.08%	304	26.12%	312	26.80%	1,164
2008	663	42.72%	439	28.29%	450	28.99%	1,552
TOTAL	51,793	46.37%	13,728	12.29%		41.33%	111,685

Source: Oklahoma Corporation Commission

### **INTENTS TO DRILL** (1944 - 2008)



#### APPROVED INTENT TO DRILL APPLICATIONS BY MONTH FOR THE YEARS 1944 TO 2008

YEAR	JANUARY	FEBRUARY	MARCH	APRIL	MAY	JUNE	JULY	AUGUST	SEPTEMBER	OCTOBER	NOVEMBER	DECEMBER	TOTAL	AVG. PER MONTH
1011					4.04	400	000	400	000	040	407	404	4 400	404
1944 1945	205	149	197	176	<u>161</u> 197	162 225	230 180	160 188	239 209	248 214	137 203	131 174	1,468	184 193
1945	205 117	149	236	176 167	215	223	207	332	314	321	367	309	2,317 2,970	248
1940	279	276	303	430	268	372	388	281	367	306	408	316	3,994	333
1948	320	231	326	331	431	458	349	510		445	417	343	4,381	365
1949	238	232	325	350	396	393	416	353	402	397	436	469	4,407	367
1950	535	385	514	505	549	575	510	491	483	535	507	454	6,043	504
1951	483	355	507	547	566	483	557	522	530	531	543	504	6,128	511
1952	557	447	589	546	505	535	545	462	527	535	566	646	6,460	538
1953	703	629	714	839	744	757	772	767	872	900	814	911	9,422	785
1954	861	911	1011	945	849	952	788	737	779	795	812	765	10,205	850
1955	756	782	945	885	735	873	904	792	810	857	889	787	10,015	835
1956	660	787	919	783	822	831	640	682	687	674	716	648	8,849	737
1957	743	598	721	596	578	597	760	688	646	690	644	624	7,885	657
1958	599	562	522	624	558	701	608	634		660	679	640	7,488	624
1959	550	561	794	725	635	603	599	550		489	500	530	7,148	596
1960	326	438	475	492	491	501	376	489		449	559	402	5,485	457
1961*	437	437	437	437	437	437	437	437	437	437	437	437	5,247	437
1962*	418	418	418	418	418	418	418	418		418	418	418	5,010	418
1963*	398	398	398	398	398	398	398	398		398	398	398	4,772	398
1964*	378	378	378	378	378	378	378	378		378	378	378	4,535	378
1965*	358	358	358	358	358	358	358	358		358	358	358	4,298	358
1966*	338	338	338	338	338	338	338	338	338	338	338	338	4,060	338
1967	310	247	332	332	330	312	273	341	283	346	385	331	3,822	319
1968	331	245	256	346	261	289	343	302	278	383	392	367	3,793	316
1969	273	282	251	364	362	366	328	336		344	286	340	3,890	324
1970	182	203	249	283	328	281	288	226		262	327	280	3,152	263
1971	173	195 199	272 350	273	242 287	283 283	246 227	300		275 335	279 294	293 327	3,098	258 277
1972 1973	227 263	199	350 240	226 215	287	283	324	299 369	264 288	335	294 326	327	3,318 3,407	277
1973	415	305	240 306	322	368	373	324 379	369		344	326 284	488	4,344	362
1974	391	257	306	322	300	373	418	300	395	537	450	400 575	4,344	407
1975	391	437	481	390 461	425	518	505			607	450 548	618	6,133	511
1970	437	580	607	606	645	652	648	731	676	686	678	754	7,700	642
1977	552	503	604	623	683	683	726	753		813	761	946	8,358	697
1970	648	532	714	733	806	926	856	1132		1516	1193	1369	11,377	948
1975	1240	1286	1357	1176	1390	1448	1669	1378		1513	1656	1877	17,861	1,488
1981	2034	1200	1945	2053	1880	1797	1939	1617	1945	1945	1567	2159	22,685	1,400
1982	1653	1947	1871	1521	1417	1415	1290	1226		1394	1325	1517	17,720	1,030
1983	1318	838	1264	922	1083	1195	1087	1556		1397	1434	1549	14,919	1,243
1984	1049	1178	1282	1130	1211	1197	1361	1375		1461	1344	1361	15,174	1,265
1985	1015	824	934	1046	1046	1000	1149	1206		1123	1010	1152	12,458	1,038

#### APPROVED INTENT TO DRILL APPLICATIONS BY MONTH FOR THE YEARS 1944 TO 2008

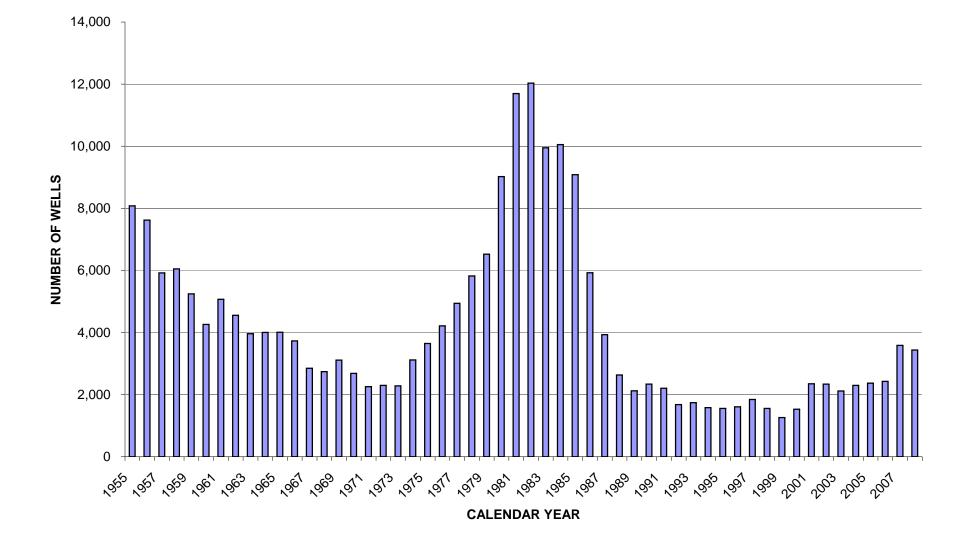
YEAR	JANUARY	FEBRUARY	MARCH	APRIL	MAY	JUNE	JULY	AUGUST	SEPTEMBER	OCTOBER	NOVEMBER	DECEMBER	TOTAL	AVG. PER MONTH
1000	004	740	010	100	004	070	10.1	540	505	540	500	000	0.505	5.40
1986	804	716	619	489	391	376	464	513	535	512	506	660	6,585	549
1987	456	415	507	496	519	531	566	688	586	592	511	625	6,492	541
1988	408	426	615	678	710	486	330		425	374	312	486	5,722	477
1989	305	242	366	340	345		384	362	334	425	327	393	4,146	346
1990	324	317	286	321	317	326	378	439	317	422	407	390	4,244	354
1991	423	352	309	339	458	320	352	263	361	427	301	309	4,214	351
1992	182	258	260	329	232	278	316	302	275	330	267	414	3,443	287
1993	192	247	331	329	220	246	365	304	298	281	298		3,464	289
1994	361	239	259	211	249	271	322	478	367	258	410		3,672	306
1995	278	230	274	202	321	317	331	297	247	309	341	302	3,449	287
1996	257	259	301	294	325	238	253	332	283	311	285		3,467	289
1997	369	309	237	337	293	397	374	283	306	237	258		3,811	318
1998	295	235	305	247	223	305	317	275	238	363	239	273	3,315	276
1999	223	199	246	245	204	297	222	252	219	280	351	251	2,989	249
2000	217	310	351	329	350	420	315	502	445	465	396	401	4,501	375
2001	414	408	441	456	444	428	425	449	302	283	264	214	4,528	377
2002	296	227	314	373	362	380	352	362	345	389	329	370	4,099	342
2003	364	365	453	430	479	492	485	395	432	466	366	392	5,119	427
2004	388	339	428	441	467	468	433	494	496	484	439	370	5,247	437
2005	403	393	525	436	505	496	415	498	559	478	536	511	5,755	480
2006	526	447	683	493	538	558	538	570	669	566	465	473	6,526	544
2007	531	368	602	519	459	641	349	511	431	562	489	440	5,902	492
2008	442	496	521	496	579	521	693	598	572	599	378	325	6,220	518

TOTAL 29,28	283 27,313	31,967	30,793	30,939	31,904	31,634	32,588	31,769	33,863	32,074	34,069	378,196
-------------	------------	--------	--------	--------	--------	--------	--------	--------	--------	--------	--------	---------

NOTE: \*Data for the years 1961 through 1966 are estimates.

Source: Oklahoma Corporation Commission

TOTAL WELL COMPLETIONS (1955 - 2008)



	OIL	GAS	DRY	TOTAL	PERCENTAGE	PERCENTAGE	PERCENTAGE	SUCCESS	TOTAL
YEAR	WELLS	WELLS	HOLES	WELLS	OIL WELLS	GAS WELLS	DRY HOLES	RATIO	FOOTAGE DRILLED
1904				361					
1905				2,510					
1906				2,779					
1907				3,956					
1908				2,844					
1909				3,279					
1910				4,370					
1911				4,445					
1912				5,982					
1913				9,131					
1914				8,297					
1915				4,603					
1916				7,700					
1917				6,676					
1918				8,376					
1919				8,196					
1920				9,097					
1921				5,714					
1922				6,148					
1923				5,833					
1924				4,814					
1925				4,978					

	OIL	GAS	DRY	TOTAL	PERCENTAGE	PERCENTAGE	PERCENTAGE	SUCCESS	TOTAL
YEAR	WELLS	WELLS	HOLES	WELLS	OIL WELLS	GAS WELLS	DRY HOLES	RATIO	FOOTAGE DRILLED
1926				5,352					
1927				4,513					
1928				3,679					
1929				3,613					
1930				3,466					
1931				1,058					
1932				1,130					
1933				1,093					
1934				1,717					
1935				2,010					
1936				2,565					
1937				2,672					
1938				1,691					
1939				1,799					
1940				1,844					
1941				1,821					
1942				1,159					
1943				1,184					
1944				1,890					
1945				2,509					
1946				2,996					
1947				3,823					

	OIL	GAS	DRY	TOTAL	PERCENTAGE	PERCENTAGE	PERCENTAGE	SUCCESS	TOTAL
YEAR	WELLS	WELLS	HOLES	WELLS	OIL WELLS	GAS WELLS	DRY HOLES	RATIO	FOOTAGE DRILLED
1948				4,263					
1949				4,308					
1950				5,365					
1951				5,449					
1952				5,628					
1953				7,460					
1954				8,458					
1955				8,078					
1956				7,622					
1957	3,536	234	2,148	5,918	59.75%	3.95%	36.30%	63.70%	19,419,287
1958	3,373	340	2,336	6,049	55.76%	5.62%	38.62%	61.38%	21,963,621
1959	2,783	392	2,072	5,247	53.04%	7.47%	39.49%	60.51%	19,137,906
1960	2,356	434	1,472	4,262	55.28%	10.18%	34.54%	65.46%	16,971,324
1961	2,899	514	1,657	5,070	57.18%	10.14%	32.68%	67.32%	19,135,681
1962	2,700	477	1,379	4,556	59.26%	10.47%	30.27%	69.73%	19,733,719
1963	2,273	430	1,260	3,963	57.36%	10.85%	31.79%	68.21%	17,011,729
1964	2,256	464	1,286	4,006	56.32%	11.58%	32.10%	67.90%	18,388,824
1965	2,183	549	1,277	4,009	54.45%	13.69%	31.85%	68.15%	20,030,659
1966	1,843	561	1,329	3,733	49.37%	15.03%	35.60%	64.40%	18,099,202
1967	1,377	443	1,032	2,852	48.28%	15.53%	36.19%	63.81%	14,207,922
1968	1,323	370	1,047	2,740	48.28%	13.50%	38.21%	61.79%	13,683,447
1969	1,604	397	1,112	3,113	51.53%	12.75%	35.72%	64.28%	16,918,492
1970	1,343	321	1,021	2,685	50.02%	11.96%	38.03%	61.97%	13,701,500

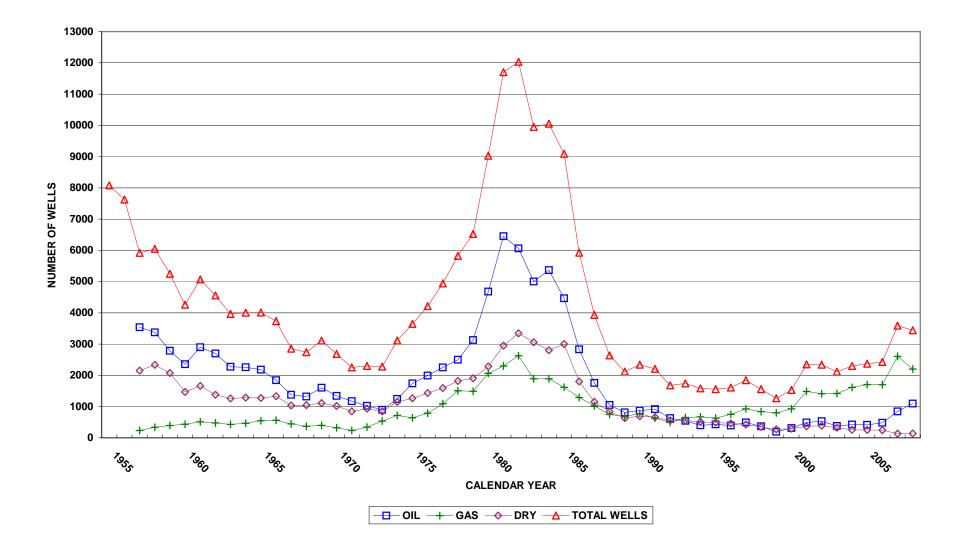
	OIL	GAS	DRY	TOTAL	PERCENTAGE	PERCENTAGE	PERCENTAGE	SUCCESS	TOTAL
YEAR	WELLS	WELLS	HOLES	WELLS	OIL WELLS	GAS WELLS	DRY HOLES	RATIO	FOOTAGE DRILLED
1971	1,174	238	843	2,255	52.06%	10.55%	37.38%	62.62%	11,402,557
1972	1,025	341	934	2,300	44.57%	14.83%	40.61%	59.39%	12,154,518
1973	898	539	844	2,281	39.37%	23.63%	37.00%	63.00%	12,461,946
1974	1,244	717	1,154	3,115	39.94%	23.02%	37.05%	62.95%	17,291,165
1975	1,743	638	1,265	3,646	47.81%	17.50%	34.70%	65.30%	18,264,887
1976	1,991	790	1,435	4,216	47.22%	18.74%	34.04%	65.96%	22,034,456
1977	2,253	1,092	1,594	4,939	45.62%	22.11%	32.27%	67.73%	24,297,117
1978	2,499	1,507	1,816	5,822	42.92%	25.88%	31.19%	68.81%	29,862,269
1979	3,128	1,491	1,905	6,524	47.95%	22.85%	29.20%	70.80%	32,341,251
1980	4,678	2,061	2,286	9,025	51.83%	22.84%	25.33%	74.67%	41,902,441
1981	6,453	2,299	2,947	11,699	55.16%	19.65%	25.19%	74.81%	54,796,899
1982	6,061	2,625	3,344	12,030	50.38%	21.82%	27.80%	72.20%	62,693,790
1983	5,003	1,891	3,056	9,950	50.28%	19.01%	30.71%	69.29%	48,094,007
1984	5,366	1,887	2,800	10,053	53.38%	18.77%	27.85%	72.15%	47,019,045
1985	4,465	1,620	3,001	9,086	49.14%	17.83%	33.03%	66.97%	42,933,219
1986	2,831	1,290	1,803	5,924	47.79%	21.78%	30.44%	69.56%	19,941,095
1987	1,756	1,026	1,150	3,932	44.66%	26.09%	29.25%	70.75%	19,649,218
1988	1,049	747	839	2,635	39.81%	28.35%	31.84%	68.16%	15,096,807
1989	815	679	628	2,122	38.41%	32.00%	29.59%	70.41%	12,014,959
1990	870	780	690	2,340	37.18%	33.33%	29.49%	70.51%	14,640,807
1991	917	631	658	2,206	41.57%	28.60%	29.83%	70.17%	12,370,831
1992	628	491	559	1,678	37.43%	29.26%	33.31%	66.69%	9,171,160

#### TOTAL WELL COMPLETIONS FOR THE YEARS 1904 TO 2008

YEAR	OIL WELLS	GAS WELLS	DRY HOLES	TOTAL WELLS	PERCENTAGE OIL WELLS	PERCENTAGE GAS WELLS	PERCENTAGE DRY HOLES	SUCCESS RATIO	TOTAL FOOTAGE DRILLED
1993	541	651	551	1,743	31.04%	37.35%	31.61%	68.39%	10,902,374
1994	401	671	510	1,582	25.35%	42.41%	32.24%	67.76%	10,016,809
1995	432	630	493	1,555	27.78%	40.51%	31.70%	68.30%	10,047,493
1996	395	753	459	1,607	24.58%	46.86%	28.56%	71.44%	10,426,013
1997	492	929	423	1,844	26.68%	50.38%	22.94%	77.06%	12,180,882
1998	368	840	350	1,558	23.62%	53.92%	22.46%	77.54%	10,781,887
1999	193	800	271	1,264	15.27%	63.29%	21.44%	78.56%	7,855,072
2000	311	927	293	1,531	20.31%	60.55%	19.14%	80.86%	9,991,529
2001	491	1487	370	2,348	20.91%	63.33%	15.76%	84.24%	15,312,120
2002	535	1415	389	2,339	22.87%	60.50%	16.63%	83.37%	11,410,195
2003	379	1417	321	2,117	17.90%	66.93%	15.16%	84.84%	14,011,353
2004	426	1615	258	2,299	18.53%	70.25%	11.22%	88.78%	15,461,540
2005	415	1704	250	2,369	17.52%	71.93%	10.55%	89.45%	16,430,098
2006	480	1699	248	2,427	19.78%	70.00%	10.22%	89.78%	16,944,729
2007	846	2607	135	3,588	23.58%	72.66%	3.76%	96.24%	25,844,682
2008	1098	2201	140	3,439	31.93%	64.00%	4.07%	95.93%	26,860,896
TOTAL	96,499	51,652	61,440	439,895	21.94%	11.74%	13.97%	33.68%	1,026,454,533

**NOTE:** Data for the number of individual Oil, Gas and/or Dry Wells completed for the years 1904 through 1956 were not collected. Source: Oklahoma Corporation Commission

### TOTAL WELL COMPLETIONS (1955 - 2008)



## ANNUAL SUMMARY OF COMPLETIONS BY COUNTIES FOR THE YEAR OF 1983

COUNTY	OIL	GAS	DRY	TOTAL	FOOTAGE	AVERAGE	SUCCESS
COONT		070	DIVI	TOTAL	TOOTAGE	DEPTH	RATIO
ADAIR	0	0	0	0	0	0	0.00%
ALFALFA	25	18	22	65	390,274	6,004	66.15%
ΑΤΟΚΑ	3	2	7	12	54,729	4,561	41.67%
BEAVER	50	83	53	186	1,412,169	7,592	71.51%
BECKHAM	2	29	28	59	939,524	15,924	52.54%
BLAINE	29	63	38	130	1,241,729	9,552	70.77%
BRYAN	5	0	6	11	67,616	6,147	45.45%
CADDO	54	71	54	179	2,441,169	13,638	69.83%
CANADIAN	124	51	18	193	1,718,543	8,904	90.67%
CARTER	149	2	44	195	771,758	3,958	77.44%
CHEROKEE	0	2	5	7	5,585	798	28.57%
CHOCTAW	0	0	4	4	21,660	5,415	0.00%
CIMARRON	10	10	16	36	179,327	4,981	55.56%
CLEVELAND	39	7	36	82	635,399	7,749	56.10%
COAL	2	0	9	11	54,832	4,985	18.18%
COMANCHE	36	13	49	98	723,836	7,386	50.00%
COTTON	23	5	32	60	141,050	2,351	46.67%
CRAIG	6	79	22	107	71,153	665	79.44%
CREEK	440	78	177	695	1,841,611	2,650	74.53%
CUSTER	14	79	57	150	2,084,279	13,895	62.00%
DELAWARE	0	0	0	0	0	0	0.00%
DEWEY	88	29	60	177	1,745,385	9,861	66.10%
ELLIS	28	24	32	84	806,980	9,607	61.90%
GARFIELD	91	36	43	170	1,019,864	5,999	74.71%
GARVIN	112	11	78	201	1,002,407	4,987	61.19%
GRADY	45	40	39	124	1,502,298	12,115	68.55%
GRANT	100	18	93	211	1,105,528	5,239	55.92%
GREER	0	0	5	5	13,399	2,680	0.00%
HARMON	9	0	6	15	72,817	4,854	60.00%
HARPER	7	15	39	61	403,753	6,619	36.07%
HASKELL	0	39	20	59	226,864	3,845	66.10%
HUGHES	81	35	71	187	626,786	3,352	62.03%
JACKSON	0	0	11	11	87,987	7,999	0.00%

COUNTY	OIL	GAS	DRY	TOTAL	FOOTAGE	AVERAGE DEPTH	SUCCESS RATIO
JEFFERSON	116	0	20	136	780,356	5,738	85.29%
JOHNSTON	0	0	2	2	3,019	1,510	0.00%
KAY	34	23	53	110	311,844	2,835	51.82%
KINGFISHER	136	33	11	180	1,566,436	8,702	93.89%
KIOWA	61	5	32	98	86,026	878	67.35%
LATIMER	0	13	8	21	213,733	10,178	61.90%
LEFLORE	0	9	10	19	129,823	6,833	47.37%
LINCOLN	102	41	70	213	928,267	4,358	67.14%
LOGAN	102	22	69	193	1,104,692	5,724	64.25%
LOVE	33	0	9	42	309,605	7,372	78.57%
MCCLAIN	59	9	30	98	862,512	8,801	69.39%
MCCURTAIN	0	0	2	2	2,700	1,350	0.00%
MCINTOSH	0	23	9	32	67,488	2,109	71.88%
MAJOR	82	32	15	129	1,059,892	8,216	88.37%
MARSHALL	9	0	8	17	49,042	2,885	52.94%
MAYES	40	5	52	97	66,397	685	46.39%
MURRAY	5	0	7	12	52,370	4,364	41.67%
MUSKOGEE	113	54	75	242	465,327	1,923	69.01%
NOBLE	163	8	74	245	1,155,796	4,718	69.80%
NOWATA	226	23	53	302	303,997	1,007	82.45%
OKFUSKEE	64	54	74	192	654,442	3,409	61.46%
OKLAHOMA	69	12	34	115	799,679	6,954	70.43%
OKMULGEE	229	99	103	431	882,495	2,048	76.10%
OSAGE	401	19	147	567	1,175,913	2,074	74.07%
OTTAWA	0	0	1	1	830	830	0.00%
PAWNEE	168	12	70	250	783,665	3,135	72.00%
PAYNE	112	9	62	183	773,743	4,228	66.12%
PITTSBURG	3	63	31	97	555,495	5,727	68.04%
PONTOTOC	165	27	63	255	537,776	2,109	75.29%
POTTAWATOMIE	160	0	110	270	1,283,073	4,752	59.26%
PUSHMATAHA	0	2	0	2	14,077	7,039	100.00%
ROGER MILLS	11	87	42	140	2,008,211	14,344	70.00%
ROGERS	51	29	54	134	110,768	827	59.70%
SEMINOLE	145	17	80	242	769,170	3,178	66.94%
SEQUOYAH	0	2	5	7	29,720	4,246	28.57%
STEPHENS	149	31	62	242	866,891	3,582	74.38%
TEXAS	41	31	48	120	697,587	5,813	60.00%
TILLMAN	4	0	8	12	61,348	5,112	33.33%
TULSA	112	42	61	215	356,148	1,657	71.63%
WAGONER	36	64	46	146	214,353	1,468	68.49%
WASHINGTON	208	48	83	339	395,655	1,167	75.52%
WASHITA	6	47	27	80	1,224,825	15,310	66.25%
WOODS	9	29	26	64	396,368	6,193	59.38%
WOODWARD	7	28	36	71	572,142	8,058	49.30%
					,· . <b>_</b>	-,0	
TOTAL	5,003	1,891	3,056	9,950	48,094,007	4,834	69.29%
AVG./COUNTY	65	25	40	129	624,597	,	

Source: Oklahoma Corporation Commission

## ANNUAL SUMMARY OF COMPLETIONS BY COUNTIES FOR THE YEAR OF 1984

COUNTY	OIL	GAS	DRY	TOTAL	FOOTAGE	AVERAGE	SUCCESS
						DEPTH	RATIO
ALFALFA	31	28	26	85	480793	5656.38824	0.69411765
ATOKA	7	<u>20</u>	20 9	18	58,378	3,243	50.00%
BEAVER	, 59	<u>∠</u> 127	9 70	256	1,938,094	7,571	72.66%
BECKHAM	59 6	25	15	230 46	612,850	13,323	67.39%
BLAINE	30	<u></u> 52	25	107	1,026,580	9,594	76.64%
BRYAN	2	<u>52</u> 0	25	3	23,392	9,594	66.67%
CADDO	 38	38	30	106	1,002,632	9,459	71.70%
CADDO	115	<u> </u>	21	201	1,833,520	9,459	
CARTER	158	05 15	21 25	198		3,940	89.55% 87.37%
CHEROKEE			25 2	198	780,178 3,582	3,940	0.00%
CHOCTAW	0	0				,	
	-	-	1	1	6,903	6,903	0.00%
	11	10	33	54	257,160	4,762	38.89%
CLEVELAND	51	1	47	99	759,449	7,671	52.53%
COAL	2	2	7	11	60,786	5,526	36.36%
COMANCHE	32	6	18	56	172,516	3,081	67.86%
COTTON	48	8	37	93	198,690	2,136	60.22%
CRAIG	2	4	11	17	11,385	670	35.29%
CREEK	406	91	156	653	1,784,528	2,733	76.11%
CUSTER	15	59	35	109	1,426,299	13,085	67.89%
DELAWARE	0	0	0	0	0	0	0.00%
DEWEY	93	50	38	181	1,748,832	9,662	79.01%
ELLIS	38	34	36	108	949,931	8,796	66.67%
GARFIELD	109	87	33	229	1,523,740	6,654	85.59%
GARVIN	153	16	61	230	1,255,113	5,457	73.48%
GRADY	46	38	31	115	1,169,293	10,168	73.04%
GRANT	101	42	85	228	1,262,883	5,539	62.72%
GREER	2	2	9	13	40,877	3,144	30.77%
HARMON	4	0	10	14	78,591	5,614	28.57%
HARPER	8	29	26	63	411,919	6,538	58.73%
HASKELL	0	21	9	30	164,962	5,499	70.00%
HUGHES	92	53	59	204	689,297	3,379	71.08%
JACKSON	4	0	18	22	121,704	5,532	18.18%
JEFFERSON	65	1	17	83	556,214	6,701	79.52%
JOHNSTON	0	0	3	3	15,564	5,188	0.00%
KAY	41	19	52	112	366,655	3,274	53.57%
KINGFISHER	132	25	14	171	1,475,002	8,626	91.81%
KIOWA	89	11	28	128	148,505	1,160	78.13%
LATIMER	0	11	5	16	202,823	12,676	68.75%
LEFLORE	0	5	7	12	83,784	6,982	41.67%

COUNTY	OIL	GAS	DRY	TOTAL	FOOTAGE	AVERAGE DEPTH	SUCCESS RATIO
LINCOLN	81	46	96	223	948,975	4,255	56.95%
LOGAN	123	20	82	225	1,239,924	5,511	63.56%
LOVE	36	1	17	54	392,673	7,272	68.52%
MCCLAIN	97	5	37	139	1,264,328	9,096	73.38%
MCCURTAIN	0	0	3	3	3,752	1,251	0.00%
MCINTOSH	2	28	18	48	125,480	2,614	62.50%
MAJOR	104	47	16	167	1,385,121	8,294	90.42%
MARSHALL	8	1	3	12	45,424	3,785	75.00%
MAYES	36	1	22	59	41,132	697	62.71%
MURRAY	7	1	13	21	69,135	3,292	38.10%
MUSKOGEE	94	43	69	206	372,399	1,808	66.50%
NOBLE	195	7	69	271	1,262,305	4,658	74.54%
NOWATA	175	42	46	263	274,793	1,045	82.51%
OKFUSKEE	63	30	67	160	558,170	3,489	58.13%
OKLAHOMA	77	41	37	155	1,046,962	6,755	76.13%
OKMULGEE	240	115	134	489	1,090,158	2,229	72.60%
OSAGE	314	38	111	463	980,514	2,118	76.03%
OTTAWA	0	0	0	0	0	0	0.00%
PAWNEE	219	11	62	292	961,307	3,292	78.77%
PAYNE	87	7	82	176	697,385	3,962	53.41%
PITTSBURG	1	57	18	76	487,029	6,408	76.32%
PONTOTOC	136	17	43	196	435,833	2,224	78.06%
POTTAWATOMIE	195	4	125	324	1,556,155	4,803	61.42%
PUSHMATAHA	0	0	0	0	0	0	0.00%
ROGER MILLS	6	43	29	78	1,047,383	13,428	62.82%
ROGERS	83	19	38	140	130,902	935	72.86%
SEMINOLE	185	21	96	302	960,745	3,181	68.21%
SEQUOYAH	0	2	6	8	35,062	4,383	25.00%
STEPHENS	219	38	60	317	895,036	0	81.07%
TEXAS	43	29	50	122	741,835	6,081	0.00%
TILLMAN	6	1	21	28	115,712	4,133	25.00%
TULSA	140	32	38	210	337,670	1,608	81.90%
WAGONER	43	29	40	112	155,139	1,385	64.29%
WASHINGTON	330	33	71	434	480,742	0	83.64%
WASHITA	15	30	17	62	837,372	13,506	72.58%
WOODS	8	32	26	66	427,685	6,480	0.00%
WOODWARD	8	39	28	75	611,404	8,152	62.67%
TOTAL	5,366	1,887	2,800	10,053	46,719,045	4,647	72.15%
AVG./COUNTY	71	25	37	132	614,724		

Source: Oklahoma Corporation Commission

## ANNUAL SUMMARY OF COMPLETIONS BY COUNTIES FOR THE YEAR OF 1985

COUNTY	OIL	GAS	DRY	TOTAL	FOOTAGE	AVERAGE	SUCCESS
						DEPTH	RATIO
ADAIR	0	0	0	0	0	0	0
ALFALFA	28	21	37	86	504,909	5,871	56.98%
BEAVER	45	79	65	189	1,439,840	7,618	65.61%
BECKHAM	10	42	12	64	804,790	12,575	81.25%
BLAINE	32	47	22	101	940,215	9,309	78.22%
BRYAN	02	0	4	4	20,807	5,202	0.00%
CADDO	23	52	24	99	1,182,497	11,944	75.76%
CANADIAN	76	34	7	117	1,075,492	9,192	94.02%
CARTER	129	7	30	166	601,205	3,622	81.93%
CHEROKEE	0	0	1	1	350	350	0.00%
CHOCTAW	0	0	0	0	0	0	0.00%
CIMARRON	22	7	37	66	283,953	4,302	43.94%
CLEVELAND	44	0	48	92	679,125	7,382	47.83%
COAL	1	4	13	18	86,246	4,791	27.78%
COMANCHE	31	9	29	69	211,504	3,065	57.97%
COTTON	30	1	30	61	140,144	2,297	50.82%
CRAIG	1	1	7	9	6,190	688	22.22%
CREEK	446	89	215	750	1,993,526	2,658	71.33%
CUSTER	10	61	39	110	1,401,035	12,737	64.55%
DELAWARE	0	0	1	1	1,995	1,995	0.00%
DEWEY	95	35	46	176	1,700,865	9,664	73.86%
ELLIS	28	32	32	92	857,466	9,320	65.22%
GARFIELD	53	33	40	126	783,491	6,218	68.25%
GARVIN	174	18	75	267	1,630,860	6,108	71.91%
GRADY	43	40	42	125	1,302,358	10,419	66.40%
GRANT	75	28	80	183	983,312	5,373	56.28%
GREER	2	0	2	4	8,029	2,007	50.00%
HARMON	0	0	9	9	48,637	5,404	0.00%
HARPER	5	36	19	60	387,269	6,454	68.33%
HASKELL	0	22	8	30	176,337	5,878	73.33%
HUGHES	75	51	69	195	684,809	3,512	64.62%
JACKSON	2	0	7	9	50,472	5,608	22.22%
JEFFERSON	23	0	15	38	200,691	5,281	60.53%
JOHNSTON	0	0	5	5	7,495	1,499	0.00%
KAY	80	20	60	160	511,058	3,194	62.50%
KINGFISHER	56	11	10	77	679,823	8,829	87.01%
KIOWA	63	2	41	106	118,883	1,122	61.32%
LATIMER	0	15	5	20	219,509	10,975	75.00%
LEFLORE	0	14	8	22	156,557	7,116	63.64%
LINCOLN	102	52	122	276	1,156,766	4,191	55.80%

COUNTY	OIL	GAS	DRY	TOTAL	FOOTAGE	AVERAGE DEPTH	SUCCESS RATIO
LOGAN	117	20	85	222	1,241,160	5,591	61.71%
LOVE	37	0	23	60	444,813	7,414	61.67%
MCCLAIN	61	5	39	105	989,522	9,424	62.86%
MCCURTAIN	0	0	1	1	6,721	6,721	0.00%
MCINTOSH	0	37	20	57	144,256	2,531	64.91%
MAJOR	107	36	11	154	1,274,266	8,274	92.86%
MARSHALL	6	0	8	14	66,132	4,724	42.86%
MAYES	12	20	21	53	32,730	618	60.38%
MURRAY	8	1	14	23	66,982	2,912	39.13%
MUSKOGEE	66	29	83	178	349,098	1,961	53.37%
NOBLE	162	18	79	259	1,176,267	4,542	69.50%
NOWATA	168	9	21	198	184,739	933	89.39%
OKFUSKEE	67	36	104	207	727,731	3,516	49.76%
OKLAHOMA	76	27	50	153	1,010,633	6,605	67.32%
OKMULGEE	159	95	122	376	817,759	2,175	67.55%
OSAGE	406	37	173	616	1,307,463	2,123	71.92%
OTTAWA	0	0	0	0	0	0	0.00%
PAWNEE	221	12	85	318	1,049,687	3,301	73.27%
PAYNE	90	6	97	193	746,563	3,868	49.74%
PITTSBURG	1	50	19	70	454,600	6,494	72.86%
PONTOTOC	99	7	56	162	367,168	2,266	65.43%
POTTAWATOMIE	155	2	119	276	1,320,291	4,784	56.88%
PUSHMATAHA	0	1	4	5	48,149	9,630	20.00%
ROGER MILLS	11	42	20	73	997,152	13,660	72.60%
ROGERS	31	52	25	108	106,216	983	76.85%
SEMINOLE	180	20	124	324	1,116,516	3,446	61.73%
SEQUOYAH	0	6	1	7	22,491	3,213	85.71%
STEPHENS	117	25	53	195	874,981	4,487	72.82%
TEXAS	22	33	46	101	591,992	5,861	54.46%
TILLMAN	3	0	8	11	48,366	4,397	27.27%
TULSA	57	21	19	97	156,024	1,608	80.41%
WAGONER	29	20	19	68	92,273	1,357	72.06%
WASHINGTON	159	14	36	209	248,994	1,191	82.78%
WASHITA	11	23	20	54	766,025	14,186	62.96%
WOODS	13	21	36	70	439,480	6,278	48.57%
WOODWARD	7	32	34	73	581,516	7,966	53.42%
TOTAL	4,462	1,620	2,991	9,073	42,907,266	4,729	67.03%
AVG./COUNTY	59	21	39	119	564,569		

Source: Oklahoma Corporation Commission

## ANNUAL SUMMARY OF COMPLETIONS BY COUNTIES FOR THE YEAR OF 1986

COUNTY	OIL	GAS	DRY	TOTAL	FOOTAGE	AVERAGE DEPTH	SUCCESS RATIO
ADAIR	0	0	0	0	0	0	0.00%
ΑΤΟΚΑ	0	3	6	9	55,614	6,179	33.33%
BEAVER	22	66	40	128	950,482	7,426	68.75%
BLAINE	25	43	12	80	769,359	9,617	85.00%
BRYAN	0	0	0	0	0	0	0.00%
CADDO	19	27	13	59	693,769	11,759	77.97%
CANADIAN	40	15	7	62	580,622	9,365	88.71%
CARTER	62	3	10	75	344,168	4,589	86.67%
CHEROKEE	0	0	0	0	0	0	0.00%
CHOCTAW	0	0	1	1	1,660	1,660	0.00%
CIMARRON	8	7	14	29	118,379	4,082	51.72%
CLEVELAND	23	0	26	49	359,304	7,333	46.94%
COAL	1	3	7	11	53,442	4,858	36.36%
COMANCHE	4	3	5	12	49,295	4,108	58.33%
COTTON	1	0	2	3	4,190	1,397	33.33%
CRAIG	3	0	0	3	2,443	814	100.00%
CREEK	76	33	50	159	421,197	2,649	68.55%
CUSTER	2	32	14	48	596,535	12,428	70.83%
DELAWARE	0	0	0	0	0	0	0.00%
DEWEY	26	18	13	57	585,502	10,272	77.19%
ELLIS	12	15	12	39	352,182	9,030	69.23%
GARFIELD	16	10	9	35	227,366	6,496	74.29%
GARVIN	113	7	27	147	1,043,486	7,099	81.63%
GRADY	36	28	14	78	764,675	9,804	82.05%
GRANT	29	5	32	66	361,949	5,484	51.52%
GREER	2	1	1	4	9,305	2,326	75.00%
HARMON	0	0	0	0	0	0	0.00%
HARPER	2	14	15	31	199,865	6,447	51.61%
HASKELL	0	11	10	21	108,419	5,163	52.38%
HUGHES	17	32	36	85	326,636	3,843	57.65%
JACKSON	0	0	1	1	9,034	9,034	0.00%
JEFFERSON	6	2	4	12	34,839	2,903	66.67%
JOHNSTON	0	0	3	3	8,361	2,787	0.00%
KAY	30	17	29	76	241,420	3,177	61.84%
KINGFISHER	22	3	4	29	230,587	7,951	86.21%
KIOWA	8	0	14	22	18,930	860	36.36%
LATIMER	0	35	6	41	420,266	10,250	85.37%
LEFLORE	0	19	4	23	143,539	6,241	82.61%
LINCOLN	26	9	33	68	294,017	4,324	51.47%
LOGAN	34	7	34	75	405,187	5,402	54.67%

COUNTY	OIL	GAS	DRY	TOTAL	FOOTAGE	AVERAGE DEPTH	SUCCESS RATIO
LOVE	22	1	8	31	260,693	8,409	74.19%
MCCLAIN	55	4	23	82	777,371	9,480	71.95%
MCCURTAIN	0	0	0	0	0	0	0.00%
MCINTOSH	0	24	9	33	94,046	2,850	72.73%
MAJOR	63	29	7	99	840,982	8,495	92.93%
MARSHALL	0	1	0	1	4,270	4,270	100.00%
MAYES	2	0	3	5	2,945	589	40.00%
MURRAY	4	0	8	12	44,913	3,743	33.33%
MUSKOGEE	13	12	13	38	70,820	1,864	65.79%
NOBLE	51	3	48	102	456,231	4,473	52.94%
NOWATA	80	0	2	82	73,098	891	97.56%
OKFUSKEE	27	15	23	65	229,951	3,538	64.62%
OKLAHOMA	52	14	22	88	593,359	6,743	75.00%
OKMULGEE	44	47	48	139	322,232	2,318	65.47%
OSAGE	147	24	41	212	451,334	2,129	80.66%
OTTAWA	0	0	0	0	0	0	0.00%
PAWNEE	94	3	27	124	414,849	3,346	78.23%
PAYNE	33	2	30	65	260,798	4,012	0.00%
PITTSBURG	0	30	12	42	243,863	5,806	71.43%
PONTOTOC	22	3	14	39	94,564	2,425	64.10%
POTTAWATOMIE		3	43	97	469,109	4,836	55.67%
PUSHMATAHA	0	0	0	0	0	0	0.00%
ROGER MILLS	1	26	8	35	471,367	13,468	77.14%
ROGERS	19	3	2	24	24,242	1,010	91.67%
SEMINOLE	55	21	53	129	452,466	0	58.91%
SEQUOYAH	0	3	0	3	12,422	4,141	100.00%
STEPHENS	107	19	27	153	538,973	3,523	82.35%
TEXAS	11	25	25	61	342,550	5,616	0.00%
TILLMAN	1	0	4	5	23,051	4,610	20.00%
TULSA	21	10	5	36	45,573	1,266	86.11%
WAGONER	49	22	15	86	126,343	1,469	82.56%
WASHINGTON	57	16	5	78	101,031	1,295	93.59%
WASHITA	2	11	10	23	324,249	14,098	56.52%
WOODS	18	7	15	40	250,522	6,263	62.50%
WOODWARD	3	12	17	32	250,782	7,837	46.88%
TOTAL	1,769	858	1,075	3,702	19,455,023	5,255	70.96%
AVG./COUNTY	24	11	14	49	259,400		

COUNTY	OIL	GAS	DRY	TOTAL	FOOTAGE	AVERAGE DEPTH	SUCCESS RATIO
						DEITH	10110
ADAIR	0	0	0	0	0	0	0.00%
ALFALFA	8	9	17	34	211,360	6,216	50.00%
ΑΤΟΚΑ	1	2	3	6	41,899	6,983	50.00%
BECKHAM	2	14	8	24	230,751	9,615	66.67%
BLAINE	28	34	15	77	744,522	9,669	80.52%
CADDO	28	21	24	73	726,764	9,956	67.12%
CANADIAN	15	8	7	30	272,059	9,069	76.67%
CARTER	118	2	9	129	449,970	3,488	93.02%
CHEROKEE	0	0	0	0	0	0	0.00%
CHOCTAW	0	0	0	0	0	0	0.00%
CIMARRON	1	3	15	19	89,138	4,691	21.05%
CLEVELAND	24	0	27	51	344,179	6,749	47.06%
COAL	0	5	6	11	43,404	3,946	45.45%
COMANCHE	6	8	7	21	116,230	5,535	66.67%
COTTON	2	1	10	13	31,693	2,438	23.08%
CRAIG	0	0	0	0	0	0	0.00%
CREEK	76	23	36	135	363,193	2,690	73.33%
CUSTER	1	21	13	35	446,612	12,760	62.86%
DELAWARE	0	0	0	0	0	0	0.00%
DEWEY	15	18	12	45	454,228	10,094	73.33%
ELLIS	17	23	14	54	510,710	9,458	74.07%
GARFIELD	25	14	7	46	295,133	6,416	84.78%
GARVIN	74	13	25	112	856,406	7,646	77.68%
GRADY	30	31	22	83	825,008	9,940	73.49%
GRANT	58	9	49	116	659,169	5,682	57.76%
GREER	0	6	3	9	13,465	1,496	66.67%
HARMON	0	0	4	4	30,480	7,620	0.00%
HARPER	8	44	25	77	500,231	6,497	67.53%
HASKELL	0	29	6	35	223,081	6,374	82.86%
HUGHES	27	38	38	103	368,210	3,575	63.11%
JACKSON	0	0	1	1	8,910	8,910	0.00%
JEFFERSON	4	1	2	7	15,060	2,151	71.43%
JOHNSTON	0	0	3	3	12,225	4,075	0.00%
KAY	37	15	18	70	222,064	3,172	74.29%
KINGFISHER	15	8	2	25	217,267	8,691	92.00%
KIOWA	6	8	17	31	44,111	1,423	45.16%
LATIMER	0	44	3	47	417,460	8,882	93.62%
LEFLORE	0	29	8	37	228,785	6,183	78.38%
LINCOLN	20	16	33	69	292,183	4,235	52.17%
LOGAN	22	14	23	59	299,870	5,083	61.02%

COUNTY	OIL	GAS	DRY	TOTAL	FOOTAGE	AVERAGE DEPTH	SUCCESS RATIO
LOVE	10	1	5	16	139,587	8,724	68.75%
MCCLAIN	31	4	19	54	505,367	9,359	64.81%
MCCURTAIN	0	0	1	1	18,986	18,986	0.00%
MCINTOSH	1	17	10	28	61,073	2,181	64.29%
MAJOR	81	41	6	128	1,093,579	8,544	95.31%
MARSHALL	1	0	2	3	24,990	8,330	33.33%
MAYES	0	1	3	4	1,805	451	25.00%
MURRAY	7	0	10	17	48,749	2,868	41.18%
MUSKOGEE	19	7	13	39	80,795	2,072	66.67%
NOBLE	34	4	24	62	249,868	4,030	61.29%
NOWATA	84	7	3	94	99,166	1,055	96.81%
OKFUSKEE	28	19	32	79	265,889	3,366	59.49%
OKLAHOMA	41	10	29	80	524,831	6,560	63.75%
OKMULGEE	34	40	30	104	228,188	2,194	71.15%
OSAGE	114	10	35	159	334,992	2,107	77.99%
OTTAWA	0	0	1	1	1,401	1,401	0.00%
PAWNEE	34	3	19	56	183,901	3,284	66.07%
PAYNE	34	5	30	69	288,433	4,180	56.52%
PITTSBURG	0	41	10	51	351,360	6,889	80.39%
PONTOTOC	14	3	17	34	76,552	2,252	50.00%
POTTAWATOMIE	49	2	46	97	454,285	4,683	52.58%
PUSHMATAHA	0	0	0	0	0	0	0.00%
ROGER MILLS	0	37	13	50	744,185	14,884	74.00%
ROGERS	41	3	7	51	41,895	821	86.27%
SEMINOLE	56	13	39	108	377,866	3,499	63.89%
SEQUOYAH	0	5	6	11	49,404	4,491	45.45%
STEPHENS	72	19	11	102	364,382	3,572	89.22%
TEXAS	8	31	22	61	337,549	5,534	63.93%
TILLMAN	0	0	5	5	19,116	3,823	0.00%
TULSA	20	21	7	48	72,226	1,505	85.42%
WAGONER	87	20	31	138	203,812	1,477	77.54%
WASHINGTON	26	5	1	32	40,597	1,269	96.88%
WASHITA	1	6	8	15	196,674	13,112	46.67%
WOODS	29	11	8	48	310,743	6,474	83.33%
WOODWARD	8	18	19	45	374,353	8,319	57.78%
TOTAL	1,632	915	1,034	3,581	18,772,429	5,242	71.13%
AVG./COUNTY	22	12	14	48	250,299		

COUNTY	OIL	GAS	DRY	TOTAL	FOOTAGE	AVERAGE DEPTH	SUCCESS RATIO
ADAIR	0	0	0	0	0	0	0.00%
ALFALFA	14	6	22	42	243,949	5,808	47.62%
ATOKA	5	1	2	8	30,013	3,752	75.00%
BEAVER	5	58	26	89	595,498	6,691	70.79%
BECKHAM	7	13	8	28	315,593	11,271	71.43%
BRYAN	0	1	0	1	5,020	5,020	100.00%
CADDO	17	21	8	46	511,638	11,123	82.61%
CARTER	108	4	15	127	484,081	3,812	88.19%
CHEROKEE	0	0	0	0	0	0	0.00%
CHOCTAW	0	0	0	0	0	0	0.00%
CIMARRON	1	2	6	9	45,523	5,058	33.33%
CLEVELAND	12	1	17	30	195,631	6,521	43.33%
COAL	0	1	7	8	26,516	3,315	12.50%
COMANCHE	3	6	10	19	73,900	3,889	47.37%
COTTON	1	0	4	5	12,542	2,508	20.00%
CRAIG	0	0	0	0	0	0	0.00%
CREEK	38	5	23	66	187,283	2,838	65.15%
CUSTER	2	28	12	42	543,169	12,933	71.43%
DELAWARE	0	0	1	1	375	0	0.00%
DEWEY	11	14	8	33	338,446	10,256	75.76%
ELLIS	7	15	14	36	343,357	9,538	61.11%
GARFIELD	11	2	6	19	122,387	6,441	68.42%
GARVIN	37	8	17	62	443,034	7,146	72.58%
GRADY	22	21	12	55	513,380	9,334	78.18%
GRANT	24	7	62	93	537,658	5,781	33.33%
GREER	0	1	0	1	1,610	1,610	100.00%
HARMON	1	0	0	1	8,350	8,350	100.00%
HARPER	5	36	24	65	411,186	6,326	63.08%
HASKELL	0	25	8	33	174,846	5,298	75.76%
HUGHES	21	34	26	81	283,218	3,497	67.90%
JACKSON	1	0	3	4	15,795	3,949	25.00%
JEFFERSON	1	0	6	7	29,726	4,247	14.29%
JOHNSTON	0	0	1	1	3,000	3,000	0.00%
KAY	24	9	22	55	184,971	3,363	60.00%
KINGFISHER	7	5	2	14	118,629	8,474	85.71%
KIOWA	5	2	4	11	7,935	721	63.64%
LATIMER	0	36	4	40	378,943	9,474	90.00%
LEFLORE	0	21	7	28	203,886	7,282	75.00%
LINCOLN	9	7	25	41	177,629	4,332	39.02%
LOGAN	10	9	9	28	129,419	4,622	67.86%
LOVE	7	0	4	11	86,079	7,825	63.64%

COUNTY	OIL	GAS	DRY	TOTAL	FOOTAGE	AVERAGE DEPTH	SUCCESS RATIO
MCCLAIN	30	4	23	57	525,760	9,224	59.65%
MCCURTAIN	0	0	0	0	0	0	0.00%
MCINTOSH	0	7	6	13	35,015	2,693	53.85%
MAJOR	66	30	6	102	877,172	8,600	94.12%
MARSHALL	0	0	1	1	8,947	8,947	0.00%
MAYES	1	0	1	2	1,325	663	50.00%
MURRAY	4	0	12	16	59,112	3,695	25.00%
MUSKOGEE	11	5	8	24	45,666	1,903	66.67%
NOBLE	28	3	20	51	184,940	3,626	60.78%
NOWATA	24	16	0	40	37,870	947	100.00%
OKFUSKEE	21	17	19	57	195,713	3,434	66.67%
OKLAHOMA	35	10	20	65	425,805	6,551	69.23%
OKMULGEE	18	11	13	42	96,124	2,289	69.05%
OSAGE	67	4	23	94	185,896	1,978	75.53%
OTTAWA	0	0	0	0	0	0	0.00%
PAWNEE	15	0	6	21	65,517	3,120	71.43%
PAYNE	27	1	28	56	216,374	3,864	50.00%
PITTSBURG	0	46	9	55	304,351	5,534	83.64%
PONTOTOC	10	1	9	20	57,316	2,866	55.00%
POTTAWATOMIE	30	0	39	69	340,104	4,929	43.48%
PUSHMATAHA	0	0	0	0	0	0	0.00%
ROGER MILLS	8	39	18	65	918,889	14,137	72.31%
ROGERS	18	0	2	20	14,301	715	90.00%
SEMINOLE	43	9	35	87	324,577	3,731	59.77%
SEQUOYAH	0	3	3	6	34,813	5,802	50.00%
STEPHENS	51	9	27	87	320,781	0	68.97%
TEXAS	10	11	23	44	281,740	6,403	47.73%
TILLMAN	0	0	3	3	9,463	3,154	0.00%
TULSA	18	19	7	44	64,230	1,460	84.09%
WAGONER	26	4	14	44	63,639	1,446	68.18%
WASHINGTON	25	9	2	36	43,750	1,215	94.44%
WASHITA	0	14	7	21	265,481	12,642	66.67%
WOODS	19	17	13	49	320,388	6,539	73.47%
WOODWARD	1	12	8	21	166,103	7,910	61.90%
TOTAL	1,022	700	830	2,552	14,275,377	5,594	67.48%
AVG./COUNTY	14	9	11	34	190,338		

COUNTY	OIL	GAS	DRY	TOTAL	FOOTAGE	AVERAGE DEPTH	SUCCESS RATIO
ADAIR	0	0	0	0	0	0	0.00%
ALFALFA	12	6	14	32	198,478	6,202	56.25%
ATOKA	1	2	2	5	29,318	5,864	60.00%
BEAVER	8	51	28	87	570,667	6,559	67.82%
BECKHAM	4	16	6	26	303,916	11,689	76.92%
BLAINE	8	15	11	34	340,196	10,006	67.65%
BRYAN	0	0	1	1	2,525	2,525	0.00%
CANADIAN	3	17	4	24	244,144	10,173	83.33%
CARTER	65	1	11	77	324,353	4,212	85.71%
CHOCTAW	0	0	0	0	0	0	0.00%
CIMARRON	1	4	5	10	44,489	4,449	50.00%
CLEVELAND	9	2	15	26	190,226	7,316	42.31%
COAL	0	6	9	15	39,863	2,658	40.00%
COMANCHE	2	4	2	8	5,050	631	75.00%
COTTON	1	0	2	3	6,184	2,061	33.33%
CRAIG	0	0	0	0	0	0	0.00%
CREEK	46	13	14	73	205,612	2,817	80.82%
CUSTER	0	15	7	22	275,060	12,503	68.18%
DELAWARE	0	0	0	0	0	0	0.00%
DEWEY	3	8	5	16	165,241	10,328	68.75%
ELLIS	2	11	8	21	198,302	9,443	61.90%
GARFIELD	10	7	5	22	145,390	6,609	77.27%
GARVIN	33	4	11	48	305,725	6,369	77.08%
GRADY	12	37	7	56	545,737	9,745	87.50%
GRANT	8	5	28	41	293,954	7,170	31.71%
GREER	0	0	0	0	0	0	0.00%
HARMON	0	0	3	3	21,818	7,273	0.00%
HARPER	3	29	21	53	343,043	6,473	60.38%
HASKELL	0	19	7	26	131,723	5,066	73.08%
HUGHES	9	29	30	68	248,096	3,648	55.88%
JACKSON	0	0	2	2	6,480	3,240	0.00%
JEFFERSON	1	0	3	4	14,576	3,644	25.00%
JOHNSTON	0	0	0	0	0	0	0.00%
KAY	20	3	13	36	126,148	3,504	63.89%
KINGFISHER	3	7	3	13	101,206	7,785	76.92%
KIOWA	4	1	6	11	17,646	1,604	45.45%
LATIMER	0	23	6	29	306,092	10,555	79.31%
LEFLORE	0	28	11	39	235,541	6,040	71.79%
LINCOLN	7	1	16	24	100,046	4,169	33.33%
LOGAN	10	5	9	24	110,020	4,584	62.50%
LOVE	5	0	5	10	78,852	7,885	50.00%

COUNTY	OIL	GAS	DRY	TOTAL	FOOTAGE	AVERAGE DEPTH	SUCCESS RATIO
MCCLAIN	12	4	4	20	206,235	10,312	80.00%
MCCURTAIN	0	0	0	0	0	0	0.00%
MCINTOSH	0	4	8	12	27,775	2,315	33.33%
MAJOR	34	19	4	57	466,545	8,185	92.98%
MARSHALL	0	0	0	0	0	0	0.00%
MAYES	34	19	4	57	466,545	8,185	92.98%
MURRAY	2	0	9	11	36,885	3,353	18.18%
MUSKOGEE	10	4	5	19	32,472	1,709	73.68%
NOBLE	21	3	8	32	125,810	3,932	75.00%
NOWATA	79	0	1	80	67,347	842	98.75%
OKFUSKEE	13	7	19	39	122,297	3,136	51.28%
OKLAHOMA	26	11	14	51	320,116	6,277	72.55%
OKMULGEE	25	14	9	48	113,634	2,367	81.25%
OSAGE	92	26	20	138	262,319	1,901	85.51%
OTTAWA	0	0	0	0	0	0	0.00%
PAWNEE	4	0	8	12	32,324	2,694	33.33%
PAYNE	13	2	25	40	144,724	3,618	37.50%
PITTSBURG	0	36	8	44	301,753	6,858	81.82%
PONTOTOC	9	0	1	10	26,682	2,668	90.00%
POTTAWATOMIE	10	0	28	38	178,864	4,707	26.32%
PUSHMATAHA	0	0	0	0	0	0	0.00%
ROGER MILLS	16	39	9	64	811,688	12,683	85.94%
ROGERS	1	2	0	3	2,877	959	100.00%
SEMINOLE	24	7	23	54	181,509	0	57.41%
SEQUOYAH	0	5	11	16	91,009	5,688	0.00%
STEPHENS	40	7	15	62	249,208	4,019	0.00%
TEXAS	7	10	27	44	262,811	5,973	38.64%
TILLMAN	0	0	2	2	8,010	4,005	0.00%
TULSA	12	9	7	28	41,640	1,487	75.00%
WAGONER	3	2	6	11	16,135	1,467	45.45%
WASHINGTON	6	4	1	11	13,182	1,198	90.91%
WASHITA	1	10	1	12	155,627	12,969	0.00%
WOODS	23	22	8	53	347,440	6,555	84.91%
WOODWARD	2	26	5	33	251,599	7,624	84.85%
TOTAL	809	661	620	2,090	11,640,779	5,570	70.33%
AVG./COUNTY	11	9	8	28	155,210		

COUNTY	OIL	GAS	DRY	TOTAL	FOOTAGE	AVERAGE DEPTH	SUCCESS RATIO
ADAIR	0	0	0	0	0	0	0.00%
ALFALFA	18	10	4	32	187,392	5,856	87.50%
ΑΤΟΚΑ	0	2	1	3	20,677	6,892	66.67%
BEAVER	8	83	14	105	689,588	6,568	86.67%
BECKHAM	4	35	1	40	365,910	9,148	97.50%
BLAINE	6	15	1	22	201,319	9,151	95.45%
BRYAN	5	0	1	6	45,150	7,525	83.33%
CADDO	14	21	2	37	387,004	10,460	94.59%
CANADIAN	7	30	8	45	468,175	10,404	82.22%
CHEROKEE	0	0	1	1	1,150	1,150	0.00%
CHOCTAW	0	0	0	0	0	0	0.00%
CLEVELAND	9	1	1	11	78,820	7,165	90.91%
COAL	1	10	4	15	53,400	3,560	73.33%
COMANCHE	2	2	0	4	15,380	3,845	100.00%
COTTON	1	0	0	1	2,303	2,303	100.00%
CRAIG	1	0	0	1	355	355	0.00%
CREEK	58	12	20	90	247,788	2,753	77.78%
CUSTER	1	23	0	24	319,568	13,315	100.00%
DELAWARE	0	0	0	0	0	0	0.00%
DEWEY	14	17	4	35	340,832	9,738	88.57%
ELLIS	1	30	3	34	351,891	10,350	91.18%
GARFIELD	29	12	4	45	280,033	6,223	91.11%
GARVIN	66	38	9	113	743,047	6,576	92.04%
GRADY	15	64	4	83	869,098	10,471	95.18%
GRANT	9	2	1	12	66,928	5,577	91.67%
GREER	1	1	0	2	2,742	1,371	100.00%
HARMON	0	0	0	0	0	0	0.00%
HARPER	8	33	9	50	335,608	6,712	82.00%
HASKELL	0	28	0	28	146,552	5,234	100.00%
HUGHES	9	53	5	67	238,819	3,564	92.54%
JACKSON	1	0	1	2	10,026	5,013	50.00%
JEFFERSON	4	0	0	4	3,720	930	100.00%
JOHNSTON	0	0	1	1	2,330	0	0.00%
KAY	26	4	10	40	147,374	3,684	75.00%
KINGFISHER	16	17	1	34	294,746	8,669	97.06%
KIOWA	9	1	0	10	14,376	1,438	100.00%
LATIMER	0	41	4	45	514,659	11,437	91.11%
LEFLORE	0	28	3	31	237,166	7,651	90.32%
LINCOLN	20	9	5	34	149,676	4,402	85.29%
LOGAN	19	14	10	43	231,482	5,383	76.74%
LOVE	3	3	1	7	42,030	6,004	85.71%

COUNTY	OIL	GAS	DRY	TOTAL	FOOTAGE	AVERAGE DEPTH	SUCCESS RATIO
MCCLAIN	28	6	4	38	387,004	10,184	89.47%
MCCURTAIN	0	0	0	0	0	0	0.00%
MCINTOSH	0	8	6	14	34,376	2,455	57.14%
MAJOR	38	31	5	74	615,355	8,316	93.24%
MARSHALL	18	6	1	25	149,131	5,965	96.00%
MAYES	1	0	1	2	1,265	633	50.00%
MURRAY	12	0	0	12	77,748	6,479	100.00%
MUSKOGEE	7	6	5	18	31,169	1,732	72.22%
NOBLE	39	5	7	51	211,948	4,156	86.27%
NOWATA	45	0	31	76	54,229	714	59.21%
OKFUSKEE	31	12	7	50	167,367	3,347	86.00%
OKLAHOMA	51	29	8	88	622,214	7,071	90.91%
OKMULGEE	37	20	4	61	119,593	1,961	93.44%
OSAGE	86	12	17	115	237,635	2,066	85.22%
OTTAWA	0	0	0	0	0	0	0.00%
PAWNEE	15	1	4	20	59,964	2,998	80.00%
PAYNE	30	4	6	40	165,411	4,135	85.00%
PITTSBURG	0	49	1	50	374,632	7,493	98.00%
PONTOTOC	9	1	4	14	47,586	3,399	71.43%
POTTAWATOMIE	33	0	7	40	178,376	0	82.50%
PUSHMATAHA	0	0	0	0	0	0	0.00%
ROGER MILLS	9	48	1	58	777,413	13,404	0.00%
ROGERS	8	0	1	9	8,534	948	88.89%
SEMINOLE	61	5	15	81	274,029	3,383	81.48%
SEQUOYAH	0	8	2	10	40,202	4,020	80.00%
STEPHENS	64	22	26	112	494,653	4,417	76.79%
TEXAS	12	16	11	39	227,966	5,845	71.79%
TILLMAN	6	0	0	6	10,086	1,681	100.00%
TULSA	18	3	3	24	40,982	1,708	87.50%
WAGONER	5	3	2	10	14,467	1,447	80.00%
WASHINGTON	29	1	18	48	60,638	1,263	62.50%
WASHITA	1	13	0	14	190,207	13,586	100.00%
WOODS	6	33	0	39	254,256	6,519	100.00%
WOODWARD	1	11	2	14	110,290	7,878	85.71%
TOTAL	1,085	992	332	2,409	14,145,840	5,872	86.22%
AVG./COUNTY	14	13	4	32	188,611		

COUNTY	OIL	GAS	DRY	TOTAL	FOOTAGE	AVERAGE DEPTH	SUCCESS RATIO
ADAIR	0	0	0	0	0	0	0.00%
ALFALFA	10	3	4	17	94,817	5,577	76.47%
ATOKA	0	1	1	2	17,322	8,661	50.00%
BEAVER	21	72	13	106	704,803	6,649	87.74%
BECKHAM	1	9	1	11	154,511	14,046	90.91%
BLAINE	8	18	3	29	266,016	9,173	89.66%
BRYAN	2	4	0	6	33,552	5,592	100.00%
CADDO	34	17	13	64	671,170	10,487	79.69%
CANADIAN	7	34	4	45	458,960	10,199	91.11%
CARTER	95	6	19	120	532,976	4,441	84.17%
CHEROKEE	0	0	1	1	415	415	0.00%
CIMARRON	0	3	1	4	18,488	4,622	75.00%
CLEVELAND	17	1	2	20	151,817	7,591	90.00%
COMANCHE	2	4	2	8	47,128	5,891	75.00%
COTTON	0	0	2	2	3,700	1,850	0.00%
CRAIG	0	0	0	0	0	0	0.00%
CREEK	38	5	9	52	160,348	3,084	82.69%
CUSTER	2	33	2	37	492,275	13,305	94.59%
DELAWARE	0	0	0	0	0	0	0.00%
DEWEY	23	21	3	47	458,392	9,753	93.62%
ELLIS	3	19	1	23	223,796	9,730	95.65%
GARFIELD	24	8	5	37	250,279	6,764	86.49%
GARVIN	73	17	14	104	676,528	6,505	86.54%
GRADY	23	47	1	71	824,644	11,615	98.59%
GRANT	10	5	0	15	84,430	5,629	100.00%
GREER	0	2	0	2	3,046	1,523	100.00%
HARMON	0	0	0	0	0	0	0.00%
HARPER	10	45	6	61	477,250	7,824	90.16%
HASKELL	0	28	2	30	140,672	4,689	93.33%
HUGHES	17	42	5	64	188,265	2,942	92.19%
JACKSON	0	0	1	1	9,100	9,100	0.00%
JEFFERSON	6	1	3	10	17,162	1,716	70.00%
JOHNSTON	0	0	0	0	0	0	0.00%
KAY	35	5	6	46	164,185	3,569	86.96%
KINGFISHER	26	11	3	40	336,021	8,401	92.50%
KIOWA	6	1	4	11	23,359	2,124	63.64%
LATIMER	0	70	14	84	972,894	11,582	83.33%
LEFLORE	0	31	4	35	239,313	6,838	88.57%
LINCOLN	25	2	5	32	142,309	4,447	84.38%
LOGAN	13	17	10	40	176,022	4,401	75.00%
LOVE	5	1	2	8	73,478	9,185	75.00%

COUNTY	OIL	GAS	DRY	TOTAL	FOOTAGE	AVERAGE DEPTH	SUCCESS RATIO
MCCLAIN	33	6	0	39	417,678	10,710	100.00%
MCCURTAIN	0	0	0	0	0	0	0.00%
MCINTOSH	0	6	0	6	14,664	2,444	100.00%
MAJOR	34	16	4	54	466,479	8,639	92.59%
MARSHALL	11	0	0	11	74,899	6,809	100.00%
MAYES	2	1	2	5	1,888	378	60.00%
MURRAY	6	1	2	9	33,449	3,717	77.78%
MUSKOGEE	0	7	0	7	9,156	1,308	100.00%
NOBLE	53	5	9	67	312,398	4,663	86.57%
NOWATA	69	0	41	110	78,218	711	62.73%
OKFUSKEE	26	12	8	46	185,194	4,026	82.61%
OKLAHOMA	39	24	5	68	462,367	6,800	92.65%
OKMULGEE	38	7	12	57	118,529	2,079	78.95%
OSAGE	0	0	0	0	0	0	0.00%
OTTAWA	0	0	0	0	0	0	0.00%
PAWNEE	8	2	1	11	30,662	2,787	90.91%
PAYNE	39	5	4	48	189,140	3,940	91.67%
PITTSBURG	0	44	2	46	315,660	6,862	95.65%
PONTOTOC	25	1	6	32	104,329	3,260	81.25%
POTTAWATOMIE		4	6	36	157,302	4,370	83.33%
PUSHMATAHA	0	0	0	0	0	0	0.00%
ROGER MILLS	4	65	2	71	948,366	13,357	97.18%
ROGERS	2	0	0	2	2,532	1,266	100.00%
SEMINOLE	44	2	9	55	182,588	3,320	83.64%
SEQUOYAH	0	11	0	11	59,455	5,405	100.00%
STEPHENS	58	20	16	94	446,796	4,753	82.98%
TEXAS	9	17	12	38	241,677	6,360	68.42%
TILLMAN	18	0	0	18	32,598	1,811	100.00%
TULSA	7	4	3	14	22,546	1,610	78.57%
WAGONER	3	3	1	7	10,303	1,472	85.71%
WASHINGTON	38	1	13	52	66,288	1,275	75.00%
WASHITA	0	16	2	18	236,046	13,114	88.89%
WOODS	9	25	20	54	342,654	6,345	62.96%
WOODWARD	3	13	1	17	125,747	7,397	94.12%
TOTAL	1,140	901	347	2,388	14,979,051	6,273	85.47%
AVG./COUNTY	15	12	5	32	199,721		

COUNTY	OIL	GAS	DRY	TOTAL	FOOTAGE	AVERAGE DEPTH	SUCCESS RATIO
ADAIR	0	0	0	0	0	0	0.00%
ALFALFA	14	7	14	35	185,477	5,299	60.00%
ATOKA	0	1	2	3	34,442	11,481	33.33%
BEAVER	11	34	19	64	418,585	6,540	70.31%
BECKHAM	3	4	5	12	158,614	13,218	58.33%
BLAINE	4	8	5	17	166,431	9,790	70.59%
BRYAN	0	0	0	0	0	0	0.00%
CADDO	14	8	8	30	257,621	8,587	73.33%
CANADIAN	3	13	3	19	180,804	9,516	84.21%
CARTER	35	3	11	49	216,172	4,412	77.55%
CHEROKEE	0	0	0	0	0	0	0.00%
CHOCTAW	0	0	0	0	0	0	0.00%
CIMARRON	1	1	4	6	25,882	4,314	33.33%
COAL	2	2	5	9	31,017	3,446	44.44%
COMANCHE	2	3	4	9	40,914	4,546	55.56%
CRAIG	0	0	0	0	0	0	0.00%
CREEK	18	2	23	43	127,305	2,961	46.51%
CUSTER	2	40	7	49	598,712	12,219	85.71%
DELAWARE	0	0	0	0	0	0	0.00%
DEWEY	3	1	3	7	62,009	8,858	57.14%
ELLIS	2	6	3	11	84,552	7,687	72.73%
GARFIELD	7	2	12	21	118,965	5,665	42.86%
GARVIN	31	6	9	46	209,492	4,554	80.43%
GRADY	9	19	10	38	384,665	10,123	73.68%
GRANT	4	3	12	19	104,896	5,521	36.84%
GREER	0	1	0	1	1,613	1,613	100.00%
HARMON	0	0	2	2	9,968	4,984	0.00%
HARPER	2	5	9	16	114,607	7,163	43.75%
HASKELL	0	24	6	30	101,535	3,385	80.00%
HUGHES	13	29	23	65	185,085	2,847	64.62%
JACKSON	0	0	2	2	13,602	6,801	0.00%
JEFFERSON	4	3	8	15	27,295	1,820	46.67%
JOHNSTON	0	0	1	1	10,594	10,594	0.00%
KAY	20	3	11	34	123,010	3,618	67.65%
KINGFISHER	8	1	3	12	89,495	7,458	75.00%
KIOWA	4	0	3	7	13,060	1,866	57.14%
LATIMER	0	28	17	45	521,951	11,599	62.22%
LEFLORE	1	10	7	18	94,302	5,239	61.11%
LINCOLN	17	2	10	29	118,116	4,073	65.52%
LOGAN	14	8	12	34	169,616	4,989	64.71%
LOVE	3	0	2	5	26,063	5,213	60.00%

COUNTY	OIL	GAS	DRY	TOTAL	FOOTAGE	AVERAGE DEPTH	SUCCESS RATIO
MCCLAIN	5	2	2	9	76,383	8,487	77.78%
MCCURTAIN	0	0	1	1	467	467	0.00%
MCINTOSH	0	7	7	14	36,191	2,585	50.00%
MAJOR	24	17	7	48	410,631	8,555	85.42%
MARSHALL	2	0	2	4	22,955	5,739	50.00%
MAYES	0	0	0	0	0	0	0.00%
MURRAY	4	0	4	8	28,412	3,552	50.00%
MUSKOGEE	1	2	9	12	19,848	1,654	25.00%
NOBLE	27	4	15	46	166,442	3,618	67.39%
NOWATA	8	1	0	9	6,617	735	100.00%
OKFUSKEE	27	2	14	43	148,412	3,451	67.44%
OKLAHOMA	11	17	14	42	260,418	6,200	66.67%
OKMULGEE	19	5	27	51	111,865	2,193	47.06%
OSAGE	62	8	12	82	161,521	1,970	85.37%
OTTAWA	0	0	0	0	0	0	0.00%
PAWNEE	20	0	9	29	84,843	2,926	68.97%
PAYNE	25	2	29	56	202,484	3,616	48.21%
PITTSBURG	0	24	11	35	156,744	4,478	68.57%
PONTOTOC	9	1	4	14	29,247	2,089	71.43%
POTTAWATOMIE	18	2	22	42	176,241	4,196	47.62%
PUSHMATAHA	0	0	0	0	0	0	0.00%
ROGER MILLS	1	48	10	59	769,155	13,037	83.05%
ROGERS	1	0	1	2	1,750	875	50.00%
SEMINOLE	24	4	16	44	144,309	3,280	63.64%
SEQUOYAH	0	9	3	12	50,767	4,231	75.00%
STEPHENS	33	11	12	56	208,308	3,720	78.57%
TEXAS	12	9	15	36	220,210	6,117	58.33%
TILLMAN	2	0	5	7	32,962	4,709	28.57%
TULSA	2	1	1	4	6,843	1,711	75.00%
WAGONER	3	2	0	5	9,071	1,814	100.00%
WASHINGTON	14	0	0	14	17,612	1,258	100.00%
WASHITA	0	6	1	7	94,991	13,570	85.71%
WOODS	4	20	11	35	201,266	5,750	68.57%
WOODWARD	5	9	10	24	186,836	7,785	58.33%
TOTAL	614	490	549	1,653	9,070,268	5,487	66.79%
AVG./COUNTY	8	7	7	22	120,937		

COUNTY	OIL	GAS	DRY	TOTAL	FOOTAGE	AVERAGE DEPTH	SUCCESS RATIO
ADAIR	0	0	0	0	0	0	0.00%
ALFALFA	10	7	2	19	114,263	6,014	89.47%
ATOKA	0	0	1	1	21,229	21,229	0.00%
BEAVER	11	56	23	90	642,648	7,141	74.44%
BECKHAM	10	19	1	30	285,085	9,503	96.67%
BLAINE	5	23	0	28	270,893	9,675	100.00%
BRYAN	1	0	0	1	6,415	6,415	100.00%
CADDO	20	17	13	50	470,127	9,403	74.00%
CANADIAN	5	31	4	40	408,921	10,223	90.00%
CARTER	86	13	85	184	816,789	4,439	53.80%
CHEROKEE	0	0	0	0	0	0	0.00%
CHOCTAW	0	0	0	0	0	0	0.00%
CIMARRON	7	3	1	11	51,913	4,719	90.91%
CLEVELAND	10	1	4	15	105,349	7,023	73.33%
COAL	1	11	3	15	68,782	4,585	80.00%
COTTON	6	0	1	7	24,618	3,517	85.71%
CRAIG	0	0	0	0	0	0	0.00%
CUSTER	2	72	1	75	962,549	12,834	98.67%
DELAWARE	0	0	0	0	0	0	0.00%
DEWEY	4	17	1	22	216,174	9,826	95.45%
ELLIS	2	21	3	26	239,207	9,200	88.46%
GARFIELD	15	10	6	31	187,861	6,060	80.65%
GARVIN	63	15	11	89	688,276	7,733	87.64%
GRADY	49	61	13	123	1,345,867	10,942	89.43%
GRANT	3	1	3	7	36,811	5,259	57.14%
GREER	1	0	0	1	1,392	1,392	100.00%
HARMON	0	0	0	0	0	0	0.00%
HARPER	4	33	3	40	271,731	6,793	92.50%
HASKELL	0	39	0	39	105,963	2,717	100.00%
HUGHES	11	29	8	48	157,239	3,276	83.33%
JACKSON	0	0	0	0	0	0	0.00%
JEFFERSON	0	0	0	0	0	0	0.00%
JOHNSTON	0	0	0	0	0	0	0.00%
KAY	17	6	8	31	106,782	3,445	74.19%
KINGFISHER	6	12	5	23	202,168	8,790	78.26%
KIOWA	2	0	1	3	2,646	882	66.67%
LATIMER	0	51	2	53	466,956	8,810	96.23%
LEFLORE	0	42	1	43	258,974	6,023	97.67%
LINCOLN	31	7	5	43	185,605	4,316	88.37%
LOGAN	23	11	4	38	213,737	5,625	89.47%
LOVE	4	2	0	6	47,088	7,848	100.00%

COUNTY	OIL	GAS	DRY	TOTAL	FOOTAGE	AVERAGE DEPTH	SUCCESS RATIO
MCCLAIN	21	7	2	30	303,252	10,108	93.33%
MCCURTAIN	0	0	0	0	0	0	0.00%
MCINTOSH	0	4	0	4	9,968	2,492	100.00%
MAJOR	48	39	9	96	863,217	8,992	90.63%
MARSHALL	2	4	1	7	45,842	6,549	85.71%
MAYES	0	0	1	1	703	703	0.00%
MURRAY	1	0	1	2	6,210	3,105	50.00%
MUSKOGEE	3	4	0	7	12,087	1,727	100.00%
NOBLE	24	6	5	35	143,071	4,088	85.71%
NOWATA	6	0	2	8	7,466	933	75.00%
OKFUSKEE	33	7	2	42	138,971	3,309	95.24%
OKLAHOMA	16	22	19	57	382,809	6,716	66.67%
OKMULGEE	15	8	1	24	48,480	2,020	95.83%
OSAGE	1	0	0	1	2,859	2,859	100.00%
OTTAWA	0	0	0	0	0	0	0.00%
PAWNEE	9	2	0	11	34,383	3,126	100.00%
PAYNE	29	3	6	38	139,921	3,682	84.21%
PITTSBURG	0	53	1	54	274,610	5,085	98.15%
PONTOTOC	34	0	7	41	161,380	3,936	82.93%
POTTAWATOMIE	18	1	2	21	93,394	4,447	90.48%
PUSHMATAHA	0	0	0	0	0	0	0.00%
ROGER MILLS	10	91	0	101	1,289,756	12,770	100.00%
ROGERS	2	6	1	9	10,530	1,170	88.89%
SEMINOLE	21	3	12	36	116,613	3,239	66.67%
SEQUOYAH	0	4	0	4	21,216	5,304	100.00%
STEPHENS	44	20	10	74	435,826	5,890	86.49%
TEXAS	9	21	10	40	236,491	5,912	75.00%
TILLMAN	0	0	0	0	0	0	0.00%
TULSA	5	0	1	6	12,790	2,132	83.33%
WAGONER	4	1	2	7	12,658	1,808	71.43%
WASHINGTON	20	0	3	23	36,170	1,573	86.96%
WASHITA	0	28	0	28	383,740	13,705	100.00%
WOODS	22	29	8	59	369,839	6,268	86.44%
WOODWARD	5	23	2	30	227,569	7,586	93.33%
TOTAL	811	996	321	2,128	14,805,879	6,958	84.92%
AVG./COUNTY	11	13	4	2,120	197,412	0,000	0 1.02 /0

COUNTY	OIL	GAS	DRY	TOTAL	FOOTAGE	AVERAGE DEPTH	SUCCESS RATIO
ADAIR	0	0	0	0	0	0	0.00%
ALFALFA	12	8	9	29	169,216	5,835	68.97%
ATOKA	0	0	0	0	0	0	0.00%
BEAVER	17	59	12	88	656,871	7,464	86.36%
BECKHAM	2	20	1	23	293,504	12,761	95.65%
BLAINE	2	28	4	34	329,070	9,679	88.24%
BRYAN	0	1	0	1	2,238	2,238	100.00%
CADDO	12	33	1	46	533,376	11,595	97.83%
CANADIAN	2	28	4	34	356,930	10,498	88.24%
CARTER	87	9	4	100	495,793	4,958	96.00%
CHEROKEE	0	0	0	0	0	0	0.00%
CHOCTAW	0	0	0	0	0	0	0.00%
CIMARRON	3	1	1	5	23,425	4,685	80.00%
CLEVELAND	4	2	2	8	62,948	7,869	75.00%
COAL	1	11	2	14	49,999	3,571	85.71%
COMANCHE	4	14	1	19	106,417	5,601	94.74%
COTTON	1	0	1	2	3,256	1,628	50.00%
CREEK	14	7	2	23	62,197	2,704	91.30%
CUSTER	0	28	4	32	417,860	13,058	87.50%
DEWEY	3	20	1	24	260,299	10,846	95.83%
ELLIS	1	26	4	31	269,244	8,685	87.10%
GARFIELD	11	10	3	24	159,688	6,654	87.50%
GARVIN	46	14	3	63	506,858	8,045	95.24%
GRADY	34	41	2	77	926,718	12,035	97.40%
GRANT	3	3	3	9	49,212	5,468	66.67%
GREER	0	0	0	0	0	0	0.00%
HARMON	0	0	0	0	0	0	0.00%
HARPER	3	35	9	47	331,410	7,051	80.85%
HASKELL	0	32		32	140,416	4,388	100.00%
HUGHES	2	29	3	34	111,507	3,280	91.18%
JACKSON	1	0	0	1	9,002	9,002	100.00%
JEFFERSON	0	0	0	0	0	0	0.00%
JOHNSTON	1	0	0	1	4,649	4,649	100.00%
KAY	7	1	0	8	29,490	3,686	100.00%
KINGFISHER	16	11	0	27	212,473	7,869	100.00%
KIOWA	1	0	3	4	1,939	485	25.00%
LATIMER	0	28	0	28	261,156	9,327	100.00%
LEFLORE	0	26	1	27	154,260	5,713	96.30%
LINCOLN	18	8	2	28	122,240	4,366	92.86%
LOGAN	6	8	8	22	130,036	5,911	63.64%
LOVE	5	1	0	6	61,690	10,282	100.00%

COUNTY	OIL	GAS	DRY	TOTAL	FOOTAGE	AVERAGE DEPTH	SUCCESS RATIO
MCCLAIN	15	2	1	18	191,023	10,612	94.44%
MCCURTAIN	0	0	0	0	0	0	0.00%
MCINTOSH	0	5	1	6	17,045	2,841	83.33%
MAJOR	39	52	3	94	821,002	8,734	96.81%
MARSHALL	3	3	0	6	34,383	5,731	100.00%
MAYES	0	0	0	0	0	0	0.00%
MURRAY	1	1	1	3	5,077	1,692	66.67%
MUSKOGEE	0	2	0	2	2,760	1,380	100.00%
NOBLE	15	7	7	29	104,168	3,592	75.86%
NOWATA	0	1	0	1	980	980	100.00%
OKFUSKEE	18	9	2	29	101,951	3,516	93.10%
OKLAHOMA	18	16	7	41	270,318	6,593	82.93%
OKMULGEE	10	2	2	14	33,634	2,402	85.71%
OSAGE	0	0	0	0	0	0	0.00%
OTTAWA	0	0	0	0	0	0	0.00%
PAWNEE	3	0	1	4	8,259	2,065	75.00%
PAYNE	27	1	6	34	132,476	3,896	82.35%
PITTSBURG	0	57	3	60	349,287	5,821	95.00%
PONTOTOC	9	2	2	13	49,955	3,843	84.62%
POTTAWATOMIE	17	0	3	20	89,810	4,491	85.00%
PUSHMATAHA	0	0	0	0	0	0	0.00%
ROGER MILLS	1	61	2	64	830,471	12,976	96.88%
ROGERS	0	0	0	0	0	0	0.00%
SEMINOLE	11	6	4	21	78,731	3,749	80.95%
SEQUOYAH	0	4	0	4	21,112	5,278	100.00%
STEPHENS	33	27	6	66	396,951	6,014	90.91%
TEXAS	3	21	10	34	203,907	5,997	70.59%
TILLMAN	0	0	0	0	0	0	0.00%
TULSA	2	0	0	2	4,422	2,211	100.00%
WAGONER	0	1	2	3	4,605	1,535	33.33%
WASHINGTON	2	3	0	5	6,733	1,347	100.00%
WASHITA	0	11	1	12	171,892	14,324	91.67%
WOODS	9	21	5	35	236,827	6,766	85.71%
WOODWARD	4	29	4	37	284,649	7,693	89.19%
TOTAL	559	886	163	1,608	11,757,815	7,312	89.86%
AVG./COUNTY	7	12	2	21	156,771		

COUNTY	OIL	GAS	DRY	TOTAL	FOOTAGE	AVERAGE DEPTH	SUCCESS RATIO
ADAIR	0	0	0	0	0	0	0.00%
ALFALFA	10	10	2	22	131,834	5,992	90.91%
ATOKA	0	1	1	2	7,840	3,920	50.00%
BEAVER	13	57	4	74	541,833	7,322	94.59%
BECKHAM	0	18	3	21	262,108	12,481	85.71%
BLAINE	3	25	5	33	314,749	9,538	84.85%
BRYAN	0	1	0	1	5,081	5,081	100.00%
CADDO	6	16	1	23	303,657	13,202	95.65%
CANADIAN	4	19	1	24	253,725	10,572	95.83%
CARTER	66	1	20	87	330,197	3,795	77.01%
CHEROKEE	0	0	0	0	0	0	0.00%
CHOCTAW	0	0	0	0	0	0	0.00%
CIMARRON	3	0	0	3	14,370	4,790	100.00%
CLEVELAND	3	0	3	6	42,480	7,080	50.00%
COAL	4	0	3	7	33,555	4,794	57.14%
COMANCHE	2	5	0	7	62,876	8,982	100.00%
COTTON	1	0	1	2	3,534	1,767	50.00%
CRAIG	0	0	0	0	0	0	0.00%
CREEK	18	5	6	29	80,078	2,761	79.31%
DELAWARE	0	0	0	0	0	0	0.00%
DEWEY	4	16	2	22	75,042	3,411	90.91%
GARFIELD	10	3	2	15	103,551	6,903	86.67%
GARVIN	59	11	16	86	673,364	7,830	81.40%
GRADY	27	39	9	75	897,872	11,972	88.00%
GRANT	3	2	2	7	45,214	6,459	71.43%
GREER	0	0	0	0	0	0	0.00%
HARMON	0	0	0	0	0	0	0.00%
HARPER	1	25	1	27	205,260	7,602	96.30%
HASKELL	1	30	3	34	196,478	5,779	91.18%
HUGHES	2	13	2	17	66,606	3,918	88.24%
JACKSON	1	0	2	3	32,641	10,880	33.33%
JEFFERSON	0	0	0	0	0	0	0.00%
JOHNSTON	0	0	0	0	0	0	0.00%
KAY	10	1	2	13	56,494	4,346	84.62%
KINGFISHER	16	9	4	29	235,795	8,131	86.21%
KIOWA	2	0	0	2	904	452	100.00%
LATIMER	0	36	2	38	288,486	7,592	94.74%
LEFLORE	0	18	5	23	158,473	6,890	78.26%
LINCOLN	12	5	3	20	89,407	4,470	85.00%
LOGAN	22	4	5	31	189,103	6,100	83.87%
LOVE	1	1	1	3	24,700	8,233	66.67%

COUNTY	OIL	GAS	DRY	TOTAL	FOOTAGE	AVERAGE DEPTH	SUCCESS RATIO
MCCLAIN	13	1	1	15	171,064	11,404	93.33%
MCCURTAIN	0	0	0	0	0	0	0.00%
MCINTOSH	0	6	1	7	14,438	2,063	85.71%
MAJOR	28	57	0	85	723,182	8,508	100.00%
MARSHALL	3	3	0	6	31,632	5,272	100.00%
MAYES	0	0	0	0	0	0	0.00%
MURRAY	3	1	5	9	31,283	3,476	44.44%
MUSKOGEE	0	0	1	1	2,180	2,180	0.00%
NOBLE	8	4	4	16	68,674	4,292	75.00%
NOWATA	2	6	0	8	10,004	1,251	100.00%
OKFUSKEE	10	3	5	18	57,613	3,201	72.22%
OKLAHOMA	14	2	4	20	132,980	6,649	80.00%
OKMULGEE	4	5	3	12	36,254	3,021	75.00%
OSAGE	0	1	0	1	3,551	3,551	100.00%
OTTAWA	0	0	0	0	0	0	0.00%
PAWNEE	0	0	2	2	6,874	3,437	0.00%
PAYNE	18	2	7	27	101,958	3,776	74.07%
PITTSBURG	0	45	2	47	254,799	5,421	95.74%
PONTOTOC	10	0	7	17	57,577	3,387	58.82%
POTTAWATOMIE	12	1	5	18	78,325	4,351	72.22%
PUSHMATAHA	0	0	0	0	0	0	0.00%
ROGER MILLS	2	51	4	57	764,781	13,417	92.98%
ROGERS	0	0	0	0	0	0	0.00%
SEMINOLE	13	1	5	19	115,115	6,059	73.68%
SEQUOYAH	0	2	0	2	8,104	4,052	100.00%
STEPHENS	34	19	4	57	362,466	6,359	92.98%
TEXAS	9	12	32	53	303,850	5,733	39.62%
TILLMAN	0	0	0	0	0	0	0.00%
TULSA	2	1	0	3	5,722	1,907	100.00%
WAGONER	3	0	1	4	5,192	1,298	75.00%
WASHINGTON	2	11	0	13	16,037	1,234	100.00%
WASHITA	0	28	1	29	398,150	13,729	96.55%
WOODS	8	11	1	20	128,004	6,400	95.00%
WOODWARD	2	21	3	26	187,837	7,225	88.46%
					·		
TOTAL	504	665	209	1,378	9,804,953	7,115	84.83%
AVG./COUNTY	7	9	3	18	130,733		

COUNTY	OIL	GAS	DRY	TOTAL	FOOTAGE	AVERAGE DEPTH	SUCCESS RATIO
ADAIR	0	0	0	0	0	0	0.00%
ALFALFA	7	5	4	16	95,491	5,968	75.00%
ATOKA	0	3	1	4	16,158	4,040	75.00%
BEAVER	12	60	7	79	523,887	6,631	91.14%
BECKHAM	4	27	1	32	342,834	10,714	96.88%
BLAINE	8	31	3	42	404,038	9,620	92.86%
BRYAN	2	0	0	2	12,612	6,306	100.00%
CADDO	7	26	6	39	477,009	12,231	84.62%
CANADIAN	3	20	3	26	266,739	10,259	88.46%
CARTER	50	4	34	88	406,102	4,615	61.36%
CHEROKEE	0	0	0	0	0	0	0.00%
CHOCTAW	0	0	0	0	0	0	0.00%
CIMARRON	3	1	1	5	23,119	4,624	80.00%
CLEVELAND	1	0	1	2	8,372	4,186	50.00%
COAL	1	2	0	3	19,400	6,467	100.00%
COMANCHE	3	4	1	8	36,446	4,556	87.50%
COTTON	0	0	0	0	0	0	0.00%
CRAIG	0	0	0	0	0	0	0.00%
CREEK	19	3	8	30	86,172	2,872	73.33%
CUSTER	3	25	1	29	381,838	13,167	96.55%
DELAWARE	0	0	0	0	0	0	0.00%
ELLIS	5	21	2	28	240,311	8,583	92.86%
GARFIELD	14	4	2	20	115,838	5,792	90.00%
GRADY	26	22	12	60	672,531	11,209	80.00%
GRANT	4	2	0	6	33,516	5,586	100.00%
GREER	0	0	0	0	0	0	0.00%
HARMON	0	0	0	0	0	0	0.00%
HARPER	0	43	0	43	377,325	8,775	100.00%
HASKELL	0	12	3	15	63,738	4,249	80.00%
HUGHES	4	14	1	19	59,520	3,133	94.74%
JACKSON	3	0	0	3	23,139	7,713	100.00%
JEFFERSON	0	0	0	0	0	0	0.00%
JOHNSTON	0	0	0	0	0	0	0.00%
KAY	2	0	3	5	21,642	4,328	40.00%
KINGFISHER	10	10	5	25	198,944	7,958	80.00%
KIOWA	5	0	1	6	2,830	472	83.33%
LATIMER	0	54	2	56	523,686	9,352	96.43%
LEFLORE	0	19	0	19	74,936	3,944	100.00%
LINCOLN	10	7	14	31	145,000	4,677	54.84%
LOGAN	14	4	10	28	149,366	5,335	64.29%
LOVE	2	3	0	5	54,812	10,962	100.00%

COUNTY	OIL	GAS	DRY	TOTAL	FOOTAGE	AVERAGE DEPTH	SUCCESS RATIO
MCCLAIN	5	3	2	10	102,455	10,246	80.00%
MCCURTAIN	0	0	0	0	0	0	0.00%
MCINTOSH	0	11	0	11	18,964	1,724	100.00%
MAJOR	23	46	4	73	620,002	8,493	94.52%
MARSHALL	0	0	0	0	0	0	0.00%
MAYES	0	0	0	0	0	0	0.00%
MURRAY	1	0	5	6	30,080	5,013	16.67%
MUSKOGEE	1	0	0	1	2,970	2,970	100.00%
NOBLE	9	11	13	33	110,805	3,358	60.61%
NOWATA	1	8	1	10	10,636	1,064	90.00%
OKFUSKEE	9	1	3	13	42,533	3,272	76.92%
OKLAHOMA	12	4	10	26	172,027	6,616	61.54%
OKMULGEE	1	2	0	3	7,030	2,343	100.00%
OSAGE	0	0	0	0	0	0	0.00%
OTTAWA	0	0	0	0	0	0	0.00%
PAWNEE	4	2	5	11	35,774	3,252	54.55%
PAYNE	18	3	1	22	82,248	3,739	95.45%
PITTSBURG	0	47	0	47	263,623	5,609	100.00%
PONTOTOC	4	0	14	18	64,262	3,570	22.22%
POTTAWATOMIE	9	0	8	17	81,572	4,798	52.94%
PUSHMATAHA	0	0	0	0	0	0	0.00%
ROGER MILLS	1	44	1	46	579,789	12,604	97.83%
ROGERS	0	0	1	1	2,127	2,127	0.00%
SEMINOLE	16	1	6	23	75,124	3,266	73.91%
SEQUOYAH	0	7	0	7	22,778	3,254	100.00%
STEPHENS	49	16	14	79	563,943	7,139	82.28%
TEXAS	10	21	9	40	225,384	5,635	77.50%
TILLMAN	0	0	0	0	0	0	0.00%
TULSA	0	0	1	1	1,188	1,188	0.00%
WAGONER	1	0	2	3	4,374	1,458	33.33%
WASHINGTON	0	18	1	19	21,765	1,146	94.74%
WASHITA	1	33	0	34	411,838	12,113	100.00%
WOODS	4	20	3	27	160,662	5,950	88.89%
WOODWARD	0	27	0	27	200,529	7,427	100.00%
TOTAL	401	751	230	1,382	9,771,833	7,071	83.36%
AVG./COUNTY	5	10	3	18	130,291		

COUNTY	OIL	GAS	DRY	TOTAL	FOOTAGE	AVERAGE DEPTH	SUCCESS RATIO
ADAIR	0	0	0	0	0	0	0.00%
ALFALFA	4	2	4	10	58,339	5,834	60.00%
ATOKA	0	4	0	4	24,836	6,209	100.00%
BEAVER	6	47	3	56	391,940	6,999	94.64%
BECKHAM	3	21	3	27	328,260	12,158	88.89%
BLAINE	4	37	4	45	374,950	8,332	91.11%
BRYAN	0	0	0	0	0	0	0.00%
CADDO	14	42	5	61	731,868	11,998	91.80%
CANADIAN	4	13	3	20	195,188	9,759	85.00%
CARTER	66	3	12	81	318,093	3,927	85.19%
CHEROKEE	0	0	0	0	0	0	0.00%
CHOCTAW	0	0	0	0	0	0	0.00%
CIMARRON	1	2	1	4	16,192	4,048	75.00%
CLEVELAND	7	1	1	9	59,071	6,563	88.89%
COAL	1	3	0	4	30,158	7,540	100.00%
COMANCHE	2	4	4	10	61,780	6,178	60.00%
COTTON	0	0	0	0	0	0	0.00%
CRAIG	0	0	0	0	0	0	0.00%
CREEK	17	2	7	26	77,124	2,966	73.08%
CUSTER	0	40	2	42	541,330	12,889	95.24%
DELAWARE	0	0	0	0	0	0	0.00%
DEWEY	5	22	3	30	310,275	10,343	90.00%
ELLIS	6	42	1	49	433,106	8,839	97.96%
GARVIN	39	6	4	49	389,504	7,949	91.84%
GRADY	20	31	9	60	678,768	11,313	85.00%
GREER	0	2	1	3	4,524	1,508	66.67%
HARMON	0	0	0	0	0	0	0.00%
HARPER	5	30	0	35	257,290	7,351	100.00%
HASKELL	0	27	0	27	93,420	3,460	100.00%
HUGHES	4	9	2	15	49,556	3,304	86.67%
JACKSON	1	0	0	1	8,452	8,452	100.00%
JEFFERSON	2	0	0	2	18,594	9,297	100.00%
JOHNSTON	0	0	0	0	0	0	0.00%
KAY	5	5	3	13	33,278	2,560	76.92%
KINGFISHER	7	19	6	32	275,331	8,604	81.25%
KIOWA	1	8	0	9	69,660	7,740	100.00%
LATIMER	0	44	1	45	441,895	9,820	97.78%
LEFLORE	0	17	0	17	85,935	5,055	100.00%
LINCOLN	10	1	6	17	74,077	4,357	64.71%
LOGAN	14	12	6	32	181,404	5,669	81.25%
LOVE	4	4	0	8	51,336	6,417	100.00%

COUNTY	OIL	GAS	DRY	TOTAL	FOOTAGE	AVERAGE DEPTH	SUCCESS RATIO
MCCLAIN	5	3	1	9	97,210	10,801	88.89%
MCCURTAIN	0	0	0	0	0	0	0.00%
MCINTOSH	0	15	0	15	35,505	2,367	100.00%
MAJOR	33	57	1	91	765,860	8,416	98.90%
MARSHALL	0	0	0	0	0	0	0.00%
MAYES	0	0	0	0	0	0	0.00%
MURRAY	0	0	1	1	3,020	3,020	0.00%
MUSKOGEE	0	0	0	0	0	0	0.00%
NOBLE	30	14	13	57	167,004	2,930	77.19%
NOWATA	1	13	0	14	16,633	1,188	100.00%
OKFUSKEE	20	7	1	28	87,328	3,119	96.43%
OKLAHOMA	10	8	7	25	155,642	6,226	72.00%
OKMULGEE	3	5	1	9	17,704	1,967	88.89%
OSAGE	0	0	0	0	0	0	0.00%
OTTAWA	0	0	0	0	0	0	0.00%
PAWNEE	0	0	0	0	0	0	0.00%
PAYNE	15	3	7	25	98,988	3,960	72.00%
PITTSBURG	0	53	2	55	303,248	5,514	96.36%
PONTOTOC	4	2	2	8	9,768	1,221	75.00%
POTTAWATOMIE	7	0	4	11	51,104	4,646	63.64%
PUSHMATAHA	0	0	0	0	0	0	0.00%
ROGER MILLS	1	58	0	59	783,236	13,275	100.00%
ROGERS	0	6	1	7	8,616	1,231	0.00%
SEMINOLE	18	1	8	27	112,980	4,184	70.37%
SEQUOYAH	0	8	0	8	32,744	4,093	100.00%
STEPHENS	23	22	4	49	374,481	7,642	91.84%
TEXAS	22	69	11	102	545,733	5,350	89.22%
TILLMAN	0	0	0	0	0	0	0.00%
TULSA	0	5	0	5	6,860	1,372	100.00%
WAGONER	1	0	0	1	1,490	1,490	100.00%
WASHINGTON	5	5	13	23	30,295	1,317	43.48%
WASHITA	1	32	0	33	434,500	13,167	100.00%
WOODS	5	27	5	37	238,004	6,433	86.49%
WOODWARD	6	45	3	54	402,741	7,458	94.44%
TOTAL	462	958	176	1,596	11,446,228	7,172	88.97%
AVG./COUNTY	402	958	2	1,590	152,616	1,172	00.9776
	0	13	۷	21	152,010		

COUNTY	OIL	GAS	DRY	TOTAL	FOOTAGE	AVERAGE DEPTH	SUCCESS RATIO
ADAIR	0	0	0	0	0	0	0.00%
ALFALFA	1	4	0	5	31,490	6,298	100.00%
ΑΤΟΚΑ	0	2	0	2	22,020	11,010	100.00%
BEAVER	7	49	3	59	483,249	8,191	94.92%
BECKHAM	0	19	2	21	275,063	13,098	90.48%
BLAINE	2	39	1	42	406,931	9,689	97.62%
BRYAN	1	1	1	3	22,010	7,337	0.00%
CADDO	17	30	7	54	650,661	12,049	87.04%
CANADIAN	8	34	9	51	515,458	10,107	82.35%
CARTER	34	12	8	54	244,694	4,531	85.19%
CHEROKEE	0	0	0	0	0	0	0.00%
CHOCTAW	0	0	0	0	0	0	0.00%
CIMARRON	2	2	1	5	22,584	4,517	80.00%
CLEVELAND	1	0	0	1	6,325	6,325	100.00%
COAL	1	7	2	10	45,131	4,513	80.00%
COMANCHE	0	4	0	4	19,080	4,770	100.00%
COTTON	1	1	0	2	3,795	1,898	0.00%
CRAIG	0	3	0	3	1,812	604	0.00%
CREEK	10	6	4	20	54,265	2,713	80.00%
CUSTER	4	56	4	64	818,996	12,797	93.75%
DELAWARE	0	0	0	0	0	0	0.00%
DEWEY	4	39	4	47	498,352	10,603	91.49%
ELLIS	7	37	1	45	398,985	8,866	97.78%
GARFIELD	12	9	5	26	164,130	6,313	80.77%
GARVIN	55	4	5	64	548,586	8,572	92.19%
GRANT	3	12	4	19	91,593	4,821	78.95%
GREER	0	0	0	0	0	0	0.00%
HARPER	3	23	0	26	172,978	6,653	100.00%
HASKELL	0	23	0	23	79,235	3,445	100.00%
HUGHES	0	16	3	19	58,544	3,081	84.21%
JACKSON	2	0	0	2	17,900	8,950	100.00%
JEFFERSON	1	0	0	1	6,700	6,700	100.00%
JOHNSTON	1	0	0	1	9,606	9,606	100.00%
KAY	11	5	2	18	60,232	3,346	88.89%
KINGFISHER	8	10	2	20	172,064	8,603	90.00%
KIOWA	1	8	0	9	82,548	9,172	100.00%
LATIMER	0	62	1	63	507,057	8,049	98.41%
LEFLORE	0	18	0	18	116,442	6,469	100.00%
LINCOLN	25	6	4	35	169,112	4,832	88.57%
LOGAN	13	8	2	23	145,810	6,340	91.30%
LOVE	3	2	0	5	41,259	8,252	100.00%

COUNTY	OIL	GAS	DRY	TOTAL	FOOTAGE	AVERAGE DEPTH	SUCCESS RATIO
MCCLAIN	19	6	4	29	279,633	9,643	86.21%
MCCURTAIN	0	0	0	0	0	0	0.00%
MCINTOSH	0	20	1	21	52,920	2,520	95.24%
MAJOR	32	44	2	78	670,493	8,596	97.44%
MARSHALL	1	1	0	2	8,886	4,443	100.00%
MAYES	0	0	0	0	0	0	0.00%
MURRAY	2	0	0	2	6,134	3,067	100.00%
MUSKOGEE	0	0	0	0	0	0	0.00%
NOBLE	21	21	7	49	144,285	2,945	85.71%
NOWATA	0	38	0	38	45,182	1,189	100.00%
OKFUSKEE	5	6	3	14	47,011	3,358	78.57%
OKLAHOMA	7	4	7	18	121,191	6,733	61.11%
OKMULGEE	3	4	0	7	14,104	2,015	100.00%
OSAGE	0	0	0	0	0	0	0.00%
OTTAWA	0	0	0	0	0	0	0.00%
PAWNEE	0	0	0	0	0	0	0.00%
PAYNE	11	3	7	21	75,024	3,573	66.67%
PITTSBURG	0	71	3	74	391,846	5,295	95.95%
PONTOTOC	9	5	5	19	76,781	4,041	73.68%
POTTAWATOMIE	5	1	5	11	49,290	4,481	54.55%
PUSHMATAHA	0	0	0	0	0	0	0.00%
ROGER MILLS	0	61	3	64	861,098	13,455	95.31%
ROGERS	0	10	0	10	11,490	1,149	0.00%
SEMINOLE	10	1	9	20	72,268	3,613	55.00%
SEQUOYAH	0	9	3	12	49,452	4,121	75.00%
STEPHENS	22	25	7	54	381,310	7,061	87.04%
TEXAS	45	68	19	132	834,336	6,321	85.61%
TILLMAN	0	0	0	0	0	0	0.00%
TULSA	2	51	4	57	101,836	1,787	92.98%
WAGONER	3	3	0	6	6,573	1,096	100.00%
WASHINGTON	0	13	5	18	22,981	1,277	72.22%
WASHITA	4	23	3	30	376,998	12,567	90.00%
WOODS	3	26	7	36	237,661	6,602	80.56%
WOODWARD	2	41	1	44	303,563	6,899	97.73%
TOTAL	444	1,106	180	1,730	12,207,043	7,056	89.60%
AVG./COUNTY	6	1,100	2	23	162,761	7,000	00.0070

COUNTY	OIL	GAS	DRY	TOTAL	FOOTAGE	AVERAGE DEPTH	SUCCESS RATIO
ADAIR	0	0	0	0	0	0	0.00%
ALFALFA	1	1	1	3	20,663	6,888	66.67%
ATOKA	0	0	0	0	0	0	0.00%
BEAVER	4	84	1	89	622,292	6,992	98.88%
BECKHAM	4	14	3	21	257,808	12,277	85.71%
BLAINE	6	41	5	52	488,133	9,387	90.38%
BRYAN	0	0	0	0	0	0	0.00%
CADDO	3	22	2	27	355,434	13,164	92.59%
CANADIAN	7	23	3	33	345,026	10,455	90.91%
CARTER	19	11	6	36	150,890	4,191	83.33%
CHEROKEE	0	0	0	0	0	0	0.00%
CHOCTAW	0	0	0	0	0	0	0.00%
CIMARRON	0	8	2	10	44,574	4,457	80.00%
CLEVELAND	2	0	0	2	13,420	6,710	100.00%
COAL	1	3	0	4	23,787	5,947	100.00%
COMANCHE	0	5	1	6	61,757	10,293	83.33%
COTTON	0	0	0	0	0	0	0.00%
CRAIG	0	2	0	2	1,452	726	0.00%
CREEK	3	3	2	8	21,141	2,643	75.00%
CUSTER	4	37	3	44	555,724	12,630	93.18%
DELAWARE	0	0	0	0	0	0	0.00%
DEWEY	7	41	2	50	495,779	9,916	96.00%
ELLIS	4	30	1	35	341,178	9,748	97.14%
GARFIELD	5	3	2	10	58,450	5,845	80.00%
GARVIN	15	3	6	24	180,964	7,540	75.00%
GRADY	26	36	3	65	761,539	11,716	95.38%
GRANT	2	5	3	10	50,989	5,099	70.00%
GREER	0	0	0	0	0	0	0.00%
HARMON	0	0	0	0	0	0	0.00%
HARPER	0	32	0	32	230,240	7,195	100.00%
HASKELL	1	69	2	72	185,306	2,574	97.22%
HUGHES	4	11	3	18	62,142	3,452	83.33%
JACKSON	1	0	0	1	5,580	5,580	100.00%
JEFFERSON	0	0	0	0	0	0	0.00%
JOHNSTON	0	0	0	0	0	0	0.00%
KAY	6	4	3	13	24,960	1,920	76.92%
KINGFISHER	5	9	2	16	137,806	8,613	87.50%
KIOWA	2	9	2	13	123,094	9,469	84.62%
LATIMER	0	47	0	47	401,051	8,533	100.00%
LEFLORE	0	17	1	18	130,767	7,265	94.44%
LINCOLN	40	14	8	62	312,970	5,048	87.10%

COUNTY	OIL	GAS	DRY	TOTAL	FOOTAGE	AVERAGE DEPTH	SUCCESS RATIO
LOGAN	15	9	9	33	192,474	5,833	72.73%
LOVE	1	5	0	6	60,185	10,031	100.00%
MCCLAIN	5	0	1	6	60,734	10,122	83.33%
MCCURTAIN	0	0	0	0	0	0	0.00%
MCINTOSH	0	28	4	32	81,564	2,549	87.50%
MAJOR	18	44	0	62	521,408	8,410	100.00%
MARSHALL	0	0	1	1	6,550	6,550	0.00%
MAYES	0	0	0	0	0	0	0.00%
MURRAY	3	0	0	3	10,662	3,554	100.00%
MUSKOGEE	0	1	0	1	3,869	3,869	100.00%
NOBLE	11	18	3	32	68,492	2,140	90.63%
NOWATA	1	36	8	45	55,926	1,243	82.22%
OKFUSKEE	6	5	7	18	49,614	2,756	61.11%
OKLAHOMA	6	4	0	10	69,094	6,909	100.00%
OKMULGEE	0	3	0	3	5,739	1,913	100.00%
OSAGE	0	0	0	0	0	0	0.00%
OTTAWA	0	0	0	0	0	0	0.00%
PAWNEE	0	0	0	0	0	0	0.00%
PAYNE	4	2	0	6	20,290	3,382	100.00%
PITTSBURG	0	86	1	87	384,292	4,417	98.85%
PONTOTOC	3	4	6	13	30,389	2,338	53.85%
POTTAWATOMIE		0	1	5	24,740	4,948	80.00%
PUSHMATAHA	0	1	0	1	4,918	4,918	100.00%
ROGER MILLS	1	35	4	40	537,730	13,443	90.00%
ROGERS	0	2	2	4	5,265	1,316	50.00%
SEMINOLE	16	1	8	25	99,243	3,970	68.00%
SEQUOYAH	0	6	3	9	23,424	2,603	66.67%
STEPHENS	15	12	8	35	185,668	5,305	77.14%
TEXAS	11	71	23	105	566,994	5,400	78.10%
TILLMAN	0	0	0	0	0	0	0.00%
TULSA	0	28	4	32	45,910	1,435	87.50%
WAGONER	0	1	0	1	1,862	1,862	100.00%
WASHINGTON	0	11	0	11	14,729	1,339	100.00%
WASHITA	2	37	1	40	521,395	13,035	97.50%
WOODS	5	46	3	54	354,081	6,557	94.44%
WOODWARD	2	56	0	58	411,954	7,103	100.00%
TOTAL	301	1,136	164	1,601	10,884,111	6,798	89.76%
AVG./COUNTY	4	15	2	21	141,352		

COUNTY	OIL	GAS	DRY	TOTAL	FOOTAGE	AVERAGE DEPTH	SUCCESS RATIO
							INATIO
ADAIR	0	0	0	0	0	0	0.00%
ALFALFA	2	6	4	12	72,303	6,025	66.67%
ΑΤΟΚΑ	0	2		2	16,512	8,256	100.00%
BEAVER	11	108	4	123	865,441	7,036	96.75%
BECKHAM	3	36	2	41	564,443	13,767	95.12%
BLAINE	6	46	2	54	517,454	9,582	96.30%
BRYAN	0	0	0	0	0	0	0.00%
CADDO	8	30	5	43	543,706	12,644	88.37%
CANADIAN	7	36	1	44	460,422	10,464	97.73%
CARTER	24	6	21	51	176,086	3,453	58.82%
CHEROKEE	0	0	0	0	0	0	0.00%
CHOCTAW	0	0	0	0	0	0	0.00%
CIMARRON	0	7	4	11	55,170	5,015	63.64%
CLEVELAND	1	0	1	2	17,430	8,715	50.00%
COAL	2	8	3	13	75,281	5,791	76.92%
COMANCHE	0	5	0	5	25,030	5,006	100.00%
COTTON	1	0	0	1	2,340	2,340	100.00%
CRAIG	0	2	0	2	1,314	657	100.00%
CREEK	8	5	2	15	42,427	2,828	86.67%
CUSTER	0	51	4	55	718,142	13,057	92.73%
DELAWARE	0	0	0	0	0	0	0.00%
DEWEY	4	51	1	56	537,713	9,602	98.21%
ELLIS	5	50	1	56	528,042	9,429	98.21%
GARFIELD	18	8	4	30	188,382	6,279	86.67%
GARVIN	49	7	4	60	441,512	7,359	93.33%
GRADY	26	59	6	91	1,042,125	11,452	93.41%
GRANT	1	8	3	12	54,236	4,520	75.00%
GREER	0	0	0	0	0	0	0.00%
HARMON	0	0	0	0	0	0	0.00%
HARPER	3	48	1	52	370,692	7,129	98.08%
HASKELL	0	86	1	87	258,024	2,966	98.85%
HUGHES	5	13	3	21	61,433	2,925	85.71%
JACKSON	0	0	0	0	0	0	0.00%
JEFFERSON	0		0	0	0	0	0.00%
JOHNSTON	1	0	0	1	5,811	5,811	100.00%
KAY	14	1	1	16	59,722	3,733	93.75%
KINGFISHER	9	9	1	19	163,341	8,597	94.74%
KIOWA	0	5	0	5	51,490	10,298	100.00%
LATIMER	0	86	2	88	755,050	8,580	97.73%
LEFLORE	0	34	0	34	230,996	6,794	100.00%
LINCOLN	76	13	8	97	479,432	4,943	91.75%

COUNTY	OIL	GAS	DRY	TOTAL	FOOTAGE	AVERAGE DEPTH	SUCCESS RATIO
LOGAN	26	18	7	51	272,512	5,343	86.27%
LOVE	7	2	1	10	88,577	8,858	90.00%
MCCLAIN	17	4	2	23	244,509	10,631	91.30%
MCCURTAIN	0	0	0	0	0	0	0.00%
MCINTOSH	0	30	2	32	83,374	2,605	93.75%
MAJOR	24	71	0	95	805,634	8,480	100.00%
MARSHALL	0	2	0	2	10,442	5,221	100.00%
MAYES	0	0	0	0	0	0	0.00%
MURRAY	1	0	2	3	8,697	2,899	33.33%
MUSKOGEE	0	1	0	1	3,869	3,869	100.00%
NOBLE	29	23	3	55	142,561	2,592	94.55%
NOWATA	1	50	10	61	73,920	1,212	83.61%
OKFUSKEE	12	3	3	18	69,297	3,850	83.33%
OKLAHOMA	7	8	5	20	131,637	6,582	75.00%
OKMULGEE	6	7	2	15	35,883	2,392	86.67%
OSAGE	0	0	0	0	0	0	0.00%
OTTAWA	0	0	0	0	0	0	0.00%
PAWNEE	2	0	1	3	10,646	3,549	66.67%
PAYNE	14	1	2	17	60,579	3,563	88.24%
PITTSBURG	0	123	3	126	554,517	4,401	97.62%
PONTOTOC	3	3	3	9	22,794	2,533	66.67%
POTTAWATOMIE		3	1	11	46,834	4,258	90.91%
PUSHMATAHA	0	7	0	7	53,760	7,680	100.00%
ROGER MILLS	3	51	0	54	707,877	13,109	100.00%
ROGERS	1	7	0	8	8,910	1,114	100.00%
SEMINOLE	28	6	14	48	208,200	4,338	70.83%
SEQUOYAH	0	5	1	6	23,940	3,990	83.33%
STEPHENS	26	28	11	65	452,029	6,954	83.08%
TEXAS	17	106	18	141	777,406	5,514	87.23%
TILLMAN	0	0	0	0	0	0	0.00%
TULSA	0	2	2	4	5,208	1,302	50.00%
WAGONER	1	0	0	1	1,540	1,540	100.00%
WASHINGTON	2	1	3	6	8,850	1,475	50.00%
WASHITA	6	41	1	48	655,642	13,659	97.92%
WOODS	8	37	1	46	302,905	6,585	97.83%
WOODWARD	0	82	0	82	615,574	7,507	100.00%
TOTAL	532	1,548	187	2,267	15,869,625	7,000	91.75%
AVG./COUNTY	7	20	2	29	206,099		

COUNTY	OIL	GAS	DRY	TOTAL	FOOTAGE	AVERAGE DEPTH	SUCCESS RATIO
ADAIR	0	0	0	0	0	0	0.00%
ALFALFA	8	1	2	11	73,519	6,684	81.82%
ΑΤΟΚΑ	0	5	0	5	45,605	9,121	100.00%
BEAVER	20	159	14	193	1,383,734	7,170	92.75%
BECKHAM	4	39	5	48	666,412	13,884	89.58%
BLAINE	11	57	4	72	700,129	9,724	94.44%
BRYAN	0	5	2	7	35,155	5,022	71.43%
CADDO	5	47	4	56	761,196	13,593	92.86%
CANADIAN	14	55	4	73	760,742	10,421	94.52%
CARTER	41	13	26	80	213,313	2,666	67.50%
CHEROKEE	0	0	0	0	0	0	0.00%
CHOCTAW	0	0	0	0	0	0	0.00%
CIMARRON	0	6	1	7	29,116	4,159	85.71%
CLEVELAND	5	0	1	6	46,787	7,798	83.33%
COAL	0	13	0	13	81,952	6,304	100.00%
COMANCHE	3	1	2	6	23,818	3,970	66.67%
COTTON	0	0	0	0	0	0	0.00%
CRAIG	0	19	2	21	16,372	780	90.48%
CREEK	7	3	2	12	35,371	2,948	83.33%
CUSTER	0	40	2	42	560,602	13,348	95.24%
DELAWARE	0	0	0	0	0	0	0.00%
DEWEY	8	50	1	59	550,638	9,333	98.31%
ELLIS	11	52	2	65	588,274	9,050	96.92%
GARFIELD	28	12	0	40	225,756	5,644	100.00%
GARVIN	56	19	10	85	662,347	7,792	88.24%
GRADY	43	71	10	124	1,462,690	11,796	91.94%
GRANT	12	8	0	20	104,440	5,222	100.00%
GREER	0	0	0	0	0	0	0.00%
HARMON	0	0	0	0	0	0	0.00%
HARPER	3	49	3	55	394,610	7,175	94.55%
HASKELL	0	108	1	109	272,294	2,498	99.08%
HUGHES	2	26	4	32	106,715	3,335	87.50%
JACKSON	1	0	0	1	8,571	8,571	100.00%
JEFFERSON	0	0	0	0	0	0	0.00%
JOHNSTON	0	0	0	0	0	0	0.00%
KAY	5	4	3	12	41,152	3,429	75.00%
KINGFISHER	8	8	1	17	143,393	8,435	94.12%
KIOWA	0	1	0	1	10,111	10,111	100.00%
LATIMER	0	97	0	97	958,845	9,885	100.00%
LEFLORE	0	75	1	76	288,176	3,792	98.68%
LINCOLN	49	17	10	76	387,713	5,101	86.84%

		040		TOTAL	FOOTAOF	AVERAGE	SUCCESS
COUNTY	OIL	GAS	DRY	TOTAL	FOOTAGE	DEPTH	RATIO
LOGAN	35	26	10	71	392,818	5,533	85.92%
LOVE	6	0	1	7	62,974	8,996	85.71%
MCCLAIN	13	5	2	20	191,703	9,585	90.00%
MCCURTAIN	0	0	0	0	0	0	0.00%
MCINTOSH	1	35	2	38	97,649	2,570	94.74%
MAJOR	31	91	1	123	1,047,770	8,518	99.19%
MARSHALL	1	1	3	5	29,499	5,900	40.00%
MAYES	0	0	0	0	0	0	0.00%
MURRAY	0	1	0	1	4,100	4,100	100.00%
MUSKOGEE	0	3	0	3	7,065	2,355	100.00%
NOBLE	45	12	5	62	208,068	3,356	91.94%
NOWATA	6	42	5	53	60,639	1,144	90.57%
OKFUSKEE	16	18	2	36	120,398	3,344	94.44%
OKLAHOMA	11	5	5	21	135,799	6,467	76.19%
OKMULGEE	7	8	0	15	35,035	2,336	100.00%
OSAGE	0	0	0	0	0	0	0.00%
OTTAWA	0	0	0	0	0	0	0.00%
PAWNEE	1	0	1	2	8,131	4,066	50.00%
PAYNE	10	2	3	15	58,571	3,905	80.00%
PITTSBURG	0	172	4	176	796,100	4,523	97.73%
PONTOTOC	8	3	1	12	47,234	3,936	91.67%
POTTAWATOMIE	11	2	1	14	66,974	4,784	92.86%
PUSHMATAHA	0	9	2	11	102,703	9,337	81.82%
ROGER MILLS	5	79	2	86	1,131,240	13,154	97.67%
ROGERS	0	23	0	23	25,277	1,099	100.00%
SEMINOLE	36	16	10	62	267,209	4,310	83.87%
SEQUOYAH	0	10	0	10	47,830	4,783	100.00%
STEPHENS	61	38	22	121	720,676	5,956	81.82%
TEXAS	48	95	29	172	1,012,593	5,887	83.14%
TILLMAN	0	0	0	0	0	0	0.00%
TULSA	5	2	0	7	10,841	1,549	100.00%
WAGONER	0	0	1	1	780	780	0.00%
WASHINGTON	1	31	3	35	49,566	1,416	91.43%
WASHITA	7	52	4	63	822,601	13,057	93.65%
WOODS	8	58	3	69	429,049	6,218	95.65%
WOODWARD	6	116	2	124	929,404	7,495	98.39%
TOTAL	723	2,015	241	2,979	20,559,844	6,902	91.91%
AVG./COUNTY	9	26	3	39	267,011		

COUNTY	OIL	GAS	DRY	TOTAL	FOOTAGE	AVERAGE DEPTH	SUCCESS RATIO
ADAIR	0	0	0	0	0	0	0.00%
ALFALFA	6	3	4	13	74,230	5,710	69.23%
ΑΤΟΚΑ	0	0	0	0	0	0	0.00%
BEAVER	18	87	21	126	911,736	7,236	83.33%
BECKHAM	5	36	2	43	666,500	15,500	95.35%
BLAINE	14	31	8	53	510,761	9,637	84.91%
BRYAN	0	1	1	2	5,724	2,862	50.00%
CADDO	8	35	6	49	644,203	13,147	87.76%
CANADIAN	13	50	3	66	685,476	10,386	95.45%
CARTER	31	8	15	54	137,592	2,548	72.22%
CHEROKEE	0	0	0	0	0	0	0.00%
CHOCTAW	0	0	0	0	0	0	0.00%
CIMARRON	1	1	3	5	20,790	4,158	40.00%
CLEVELAND	2	0	1	3	19,344	6,448	66.67%
COAL	0	22	3	25	117,350	4,694	88.00%
COMANCHE	1	3	4	8	34,176	4,272	50.00%
COTTON	0	0	1	1	2,379	2,379	0.00%
CRAIG	0	25	0	25	19,275	771	100.00%
CREEK	1	2	8	11	32,219	2,929	27.27%
CUSTER	8	47	6	61	793,244	13,004	90.16%
DELAWARE	0	0	0	0	0	0	0.00%
DEWEY	12	23	10	45	443,025	9,845	77.78%
ELLIS	5	34	9	48	475,632	9,909	81.25%
GARFIELD	6	5	4	15	85,680	5,712	73.33%
GARVIN	20	6	13	39	275,769	7,071	66.67%
GRADY	38	34	10	82	928,158	11,319	87.80%
GRANT	11	14	5	30	141,930	4,731	83.33%
GREER	0	0	0	0	0	0	0.00%
HARMON	0	0	0	0	0	0	0.00%
HARPER	6	25	7	38	276,754	7,283	81.58%
HASKELL	0	74	8	82	267,566	3,263	90.24%
HUGHES	7	12	10	29	213,875	7,375	65.52%
JACKSON	0	0	0	0	0	0	0.00%
JEFFERSON	5	0	0	5	11,970	2,394	100.00%
JOHNSTON	1	0	0	1	4,990	4,990	100.00%
KAY	3	1	6	10	40,640	4,064	40.00%
KINGFISHER	3	9	2	14	122,458	8,747	85.71%
KIOWA	0	1	0	1	11,325	11,325	100.00%
LATIMER	0	51	4	55	562,485	10,227	92.73%
LEFLORE	0	40	10	50	294,650	5,893	80.00%
LINCOLN	19	13	6	38	182,096	4,792	84.21%

COUNTY	OIL	GAS	DRY	TOTAL	FOOTAGE	AVERAGE DEPTH	SUCCESS RATIO
LOGAN	20	14	12	46	275,540	5,990	73.91%
LOVE	6	1	3	10	79,600	7,960	70.00%
MCCLAIN	11	6	1	18	189,000	10,500	94.44%
MCCURTAIN	0	0	0	0	0	0	0.00%
MCINTOSH	0	33	10	43	108,833	2,531	76.74%
MAJOR	14	63	7	84	690,396	8,219	91.67%
MARSHALL	1	3	0	4	25,192	6,298	100.00%
MAYES	0	0	0	0	0	0	0.00%
MURRAY	2	0	2	4	14,972	3,743	50.00%
MUSKOGEE	0	1	2	3	6,954	2,318	33.33%
NOBLE	40	3	3	46	142,554	3,099	93.48%
NOWATA	0	48	2	50	59,250	1,185	96.00%
OKFUSKEE	4	7	5	16	58,096	3,631	68.75%
OKLAHOMA	8	6	11	25	175,750	7,030	56.00%
OKMULGEE	4	7	9	20	39,640	1,982	55.00%
OSAGE	0	0	0	0	0	0	0.00%
OTTAWA	0	0	0	0	0	0	0.00%
PAWNEE	0	0	0	0	0	0	0.00%
PAYNE	10	1	8	19	72,428	3,812	57.89%
PITTSBURG	0	101	17	118	536,428	4,546	85.59%
PONTOTOC	7	8	6	21	62,811	2,991	71.43%
POTTAWATOMIE	7	3	6	16	78,160	4,885	62.50%
PUSHMATAHA	0	0	1	1	8,240	8,240	0.00%
ROGER MILLS	8	74	5	87	1,148,052	13,196	94.25%
ROGERS	2	11	0	13	14,820	1,140	100.00%
SEMINOLE	9	5	2	16	72,304	4,519	87.50%
SEQUOYAH	0	4	3	7	39,354	5,622	57.14%
STEPHENS	86	18	11	115	468,970	4,078	90.43%
TEXAS	25	113	50	188	1,127,060	5,995	73.40%
TILLMAN	3	0	2	5	26,180	5,236	60.00%
TULSA	3	0	1	4	5,672	1,418	75.00%
WAGONER	0	0	0	0	0	0	0.00%
WASHINGTON	1	20	3	24	35,208	1,467	87.50%
WASHITA	3	32	3	38	474,240	12,480	92.11%
WOODS	13	62	6	81	500,418	6,178	92.59%
WOODWARD	5	79	8	92	674,728	7,334	91.30%
TOTAL	536	1,416	389	2,341	16,224,852	6,931	83.38%
AVG./COUNTY	7	18	5	30	210,712		

COUNTY	OIL	GAS	DRY	TOTAL	FOOTAGE	AVERAGE DEPTH	SUCCESS RATIO
						DEPIN	RATIO
ADAIR	0	0	0	0	0	0	0.00%
ALFALFA	1	4	1	6	35,057	5,843	83.33%
ΑΤΟΚΑ	0	0	0	0	00,007	0	0.00%
BEAVER	9	62	8	79	564,640	7,147	89.87%
BECKHAM	0	53	3	56	813,732	14,531	94.64%
BLAINE	3	37	3	43	417,033	9,698	93.02%
BRYAN	1	1	0	2	9,325	4,663	100.00%
CADDO	12	49	3	64	847,031	13,235	95.31%
CANADIAN	6	34	3	43	457,582	10,641	93.02%
CARTER	19	6	2	27	91,787	3,400	92.59%
CHEROKEE	0	0	0	0	0	0	0.00%
CHOCTAW	0	0	0	0	0	0	0.00%
CIMARRON	0	1	3	4	18,571	4,643	25.00%
CLEVELAND	1	0	0	1	9,812	9,812	100.00%
COAL	1	14	6	21	115,689	5,509	71.43%
COMANCHE	0	4	1	5	30,302	6,060	80.00%
COTTON	0	0	0	0	0	0	0.00%
CRAIG	0	11	0	11	8,365	760	100.00%
CREEK	9	0	0	9	24,788	2,754	100.00%
CUSTER	2	51	7	60	773,028	12,884	88.33%
DELAWARE	0	0	0	0	0	0	0.00%
DEWEY	14	32	6	52	531,846	10,228	88.46%
ELLIS	10	43	10	63	611,390	9,705	84.13%
GARFIELD	6	5	2	13	81,404	6,262	84.62%
GARVIN	47	8	2	57	496,098	8,703	96.49%
GRADY	21	27	6	54	628,663	11,642	88.89%
GRANT	8	26	8	42	210,571	5,014	80.95%
GREER	0	0	0	0	0	0	0.00%
HARMON	0	0	0	0	0	0	0.00%
HARPER	2	28	8	38	269,442	7,091	78.95%
HASKELL	0	112	12	124	450,723	3,635	90.32%
HUGHES	5	22	3	30	108,503	3,617	90.00%
JACKSON	1	0	1	2	14,170	7,085	50.00%
JEFFERSON	6	0	2	8	14,545	1,818	75.00%
JOHNSTON	0	0	0	0	0	0	0.00%
KAY	3	1	2	6	24,931	4,155	66.67%
KINGFISHER	5	16	0	21	183,116	8,720	100.00%
KIOWA	0	0	0	0	0	0	0.00%
LATIMER	0	58	3	61	554,801	9,095	95.08%
LEFLORE	0	68	3	71	286,083	4,029	95.77%
LINCOLN	5	18	2	25	145,161	5,806	92.00%

COUNTY	OIL	GAS	DRY	TOTAL	FOOTAGE	AVERAGE DEPTH	SUCCESS RATIO
LOGAN	9	29	3	41	238,986	5,829	92.68%
LOVE	1	1	2	4	30,048	7,512	50.00%
MCCLAIN	6	2	5	13	129,641	9,972	61.54%
MCCURTAIN	0	0	0	0	0	0	0.00%
MCINTOSH	0	22	12	34	104,041	3,060	64.71%
MAJOR	18	24	0	42	352,995	8,405	100.00%
MARSHALL	6	1	0	7	44,548	6,364	100.00%
MAYES	0	0	0	0	0	0	0.00%
MURRAY	2	0	0	2	11,313	5,657	100.00%
MUSKOGEE	1	1	3	5	7,148	1,430	40.00%
NOBLE	25	12	4	41	109,785	2,678	90.24%
NOWATA	2	66	0	68	86,371	1,270	100.00%
OKFUSKEE	1	6	3	10	25,554	2,555	70.00%
OKLAHOMA	10	3	2	15	101,830	6,789	86.67%
OKMULGEE	7	12	3	22	45,849	2,084	86.36%
OSAGE	0	0	0	0	0	0	0.00%
OTTAWA	0	0	0	0	0	0	0.00%
PAWNEE	1	2	1	4	13,642	3,411	75.00%
PAYNE	12	2	5	19	70,693	3,721	73.68%
PITTSBURG	0	134	22	156	809,549	5,189	85.90%
PONTOTOC	37	4	5	46	152,786	3,321	89.13%
POTTAWATOMIE	5	8	2	15	78,789	5,253	86.67%
PUSHMATAHA	0	0	0	0	0	0	0.00%
ROGER MILLS	3	91	7	101	1,359,726	13,463	93.07%
ROGERS	1	16	1	18	20,651	1,147	94.44%
SEMINOLE	12	6	4	22	84,381	3,836	81.82%
SEQUOYAH	0	2	1	3	19,554	6,518	66.67%
STEPHENS	41	13	1	55	393,548	7,155	98.18%
TEXAS	13	92	32	137	786,520	5,741	76.64%
TILLMAN	1	0	0	1	5,225	5,225	100.00%
TULSA	0	4	0	4	5,656	1,414	100.00%
WAGONER	0	0	1	1	1,860	1,860	0.00%
WASHINGTON	0	57	2	59	88,784	1,505	96.61%
WASHITA	2	36	5	43	532,312	12,379	88.37%
WOODS	3	42	10	55	338,485	6,154	81.82%
WOODWARD	8	90	4	102	722,798	7,086	96.08%
TOTAL	424	1,569	250	2,243	15,601,257	6,956	88.85%
AVG./COUNTY	6	20	3	29	202,614		

COUNTY	OIL	GAS	DRY	TOTAL	FOOTAGE	AVERAGE DEPTH	SUCCESS RATIO
ADAIR	0	0	0	0	0	0	0.00%
ALFALFA	3	5	0	8	51,513	6,439	100.00%
ΑΤΟΚΑ	0	3	0	3	23,268	7,756	0.00%
BEAVER	10	61	5	76	536,944	7,065	93.42%
BECKHAM	2	47	2	51	784,490	15,382	96.08%
BLAINE	6	32	2	40	378,515	9,463	95.00%
BRYAN	0	4	2	6	31,434	5,239	66.67%
CADDO	16	50	2	68	842,287	12,387	97.06%
CANADIAN	9	40	8	57	611,822	10,734	85.96%
CARTER	26	0	10	36	165,558	4,599	72.22%
CHEROKEE	0	0	0	0	0	0	0.00%
CHOCTAW	0	0	0	0	0	0	0.00%
CIMARRON	0	8	0	8	37,048	4,631	100.00%
CLEVELAND	6	0	0	6	45,996	7,666	100.00%
COAL	4	6	0	10	69,352	6,935	100.00%
COMANCHE	1	2	0	3	26,748	8,916	100.00%
COTTON	1	1	0	2	4,780	2,390	0.00%
CRAIG	0	6	0	6	4,710	785	100.00%
CREEK	2	4	2	8	25,243	3,155	75.00%
CUSTER	4	44	0	48	636,560	13,262	100.00%
DELAWARE	0	0	0	0	0	0	0.00%
DEWEY	12	21	0	33	338,202	10,249	100.00%
ELLIS	11	31	1	43	402,096	9,351	97.67%
GARFIELD	4	5	0	9	51,082	5,676	100.00%
GARVIN	25	11	5	41	341,445	8,328	87.80%
GRADY	6	40	3	49	614,781	12,547	93.88%
GRANT	5	17	2	24	121,300	5,054	91.67%
GREER	0	0	0	0	0	0	0.00%
HARMON	0	0	0	0	0	0	0.00%
HARPER	8	18	1	27	191,922	7,108	96.30%
HASKELL	1	89	1	91	395,364	4,345	98.90%
HUGHES	0	15	4	19	62,609	3,295	78.95%
JACKSON	0	0	1	1	2,300	2,300	0.00%
JEFFERSON	11	0	0	11	13,057	1,187	100.00%
JOHNSTON	0	0	0	0	0	0	0.00%
KAY	8	2	0	10	34,472	3,447	100.00%
KINGFISHER	4	16	1	21	203,580	9,694	95.24%
KIOWA	0	3	0	3	17,745	5,915	0.00%
LATIMER	0	57	2	59	604,767	10,250	96.61%
LEFLORE	0	36	0	36	208,836	5,801	100.00%
LINCOLN	9	9	3	21	109,194	5,200	85.71%

COUNTY	OIL	GAS	DRY	TOTAL	FOOTAGE	AVERAGE DEPTH	SUCCESS RATIO
LOGAN	8	22	6	36	240,041	6,668	83.33%
LOVE	2	0	0	2	19,286	9,643	100.00%
MCCLAIN	9	4	2	15	163,098	10,873	86.67%
MCCURTAIN	0	0	0	0	0	0	0.00%
MCINTOSH	0	28	1	29	83,824	2,890	96.55%
MAJOR	17	43	1	61	498,099	8,166	98.36%
MARSHALL	0	2	1	3	20,584	6,861	66.67%
MAYES	0	0	0	0	0	0	0.00%
MURRAY	0	1	0	1	4,735	4,735	100.00%
MUSKOGEE	0	2	0	2	3,090	1,545	100.00%
NOBLE	29	7	2	38	120,702	3,176	94.74%
NOWATA	1	39	1	41	52,089	1,270	97.56%
OKFUSKEE	3	5	1	9	29,404	3,267	88.89%
OKLAHOMA	5	4	0	9	61,636	6,848	100.00%
OKMULGEE	1	5	2	8	20,409	2,551	75.00%
OSAGE	0	0	0	0	0	0	0.00%
OTTAWA	0	0	0	0	0	0	0.00%
PAWNEE	0	0	2	2	7,093	3,547	0.00%
PAYNE	6	7	2	15	95,942	6,396	86.67%
PITTSBURG	1	157	3	161	913,966	5,677	98.14%
PONTOTOC	24	2	8	34	100,266	2,949	76.47%
POTTAWATOMIE	9	17	3	29	182,162	6,281	89.66%
PUSHMATAHA	0	0	0	0	0	0	0.00%
ROGER MILLS	5	101	1	107	1,463,487	13,677	99.07%
ROGERS	0	17	2	19	21,091	1,110	89.47%
SEMINOLE	21	5	6	32	133,123	4,160	81.25%
SEQUOYAH	0	1	0	1	1,820	1,820	100.00%
STEPHENS	65	30	18	113	756,241	6,692	84.07%
TEXAS	39	96	14	149	754,934	5,067	90.60%
TILLMAN	2	0	2	4	20,404	5,101	50.00%
TULSA	7	2	0	9	11,334	1,259	100.00%
WAGONER	0	0	0	0	0	0	0.00%
WASHINGTON	3	41	3	47	71,361	1,518	93.62%
WASHITA	1	54	1	56	678,114	12,109	98.21%
WOODS	12	64	0	76	520,796	6,853	100.00%
WOODWARD	9	104	3	116	835,620	7,204	97.41%
TOTAL	473	1,543	142	2,158	15,873,771	7,356	93.42%
AVG./COUNTY	6	20	2	28	206,153		

Source: Oklahoma Corporation Commission

#### OKLAHOMA CORPORATION COMMISSION OIL & GAS CONSERVATION DIVISION TECHNICAL SERVICES DEPARTMENT

# ANNUAL SUMMARY OF COMPLETIONS BY COUNTIES FOR THE YEAR OF 2005

COUNTY	OIL	GAS	DRY	TOTAL	FOOTAGE	AVERAGE DEPTH	SUCCESS RATIO
ADAIR	0	0	0	0	0	0	0.00%
ALFALFA	4	7	1	12	71,235	5,936	91.67%
ΑΤΟΚΑ	0	4	0	4	36,124	9,031	100.00%
BEAVER	9	68	4	81	583,307	7,201	95.06%
BECKHAM	5	87	23	115	1,521,043	13,226	80.00%
BLAINE	9	44	3	56	568,261	10,148	94.64%
BRYAN	0	1	1	2	13,283	6,642	50.00%
CADDO	23	65	4	92	1,172,758	12,747	95.65%
CANADIAN	22	45	3	70	721,882	10,313	95.71%
CARTER	57	3	6	66	298,546	4,523	90.91%
CHEROKEE	0	0	0	0	0	0	0.00%
CHOCTAW	0	0	0	0	0	0	0.00%
CIMARRON	1	10	1	12	55,910	4,659	91.67%
CLEVELAND	5	1	1	7	52,991	7,570	85.71%
COAL	0	18	3	21	174,591	8,314	85.71%
COMANCHE	1	3	1	5	39,426	7,885	80.00%
COTTON	0	0	0	0	0	0	0.00%
CRAIG	0	2	0	2	2,110	1,055	100.00%
CREEK	6	11	3	20	61,529	3,076	85.00%
CUSTER	3	43	2	48	642,574	13,387	95.83%
DELAWARE	0	0	0	0	0	0	0.00%
DEWEY	7	32	2	41	438,236	10,689	95.12%
ELLIS	13	41	3	57	530,823	9,313	94.74%
GARFIELD	6	5	0	11	72,198	6,563	100.00%
GARVIN	29	13	7	49	335,629	6,850	85.71%
GRADY	31	52	2	85	962,886	11,328	97.65%
GRANT	9	14	3	26	136,010	5,231	88.46%
GREER	0	0	0	0	0	0	0.00%
HARMON	0	0	0	0	0	0	0.00%
HARPER	5	21	1	27	188,165	6,969	96.30%
HASKELL	1	76	2	79	338,388	4,283	97.47%
HUGHES	11	55	4	70	279,259	3,989	94.29%
JACKSON	0	0	0	0	0	0	0.00%
JEFFERSON	13	0	0	13	18,213	1,401	100.00%
JOHNSTON	0	0	0	0	0	0	0.00%
KAY	22	2	4	28	102,506	3,661	85.71%
KINGFISHER	16	20	0	36	330,440	9,179	100.00%
KIOWA	0	5	1	6	67,259	11,210	83.33%
LATIMER	0	88	0	88	929,632	10,564	100.00%
LEFLORE	0	84	2	86	486,206	5,654	97.67%
LINCOLN	10	12	5	27	150,374	5,569	81.48%

COUNTY	OIL	GAS	DRY	TOTAL	FOOTAGE	AVERAGE DEPTH	SUCCESS RATIO
LOGAN	9	14	1	24	154,191	6,425	95.83%
LOVE	5	2	0	7	39,435	5,634	100.00%
MCCLAIN	18	11	4	33	330,139	10,004	87.88%
MCCURTAIN	0	0	0	0	0	0	0.00%
MCINTOSH	0	46	1	47	192,008	4,085	97.87%
MAJOR	21	65	3	89	723,059	8,124	96.63%
MARSHALL	0	5	0	5	27,720	5,544	100.00%
MAYES	0	0	0	0	0	0	0.00%
MURRAY	1	0	3	4	9,095	2,274	25.00%
MUSKOGEE	2	4	0	6	9,720	1,620	100.00%
NOBLE	28	29	4	61	170,112	2,789	93.44%
NOWATA	8	66	4	78	97,500	1,250	94.87%
OKFUSKEE	4	4	1	9	25,954	2,884	88.89%
OKLAHOMA	10	11	2	23	156,802	6,817	91.30%
OKMULGEE	10	5	0	15	30,470	2,031	100.00%
OSAGE	0	0	0	0	0	0	0.00%
OTTAWA	0	0	0	0	0	0	0.00%
PAWNEE	2	1	1	4	12,371	3,093	75.00%
PAYNE	8	8	4	20	84,892	4,245	80.00%
PITTSBURG	1	179	1	181	1,146,919	6,337	99.45%
PONTOTOC	36	6	5	47	163,285	3,474	89.36%
POTTAWATOMIE	4	16	4	24	163,860	6,828	83.33%
PUSHMATAHA	0	2	0	2	14,810	7,405	100.00%
ROGER MILLS	3	212	1	216	2,979,221	13,793	99.54%
ROGERS	3	35	1	39	47,514	1,218	97.44%
SEMINOLE	20	15	2	37	194,255	5,250	94.59%
SEQUOYAH	0	3	0	3	12,942	4,314	100.00%
STEPHENS	103	45	19	167	1,160,995	6,952	88.62%
TEXAS	26	93	19	138	752,019	5,449	86.23%
TILLMAN	2	0	3	5	21,113	4,223	40.00%
TULSA	1	2	1	4	6,943	1,736	75.00%
WAGONER	1	0	0	1	1,700	1,700	100.00%
WASHINGTON	12	124	2	138	194,910	1,412	98.55%
WASHITA	4	45	5	54	683,610	12,659	90.74%
WOODS	20	72	2	94	636,013	6,766	97.87%
WOODWARD	9	194	4	207	1,479,002	7,145	98.07%
					-		
TOTAL	689	2,246	189	3,124	23,104,373	7,396	93.95%
AVG./COUNTY	9	29	2	41	300,057		

Source: Oklahoma Corporation Commission

#### OKLAHOMA CORPORATION COMMISSION OIL & GAS CONSERVATION DIVISION TECHNICAL SERVICES DEPARTMENT

# ANNUAL SUMMARY OF COMPLETIONS BY COUNTIES FOR THE YEAR OF 2006

COUNTY	OIL	GAS	DRY	TOTAL	FOOTAGE	AVERAGE DEPTH	SUCCESS RATIO
ADAIR	0	0	0	0	0	0	0.00%
ALFALFA	12	11	2	25	168,220	6,729	92.00%
ΑΤΟΚΑ	1	16	1	18	189,777	10,543	94.44%
BEAVER	15	70	5	90	670,345	7,448	94.44%
BECKHAM	9	114	8	131	1,659,277	12,666	93.89%
BLAINE	3	39	1	43	422,012	9,814	97.67%
BRYAN	1	8	1	10	62,201	6,220	90.00%
CADDO	24	61	3	88	1,207,270	13,719	96.59%
CANADIAN	24	50	3	77	811,538	10,539	96.10%
CARTER	60	5	7	72	264,525	3,674	90.28%
CHEROKEE	0	0	0	0	0	0	0.00%
CHOCTAW	0	0	0	0	0	0	0.00%
CIMARRON	6	8	12	26	134,107	5,158	53.85%
CLEVELAND	3	1	1	5	31,287	6,257	80.00%
COAL	0	44	2	46	456,474	9,923	95.65%
COMANCHE	0	2	0	2	22,460	11,230	100.00%
COTTON	1	0	1	2	2,560	0	0.00%
CRAIG	0	0	0	0	0	#DIV/0!	#DIV/0!
CREEK	16	6	4	26	81,912	3,150	84.62%
CUSTER	4	46	0	50	643,906	12,878	100.00%
DELAWARE	0	0	0	0	0	0	0.00%
DEWEY	4	22	1	27	273,982	10,147	96.30%
ELLIS	13	67	1	81	799,238	9,867	98.77%
GARFIELD	11	15	1	27	167,205	6,193	96.30%
GARVIN	50	17	16	83	598,279	7,208	80.72%
GRADY	26	71	5	102	1,174,866	11,518	95.10%
GRANT	9	28	14	51	264,781	5,192	72.55%
GREER	0	3	0	3	5,178	0	0.00%
HARMON	0	0	1	1	3,050	0	0.00%
HARPER	9	22	3	34	235,699	6,932	91.18%
HASKELL	0	81	1	82	342,940	4,182	98.78%
HUGHES	10	61	6	77	366,714	4,763	92.21%
JACKSON	0	0	0	0	0	0	0.00%
JEFFERSON	11	0	3	14	26,335	1,881	78.57%
JOHNSTON	3	0	0	3	19,872	0	0.00%
KAY	16	7	2	25	74,460	2,978	92.00%
KINGFISHER	20	24	3	47	416,255	8,856	93.62%
KIOWA	0	1	0	1	7,154	7,154	100.00%
LATIMER	0	100	2	102	1,023,902	10,038	98.04%
LEFLORE	0	101	4	105	554,981	5,286	96.19%
LINCOLN	9	25	4	38	232,075	6,107	89.47%

COUNTY	OIL	GAS	DRY	TOTAL	FOOTAGE	AVERAGE DEPTH	SUCCESS RATIO
LOGAN	18	7	2	27	165,011	6,112	92.59%
LOVE	0	1	2	3	23,230	7,743	33.33%
MCCLAIN	28	6	2	36	355,619	9,878	94.44%
MCCURTAIN	0	0	0	0	0	0	0.00%
MCINTOSH	0	81	7	88	318,485	3,619	92.05%
MAJOR	27	70	2	99	832,825	8,412	97.98%
MARSHALL	4	11	0	15	102,148	6,810	100.00%
MAYES	0	0	0	0	0	0	0.00%
MURRAY	5	0	0	5	18,670	3,734	100.00%
MUSKOGEE	2	7	1	10	17,787	1,779	90.00%
NOBLE	53	22	4	79	255,994	3,240	94.94%
NOWATA	28	105	10	143	180,206	1,260	93.01%
OKFUSKEE	11	13	2	26	98,526	3,789	92.31%
OKLAHOMA	12	15	0	27	186,945	6,924	100.00%
OKMULGEE	15	15	1	31	66,755	2,153	96.77%
OSAGE	0	0	0	0	0	0	0.00%
OTTAWA	0	0	0	0	0	0	0.00%
PAWNEE	6	0	0	6	18,690	3,115	100.00%
PAYNE	10	7	0	17	89,168	5,245	100.00%
PITTSBURG	1	186	9	196	1,216,732	6,208	95.41%
PONTOTOC	27	1	6	34	133,794	3,935	82.35%
POTTAWATOMIE	9	12	4	25	153,309	6,132	84.00%
PUSHMATAHA	0	6	0	6	39,654	6,609	100.00%
ROGER MILLS	9	204	3	216	2,966,136	13,732	98.61%
ROGERS	2	51	2	55	68,353	1,243	96.36%
SEMINOLE	27	25	4	56	291,058	5,197	92.86%
SEQUOYAH	0	8	0	8	42,712	5,339	100.00%
STEPHENS	69	57	17	143	981,120	6,861	88.11%
TEXAS	37	81	40	158	951,088	6,020	74.68%
TILLMAN	1	0	1	2	11,590	5,795	50.00%
TULSA	9	7	2	18	29,609	1,645	88.89%
WAGONER	6	19	1	26	27,330	1,051	96.15%
WASHINGTON	22	126	14	162	246,683	1,523	91.36%
WASHITA	1	56	2	59	864,190	14,647	96.61%
WOODS	24	90	4	118	780,127	6,611	96.61%
WOODWARD	13	192	9	214	1,554,261	7,263	95.79%
TOTAL	846	2,607	269	3,722	26,502,642	7,121	92.77%
AVG./COUNTY	11	34	3	48	344,190		

Source: Oklahoma Corporation Commission

#### OKLAHOMA CORPORATION COMMISSION OIL & GAS CONSERVATION DIVISION TECHNICAL SERVICES DEPARTMENT

# ANNUAL SUMMARY OF COMPLETIONS BY COUNTIES FOR THE YEAR OF 2007

COUNTY	OIL	GAS	DRY	TOTAL	FOOTAGE	AVERAGE DEPTH	SUCCESS RATIO
ADAIR	0	0	0	0	0	0	0.00%
ALFALFA	12	11	1	24	157,723	6,572	95.83%
ΑΤΟΚΑ	1	16	1	18	189,777	10,543	94.44%
BEAVER	15	70	1	86	639,785	7,439	98.84%
BECKHAM	9	114	2	125	1,621,354	12,971	98.40%
BLAINE	3	39	1	43	422,012	9,814	97.67%
BRYAN	1	8	1	10	62,201	6,220	90.00%
CADDO	24	61	3	88	1,207,270	13,719	96.59%
CANADIAN	24	50	2	76	806,932	10,618	97.37%
CARTER	60	5	3	68	249,033	3,662	95.59%
CHEROKEE	0	0	0	0	0	0	0.00%
CHOCTAW	0	0	0	0	0	0	0.00%
CIMARRON	6	8	9	23	119,254	5,185	60.87%
CLEVELAND	3	1	0	4	29,787	7,447	100.00%
COAL	0	44	2	46	456,474	9,923	95.65%
COMANCHE	0	2	0	2	22,460	11,230	100.00%
COTTON	1	0	0	1	1,300	0	0.00%
CRAIG	0	0	0	0	0	0	0.00%
CREEK	16	6	1	23	73,476	3,195	95.65%
CUSTER	4	46	0	50	643,906	12,878	100.00%
DELAWARE	0	0	0	0	0	0	0.00%
DEWEY	4	22	1	27	273,982	10,147	96.30%
ELLIS	13	67	1	81	799,238	9,867	98.77%
GARFIELD	11	15	1	27	167,205	6,193	96.30%
GARVIN	50	17	7	74	547,897	7,404	90.54%
GRADY	26	71	5	102	1,174,866	11,518	95.10%
GRANT	9	28	2	39	218,761	5,609	94.87%
GREER	0	3	0	3	5,178	0	0.00%
HARMON	0	0	1	1	3,050	0	0.00%
HARPER	9	22	3	34	235,699	6,932	91.18%
HASKELL	0	81	1	82	342,940	4,182	98.78%
HUGHES	10	61	4	75	363,540	4,847	94.67%
JACKSON	0	0	0	0	0	0	0.00%
JEFFERSON	11	0	1	12	20,827	1,736	91.67%
JOHNSTON	3	0	0	3	19,872	0	0.00%
KAY	16	7	1	24	68,720	2,863	95.83%
KINGFISHER	20	24	2	46	409,394	8,900	95.65%
KIOWA	0	1	0	1	7,154	7,154	100.00%
LATIMER	0	100	2	102	1,023,902	10,038	98.04%
LEFLORE	0	101	4	105	554,981	5,286	96.19%
LINCOLN	9	25	0	34	211,023	6,207	100.00%

COUNTY	OIL	GAS	DRY	TOTAL	FOOTAGE	AVERAGE DEPTH	SUCCESS RATIO
LOGAN	18	7	1	26	158,541	6,098	96.15%
LOVE	0	1	0	1	5,286	5,286	100.00%
MCCLAIN	28	6	1	35	345,499	9,871	97.14%
MCCURTAIN	0	0	0	0	0	0	0.00%
MCINTOSH	0	81	7	88	318,485	3,619	92.05%
MAJOR	27	70	1	98	824,383	8,412	98.98%
MARSHALL	4	11	0	15	102,148	6,810	100.00%
MAYES	0	0	0	0	0	0	0.00%
MURRAY	5	0	0	5	18,670	3,734	100.00%
MUSKOGEE	2	7	0	9	14,706	1,634	100.00%
NOBLE	53	22	3	78	251,063	3,219	96.15%
NOWATA	28	105	4	137	171,536	1,252	97.08%
OKFUSKEE	11	13	2	26	98,526	3,789	92.31%
OKLAHOMA	12	15	0	27	186,945	6,924	100.00%
OKMULGEE	15	15	1	31	66,755	2,153	96.77%
OSAGE	0	0	0	0	0	0	0.00%
OTTAWA	0	0	0	0	0	0	0.00%
PAWNEE	6	0	0	6	18,690	3,115	100.00%
PAYNE	10	7	0	17	89,168	5,245	100.00%
PITTSBURG	1	186	7	194	1,212,934	6,252	96.39%
PONTOTOC	27	1	1	29	115,522	3,984	96.55%
POTTAWATOMIE		12	0	21	136,746	6,512	100.00%
PUSHMATAHA	0	6	0	6	39,654	6,609	100.00%
ROGER MILLS	9	204	3	216	2,966,136	13,732	98.61%
ROGERS	2	51	1	54	66,596	1,233	98.15%
SEMINOLE	27	25	2	54	280,153	5,188	96.30%
SEQUOYAH	0	8	0	8	42,712	5,339	100.00%
STEPHENS	69	57	9	135	957,576	7,093	93.33%
TEXAS	37	81	9	127	747,368	5,885	92.91%
TILLMAN	1	0	1	2	11,590	5,795	50.00%
TULSA	9	7	0	16	26,165	1,635	100.00%
WAGONER	6	19	0	25	25,893	1,036	100.00%
WASHINGTON	22	126	11	159	240,989	1,516	93.08%
WASHITA	1	56	2	59	864,190	14,647	96.61%
WOODS	24	90	3	117	779,100	6,659	97.44%
WOODWARD	13	192	3	208	1,509,984	7,260	98.56%
TOTAL	846	2,607	135	3,588	25,844,682	7,203	96.24%
AVG./COUNTY	11	34	2	47	335,645		

Source: Oklahoma Corporation Commission

#### OKLAHOMA CORPORATION COMMISSION OIL & GAS CONSERVATION DIVISION TECHNICAL SERVICES DEPARTMENT

# ANNUAL SUMMARY OF COMPLETIONS BY COUNTIES FOR THE YEAR OF 2008

COUNTY	OIL	GAS	DRY	TOTAL	FOOTAGE	AVERAGE DEPTH	SUCCESS RATIO
ADAIR	0	0	0	0	0	0	0.00%
ALFALFA	18	24	2	44	316,976	7,204	95.45%
ΑΤΟΚΑ	0	42	1	43	527,994	12,279	97.67%
BEAVER	10	80	0	90	693,170	7,702	100.00%
BECKHAM	5	44	2	51	698,602	13,698	96.08%
BLAINE	5	16	1	22	207,921	9,451	95.45%
BRYAN	1	1	3	5	35,185	7,037	40.00%
CADDO	13	44	3	60	953,949	15,899	95.00%
CANADIAN	10	62	0	72	891,278	12,379	100.00%
CARTER	111	12	5	128	558,391	4,362	96.09%
CHEROKEE	0	0	0	0	0	0	0.00%
CHOCTAW	0	0	0	0	0	0	0.00%
CIMARRON	1	7	2	10	45,689	4,569	80.00%
CLEVELAND	7	0	1	8	61,652	7,707	87.50%
COAL	2	74	3	79	942,430	11,929	96.20%
COMANCHE	9	7	2	18	145,057	8,059	88.89%
COTTON	0	0	0	0	0	0	0.00%
CRAIG	3	1	0	4	1,674	419	0.00%
CREEK	23	12	4	39	124,564	3,194	89.74%
CUSTER	3	43	1	47	620,772	13,208	97.87%
DELAWARE	0	0	0	0	0	0	0.00%
DEWEY	14	17	1	32	337,959	10,561	96.88%
ELLIS	43	43	5	91	966,540	10,621	94.51%
GARFIELD	10	9	2	21	135,266	6,441	90.48%
GARVIN	52	17	8	77	592,522	7,695	89.61%
GRADY	9	44	0	53	672,559	12,690	100.00%
GRANT	16	9	1	26	140,628	5,409	96.15%
GREER	0	0	0	0	0	0	0.00%
HARMON	0	0	0	0	0	0	0.00%
HARPER	26	39	2	67	458,579	6,844	97.01%
HASKELL	0	16	1	17	123,827	7,284	94.12%
HUGHES	12	165	5	182	1,733,768	9,526	97.25%
JACKSON	2	0	0	2	3,628	1,814	0.00%
JEFFERSON	0	0	0	0	0	0	0.00%
JOHNSTON	3	0	0	3	31,740	10,580	0.00%
KAY	44	3	2	49	211,133	4,309	95.92%
KINGFISHER	20	20	3	43	405,129	9,422	93.02%
KIOWA	0	2	2	4	65,896	16,474	50.00%
LATIMER	0	89	1	90	896,413	9,960	98.89%
LEFLORE	1	103	4	108	737,011	6,824	96.30%
LINCOLN	9	41	2	52	410,539	7,895	96.15%

COUNTY	OIL	GAS	DRY	TOTAL	FOOTAGE	AVERAGE DEPTH	SUCCESS RATIO
LOGAN	8	10	5	23	140,575	6,112	78.26%
LOVE	2	1	0	3	25,040	8,347	100.00%
MCCLAIN	19	7	0	26	245,090	9,427	100.00%
MCCURTAIN	0	0	0	0	0	0	0.00%
MCINTOSH	0	67	2	69	280,457	4,065	97.10%
MAJOR	68	99	0	167	1,399,178	8,378	100.00%
MARSHALL	5	7	4	16	144,186	9,012	75.00%
MAYES	0	3	0	3	1,623	541	0.00%
MURRAY	7	0	0	7	29,834	4,262	100.00%
MUSKOGEE	2	2	0	4	9,604	2,401	100.00%
NOBLE	44	17	3	64	235,827	3,685	95.31%
NOWATA	16	27	5	48	57,450	1,197	89.58%
OKFUSKEE	9	7	1	17	74,547	4,385	94.12%
OKLAHOMA	22	8	1	31	238,904	7,707	96.77%
OKMULGEE	23	3	0	26	48,711	1,874	100.00%
OSAGE	0	0	0	0	0	0	0.00%
OTTAWA	0	0	0	0	0	0	0.00%
PAWNEE	6	0	2	8	25,778	3,222	75.00%
PAYNE	10	7	0	17	85,650	5,038	100.00%
PITTSBURG	0	182	4	186	1,704,444	9,164	97.85%
PONTOTOC	20	0	0	20	84,840	4,242	100.00%
POTTAWATOMIE	7	1	2	10	57,596	5,760	80.00%
PUSHMATAHA	0	4	0	4	25,756	6,439	100.00%
ROGER MILLS	7	88	1	96	1,272,310	13,253	98.96%
ROGERS	20	4	4	28	18,048	645	85.71%
SEMINOLE	34	16	2	52	227,048	4,366	96.15%
SEQUOYAH	0	13	0	13	61,139	4,703	100.00%
STEPHENS	105	26	6	137	831,899	6,072	95.62%
TEXAS	47	30	18	95	583,305	6,140	81.05%
TILLMAN	4	0	0	4	17,104	4,276	100.00%
TULSA	8	5	1	14	22,466	1,605	92.86%
WAGONER	12	83	1	96	103,136	1,074	98.96%
WASHINGTON	18	36	1	55	83,774	1,523	98.18%
WASHITA	9	79	5	93	1,440,405	15,488	94.62%
WOODS	76	145	3	224	1,473,951	6,580	98.66%
WOODWARD	8	138	0	146	1,062,780	7,279	100.00%
TOTAL	1,098	2,201	140	3,439	26,860,896	7,811	95.93%
AVG./COUNTY	14	29	2	45	348,843		

Source: Oklahoma Corporation Commission

#### OKLAHOMA CORPORATION COMMISSION OIL AND GAS CONSERVATION DIVISION TECHNICAL SERVICES DEPARTMENT

#### THE TOP 100 OIL PRODUCERS FOR THE YEAR 2008

		TOTAL	PERCENT OF
RANK	PRODUCER	LIQUIDS	OKLAHOMA
2008		(BARRELS)	OIL MARKET
1	CHESAPEAKE OPERATING INCORPORAT	6,572,867	10.09%
2	CITATION OIL & GAS CORPORATION	4,016,161	6.16%
3	NOBLE ENERGY INCORPORATED	2,189,356	3.36%
4	CHAPARRAL ENERGY LIMITED LIABIL	2,094,161	3.21%
5	WHITING OIL & GAS CORPORATION	1,469,014	2.25%
6	MERIT ENERGY COMPANY	1,394,222	2.14%
7	LINN OPERATING INC	1,280,605	1.97%
8	MACK ENERGY COMPANY	1,108,755	1.70%
9	CIMAREX ENERGY OF COLORADO	1,064,738	1.63%
10	CONOCOPHILLIPS COMPANY	1,012,284	1.55%
11	SHERIDAN PRODUCTION COMPANY LLC	974,527	1.50%
12	EXCO RESOURCES INCORPORATED	793,321	1.22%
13	BETA OPERATING COMPANY LLC	685,328	1.05%
14	STEPHENS & JOHNSON OPERATING COMP	648,320	0.99%
15	ANADARKO PETROLEUM CORPORATIO	599,882	0.92%
16	EXXONMOBIL CORPORATION	578,251	0.89%
17	RANGE PRODUCTION COMPANY	549,111	0.84%
18	JONES L E OPERATING INCORPORATED	528,227	0.81%
19	APACHE CORPORATION	512,450	0.79%
20	MARATHON OIL COMPANY	512,131	0.79%
21	XTO ENERGY INCORPORATED	490,063	0.75%
22	NEW DOMINION LIMITED LIABILITY CO	454,171	0.70%
23	CHEVRON TEXACO	453,005	0.70%
24	UNIT PETROLEUM COMPANY	411,179	0.63%
25	CALUMET OIL COMPANY	396,004	0.61%
26	LAMAMCO DRILLING COMPANY	387,873	0.60%
27	CROW CREEK OPERATING COMPANY II L	385,799	0.59%
28	EOG RESOURCES INCORPORATED	364,346	0.56%
29	RUFFEL L OIL & GAS CORPORATION	361,401	0.55%
30	SAMSON RESOURCES COMPANY	346,886	0.53%
31	BEREXCO INCORPORATED	303,949	0.47%
32	CRUSADER ENERGY GROUP LLC	298,834	0.46%
33	ALTEX ENERGY CORPORATION	294,680	0.45%
34	NOBLE ENERGY PRODUCTION INCORPO	289,994	0.45%
35	CEJA CORPORATION	277,778	0.43%
36	ENCORE OPERATING LIMITED PARTNER	267,163	0.41%
37	BINGER OPERATIONS LLC	266,755	0.41%
38	WARD PETROLEUM CORPORATION	263,831	0.40%

#### OKLAHOMA CORPORATION COMMISSION OIL AND GAS CONSERVATION DIVISION TECHNICAL SERVICES DEPARTMENT

#### THE TOP 100 OIL PRODUCERS FOR THE YEAR 2008

		TOTAL	PERCENT OF
RANK	PRODUCER	LIQUIDS	OKLAHOMA
2008		(BARRELS)	OIL MARKET
39	CIMAREX ENERGY COMPANY	263,725	0.40%
40	HARMON C E OIL INCORPORATED	263,032	0.40%
41	SPECIAL ENERGY CORPORATION	257,345	0.39%
42	CONTINENTAL RESOURCES INCORPORA	243,727	0.37%
43	QUESTAR EXPLORATION & PRODUCTIO	236,236	0.36%
44	CRAWLEY PETROLEUM CORPORATION	233,821	0.36%
45	UNION OIL COMPANY OF CALIFORNIA	231,224	0.35%
46	NEWFIELD EXPLORATION MID-CONTINE	230,233	0.35%
47	NADEL & GUSSMAN	217,270	0.33%
48	CRUSADER ENERGY GROUP INC	213,185	0.33%
49	KAISER-FRANCIS OIL COMPANY	210,608	0.32%
50	KALKMAN OIL CORPORATION	208,304	0.32%
51	KIRKPATRICK OIL COMPANY INCORPO	206,967	0.32%
52	BUTKIN OIL COMPANY	204,230	0.31%
53	ARROW ENERGY INCORPORATED	198,243	0.30%
54	BURLINGTON RESOURCES O&G CO LP	193,686	0.30%
55	WALKER KEITH F OIL & GAS COMPANY L	177,956	0.27%
56	RANKEN ENERGY CORPORATION	176,848	0.27%
57	ST MARY LAND & EXPLORATION COMPA	175,790	0.27%
58	SHORT OIL COMPANY	174,489	0.27%
59	DEXXON INCORPORATED	166,023	0.25%
60	REDLAND RESOURCES INCORPORATED	159,209	0.24%
61	JMA ENERGY COMPANY LLC	158,428	0.24%
62	PRIME OPERATING COMPANY	156,616	0.24%
63	M M ENERGY INCORPORATED	148,858	0.23%
64	GRAND RESOURCES INCORPORATED	147,312	0.23%
65	PENN VIRGINIA MC OPERATING LLC	145,606	0.22%
66	COOK OPERATING COMPANY	141,507	0.22%
67	ARBUCKLE ENTERPRISES INCORPORATE	141,132	0.22%
68	NAIFCO OIL & GAS LLC	137,413	0.21%
69	WHITE OPERATING COMPANY	132,207	0.20%
70	SULLIVAN & COMPANY LLC	131,014	0.20%
71	OKLAHOMA BASIC ECONOMY CORPOR	130,817	0.20%
72	PHOENIX PETROCORP INCORPORATED	130,159	0.20%
73	NBI SERVICES INCORPORATED	130,106	0.20%
74	GLB EXPLORATION INCORPORATED	126,213	0.19%
75	VEENKER RESOURCES INCORPORATED	120,351	0.18%
76	CASILLAS PETROLEUM CORPORATION	118,181	0.18%
77	ZENERGY INCORPORATED	116,934	0.18%

#### OKLAHOMA CORPORATION COMMISSION OIL AND GAS CONSERVATION DIVISION TECHNICAL SERVICES DEPARTMENT

#### THE TOP 100 OIL PRODUCERS FOR THE YEAR 2008

RANK 2008	PRODUCER	TOTAL LIQUIDS (BARRELS)	PERCENT OF OKLAHOMA OIL MARKET
78	SOUTH BURBANK PETROLEUM CORP	116,648	0.18%
79	PHOENIX OIL & GAS INCORPORATED	115,788	0.18%
80	KOBY OIL COMPANY LIMITED LIABILI	113,545	0.17%
81	GRAYHORSE OPERATING INCORPORATE	108,574	0.17%
82	PRIMEXX OPERATING CORPORATION	107,828	0.17%
83	RDT PROPERTIES INCORPORATED	107,177	0.16%
84	BARON EXPLORATION COMPANY	105,254	0.16%
85	PERFORMANCE PETROLEUM COMPANY	105,048	0.16%
86	PETCO PETROLEUM CORPORATION	104,534	0.16%
87	LITTLE BEAR RESOURCES LLC	104,466	0.16%
88	LADDER COMPANIES INCORPORATED	103,415	0.16%
89	ANADARKO MINERALS INCORPORATED	103,193	0.16%
90	M-B OPERATING COMPANY INCORPORAT	99,810	0.15%
91	SPESS OIL COMPANY	96,769	0.15%
92	SANGUINE GAS EXPLORATION LLC	93,016	0.14%
93	DEVON ENERGY PRODUCTION COMPAN	89,522	0.14%
94	MEWBOURNE OIL COMPANY	88,905	0.14%
95	STRAT LAND EXPLORATION COMPANY	88,853	0.14%
96	MARJO OPERATING COMPANY INCORP	88,737	0.14%
97	WFW PRODUCTION COMPANY INCORPO	88,516	0.14%
98	CRUSADER ENERGY CORPORATION	87,732	0.13%
99	CABOT OIL & GAS CORPORATION	87,358	0.13%
100	SANDRIDGE ENERGY INCORPORATED	87,010	0.13%
	TOTAL OIL PRODUCED BY TOP 100 PRODUCEF	44,144,125	67.74%
	TOTAL OIL PRODUCTION BY ALL PRODUCERS	65,165,925	100.00%

#### OKLAHOMA CORPORATION COMMISSION OIL & GAS CONSERVATION DIVISION TECHNICAL SERVICES DEPARTMENT

#### TOP 100 GAS PRODUCERS FOR THE YEAR 2008

		NATURAL	PERCENT
RANK	Producer	GAS	OF
2008		PRODUCED	OKLAHOMA
		(MCF)	GAS MARKET
	CHESAPEAKE OPERATING INCORPORAT	367,304,996	21.18%
2	BP AMERICA PRODUCTION COMPANY	118,336,098	6.82%
3	APACHE CORPORATION	83,960,861	4.84%
4	NEWFIELD EXPLORATION MID-CONTINE	77,828,795	4.49%
5	BURLINGTON RESOURCES O&G CO LP	48,153,843	2.78%
6	DEVON ENERGY PRODUCTION COMPAN	45,974,750	2.65%
7	XTO ENERGY INCORPORATED	44,814,718	2.58%
8	SAMSON RESOURCES COMPANY	42,232,298	2.44%
9	LINN OPERATING INC	41,568,575	2.40%
	ST MARY LAND & EXPLORATION COMPA	39,273,238	2.26%
	UNIT PETROLEUM COMPANY	38,317,023	2.21%
	MARATHON OIL COMPANY	35,328,071	2.04%
	KAISER-FRANCIS OIL COMPANY	32,319,798	1.86%
	CIMAREX ENERGY COMPANY	26,244,586	1.51%
	NEW DOMINION LIMITED LIABILITY CO	21,953,133	1.27%
	EXCO RESOURCES INCORPORATED	20,010,856	1.15%
	ANTERO RESOURCES CORPORATION	19,016,797	1.10%
	CONTINENTAL RESOURCES INCORPORA	18,818,590	1.09%
	WARD PETROLEUM CORPORATION	17,443,192	1.03%
	NOBLE ENERGY INCORPORATED	16,836,091	0.97%
	QUESTAR EXPLORATION & PRODUCTIO	16,819,632	0.97%
	CHEVRON TEXACO	16,522,320	0.97%
	ALTEX ENERGY CORPORATION	14,642,251	0.95%
	CRAWLEY PETROLEUM CORPORATION	13,195,963	0.84%
	CONOCOPHILLIPS COMPANY	12,967,573	0.75%
	GHK COMPANY THE	12,967,573	0.73%
	SPECIAL ENERGY CORPORATION		
	EL PASO E & P COMPANY L P	12,528,413 12,483,969	0.72% 0.72%
	CIMAREX ENERGY OF COLORADO	12,435,213	0.72%
	SANGUINE GAS EXPLORATION LLC	12,366,617	0.72%
	RANGE PRODUCTION COMPANY		0.71%
	CHAPARRAL ENERGY LIMITED LIABIL	12,318,440	
		12,313,591	0.71%
		11,912,406	0.69%
	CABOT OIL & GAS CORPORATION PABLO ENERGY II LLC	11,766,654	0.68% 0.62%
		10,805,829	
	MEWBOURNE OIL COMPANY	10,645,401	0.61%
	WILLIAMS PRODUCTION MID-CONTINEN	9,820,717	0.57%
	JMA ENERGY COMPANY LLC	9,462,329	0.55%
		9,362,419	0.54%
		8,911,477	0.51%
	EXXONMOBIL CORPORATION EOG RESOURCES INCORPORATED	7,718,967 7,661,672	0.45% 0.44%
	CANAAN RESOURCES LIMITED LIABILI	7,396,975	0.44%
	LAREDO PETROLEUM INCORPORATED	7,231,855	0.43%
	PENN VIRGINIA MC OPERATING LLC	6,296,669	0.36%
46	CROW CREEK OPERATING COMPANY II L	6,172,829	0.36%
	WESTERN OIL & GAS DEVELOPMENT CO	5,799,461	0.33%
	SEDNA ENERGY INCORPORATED	5,082,381	0.29%
	AMVEST OSAGE INCORPORATED	5,074,759	0.29%
50	OXY USA INC	5,021,116	0.29%

#### OKLAHOMA CORPORATION COMMISSION OIL & GAS CONSERVATION DIVISION TECHNICAL SERVICES DEPARTMENT

#### TOP 100 GAS PRODUCERS FOR THE YEAR 2008

		NATURAL	PERCENT
RANK	Producer	GAS	OF
2008		PRODUCED	OKLAHOMA
		(MCF)	GAS MARKET
51	DUNCAN OIL PROPERTIES INCORPORATE	5,018,148	0.29%
	ZENERGY INCORPORATED	4,985,355	0.29%
	MUSTANG FUEL CORPORATION	4,698,618	0.27%
	CEP MID-CONTINENT LIMITED LIABILIT	4,499,272	0.26%
	KEY PRODUCTION COMPANY INCORPOR	4,181,396	0.24%
	KIRKPATRICK OIL COMPANY INCORPO	4,141,829	0.24%
_	CANAAN RESOURCES X LLC	3,944,110	0.23%
	TAG TEAM RESOURCES LLC	3,916,453	0.23%
	STRAT LAND EXPLORATION COMPANY STEPHENS PRODUCTION COMPANY	3,818,439	0.22%
	DORCHESTER MINERALS OP LP	3,798,697	0.22%
		3,734,970	0.22%
	MAHALO ENERGY USA INCORPORATED BETA OPERATING COMPANY LLC	<u>3,632,617</u> 3,488,340	0.21% 0.20%
	FAULCONER VERNON E INCORPORATED		
	HARDING & SHELTON INCORPORATED	3,233,935 3,183,191	0.19% 0.18%
	MARJO OPERATING COMPANY INCORP	3,055,711	0.18%
	ANADARKO PETROLEUM CORPORATIO		0.18%
	COMANCHE EXPLORATION LLC	2,993,340 2,989,641	0.17%
	FOUR STAR OIL & GAS COMPANY	2,885,882	0.17%
	RUFFEL L OIL & GAS CORPORATION	2,775,999	0.16%
	UNITED PRODUCTION COMPANY LLC	2,730,617	0.16%
	CITATION OIL & GAS CORPORATION	2,709,999	0.16%
	MEADE ENERGY CORPORATION	2,550,120	0.15%
	LATIGO OIL & GAS INCORPORATED	2,547,921	0.15%
	ANADARKO MINERALS INCORPORATED	2,471,235	0.14%
	MACK ENERGY COMPANY	2,467,617	0.14%
	BLUE DOLPHIN PRODUCTION LLC	2,425,839	0.14%
	BULLSEYE OPERATING LLC	2,403,584	0.14%
	CRUSADER ENERGY GROUP INC	2,338,661	0.13%
	REDWINE RESOURCES INCORPORATED	2,024,260	0.12%
81	QUEST CHEROKEE LIMITED LIABILITY C	2,011,837	0.12%
82	WHITING OIL & GAS CORPORATION	2,001,085	0.12%
83	SOUTHERN BAY OPERATING LLC	1,987,775	0.11%
84	BLAKE PRODUCTION COMPANY INCORP	1,945,402	0.11%
85	UNITED OIL & GAS INCORPORATED	1,927,436	0.11%
86	GAW OIL COMPANY INCORPORATED	1,925,542	0.11%
	PRIME OPERATING COMPANY	1,886,955	0.11%
	MARLIN OIL CORPORATION	1,882,308	0.11%
	SANDRIDGE EXPLORATION & PRODUCTI	1,878,070	0.11%
	NADEL & GUSSMAN	1,834,215	0.11%
	BEAR PRODUCTIONS INCORPORATED	1,805,455	0.10%
	SUNDOWN ENERGY LIMITED PARTNERS	1,805,394	0.10%
	TRIAD ENERGY INCORPORATED	1,747,978	0.10%
	ENDEAVOR ENERGY RESOURCES LIMIT	1,723,513	0.10%
	BROWER OIL & GAS COMPANY INCORP	1,710,281	0.10%
	BRITTANY ENERGY LIMITED LIABILITY C	1,695,029	0.10%
		1,693,664	0.10%
	WALKER KEITH F OIL & GAS COMPANY L	1,658,947	0.10%
		1,585,728	0.09%
100	CORY KENNETH W LTD	1,545,711	0.09%
	TOTAL GAS PRODUCED FOR TOP 100 PRODUCERS	1,599,115,193	92.21%
		1,000,110,100	JZ.ZI/0
	TOTAL GAS PRODUCED FOR ALL PRODUCERS	1,734,285,220	100.00%
		. , -, -	

# Appendix



## Appendix A

## HISTORICAL HIGHLIGHTS of the Energy Industry

1897 - First commercial well in Oklahoma Territory discovered at Bartlesville.

**1901** – Oil discovered at Red Fork near Tulsa. Spindletop well near Beaumont, Texas, is the world's biggest gusher, producing 750,000 to 1,000,000 barrels per day – 50 percent as much crude as all other U.S. wells at the time. Spindletop proves oil can be found in salt domes. It also shows the advantage of using the European-developed rotary drilling rig, which had previously been used only for water wells.

**1905** – Glenn Pool oil field discovered near Tulsa. It is the first stratigraphic trap discovery. The shallow field paraffin-base crude makes better lubricants than crude from any other field west of the Appalachians and with good gasoline yield.

**1907** – Oklahoma becomes a State – and the biggest oil-producing state at the time. Tulsa claims the title of "Oil Capital of the World." Gulf and Texaco build rival pipelines from Tulsa to Gulf Coast refineries. Oklahoma establishes Corporation Commission to regulate oil production to prevent waste.

**1910** – Oklahoma Natural Gas Company installs first compressor on a natural gas pipeline. Oil fields developed in Illinois and other Mid-Continent spots. Mexican production booms.

**1912** – Cushing Field establishes the value of geology in finding anticlines. Royal Dutch-Shell enters United States with American Gasoline Company marketing imported gasoline in California and Roxana Petroleum Company in Tulsa for exploration and production. Henry F. Sinclair begins oil production in Tulsa – the start of Sinclair Oil Company.

**1915** – Oklahoma enacts the first market-demand proration law. War in Europe creates a demand for U.S. oil. Independent operators experience difficulty in selling oil for good price because they cannot guarantee a steady supply to eastern refineries. Carter Oil Company moves west from West Virginia, Kentucky and Ohio to Tulsa where they set up a new division.

**1916** – Boom in central Oklahoma fields causes pipeline construction from Cushing to Wood River, Illinois, refining center. This relieves wasteful overproduction.

**1917** – A group of oil men gather at the Hotel Tulsa to organize and make sure petroleum products are available to U.S. armed forces and allies. They form the Mid-Continent Oil and Gas Association.

**1918** – Hugoton-Panhandle gas field discovered in Oklahoma – the largest in the United States.

**1919** – Mid-Continent Oil and Gas Association forms the Kansas-Oklahoma Division headquartered in Tulsa.

**1920** – Osage County opens with prolific Burbank discovery.

1921 – Gross Production Tax receipts equal 71 percent of total state expenditures.

**1926** – Mid-Continent Oil and Gas Association sponsors' percentage depletion amendment of federal tax law.

**1927** – Oklahoma City field discovered and soon becomes the nation's largest.

**1929** – Oklahoma Corporation Commission orders a 30-day shutdown of the Oklahoma City field because of wasteful overproduction.

**1930** – "Wild Mary Sudik" well in Oklahoma City field blows out. Use of specialized muds in drilling becomes a science. Pressurized water injection used instead of gravity flow to enhance oil production.

**1931** – Governor "Alfalfa Bill" Murray shuts down Oklahoma City field. Oklahoma enacts comprehensive conservation law.

**1934** – Oklahoma Governor Marland calls conference of oil-state governors to draft new version of voluntary interstate oil conservation compact without enforcement powers.

1943 – Giant West Edmond field discovered – the first major stratigraphic find in Oklahoma.

**1954** – U.S. Supreme Court rules Federal Power Commission must fix wellhead price of natural gas.

**1960** – OPEC (Organization of Petroleum Exporting Countries) formed by Venezuela, Saudi Arabia, Iran, Iraq and Kuwait.

**1962** – Steam injection and solvent displacement are used as enhanced recovery methods in oil fields.

1971 – Oklahoma increases Gross Production Tax from 5 percent to 7 percent of value.

**1975** – Crude oil production in Oklahoma drops from 213,303,933 barrels (1971) to 163,122,471 barrels (1975) in less than 5 years.

**1977** – U.S. Department of Energy (DOE) rolls back crude prices and launches complicated formula for oil pricing.

– Natural Gas Policy Act (NGPA) permits prices to rise over a period of years but regulates intrastate sales.

– Oil Boom – price paid for Oklahoma crude oil reaches all-time (inflation adjusted) high of \$37.60 per barrel.

– Gross Production Tax raises \$757,158,759 – 28 percent of Oklahoma tax collections.

– Oil Bust – July 1986, Oklahoma crude oil purchased for \$11.15 per barrel.

– New well completions hit a 45-year low. President Bush signs natural gas decontrol legislation. Significant natural gas discoveries are made in the Arkoma Basin.

**1990** – Oklahoma natural gas production reaches an all-time high of 2.26 trillion cubic feet. Gross production taxes increase, but represent only 11.4 percent of tax collections.

-- The price of Oil and Gas drops to one of the lowest points in over 25 years.

– Oklahoma is ranked as the Number 2 state in production of Natural Gas.

**2004** – Crude oil production drops to lowest level since 1913. Natural gas production hits lowest level since 1983, dropping 29.0 percent since 1990. Natural gas prices hits record high of \$5.41 per mcf.

Reprinted by permission of the Mid-Continent Oil and Gas Association of Oklahoma

## Appendix B

## HISTORICAL TOUR of OKLAHOMA'S OIL and GAS INDUSTRY

#### INTRODUCTION

The first recorded oil well in what is now Oklahoma was completed in 1859, the same year that Colonel Edwin Drake ushered in the age of oil at Titusville, Pennsylvania. Although Oklahoma's first oil find was accidental – the driller was seeking saltwater – other oilmen quickly invaded the Indian Territory in search of "black gold." Their efforts were hampered severely by governmental regulation, inadequate transportation facilities and the lack of a readily accessible market. Nevertheless, on April 15, 1897, a shot of nitroglycerin brought in the Nellie Johnstone No. 1 – the first commercial oil well in Oklahoma. Just before Indian Territory and Oklahoma Territory were united in single statehood in 1907, a fantastic oil-boom era began in the region. It's immense oil riches ignited a mineral rush that would ebb and flow across the twin territories and the state for more than thirty years and would rival all previous quests for hidden wealth in the American West.

The Oklahoma oil fields were part of the huge Mid-Continent Oil Region that stretched from central Texas across Oklahoma to eastern Kansas. Within this vast reservoir of crude oil were some of the nations greatest oil finds. Texas boasted of Desdemona, Eastland, Ranger, Breckenridge, Electra and Burkburnett; Kansas has Neodesha, Augusta, Eldorado, and Paola; and Oklahoma claimed Cleveland, Red Fork, Glenn Pool, the Osage, Burbank, Cushing, Healdton, Three Sands, Garber, the Greater Seminole, Oklahoma City, and many others.

More than 8,804,000,000 barrels of crude were pumped from the various pools of the Mid-Continent Region from 1900 to 1935. In twenty-seven of these thirty-five years, this region ranked first among the nation's major producing areas. Moreover, in the years between 1918 and 1922 and between 1924 and 1935, the Mid-Continent Oil Region poured forth more than half of all the crude produced within the United States. Oklahoma was consistently a leader in production within the Mid-Continent Region. For twenty-two of the years between 1900 and 1935 it ranked first among the Mid-Continent Region states in production, and for nine years it was second.

With each new oil pool brought into production, one or more boomtowns were created. Many of these suddenly thriving communities previously had been rural hamlets, but others were entirely new creations spawned by the rush for wealth. Most of the boomtowns sank back into obscurity or oblivion when production declined from the pools, which had given them life. Several of them, however, survived and are modern, progressive communities. The development of most boomtowns followed a similar pattern. First, the discovery of a new pool of oil by an enterprising wildcatter would ignite a frenzy of excitement marked by a furious scramble to lease the most promising lands. With the beginning of drilling activity, the community nearest the fields would be inundated by oil field workers. This rush of humanity would stimulate the frantic construction

of hotels, cafes, pool halls, and other establishments designed to meet the needs of the workers. The town would mushroom as men and women of various backgrounds would flock to the area to share in the wealth generated by the black gold flowing from the earth. Frequently, the boomtowns were so crowded that workers were forced to sleep in tents, on rooftops, or even under pool tables.

Oil made Oklahoma. It ushered the state into the twentieth century and gave it an economic base that for decades allowed continued development. Boomtowns, gambling wildcatters, and the men and women whose labor made it all possible are vital elements of the state's heritage. Moreover, the state's petroleum industry had influence far beyond Oklahoma's borders. Technological innovations first tried in the Oklahoma oil fields revolutionized the industry, and the oil fortunes made within the state laid the foundations for some of the world's greatest energy companies, which went on to develop the petroleum industry in dozens of other countries. (*Early Oklahoma Oil and Gas, Dr. Kenny Franks*)

In 1963, the Oklahoma Petroleum Council, later to be merged into the Mid-Continent Oil and Gas Association, and the Oklahoma Historical Society began a cooperative program to mark some of the significant sites and events in the history of the petroleum industry in Oklahoma.

The participation of the Council and the Association in this activity has been coordinated by a Historical Committee, which works with the Historical Society on research, site selection and dedication plans.

In only one other state has there been such a systematic method of telling the story, by means of historical monuments, of the significant role played by oil and gas.

#### 1. OKLAHOMA'S FIRST COMMERCIAL OIL WELL

Nellie Johnstone No. 1, first commercial oil well in Indian Territory, completed April 15, 1897, by the Cudahy Oil Company, on the south bank of the Caney River. Site is 3.1 miles northwest of this marker.

Oklahoma Historical Society and State Highway Commission 1963 Metal Highway Marker on U.S. Highway 75 East of Bartlesville

#### 2. STATE'S EARLIEST OIL REFINERY

Muskogee Oil Refining Company, organized in March 1905, built a "finishing plant" near this site in November 1905. It soon was producing lamp kerosene, lubricating oil and industrial fuel – the beginning of oil refining in Oklahoma, a leading industry today.

Oklahoma Historical Society and State Highway Commission, 1965 Metal Highway Marker South of Muskogee on U.S. Highway 69

#### 3. BIRTHPLACE OF INTERSTATE OIL AND GAS COMPACT COMMISSION

Original plans for creating Interstate Compact to Conserve Oil and Gas were developed on December 4, 1934, at the home of Governor-elect E.W. Marland located one-half mile northeast of this spot. Participants from twelve oil-producing states took part in these discussions of national and international significance.

The purpose was to form a compact for bringing about conservation and prevention of waste in petroleum resources through coordinated efforts of states.

The Compact, creating the Interstate Oil and Gas Compact Commission, was approved February 16, 1935, in Dallas, Texas, and was ratified in the same year by the Legislatures of Oklahoma, Texas, New Mexico, Colorado, Illinois, and Kansas, and consented to by Congress August 27, 1935.

By 1966, thirty states were active members, and three were associate members. Official observers included representatives of Alberta and Saskatchewan in Canada, Columbia and Venezuela in South America, U.S. Department of Defense and Interior, and the Federal Power Commission.

Currently they have 36 states with active membership in the IOGCC.

Headquarters of the Compact Commission established on the Capitol Grounds in Oklahoma City.

Oklahoma Historical Society 1966

Granite monument in front of the Pioneer Woman Museum in Ponca City Granite monument to the east of the Compact Commission offices parking lot in Oklahoma City.

#### 4. OKLAHOMA CITY OIL FIELD

Oklahoma City oil and gas field discovery well brought in December 4, 1928 is approximately six miles southeast of this marker.

From such beginnings, the sprawling Oklahoma City oil and gas field became one of the world's major oil producing areas, ranking eighth in the nation during the first 40 years of existence. In this time the field yielded 733,543,000 barrels of oil and still continues to produce today.

Discovery and development of Oklahoma City oil field added great stability to the economy of both Oklahoma City and the State of Oklahoma – providing financial incentive for cultural and industrial progress. In tapping the prolific Wilcox producing zone on March 25, 1930, the Mary Sudik No. 1 well blew "wild" for more than 11 days, thereby distinguishing itself as the "most publicized oil well in the world". Rapid development of the oil field, and problems created thereby, sparked passage of first comprehensive state legislation for conservation of oil and gas, thus providing model statutes for other states to follow.

To reach oil reserves underlying the Oklahoma State Capitol Building, one well was slant- drilled from across the street to oil sands beneath the Capitol. This well is known as the "Petunia No. 1" because of the fact that the well was drilled in the middle of a Petunia flowerbed. This well is located on the south side of the State Capitol building.

The discovery well and the "Wild Mary Sudik" were both drilled by Indian Territory Illuminating Oil Company, an affiliate of Cities Service Oil Company, and by Foster Petroleum Company.

Oklahoma Historical Society 1968 Granite monument near the steps of the State Capitol in Oklahoma City

#### 5. TULSA: OIL CAPITAL OF THE WORLD

Tulsa has long been known as the Oil Capital of the World and the city that oil built. The rise of Tulsa to a place of preeminence in the petroleum industry began on June 25, 1901, when a well was brought in at Red Fork across the Arkansas River to the southwest. Tulsa leaders caused a bridge to be built between the two points and national publicity focused attention on Tulsa as a center of a new oil region.

When a major oil strike took place at the nearby Glenn Pool, on November 22, 1905, the production of oil in the area became so great that the term "Oil Capital of the World" was universally applied to Tulsa. Other fields were discovered and developed in adjacent areas to a point where, for a time, it was the largest oil-producing center on earth.

Tulsa remained in the forefront of exploration and development, financing, equipment manufacturing, and provided skills and executive direction for a growing, worldwide industry– hence continued to hold the title: Oil Capital of the World.

Oklahoma Historical Society 1969 Horizontal granite monument in Tulsa's Civic Center

#### 6. OIL IN THE OSAGE INDIAN NATION AND THE "MILLION DOLLAR ELM"

Symbolic of the impact oil had on the people of the Osage Indian Nation is the so-called "Million Dollar Elm". It was given this name because in its shade millions of dollars worth of Osage oil leases were auctioned. It was planted at this site sometime during the latter part of the 19<sup>th</sup> Century as an ornament and for shade. The name was not given by tribal leaders, but by reporters and magazine writers who were dramatizing the events when important heads and founders of the world's greatest oil companies came in person to bid. The auctioneer himself, the historic Colonel Walters, became famous because of his success in getting top bids.

The story of oil and the Osages is one of the most glamorous facets of the oil industry in America. It began with the drilling of the first well in the Osage in October 1897.

On March 2, 1922, the first 160-acre tract to bring a million dollars or more was in the NE 25-27N-05E. Skelly Oil Company and Phillips Petroleum Company bid jointly on this

tract. Highest bonus paid for a 160-acre tract was by Midland Oil Company, March 29, 1924 - \$1,990,000 for a tract in the NW 14-27N-05E.

A total of 18 tracts brought bonuses of \$1,000,000 or more.

By November 1969, the Osage lands had produced a billion barrels of oil, and it was estimated that two billion barrels remained in the area.

Oklahoma Historical Society and Oklahoma Petroleum Council 1970 Granite monument on campus of Osage Indian Agency in Pawhuska

#### 7. INTERNATIONAL PETROLEUM EXPOSITION

The International Petroleum Exposition was founded in Tulsa, Oklahoma, in 1923 providing a display to the World of the latest in equipment, operational ideas, and practices used in the petroleum and related industries.

When the first Exposition was held, it was a street-bazaar type of show with equipment displays valued at \$100,000. By the time of the sixteenth exhibition in 1971, it had grown to include more than five hundred of the world's leading manufacturers, services, and supply companies. The exhibits were valued at more than \$1,000,000,000.

The International Petroleum Exposition introduced many innovations in equipment, such as the steel derrick, and fostered foreign trade by promoting exports of oil equipment, thus influencing other countries in developing their own petroleum resources.

L.B. Jackson, an independent oilman, was the first president of the Exposition. The second was W.G. Skelly, who founded Skelly Oil Company and presided over the International Petroleum Exposition for thirty-two years. W.K. Warren, founder of Warren Petroleum Corporation was president of the Exposition for ten years.

Other oilmen who have headed the Exposition are: R.L. Kidd, one-time chairman of Cities Services Oil Company, and Randolph Yost, president of Amoco Production Company.

Oklahoma Historical Society with Oklahoma Petroleum Council 1971 Granite monument at main entrance to Tulsa Exposition Center in Expo Square, Tulsa

#### 8. FIRST GAS PROCESSING PLANT WEST OF THE MISSISSIPPI RIVER

The gas processing industry west of the Mississippi River had its beginnings near here in 1909. At the D.W. Franchot and Company plant three miles west of this marker, liquid hydrocarbons were extracted from gas produced with oil in the surrounding Glenn Pool. This pool was discovered on November 22, 1905, and provided raw material for the first gas processing plant. By 1920, 315 plants had been built in Oklahoma.

Expansion of the gas processing industry grew out of conservation of liquids contained in natural gas. This natural gasoline, as it was called, initially was used to fuel the increasing numbers of automobiles. Residue gas was used to fuel oil field operations and was piped to nearby towns for heating and lighting.

With the rapid growth of gas processing in Oklahoma and surrounding oil states, gas processing became a major United States industry. By 1970, natural gas and the products of gas processing constituted 58 percent of the nation's total petroleum energy production. Oklahoma plants had processed 30 trillion cubic feet of gas and recovered 1.5 billion barrels of liquids by 1970.

Within a few years after gas processing had spread to Oklahoma, it spawned two other petroleum-related processing entities-the petrochemical and the LP-Gas or "bottled gas" industries.

Oklahoma Historical Society with Oklahoma Petroleum Council 1972 Granite monument at U.S. Highway 75 and 141<sup>st</sup> Street, Tulsa

#### 9. OKLAHOMA'S FIRST WATERFLOOD

Injection of water into an oil reservoir to increase recovery was first attempted in Oklahoma on an oil lease 5.8 miles east of this location.

From that effort, a recovery method previously used in eastern fields was adapted to conditions found in this area. Since then, waterflooding to obtain greater oil recovery has spread to adjoining states and around the world.

Bert Collins developed the initial waterflood, experimental in nature, on a shallow producing property in Rogers County in May 1931 on a Carter Oil Company lease. The test was encouraging and the method was applied to other oil reservoirs.

Water for modern flooding projects, treated to a purity often exceeding city requirements, is injected under high pressure into oil-bearing formations to force the oil through the strata to nearby producing wells from which it is pumped. On the average, 10 barrels of water is injected for each barrel of crude oil recovered.

The City of Nowata became the hub of waterflooding for the area with most of the field activity being in Rogers County where vast oil reserves had been proven.

Billions of barrels of crude oil have been recovered by waterflooding to provide man with increased supplies of energy and fuel that could still be locked in the earth without the industry's constant effort to improve its recovery methods.

Oklahoma Historical Society with Oklahoma Petroleum Council 1973 Granite monument at intersection of U.S. Highway 169 and Winganon Road, South of Nowata and West of Chelsea.

#### 10. HEALDTON: OKLAHOMA'S FIRST STATE-REGULATED OIL FIELD

Production of crude oil from the newly discovered Healdton field surrounding this marker site flooded the market with an oversupply of petroleum. Protesting that pipeline purchases were inadequate, producers claimed they were being deprived of individual rights to produce and sell their share of the field's production.

In response, the Oklahoma Corporation Commission, in May 1914, ordered the pipeline carrier to increase purchases of produced oil, provide facilities for rail shipment and build field tankage. The pipeline was further ordered to purchase oil ratably and equitably from Healdton producers.

This order resulting in proration of oil purchasing, nine months after the field's discovery in August 1913, made Healdton the first field in the state to be regulated by a state commission. This early-day proration was a forerunner of petroleum conservation laws to prevent physical and economic waste of petroleum energy in most oil states.

By late 1915, prolific production at Healdton and other Oklahoma oil fields supplied energy for a burgeoning automotive age in the United States and the Allied war machine of World War I. As the Healdton field boomed, the influx of oilmen overtaxed the community's facilities.

Hastily built stores, rooming and boarding houses and entertainment places turned the community into a typical oil boomtown. The principal boomtown area was called Ragtown.

Oklahoma Historical Society with Oklahoma Petroleum Council 1974 Granite monument on Highway 76 in Healdton, in front of Healdton Oil Museum

#### 11. WORLD'S FIRST SCHOOL OF PETROLEUM GEOLOGY

Charles Newton Gould, known as the "Father of Oklahoma Geology", established in 1900 at the University of Oklahoma what is now the School of Geology and Geophysics. It became the first school of petroleum geology in the World.

Gould's covered-wagon geological fieldwork added significantly to the energy and water-related geology of Oklahoma and the Southwest.

As a result of his pioneering faith in the scientific approach to oil and gas exploration, he, his professor associates and students established as a science the use of both surface and subsurface geology in the search for oil and gas. It was no until the early 1920's that geology, and later geophysics, gained acceptance and wider use as oil-finding techniques.

As our nation entered its Bicentennial year, the school's geology and geophysics graduates outnumbered those of any other university in the world. Its graduates are among the world's foremost petroleum geologists and geophysicists – having discovered significant oil and gas reserves throughout the world.

Today, these graduates and those of other universities make up the membership of the American Association of Petroleum Geologists, an association of scientists founded by Gould and others on the University of Oklahoma campus.

Oklahoma Historical Society with Oklahoma Petroleum Council 1975 Granite monument in front of Gould Hall on the University of Oklahoma campus, Norman

#### 12. OKLAHOMA'S OIL PIONEERS

Oklahoma's rise to prominence as a leading producer of oil, natural gas, and refined products can be attributed in great measure to the determination and hardy spirit of its pioneers in the industry. These were wildcatters, the roughnecks, drillers, pipeliners, the operators of primitive processing plants, and those who provided the risk capital.

As the industry evolved, innovators, geologists, engineers, scientists and management people joined these oil pioneers.

Through successes and frequent failures, there developed the sciences, the techniques, processes, and conservation approaches that earned for Oklahoma the title "the State that oil built". These developments show the way to economic benefits for all of Oklahoma and influenced technological progress in our nation and the world.

As a result of these pioneering efforts, Oklahoma was ranked as fourth largest crude oil producing state and was third in natural gas production in 1976, the Bicentennial year of the United States.

Oklahoma Historical Society with Oklahoma Petroleum Council 1976 Granite monument on grounds of Oklahoma Historical Society Building in the State Capitol Complex in Oklahoma City

#### 13. THE GREATER SEMINOLE OIL FIELD

The Greater Seminole oil field was one of several fields discovered in the mid-1920s that swung the United States' oil inventory from scarcity to surplus.

Discovery of five prolific Seminole area oil pools in 1926 and 1927 glutted the market, resulting in voluntary reductions in oil production and a slow-down in field development.

The Seminole City pool led the discovery race with the Hunton lime discovery by Indian Territory Illuminating Oil Company on March 7, 1926. It was followed on July 6, 1926 by discovery of the Wilcox sand production by Amerada Petroleum Company nearby. The Fixico well of R.F. Garland and Independent Oil Company penetrated the Wilcox sand on July 16<sup>th</sup>, flowing 1,500 barrels of oil daily. This well revealed the potential of Wilcox production in the area and started the Greater Seminole oil boom.

In rapid succession came the Searight, Earlsboro, Bowlegs and Little River pools.

Peak production of the Greater Seminole was 527,400 barrels on July 30, 1927. Production has continued for more than 50 years and totaled 201,246,000 barrels by the start of 1977.

Oil discoveries brought an estimated 20,000 oil field workers to the area, transforming Seminole into the last of the oil boomtowns – with several satellite tent and shack towns nearby.

Oklahoma Historical Society with Oklahoma Petroleum Council 1977 Granite monument near the entrance to the Seminole Municipal Park, on the north edge of Seminole on Highway 99

#### 14. BARTLESVILLE ENERGY TECHNOLOGY CENTER

Petroleum technology in the United States, as it is know today, began in Bartlesville on March 28, 1918, with the designation by the United States Government of this city as the site for what is now known as the Bartlesville Energy Technology Center. Known first as the Petroleum Experiment Station, the Center provided pioneering scientific and engineering research to industry. With research targeted on oil and gas field problems, the Center developed specialists in petroleum engineering and technology – pointing to the need for these specialists within the oil companies.

Conservation has been the keynote of the Center's work. Its research has contributed to orderly oil and gas field development, secondary and tertiary methods of recovery and more efficient methods of use.

Cooperative efforts of the petroleum industry and the Center have resulted in findings that have been useful in long range planning for the benefit of the public.

When the energy insufficiency surfaced in the 1970s, the Center provided enhanced recovery processes for producing a potential 40 billion more barrels of petroleum.

In addition to establishing the Center, the Bartlesville community has seen pioneering work by Cities Services, Phillips Petroleum and TRW-Reda companies that has helped bring the petroleum industry to its present scientific level.

Oklahoma Historical Society with Oklahoma Petroleum Council 1978 Granite monument on the grounds of the Bartlesville Energy Technology Center in Bartlesville

#### 15. OIL IN THE CUSHING-DRUMRIGHT AREA

Discovered in March 1912 by Tom Slick and C.B. Shaffer, the Cushing field became one of the greatest oil discoveries of the early 1900's – ranking as the nation's largest oil province for the next eight years.

Production peaked in May 1915 at 300,000 barrels daily. This glut of oil...

- Played havoc with domestic and international oil markets,
- Led to above ground storage exceeding 1.75 million barrels of unsold oil with resultant loss of valuable volatiles,
- Helped bring maturity to Oklahoma's oil industry and an awareness of conservation needs,
- Turned Cushing into a boomtown and vital supply center for area oil operations,
- Made the Cushing area a major processing center with 23 refineries,
- Brought into being a new town, Drumright, located near the discovery well,
- Provided much of the increased U.S. oil supply during World War I that prompted Britain's Lord Curzon to state, "The Allies floated to victory on a sea of oil!"

In 1919, the Cushing-Drumright area accounted for 17 percent of the United States and 3 percent of the World's production of oil. Cumulative production exceeded 450,000,000 barrels by the end of 1979.

Cushing retains its role in oil history as the "the pipeline crossroads of the world". Here in 1979, is the greatest concentration of major carriers in the world, with 23 pipeline systems and total capacity of over 30,000,000 barrels.

Oklahoma Historical Society with Oklahoma Petroleum Council 1979 Granite monument on the grounds of City Hall in Cushing

#### 16. PATRIARCH PETROCHEMICAL PLANT OF THE SOUTHWEST

The manufacture of chemicals from petroleum had its beginnings in the Southwest at the Tallant gas processing plant located 3 miles north of here at the bend of State Highway 11 and Bird Creek.

Built in 1926 by a Cities Service Company subsidiary, the plant process was the research answer to red rust produced in transmission to market of natural gas from the Burbank, Oklahoma field.

The liquid by-product of Burbank gas treatment was first processed into formaldehyde preservant and alcohols. Processing refinements produced other petrochemicals used in solvents, photographic chemicals, preservatives, medical products, refrigerants, safety glass, adhesives and disinfectants.

World War II shifted production of Tallant petrochemicals to high-priority war effort necessities, contributing to development of all-weather plywoods for assault boats, pontoon bridges, torpedo boats, planes and aircraft carrier decking.

Another Tallant petrochemical was used in making shatterproof glass that protected crews of bombers and other war craft.

On battlefields, derivatives of Tallant petrochemicals gave relief from pain to the injured, went into wartime medicines and anesthetics, disinfected against disease and kept in transit foods refrigerated.

Recognized as the patriarch petrochemical plant, it was retired in 1954 and the complex at the bend of Bird Creek partially dismantled. But, the process that had its beginnings in 1926 is still used elsewhere.

Oklahoma Historical Society with Oklahoma Petroleum Council 1981 Granite monument on the grounds of the Bigheart Historical Museum at 6<sup>th</sup> and Main in Barnsdall

#### 17. THE ANADARKO BASIN

The Deep Anadarko Basin of Western Oklahoma is one of the most prolific gas provinces in North America. Wells drilled here have been among the world's deepest.

The Bertha Rogers No. 1 in Washita County, drilled in 1971 to 31,441 feet, was at the time the world's deepest well. In 1979, the No. 1 Sanders well near Sayre became Oklahoma's deepest gas producer at 24,996 feet. When controls on gas prices were lifted, Anadarko justified the faith and perseverance of The GHK Company and other operators who pioneered in deep drilling.

The shallow horizons of Greater Anadarko account for much of this nation's proved gas reserves. Deeper sediments below 15,000 feet remain virtually unexplored. Renewed assessment of some 22,000 cubic miles of deep sediments may carry over into the 21<sup>st</sup> Century.

For the 20<sup>th</sup> Century's final quarter the Basin remains the frontier of deep drilling technology centered on Elk City, "Deep Gas Capital of the World". As gas prices equate more closely to value, the nation's needs may be met increasingly from this massive sedimentary basin, a focal point in drilling innovation and geological interpretation.

In re-energizing America, Anadarko will not yield its gas easily or briefly. Promised rewards lying beyond the threshold of drilling techniques demand massive investment. In challenging the inventive enterprise of America's energy industry, this Basin will remain the heartland of technology in penetrating the earth's crust.

Oklahoma Historical Society with Oklahoma Petroleum Council 1981 Granite monument on the grounds of Elk City's Old Town Museum in Elk City

#### 18. PANHANDLE AREA NATURAL GAS

The largest individual gas reserve in the United States covers much of the Oklahoma Panhandle, extending northward from Texas through this area and into Kansas. This sprawling Hugoton-Panhandle field provides gas to comfort mankind, fire the boilers of industry and undergirds the nation's economy.

Hugoton-Panhandle gas provides the world's largest source of helium, from which the U.S. Government has drawn a 40-year supply stockpile, and spacecraft and other industries obtain current needs.

The Texas part of the field was discovered in 1918, based on the surface survey and recommendations of Oklahoma's "Covered Wagon Geologist", Charles N. Gould, in 1904-1905. Gas from the deep formation was discovered in southwestern Kansas in 1922. Step-out drilling northward from Texas and southward from Kansas revealed one huge tri-state field covering five million productive acres in parts of 20 counties. Development of these gas reserves was hampered by lack of market outlet.

This huge undeveloped reserve was to figure mightily in the "birthing" of the natural gas industry of the world. Completion of a 24-inch, high-pressure line from the field to Chicago area markets in 1931 ushered in the age of long-distance pipeline transportation of energy and the widespread use of gas at points distant from gas source.

Oklahoma Historical Society with Oklahoma-Kansas Oil and Gas Association 1982 Granite monument on the grounds of No Man's Land Regional Park in Guymon

#### **19. OKLAHOMA: WHERE REFLECTION SEISMOGRAPH WAS BORN**

Oklahoma is the birthplace of the reflection seismic technique of oil exploration. This geophysical method records reflected seismic waves as they travel through the earth, helping to find oil-bearing formations. It has been responsible for discovery of many of the world's largest oil and gas fields, containing billions of barrels of oil and trillions of cubic feet of natural gas.

Dr. J.C. Karcher, an Oklahoma physicist, led pioneering research and development. The Arbuckle Mountains of Oklahoma were selected for a pilot survey of the technique and equipment, because an entire geologic section from the basal Permian to the basement mass of granite is exposed here. This survey followed limited testing in June 1921 in the outskirts of Oklahoma City.

Verification and confirmation testing was conducted in the Arbuckles beginning July 4, 1921 by Dr. Karcher and Dr. W.P. Haseman, Dr. D.W. Ohern and Dr. Irving Perrine, of the University of Oklahoma. Results were promising.

The world's first reflection seismograph geologic section was measured on August 9,1921 along Vines Branch, a few miles north of Dougherty.

The reflection technique has become the major method of energy exploration throughout the world. By 1983, more than 70 percent of the 18,600 members of the Society of Exploration Geophysicists in 112 countries were involved in reflection seismography.

Oklahoma Historical Society with Oklahoma-Kansas Oil and Gas Association 1983 Granite monument at first seismic outlook on southbound Interstate 35 south of Exit 51, about 20 miles north of Ardmore

Reprinted by permission of the Oklahoma Mid-Continent Oil and Gas Association

## Appendix C

## What a Barrel of Crude Oil Makes

(1 barrel contains 42 gallons)

Product	Gallons <u>Per Barrel</u>
Gasoline	19.4
Distillate Fuel Oil (Includes both home heating oil and diesel fuel)	9.7
Kerosene-TypeJet Fuel	4.3
Coke	2.0
Residual Fuel Oil (Heavy oils used as fuels in industry, marine transportation, and for electric power generation)	1.9
Liquefied Refinery Gases	1.9
Still Gas	1.8
Asphalt and Road Oil	1.4
Petrochemicals Feedstocks	1.1
Lubricants	0.5
Kerosene	0.2
Other	0.3

Notes:

Figures are based on average yields for U.S. refineries in 2000. One barrel contains 42 gallons of crude oil. The total volume of products made is 2.6 gallons greater than the original 42 gallons of crude oil. This represents "processing gain."

Source: American Petroleum Institute (API)

## Appendix D

## Petrochemicals: Raw Materials for More than 3,000 Everyday Products

Oil does a lot more than simply provide fuel for our cars and trucks, keep our homes and offices comfortable, and power our industries. Oil is a key ingredient in making thousands of products that make our lives easier – and in many cases – help us live better and longer lives. From lipstick to aspirin and diapers to roller blades, petrochemicals play a vital part. Here are just a few examples.

Food preservatives Soft contact lens Antihistamines Shampoo Hair Dryers Clothing Safety glass Toothpaste Flowerpots Blenders Life jackets Dishes Anesthetics Vitamin capsules Dves Hang gliders Patio screens Foul weather gear House paint Insecticides Compact discs Piano keys Perfumes Sunglasses Tents Nylon rope

Glue Photographs Balloons Audio Cassettes **CD** Players Containers Credit Cards Deodorant Dinnerware Eyeglass Frames Infant Seats Medical Equipment Pantyhose **Roller Blades** Shaving Cream Syringes Telephones Toys Aspirin **Baby Strollers** Candles Computers Cravons **DVDs** Food Storage Bags Ink

Source: American Petroleum Institute (API)

## Appendix E

## Definitions and Terms Used In This Publication

**API:** The American Petroleum Institute, a trade association.

**API gravity:** American Petroleum Institute measure of specific gravity of crude oil or condensate in degrees. An arbitrary scale expressing the gravity or density of liquid petroleum products. The measuring scale is calibrated in terms of degrees API; it is calculated as follows:

Degrees API = (141.5 / specific gravity 60 degrees F / 60 degrees F) – 131.5

**Associated-dissolved natural gas:** Natural gas that occurs in crude oil reservoirs either as free gas (associated) or as gas in solution with crude oil (dissolved gas). Also see **Natural gas**.

#### Associated natural gas: See associated-dissolved natural gas and Natural gas.

**ASTM:** The acronym for the American Society for Testing and Materials.

Barrel: A unit of volume equal to 42 U.S. gallons.

**Barrels per Calendar day:** The amount of input that a distillation facility can process under usual operating conditions. The amount is expressed in terms of capacity during a 24-hour period and reduces the maximum processing capability of all units at the facility under continuous operation to account for the following limitations that may delay, interrupt, or slow down production.

- the capability of downstream processing units to absorb the output of crude oil processing facilities of a given refinery. No reduction is necessary for intermediate streams that are distributed to other than downstream facilities as part of a refinery's normal operation;
- 2. the types and grades of inputs to be processed;
- 3. the types and grades of products expected to be manufactured;
- 4. the environmental constraints associated with refinery operations;
- 5. the reduction of capacity for scheduled downtime due to such conditions as routine inspection, maintenance, repairs, and turnaround; and
- 6. the reduction of capacity for unscheduled downtime due to such conditions as mechanical problems, repairs, and slowdowns.

**Barrels per Stream day:** The maximum number of barrels of input that a distillation facility can process within a 24-hour period when running at full capacity under optimal crude and product slate conditions with no allowance for downtime.

**bbl:** The abbreviation for barrel(s).

**bbl/d:** The abbreviation for barrel(s) per day.

**bcd:** The abbreviation for Barrel(s) per Calendar day.

bcf: The abbreviation for billion cubic feet.

**British thermal unit:** The quantity of heat required to raise the temperature of 1 pound of liquid water by 1 degree Fahrenheit at the temperature at which water has its greatest density (approximately 39 degrees Fahrenheit).

**Btu:** The abbreviation for British thermal unit(s).

Btu conversion factors: Btu conversion factors for site energy are as follows:

Electricity ..... 3,412 Btu/kilowatt-hour Natural Gas ..... 1,031 Btu/cubic foot Fuel Oil No. 1 ..... 135,000 Btu/gallon Kerosene ..... 135,000/gallon Fuel Oil No. 2 ..... 138,690 Btu/gallon LPG (Propane) ..... 91,330 Btu/gallon Wood ..... 20 million Btu/cord

**Casinghead gas (or oil well gas):** Natural gas produced along with crude oil from oil wells. It contains either dissolved or associated gas or both.

**Coal bed methane:** Methane is generated during coal formation and is contained in the coal microstructure. Typical recovery entails pumping water out of the coal to allow the gas to escape. Methane is the principal component of natural gas.

**Coke (petroleum):** A residue high in carbon content and low in hydrogen that is the final product of thermal decomposition in the condensation process in cracking. This product is reported as marketable coke or catalyst coke. The conversion is 5 barrels (of 42 U.S. gallons each) per short ton. Coke from petroleum has a heating value of 6.024 million Btu per barrel.

**Completion (oil/gas production):** The term refers to the installation of permanent equipment for the production of oil or gas. If a well is equipped to produce only oil or gas from one zone or reservoir, the definition of a "well" (classified as an oil well or gas well) and the definition of a "completion" are identical. However, if a well is equipped to produce oil and/or gas separately from more than one reservoir, a "well" is not synonymous with a "completion." (See **Well**.)

**Condensate (lease condensate):** A natural gas liquid recovered from associated and nonassociated gas wells from lease separators or field facilities, reported in barrels of 42 U.S. gallons at atmospheric pressure and 60 degrees Fahrenheit.

**Crude Oil:** A mixture of hydrocarbons that exists in liquid phase in natural underground reservoirs and remains liquid at atmospheric pressure after passing through surface separating facilities. Depending upon the characteristics of the crude stream, it may also include:

- Small amounts of hydrocarbons that exist in gaseous phase in natural underground reservoirs but are liquid at atmospheric pressure after being recovered from oil well (casinghead) gas in lease separators and are subsequently commingled with the crude stream without being separately measured. Lease condensate recovered as a liquid from natural gas wells in lease or field separation facilities and later mixed into the crude stream is also included;
- 2. Small amounts of nonhydrocarbons produced with the oil, such as sulfur and various metals;
- 3. Drip gases, and liquid hydrocarbons produced from tar sands, gilsonite, and oil shale.

Liquids produced at natural gas processing plants are excluded. Crude oil is refined to produce a wide array of petroleum products, including heating oils; gasoline, diesel and jet fuels; lubricants; asphalt; ethane, propane, and butane; and many other products used for their energy or chemical content.

**Cubic foot (cf), natural gas:** The amount of natural gas contained at standard temperature and pressure (60 degrees Fahrenheit and 14.73 pounds standard per square inch) in a cube whose edges are one foot long.

**Distillate fuel oil:** A general classification for one of the petroleum fractions produced in conventional distillation operations. It includes diesel fuels and fuel oils. Products known as No. 1, No. 2, and No. 4 diesel fuel are used in on-highway diesel engines, such as those in trucks and automobiles, as well as off-highway engines, such as those in railroad locomotives and agricultural machinery. Products known as No. 1, No. 2, and No. 4 fuel oils are used primarily for space heating and electric power generation.

**No. 1 Distillate:** A light petroleum distillate that can be used as either a diesel fuel (see **No. 1 Diesel Fuel**) or a fuel oil. See **No. 1 Fuel Oil**.

- **No. 1 Diesel Fuel:** A light distillate fuel oil that has distillation temperatures of 550 degrees Fahrenheit at the 90-percent point and meets the specifications defined in ASTM Specifications D 975. It is used in high-speed diesel engines, such as those in city buses and similar vehicles. See **No. 1 Distillate**.
- No. 1 Fuel Oil: A light distillate fuel oil that has distillation temperatures of 400 degrees Fahrenheit at the 10-percent recovery point and 550 degrees Fahrenheit at the 90percent point and meets the specifications defined in ASTM Specification D 396. It is used primarily as fuel for portable outdoor stoves and portable outdoor heaters. See No. 1 Distillate.

**No. 2 Distillate:** A petroleum distillate that can be used as either a diesel fuel (see **No. 2 Diesel Fuel**) or a fuel oil. See **No. 2 Fuel oil** below.

- No. 2 Diesel Fuel: A fuel that has distillation temperatures of 500 degrees Fahrenheit at the 10-percent recovery point and 640 degrees Fahrenheit at the 90-percent recovery point and meets the specifications defined in ASTM Specifications D 975. It is used in high-speed diesel engines, such as those in railroad locomotives, trucks, and automobiles. See No. 2 Distillate.
- Low Sulfur No. 2 Diesel Fuel: No. 2 diesel fuel that has a sulfur level no higher than 0.05 percent by weight. It is used primarily in motor vehicles diesel engines for on-highway use.
- **High Sulfur No. 2 Diesel Fuel:** No. 2 diesel fuel that has a sulfur level above 0.05 percent by weight.
- No. 2 Fuel Oil (Heating Oil): A distillate fuel oil that has distillation temperatures of 400 degrees Fahrenheit at the 10-percent recovery point and 640 degrees Fahrenheit at the 90-percent recovery point and meets the specifications defined in ASTM Specification D 396. It is used in atomizing type burners for domestic heating or for moderate capacity commercial/industrial burner units. See No. 2 Distillate.

**No. 4 Fuel:** A distillate fuel oil made by blending distillate fuel oil and residual fuel oil stocks. It conforms to ASTM Specification D 396 or Federal Specification VV-F-815C and is used extensively in industrial plants and in commercial burner installations that are not equipped with preheating facilities. It also includes No. 4 diesel fuel used for low- and medium-speed diesel engines and conforms to ASTM Specification D 975.

#### No. 4 Diesel Fuel and No. 4 Fuel Oil: See No. 4 Fuel above.

**DOE:** Department of Energy

Dry gas: See Dry natural gas below.

**Dry hole:** An exploratory or development well found to be incapable of producing either oil or gas in sufficient quantities to justify completion as an oil or gas well. Also see **Well.** 

**Dry natural gas:** Natural gas, which remains after: 1) the liquefiable hydrocarbon portion has been removed from the gas stream (i.e., gas after lease, field, and/or plant separation); and 2) any volumes of nonhydrocarbon gases have been removed where they occur in sufficient quantity to render the gas unmarketable. Note: Dry natural gas is also known as consumer-grade natural gas. The parameters for measurement are cubic feet at 60 degrees Fahrenheit and 14.73 pounds per square inch absolute. Also see **Natural gas.** 

**EIA:** The Energy Information Administration. An independent agency within the U.S. Department of Energy that develops surveys, collects energy data, and analyzes and models energy issues. The Agency must meet the requests of Congress, other elements within the Department of Energy, Federal Energy Regulatory Commission, the Executive Branch, its own independent needs, and assist the general public, or other interest groups, without taking a policy position.

**Exploratory well:** A hole drilled: a) to find and produce oil or gas in an area previously considered unproductive area; b) to find a new reservoir in a known field, i.e., one previously producing oil and gas from another reservoir, or c) to extend the limit of a known oil or gas reservoir.

**Fahrenheit:** A temperature scale on which the boiling point of water is at 212 degrees above zero on the scale and the freezing point is at 32 degrees above zero at standard atmospheric pressure.

**Field:** An area consisting of a single reservoir or multiple reservoirs all grouped on, or related to, the same individual geological structure feature and/or stratigraphic condition. There may be two or more reservoirs in a field that are separated vertically by intervening impervious strata or laterally by local geologic barriers, or by both.

**Footage drilled:** Total footage for wells in various categories, as reported for any specified period, includes 1) the deepest total depth (length of well bores) of all wells drilled from the surface, 2) the total of all bypassed footage drilled in connection with reported wells, and 3) all new footage drilled for directional sidetrack wells. Footage reported for directional sidetrack wells does not include footage in the common bore that is reported as footage for the original well. In the case of old wells drilled deeper, the reported footage is that which was drilled below the total depth of the old well.

**Gallon:** A volumetric measure equal to 4 quarts (231 cubic inches) used to measure fuel oil. One barrel equals 42 gallons.

**Gas well:** A well completed for production of natural gas from one or more gas zones or reservoirs. Such wells contain no completions for the production of crude oil.

**Hydrocarbon:** An organic chemical compound of hydrogen and carbon in the gaseous, liquid, or solid phase. The molecular structure of hydrocarbon compounds varies from the simplest (methane, a constituent of natural gas) to the very heavy and very complex.

**Jet fuel:** A refined petroleum product used in jet aircraft engines. It includes kerosene-type jet and naphtha-type jet fuel.

**Kerosene:** Alight petroleum distillate that is used in space heaters, cook stoves, and water heaters and is suitable for use as a light source when burned in wick-fed lamps. Kerosene has a maximum distillation temperature of 400 degrees Fahrenheit at the 10-percent recovery point, a final boiling point of 572 degrees Fahrenheit, and a minimum flash point of 100 degrees Fahrenheit. Included is No. 1-K and No. 2-K, the two grades recognized by ASTM Specification D 3699 as well as all other grades of kerosene called range or stove oil, which have properties similar to those of No. 1 fuel oil. Also see **Kerosene-type jet fuel.** 

**Kerosene-type jet fuel:** A kerosene-based product having a maximum distillation temperature of 400 degrees Fahrenheit at the 10-percent recovery point and a final maximum boiling point of 572 degrees Fahrenheit and meeting ASTM Specifications D 1655 and Military Specifications

MIL-T-5624P and MIL-T-83133D (Grades JP-5 and JP-8). It is used for commercial and military turbojet and turboprop aircraft engines.

**Lubricants:** Substances used to reduce friction-bearing surfaces, or incorporated into other materials used as processing aids in the manufacture of other products, or used as carriers of other materials. Petroleum lubricants may be produced either from distillates or residues. Lubricants include all grades of lubricating oils, from spindle oil to cylinder oil to those used in greases.

**Marketed production:** Gross withdrawals less gas used for repressuring, quantities vented and flared, and nonhydrocarbon gases removed in treating or processing operations. Includes all quantities of gas used in field and processing plant operations.

**Mcf:** One thousand cubic feet.

**Methane:** A colorless, flammable, odorless hydrocarbon gas (CH<sub>4</sub>), which is the major component of natural gas. It is also an important source of hydrogen in various industrial processes.

**MMbbl/d:** One million barrels of oil per day.

MMBtu: One million British thermal units.

**MMcf:** One million cubic feet.

**MMgal/d:** One million gallons per day.

Natural gas: A gaseous mixture of hydrocarbon compounds, the primary one being methane.

Natural gas, "dry": See Dry natural gas (above).

**Natural gas marketed production:** Gross withdrawals of natural gas from production reservoirs, less gas used for reservoir repressuring, nonhydrocarbon gases removed in treating and processing operations, and quantities vented and flared.

#### Natural gas production: See Dry natural gas production.

New field: A field discovered during the report year.

**New field discoveries:** The volumes of proved reserves of crude oil, natural gas, and/or natural gas liquids discovered in new fields during the report year.

**Nonassociated natural gas:** Natural gas that is not in contact with significant quantities of crude oil in the reservoir. See **natural gas**.

**Oil:** A mixture of hydrocarbons usually existing in the liquid state in natural underground pools or reservoirs. Gas is often found in association with oil. Also see **Petroleum**.

**Oil reservoir:** An underground pool of liquid consisting of hydrocarbons, sulfur, oxygen, and nitrogen trapped within a geological formation and protected from evaporation by the overlying mineral strata.

**Oil well:** A well completed for the production of crude oil from at least one oil zone or reservoir.

**Oil well (casinghead) gas:** Associated and dissolved gas produced along with crude oil from oil completions.

**Operator (oil and/or gas well):** The person responsible for the management and day-to-day operation of one or more crude oil and/or natural gas wells as of December 31 of the report year. The operator is generally a working-interest owner or a company under contract to the working-interest owner(s). Wells included are those that have proved reserves of crude oil, natural gas, and/or lease condensate in the reservoirs associated with them, whether or not they are producing. Wells abandoned during the report year are also to be considered "operated" as of December 31.

**Petroleum:** A broadly defined class of liquid hydrocarbon mixtures. Included are crude oil, lease condensate, unfinished oils, refined products obtained from the processing of crude oil, and natural gas plant liquids. *Note:* Volumes of finished petroleum products include nonhydrocarbon compounds, such as additives and detergents, after they have been blended into the products.

**Petroleum consumption:** The sum of all refined petroleum products supplied. For each refined petroleum product, the amount supplied is calculated by adding production and imports, then subtracting changes in primary stocks (net withdrawals are a plus quantity and net additions are a minus quantity) and exports.

**Petroleum products:** Petroleum products are obtained from the processing of crude oil (including lease condensate), natural gas, and other hydrocarbon compounds. Petroleum products include unfinished oils, liquefied petroleum gases, pentanes plus, aviation gasoline, motor gasoline, naphtha-type jet fuel, kerosene-type jet fuel, kerosene, distillate fuel oil, residual fuel oil, petrochemical feedstocks, special naphthas, lubricants, waxes, petroleum coke, asphalt, road oil, still gas, and miscellaneous products.

**Petroleum refinery:** An installation that manufactures finished petroleum products from crude oil, unfinished oils, natural gas liquids, other hydrocarbons, and alcohol.

**Pipeline (natural gas):** A continuous pipe conduit, complete with such equipment as valves, compressor stations, communications systems, and meters for transporting natural and/or supplemental gas from one point to another, usually from a point in or beyond the producing field or processing plant to another pipeline or to points of utilization. Also refers to a company operating such facilities.

**Pipeline (petroleum):** Crude oil and product pipelines used to transport crude oil and petroleum products, respectively (including interstate, intrastate, and intracompany pipelines), within the 50 states and the District of Columbia.

**Producer:** A company engaged in the production and sale of natural gas from gas or oil wells with delivery generally at a point at or near the wellhead, the field, or the tailgate of a gas processing plant. For the purpose of company classification, a company primarily engaged in the exploration for, development of, and/or production of oil and/or natural gas.

**Production:** See production terms associated with specific energy types.

**Production (crude oil):** The volumes of crude oil that are extracted from oil reservoirs. These volumes are determined through measurement of the volumes delivered from lease storage tanks or at the point of custody transfer, with adjustment for 1) net differences between opening and closing lease inventories and 2) basic sediment and water. Crude oil used on the lease is considered production.

**Production (lease condensate):** The volume of lease condensate produced. Lease condensate volumes include only those volumes recovered from lease or field separation facilities.

**Production (natural gas):** The volume of natural gas withdrawn from reservoirs less 1) the volume returned to such reservoirs in cycling, repressuring of oil reservoirs, and conservation operations; less 2) shrinkage resulting from the removal of lease condensate; and less 3) nonhydrocarbon gases where they occur in sufficient quantity to render the gas unmarketable. Volumes of gas withdrawn from gas storage reservoirs and native gas, which has been transferred to the storage category, are not considered production. Flared and vented gas is also considered production. (This differs from "Marketed Production" which excludes flared and vented gas.)

**Production (natural gas, dry):** The volume of natural gas withdrawn from reservoirs during the report year less 1) the volume returned to such reservoirs in cycling, repressuring of oil reservoirs, and conservation operations; less 2) shrinkage resulting from the removal of lease condensate and plant liquids; and less 3) nonhydrocarbon gases where they occur in sufficient quantity to render the gas unmarketable. Volumes of gas withdrawn from gas storage reservoirs and native gas, which has been transferred to the storage category, are not considered production. This is not the same as marketed production, because the latter also excludes vented and flared gas, but contains plant liquids.

**Production (oil and gas):** The lifting of oil and gas to the surface and gathering, treating, field processing (as in the case of processing gas to extract liquid hydrocarbons), and field storage. The production function shall normally be regarded as terminating at the outlet valve on the lease or field production storage tank. If unusual physical or operational circumstances exist, it may be more appropriate to regard the production function as terminating at the first point at

which oil, gas, or gas liquids are delivered to a main pipeline, a common carrier, a refinery, or a marine terminal.

**Refinery:** An installation that manufactures finished petroleum products from crude oil, unfinished oils, natural gas liquids, other hydrocarbons, and oxygenates.

**Reservoir:** A porous and permeable underground formation containing an individual and separate natural accumulation of producible hydrocarbons (crude oil and/or natural gas) which is confined by impermeable rock or water barriers and is characterized by a single natural pressure system.

**Service well:** A well drilled, completed, or converted for the purpose of supporting production in an existing field. Wells of this class also are drilled or converted for the following specific purposes: gas injection (natural gas, propane, butane or fuel-gas); water injection; steam injection; air injection; salt water disposal; water supply for injection; observation; and injection for in-situ combustion.

**Tcf:** One trillion cubic feet.

**Well:** A hole drilled in the earth for the purpose of 1) finding or producing **crude oil** or **natural gas**; or 2) producing services related to the production of crude oil or natural gas.

**Wet natural gas:** A mixture of hydrocarbon compounds and small quantities of various nonhydrocarbons existing in the gaseous phase or in solution with crude oil in porous rock formations at reservoir conditions. The principal hydrocarbons normally contained in the mixture are methane, ethane, propane, butane, and pentane. Typical nonhydrocarbon gases that may be present in reservoir natural gas are water vapor, carbon dioxide, hydrogen sulfide, nitrogen and trace amounts of helium. Under reservoir conditions, natural gas and its associated liquefiable portions occur either in a single gaseous phase in the reservoir or in solution with crude oil and are not distinguishable at the time as separate substances. *Note:* The Securities and Exchange Commission and the Financial Accounting Standards Board refer to this product as **natural gas**.

Wildcat well: a well drilled to test for the present of oil or gas in a previously undeveloped area.

Source: Energy Information Administration