Statewide Transportation Improvement Program

FFY 2024-2027

OKLAHOMA Transportation



April 2024



March 13, 2024

A safe and efficient transportation system is the foundation upon which the State's economy rests. As Oklahoma's largest investment, our transportation system requires not only constant maintenance, but also constant planning for the future of our great state.

With the help of our state leadership and coordination with our state's Metropolitan Planning Organizations, we continue to identify areas in need of improvements and needed maintenance to preserve the integrity of our transportation infrastructure. The culmination of these planning activities is the Federal Fiscal Years 2024 - 2027 Statewide Transportation Improvement Program, a listing of priority transportation projects to be carried out over the next four years.

The Governor and the Oklahoma Legislature understand the state of our transportation system is directly related to the economic health of our state, as well as the prosperity and safety of all Oklahomans. With continued input from the public, our communities and our businesses, we reaffirm our commitment to provide a safe, economical, and effective transportation network for the people, commerce and communities of Oklahoma.

Tim J. Gatz Executive Director

"The mission of the Oklahoma Department of Transportation is to provide a safe, economical, and effective transportation network for the people, commerce and communities of Oklahoma."

Table of Contents

EXECUTIVE INTRODUCTION	1
ODOT COMMISSION AND EXECUTIVE DIRECTOR	2
ODOT DISTRICTS	3
COUNTY NAMES WITH DISTRICT NUMBERS	4
WHAT IS THE STIP?	5
SECTION 1: BALANCING PROCESS	6
SECTION 2: PERFORMANCE BASED PLANNING AND PROGRAMING	8
SECTION 3: PROJECT SELECTION	9
SECTION 4: PERFORMANCE MEASURES AND TARGET SETTING	10
SECTION 5: PROJECTS	12
FFY2024 PROJECTS	12
FFY2025 PROJECTS	23
FFY2026 PROJECTS	36
FFY2027 PROJECTS	49
SECTION 6: FREIGHT INVESTMENT PLAN PROJECTS	60
SECTION 7: TRANSIT PROGRAMS	61
FFY 2024 TRANSIT STATEWIDE LINE ITEMS	62
FFY 2025 TRANSIT STATEWIDE LINE ITEMS	63
FFY 2026 TRANSIT STATEWIDE LINE ITEMS	64
FFY 2027 TRANSIT STATEWIDE LINE ITEMS	65
ODOT Transit Asset Management – Transit State of Good Repair Targets	66
SECTION 8: METROPOLITAN PLANNING ORGANIZATIONS	67
MPO BOUNDARY MAP	69
SECTION 9: TRIBAL TRANSPORTATION PROGRAM	70
SECTION 10: COUNTY IMPROVEMENTS FOR ROADS AND BRIDGES PROGRAM	71
SECTION 11: FEDERAL LANDS HIGHWAY PROGRAM	72
SECTION 12: THE PUBLIC INVOLVEMENT PROCESS	73
	74
PROCEDURES FOR DEVELOPING THE TIP AND STIP	75

EXECUTIVE INTRODUCTION

The mission of the Oklahoma Department of Transportation is to provide a safe, economical and effective transportation network for the people, commerce and communities of Oklahoma.

The Oklahoma Department of Transportation develops a statewide Long Range Transportation Plan (LRTP) covering a minimum of 25 years, which is a policy plan, not a project plan. It presents policies specific to each mode of transportation and aids economic development through transportation improvements. The Department also develops an <u>8 Year Construction Work Plan</u> which encompasses State, Federal and Interstate highway improvement projects. Both plans and the STIP identify key transportation needs and facilitate the development, management and operation of safe transportation systems. The STIP includes capital and non-capital surface transportation projects, phases of projects including transportation alternatives; transit improvements; Tribal Transportation Program projects, Federal Lands Transportation Program projects and Federal Lands Access Program projects; Highway Safety Improvement Program projects; and accessible pedestrian walkways and bicycle facilities.

The Department would like to thank all citizens, federal agencies, elected and appointed officials, Tribal Governments, Metropolitan Planning Organizations, Regional Transportation Planning Organizations, and transportation users for their time and effort in providing input for this program.

ODOT COMMISSION AND EXECUTIVE DIRECTOR

COLORADO

Cimarron

Texas

TEXAS



District 1 Mr. Bob Coburn



District 3 Mr. T.W. Shannon



District 5/Vice-Chairman Mr. David Dyson



District 7 Mr. Stephen J. Laforge



District 2 Mr. James L. Grimsley



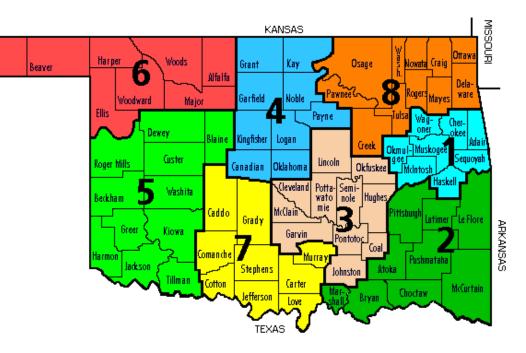
District 4 Mr. Don Freymiller



District 6 Mr. <u>Bobby J. Alex</u>ander



At Large Mr. Michael Junk





Chairman/District 8 Mr. Bob Peterson



Executive Director Mr. Tim J. Gatz

DISTRICT I – MUSKOGEE Location: 2800 S. 32nd - 74401 Phone (918) 687-5407; FAX (918) 687-9955

DISTRICT II - ANTLERS Mailing: PO Box Drawer 628 – 74523 Location E. Side of US271 2.0 S of Antlers Phone (580) 298-3371 FAX (580) 298-6152

DISTRICT III – ADA Mailing: PO Box 549 – 74820 Location: 12844 SH-3W Phone (580) 332-1526; FAX (580) 332-0261

DISTRICT IV - PERRY Mailing: PO Box 471 – 74820 Location: 2609 US-77W Phone (580) 336-7340; FAX (580) 336-7350

DISTRICT V – CLINTON Mailing: PO Box 1449 – 73601 Location: 1745 S US 183 Phone (580) 323-1431; FAX (580) 323-1430

DISTRICT VI – BUFFALO Mailing: PO Box 190 – 73834 Location: 18985 US 64 West Phone (580) 735-2561; FAX (580) 735-2248

DISTRICT VII – DUNCAN Mailing: PO Box 460 – 73534 Location: 2205 South US 81 Bypass Phone (580) 255-7586; FAX (580) 255-5064

DISTRICT VIII – TULSA Mailing: PO Box 660 – 73534 Location: 4002 N Mingo Valley Exp. – 74116 Phone (580) 838-9933; FAX (580) 832-9074

ODOT DISTRICTS

District Engineer Maintenance Engineer Construction Engineer

District Engineer Maintenance Engineer Construction Engineer

District Engineer Maint./Constr. Engineer West Maint./Constr. Engineer East

District Engineer Maintenance Engineer Asst. Dis. Engr. Maint. Rural Urban Constr. Engineer

District Engineer Maintenance Manager Construction Engineer

District Engineer Maintenance Manager Construction Engineer

District Engineer Maintenance Engineer Construction Engineer

District Engineer West Dis. Construction Engineer East Dis. Construction Engineer **Chris Wallace** Jonathan Arps Mattie Abbott

Anthony Echelle Jeff Fultz Ashley Hawkins

Ron Brown Matthew Helton Bill Wilkinson

Trenton January Rick Howland Brantley Hendrex Rick Howland

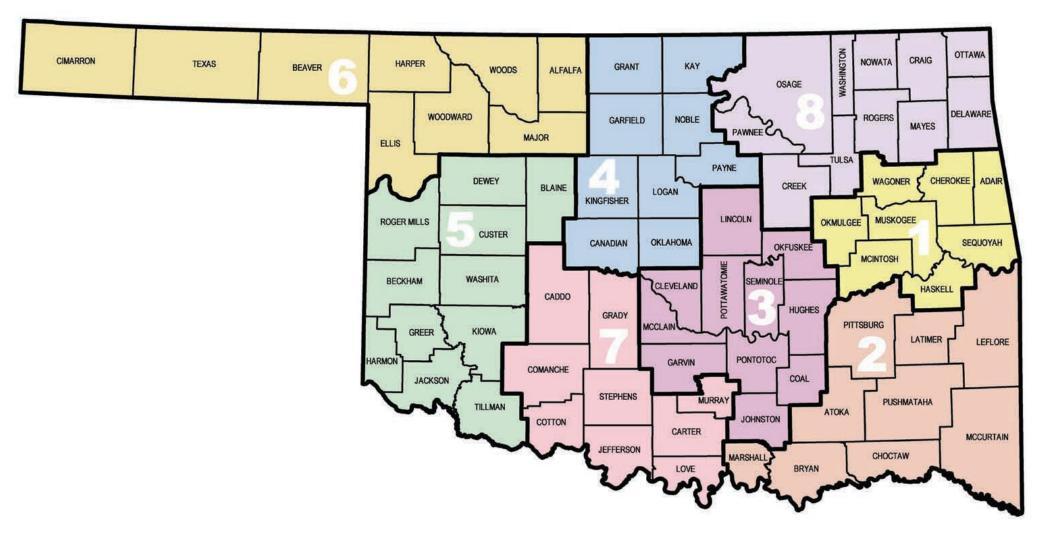
Brent Almquist Tim Tutten Will Snipes

Jon Logan Richard Dodgion Morgan Ridley

Jay Earp Tracy Terrill Cole Vonfeldt

Trapper Parks Jake Hoover Jennifer Bullard

COUNTY NAMES WITH DISTRICT NUMBERS



WHAT IS THE STIP?

Oklahoma's transportation system has many needs. Identifying and prioritizing those needs is a continuous process of evaluating state and regional transportation system requirements at the broadest level. It includes a progression of planning activities which help establish a context for sound policy decisions and is an avenue for involving the public in transportation planning to support the state and regional vision for the future. The Statewide Transportation Improvement Program (STIP) is a financially constrained program which identifies priority and regionally significant transportation projects based on extensive planning. These are projects in which funding is reasonably anticipated to be available in order to implement during the next four (4) years. This is not a final schedule of projects but is a "best estimate" at the time of STIP development. Only the projects in the first year of an approved STIP constitute an "agreed to" list for subsequent scheduling and implementation. The STIP serves as a short-range planning tool which educates the public on future transportation needs and assures that federal funds are spent on projects consistent with approved long-range plans.

The State develops a new STIP biennially in direct relationship to the currently approved 8 Year Construction Work Plan. It is revised through a series of amendments which may be necessary due to a variety of factors, such as funding changes, project scope changes, or even a requested change in priority.

This STIP was developed under the guidelines provided by Title 23 United States Code (USC), Section 135 Statewide Planning. A federally-approved STIP is required for projects to be eligible for federal funding under Title 23 USC and Title 49 USC, Chapter 53.

SECTION 1: BALANCING PROCESS

Federal regulations require that the STIP be fiscally constrained by year. The budgetary projections, established through a systematic evaluation of the Department's anticipated Federal-Aid and State revenues and expenditures, as well as previously unobligated balances in funding categories, earmarks and other mandatory programs, are utilized to assure this. In addition, the Federal-Aid amount includes a 7.5% projection overstatement to avoid any potential loss of future Federal Aid funds due to under programming. Projections were performed for Federal Fiscal Years 2024-2027 with the Federal Fiscal Year defined as beginning October 1st and ending on September 30th. If federal funding received varies from original estimates, the number of projects included in any one year will be revised accordingly.

		FFY 2024-202	27 F	Fiscal Constraint Anticipated	1 R	evenue and Expenses-updat	ted	
Funding Source		2024		2025		2026		2027
FHWA		993,779,078		973,112,377		746,864,989		763,198,945
State		327,955,597		545,330,485		410,785,462		405,065,034
Other		7,735,989		125,795,321		154,437		33,651,000
FTA		28,998,059		28,998,059		28,998,059		28,998,059
Total		1,357,168,723		1,674,736,242		1,186,802,946		1,230,913,038
Expenses		2024		2025		2026		2027
FHWA *	1	993,779,078	1	973,112,377		746,864,989		763,198,945
State	2 3	327,955,597	2 3	545,330,485		410,785,462		405,065,034
Other		7,735,989	1	125,795,321		154,437	1	33,651,000
FTA		28,998,059		28,998,059		28,998,059		28,998,059
Total		1,357,168,723		1,674,736,242		1,186,802,946		1,230,913,038
		5M Mega grant, \$20M Raise g	gran	t, \$839K AID Grant, and othe	r a	nticipated grants		

2 Includes anticipated debt issuance

3 Includes RETRO funds \$200M

*Includes FHWA and Accelerated Construction (AC) Funding

SECTION 2: PERFORMANCE BASED PLANNING AND PROGRAMING

Projects in the STIP are directly linked to the implementation of performance-based planning and programming (PBPP) as many of the performance measures are utilized when selecting projects to be included in the STIP. The Office of Deputy Director – Planning & Policy is responsible for the oversight of PBPP. This includes, reporting performance targets, identifying area transportation needs and providing planning documents to ODOT Field District Engineers for their consideration in the selection of State, Federal and Interstate highway improvement projects. The planning products developed include the Long Range Transportation Plan, a policy oriented document that identifies strategies to help meet the needs of all transportation modes over the next 25 years; the Transportation Asset Management Plan, a process oriented document that prioritizes funding based on the condition and maintenance of transit needs; feasibility or corridor studies, which assess the needs of particular transportation corridors, and prioritize recommended improvements.

The State's transportation planning efforts are also coordinated with those of Oklahoma's Metropolitan Planning Organizations (MPOs) and Regional Transportation Planning Organizations (RTPOs), in consultation with the tribal governments and non-metropolitan area local officials with responsibilities for transportation. The development of the Long Range Transportation Plan, Corridor Studies, Statewide Transportation Improvement Program, as well as early project development all include opportunities for public participation and review.

SECTION 3: PROJECT SELECTION

The selection of projects begins with key Department Districts collecting and analyzing transportation data such as the following:

- •Surface Condition
- •Bridge Condition
- •Geometrics
- •Average Annual Daily Traffic (AADT)

- •Percentage of Truck Traffic
- •Accident History
- •Local, Regional, and National Traffic Patterns
- •Capacity

Department Field District Engineers use the understanding gained from this information along with their knowledge of the transportation needs and priorities in their respective Districts to link investment priorities to State and National Goals. The STIP supports the accomplishment of the established performance targets, and the Department intends to achieve positive outcomes as a result of these data-driven initiatives.

SECTION 4: PERFORMANCE MEASURES AND TARGET SETTING

The Moving Ahead for Progress in the 21st Century (MAP-21) federal transportation bill instituted performance measurement to provide greater accountability and transparency to achieve the most efficient and effective investment of transportation resources. Performance measurement requirements were refined in Fixing America's Surface Transportation (FAST) Act and continued under the Infrastructure Investment and Jobs Act (IIJA). State DOTs and MPOs are required to move towards a performance-based planning process with emphasis on project selection based on specific planning factors. The projects identified in the 2024-2027 STIP intend to address the following Performance Targets as applicable.

Performance management is a critical element in roadway safety and is measured by the number of lives lost and serious injuries sustained on our Nation's roadways. The State's safety performance targets will help improve data, foster transparency and accountability, and allow safety progress to be tracked at the National and State level. States use the safety performance management framework to assist in making progress toward improving road safety through the Highway Safety Improvement Program (HSIP), which requires a data-driven, strategic approach to improving highway safety through performance. ODOT intends to achieve positive outcomes as a result of these data-driven initiatives.

Calendar Year 2024 Safety Performance Targets	
Number of Fatalities	755
Number of Serious Injuries	2,011
Fatality Rate	1.69
Serious Injury Rate	4.53
Total Number of Non-Motorized Fatalities and Serious injuries	297

SECTION 4: PERFORMANCE MEASURES AND TARGET SETTING CONT.

Under the FAST Act, States are required to set targets for Pavement and Bridge Condition for both the Interstate and Non-Interstate National Highway System roadways. Additionally, States are required to set targets for the Interstate and Non-Interstate National Highway System Performance, specifically System Reliability and Truck Travel Time Reliability.

In December 2022, ODOT set the following targets. ODOT is committed to planning for and programing projects that contribute to the accomplishments of these targets.

Summary of 2024 Performance Targets	
Pavement Performance	Target
Percentage of Pavements of the Interstate System in Good Condition	56.0%
Percentage of Pavements of the Interstate System in Poor Condition	4.0%
Percentage of Pavements of the Non-Interstate NHS in Good Condition	40.0%
Percentage of Pavements of the Non-Interstate NHS in Poor Condition	6.0%
Bridge Performance	Target
Percentage of NHS Bridges Classified as in Good Condition	40.0%
Percentage of NHS Bridges Classified as in Poor Condition	5.0%
System Performance	Target
Percent of the Person-Miles Traveled on the Interstate That Are Reliable	90.0%
Percent of the Person-Miles Traveled on the Non-Interstate NHS That Are Reliable	90.0%
Truck Travel Time Reliability (TTTR) Index	<1.33

SECTION 5: PROJECTS

FFY2024 PROJECTS



County	Co No Div	/ Job P	iece	HWY No	Length Miles	Proj Work Desc	FFY	JP Description	Approval Date	Funding Category	Fed Amt	State Amt	Other Amt	Adv fed Amt	Total Amt
STATEWIDE LINE ITEM PROJECTS	99	9 17	04930	RR	0.00	CROSSING IMPR. & R/R SIGNALS	2024	CROSSING SURFACES, ADVANCE WARNING SIGNS, STRIPING, CLOSURES, ETC		3160	\$8,000,000	Ś) \$I) \$0	\$8,000,000
											\$0,000,000	\$(\$0,000,000
								FEDERAL FUNDS OBLIGATED BALANCE	\$8,000,00	b					
	S	TATEWID	E RAIL	CROSSING	PROJECTS	i		FEDERAL FUNDS REMAINING BALANCE	\$8,000,00	5	\$0	\$0	\$0	\$0	\$0
STATEWIDE LINE ITEM								FFY2024 STIP - STATEWIDE SMALL SCALE BRIDGE IMPROVEMENT- PAINTING		STBG					
PROJECTS	99	9 17	05030		0.00	BRIDGE REHABILITATION	2024	MINOR REPARS, SEAL COAT/WATERPROOFING, SILANE TREATMENT, ETC			\$2,000,000	\$0) și	\$0	\$2,000,000
											\$0	\$() \$I	\$0	\$0
						ACNIT		FEDERAL FUNDS OBLIGATED BALANCE	\$2,000,00	D	60	\$0	\$0	\$0	ćo
	STATEV	IDE SIVIA	ALL SCA	LE BRIDGE	INIPROVE			FEDERAL FUNDS REMAINING BALANCE	\$2,000,00	D	\$0	ŞU	ŞU	ŞU	\$0
STATEWIDE LINE ITEM PROJECTS	99	9 17	05130		0.00	SAFETY IMPROVEMENT	2024	FFY 2024 STIP: STATEWIDE SMALL SCALE TRAFFIC SAFETY: SIGNING, INT MOD, LIGHTING, INTERCONNECT SYSTEMS, GUARDRAIL, DELINEATION, ETC		HSIP	\$12,000,000	\$() \$I	\$0	\$12,000,000
											\$0	\$0) \$(\$0	\$0
	CT.A	TEMUDE	5 4 4 1 1	SCALE TRA				FEDERAL FUNDS OBLIGATED BALANCE	\$12,000,00	D	\$0	\$0	\$0	\$0	\$0
	514	EVVIDE	SIVIALL	JCALE IRA	I FIC SAFE			FEDERAL FUNDS REMAINING BALANCE	\$12,000,00	D	ŞU	ŲÇ	ŞU	ψ	ψŪ
STATEWIDE LINE ITEM PROJECTS	99	9 17	66330	ENHAN	0.00	ENHANCEMENT	2024	FFY 2024 STIP: STATEWIDE ENHANCEMENT, BICYCLE & PEDESTRIAN PATHS, SCENIC OR HISTORIC HIGHWAY PROGRAMS, LANDSCAPING, HISTORIC PRESERVATION, ETC		ТАР	\$8,200,000	\$() \$1) \$0	\$8,200,000
											\$0	\$0) \$() \$0	\$0
								FEDERAL FUNDS OBLIGATED BALANCE	\$8,200,00	D					4.4
		STAT	EWIDE	ENHANCEN	IENT			FEDERAL FUNDS REMAINING BALANCE	\$8,200,00	0	\$0	\$0	\$0	\$0	\$0
STATEWIDE LINE ITEM PROJECTS	99	9 18	26227		0.00	MONEY ONLY	2024	FFY 2024 STIP: STATEWIDE LINE ITEM: RECREATIONAL TRAILS		ТАР	\$1,800,000	\$0			\$1,800,000
											\$0	\$() \$(\$0	\$0
		STATEWI	DE REC	REATIONA	L TRAILS			FEDERAL FUNDS OBLIGATED BALANCE	\$1,800,00	D	\$0	\$0	\$0	\$0	\$0
		-		-	-			FEDERAL FUNDS REMAINING BALANCE	\$1,800,00						
STATEWIDE LINE ITEM PROJECTS	99	9 19	72025		0.00	RIGHT OF WAY CLEARANCE	2024	FFY 2024 STIP: R/W CLEARANCE: REMOVAL & DISPOSAL OF OBSTRUCTIONS ON PUBLIC R/W PRIOR TO UTILITY RELOCATION OR PROJECT STARTUP		STBG	\$1,000,000	\$0) \$I	\$0	\$1,000,000
									1		\$0	\$() \$(\$0	\$0
	ST	ATEWID	RIGHT	OF WAY C	LEARANC	E		FEDERAL FUNDS OBLIGATED BALANCE	\$1,000,00	D	\$0	\$0	\$0	\$0	\$0
								FEDERAL FUNDS REMAINING BALANCE	\$1,000,00		7-		<i></i>		
STATEWIDE LINE ITEM PROJECTS	99	9 20	78024		0.00	RESURFACE	2024	FFY 2024 STIP:3R/3P (RDY, IN CONJUNCTION WITH FHWA, SIMPLE PAVEMENT PRESERVE & RESTORE (ASPHALT OVERLAY, STRIPE, SIGNING & GUARDRAILS		STBG	\$35,000,000	\$() ŞI	D \$0	\$35,000,000
											\$0	\$0) \$I	\$0 \$0	\$0
			TATEM	VIDE 3R/3P				FEDERAL FUNDS OBLIGATED BALANCE	\$35,000,00	D	\$0	\$0	\$0	\$0	\$0
				102 510 51				FEDERAL FUNDS REMAINING BALANCE	\$35,000,00	D	ΨŪ	ço	ψŪ	ψŪ	ΨŪ
STATEWIDE LINE ITEM PROJECTS	99	9 20	78124		0.00	JOINT SEAL/REPAIR	2024	FY 2024 STIP: 3B(BRIDGE) IN CONJUNCTION WITH FHWA-PREVENTIVE MAINTENANCE INCLUDING PAINT, JOINTS, BEARINGS & DECK REPAIR		NHPP	\$5,000,000	\$() \$I	D \$0	\$5,000,000
											\$0	\$() \$(\$0	\$0
			STATE	WIDE 3B				FEDERAL FUNDS OBLIGATED BALANCE	\$5,000,00	D	\$0	\$0	\$0	\$0	\$ 0
								FEDERAL FUNDS REMAINING BALANCE	\$5,000,00		÷	ΨΨ	ŶŬ	ŶŸ	÷
STATEWIDE LINE ITEM PROJECTS	99	9 21	.01624		0.00	CONTRACT P.E. (AS OF 10/1/2013)	2024	FFY 2024 STIP: STATEWIDE PRELIMINARY ENGINEERING		STBG	\$31,000,000	\$(\$31,000,000
											\$0	\$0) \$I	\$0	\$0
	ST	TEWIDE	PRELIN	/INARY EN	GINEERIN	G		FEDERAL FUNDS OBLIGATED BALANCE	\$31,000,00		\$0	\$0	\$0	\$0	\$0
								FEDERAL FUNDS REMAINING BALANCE	\$31,000,00	D					





Statement Mark No No No <th>County</th> <th>Co No Div</th> <th>Job Pi</th> <th>ece H</th> <th></th> <th>Length Miles</th> <th>Proj Work Desc</th> <th>FFY</th> <th>JP Description</th> <th>Approval Date</th> <th>Funding Category</th> <th>Fed Amt</th> <th>State Amt</th> <th>Other Amt</th> <th>Adv fed A</th> <th>mt T</th> <th>otal Amt</th>	County	Co No Div	Job Pi	ece H		Length Miles	Proj Work Desc	FFY	JP Description	Approval Date	Funding Category	Fed Amt	State Amt	Other Amt	Adv fed A	mt T	otal Amt
NUMBER Image: Section with the section with sectin with the section with section with the sectio	STATEWIDE LINE ITEM	99	9 236	51224	CO BRGE	0.00 в	RIDGE & APPROACHES	202	STATEWIDE COUNTY BRIDGE PROGRAM FFY 2024		STBG			50	\$0	\$0	\$20,000,000
														\$0	\$0	\$0	
									FEDERAL FUNDS OBLIGATED BALANCE	\$20,000,00	10						
MARCEC 9 </td <td></td> <td>ST/</td> <td>TEWIDE</td> <td>COUNTY</td> <td>BRIDGE PI</td> <td>ROGRAM</td> <td></td> <td></td> <td>FEDERAL FUNDS REMAINING BALANCE</td> <td>\$20,000,00</td> <td>10</td> <td>\$0</td> <td>Ş0</td> <td>\$0</td> <td>\$0</td> <td></td> <td>\$0</td>		ST/	TEWIDE	COUNTY	BRIDGE PI	ROGRAM			FEDERAL FUNDS REMAINING BALANCE	\$20,000,00	10	\$0	Ş 0	\$0	\$0		\$0
MINUELYSMINUEL	STATEWIDE LINE ITEM	00	0 220	1224	CORD	0.00 6	PADE DRAIN & SURFACE	202	STATEWIDE COUNTY ROAD PROGRAM FFY 2024		STBG						
	PROJECTS	55	5 250)1524	CORD	0.00 0	inade, bitain, & soni Ace	202	•								
Image: statute control in the cont									1	1		\$0		0	\$0	\$0	\$0
STATEWORE LINE TIME 19 9 9 244.42 CT 0 <t< td=""><td></td><td>ST</td><td>ATEWIDE</td><td>COUNT</td><td>Y ROAD PR</td><td>ROGRAM</td><td></td><td></td><td></td><td></td><td>-</td><td>\$0</td><td>\$0</td><td>\$0</td><td>\$0</td><td></td><td>\$0</td></t<>		ST	ATEWIDE	COUNT	Y ROAD PR	ROGRAM					-	\$0	\$0	\$0	\$0		\$0
MARKER MARKER MARKER MARKER MARKER MARKER MARKER MARKER MARKER MARKER 		_	_							\$6,000,00			1				
STATEWORDER WEIGHT WEI		99	9 236	51424	CT ST	0.00 G	RADE, DRAIN, & SURFACE	202	A DRIDGE PROGRAM FFT 2024		51(5	\$3,000,000		50	\$0	\$0	\$3,000,000
												\$0		\$0	\$0	\$0	\$0
									FEDERAL FUNDS OBLIGATED BALANCE	\$3,000,00	10						
$ \begin{array}{c c c c c c c c c c c c c c c c c c c $		STATEWID	E SMALL	CITY ROA	AD AND BR	RIDGE PRO	GRAM		FEDERAL FUNDS REMAINING BALANCE	\$3,000,00	ю	ŞO	ŞO	ŞO	\$0		Ş0
MADIC SVV </td <td>STATEWIDE LINE ITEM</td> <td></td> <td>0 25/</td> <td></td> <td></td> <td>0.00</td> <td></td> <td>202</td> <td></td> <td></td> <td>STBG</td> <td></td> <td></td> <td></td> <td></td> <td></td> <td></td>	STATEWIDE LINE ITEM		0 25/			0.00		202			STBG						
	PROJECTS	99	9 250	52524		0.00 5/	AFETY IMPROVEMENT	202	CONSTRUCTION & EDUCATIONAL PROGRAMS STATEWIDE			\$1,800,000	:	\$O	\$0	\$0	\$1,800,000
STATEWIDE SAFE ROUTES US SUP CUM (RANA) STATEWIDE SAFE ROUTES US US STATEWIDE SAFE ROUTES US												\$0		0	\$0	\$0	\$0
Image: constraint of the constr		51		SAFF R		SCHOOL			FEDERAL FUNDS OBLIGATED BALANCE	\$1,800,00	10	ŚO	ŚO	Śŋ	Śſ		Śŋ
		5			0012310	SCHOOL			FEDERAL FUNDS REMAINING BALANCE	\$1,800,00	10	ψŪ	Ψ	ŶŬ	ψŪ		ŶŬ
NOME NOME SAME	STATEWIDE LINE ITEM	99	9 310)2424		0.00 R	IGHT OF WAY	202			NHPP	¢3 500 000		to.	ćo	ćo	ća 500.000
$ \ \ \ \ \ \ \ \ \ \ \ \ \ \ \ \ \ \ \$																	
STATEWIDE LINE TIEW & UCQUISITION & UTLUTURE UND & COMPLIANCE FEERAL FUNDS REMAINING BALANCE S50 S0 S										¢3 500 00		ŞU		.0	ŞU	ŞU	ŞU
STATEWIDE LINE ITEM 99 9 3330724 0.00 A.A. COMPLIANCE 2020 PFY 2024 STIP: STATEWIDE A.D.A. PROJECTS FOR COMPLIANCE STB6 55,000,000 50 <td></td> <td>STATEWID</td> <td>E R/W AC</td> <td>QUISITI</td> <td>ON & UTILI</td> <td>ITY RELOC</td> <td>ATION</td> <td></td> <td></td> <td></td> <td>-</td> <td>\$0</td> <td>\$0</td> <td>\$0</td> <td>\$0</td> <td></td> <td>\$0</td>		STATEWID	E R/W AC	QUISITI	ON & UTILI	ITY RELOC	ATION				-	\$0	\$0	\$0	\$0		\$0
PROJECTS 99 9 333074 0.00 A.A. COMPUNCE 202 Compunce State										\$3,500,00							
+ V = V + V + V + V + V + V + V + V +	PROJECTS	99	9 333	80724		0.00 A	.D.A. COMPLIANCE	202				\$5,000,000	:	30	\$0	\$0	\$5,000,000
STATEWIDE LINE ITEM FOR SO												\$0		30	\$0	\$0	\$0
STATEWIDE LINE ITEM 9			CTATE			CTC			FEDERAL FUNDS OBLIGATED BALANCE	\$5,000,00	10	ćo.	ća	¢0	ćo		ća
PROJECTS 9 9 9 3330824 0.00 operations 2024 ACTIVITIES Conception Conception Space Space <td></td> <td></td> <td>STATE</td> <td>NIDE A.L</td> <td>D.A. PROJE</td> <td>:015</td> <td></td> <td></td> <td>FEDERAL FUNDS REMAINING BALANCE</td> <td>\$5,000,00</td> <td>10</td> <td>ŞU</td> <td>ŞU</td> <td>ŞU</td> <td>ŞU</td> <td></td> <td>ŞU</td>			STATE	NIDE A.L	D.A. PROJE	:015			FEDERAL FUNDS REMAINING BALANCE	\$5,000,00	10	ŞU	ŞU	ŞU	ŞU		ŞU
Image: state with the line if the line if the line image: state with th	STATEWIDE LINE ITEM	99	9 333	30824		0.00 ^{IT} O	TS MAINTENANCE & OPERATIONS	202	FFY 2024 STIP: PROJECTS FOR INTELLIGENT TRANSPORTATION SYSTEM ACTIVITIES		STBG	\$5,000,000		50	\$0	\$0	\$5,000,000
STATE WITE LIGENT TRANSPORTE STATE WAS ALL STATE WAS ALL <th< td=""><td></td><td></td><td></td><td></td><td></td><td></td><td></td><td></td><td></td><td></td><td></td><td>\$0</td><td></td><td>\$0</td><td>\$0</td><td>\$0</td><td>\$0</td></th<>												\$0		\$0	\$0	\$0	\$0
Image: Figure 1 = 1 = 1 = 1 = 1 = 1 = 1 = 1 = 1 = 1									FEDERAL FUNDS OBLIGATED BALANCE	\$5,000,00	10						
PROJECTS 9 9 3 63310 0.00 STATION 202 Control Control Station St		STATEWI	DE INTELL	IGENT T	RANSPORT	TATION SY	STEM		FEDERAL FUNDS REMAINING BALANCE	\$5,000,00	10	\$0	Ş 0	\$0	\$0		\$ 0
A STATEWIDE ELECTRIC VEHICLE CHARGING STATION BUILDOUT FEDERAL FUNDS OBLIGATED BALANCE \$\$22,333,857 \$0 <	STATEWIDE LINE ITEM	99	9 363	33105		0.00 st	LECTRIC VEHICLE CHARGING	202	FFY 2024 NATIONAL ELECTRIC VEHICLE INFRASTRUCTURE APPORTIONMENT		STBG	\$22.933.857		50	\$0	\$0	\$22.933.857
STATEWIDE ELECTRIC VEHICLE CHARGING STATION BUILDOUT FEDERAL FUNDS OBLIGATED BALANCE 522,333,857 50 5																	
FEDERAL FUNDING AMOUNT TOTAL \$22,933,857	CTA		ECTRICA		HARGING	STATION	BUILDOUT		FEDERAL FUNDS OBLIGATED BALANCE	\$22,933,85	.7	ćn	ćn	ćo	ćo		Śņ
	SIA		Lenne v		- ANGING	STATION			FEDERAL FUNDS REMAINING BALANCE	\$22,933,85	7	ŞŪ	ŞU	Şυ	30		γŪ
OBLIGATED FEDERAL FUNDS / OBLIGATED STATE FUNDS / OBLIGATED OTHER FUNDS / OBLIGATED ADVANCED CONSTRUCTION FUNDS / TOTAL \$0 \$0 \$0 \$0 \$0	STATEWIDE LINE ITEM F	EDERAL FU	NDING AI	NOUNT	TOTAL							\$171,233,857					
	OBLIGATED FEDERAL FU	NDS / OBL	GATED ST	ATE FUN	NDS / OBLI	IGATED OT	THER FUNDS / OBLIGA		ANCED CONSTRUCTION FUNDS / TOTAL			\$0	ļ	50	\$0	\$0	\$0



County	Co No Di	ol v	b Piece H	WY No	Length Miles	Proj Work Desc	FFY	JP Description	Fed Source	Prj Sfx	Fed Amt	State Amt	Other Amt	Advanced Construction	Total Amt
ADAIR	01	01	3057004	US059	6.36	WIDEN, RESURFACE & BRIDGE	2024	US-59: FROM APPROX .35 MILES SOUTH OF SH-51 JCT., EXTEND NORTH 6.70 MILES	NHPP	PM	\$0	\$7,000,000	\$0	\$19,657,801	\$26,657,801
ADAIR	01	01	3209806	SH100	5.04	UTILITIES		SH-100: FROM 3 MILES NORTH OF CHEROKEE C/L EAST 5 MILESUT FOR 32098(04)	STBG	UT	\$1,734,025	\$433,506	\$0	\$0	\$2,167,531
ADAIR	01	01	3209809		6.12	LANDSCAPING	2024	5H-100: FROM 3 MI N OF CHEROKEE C/L E APPROX 6 MI (TREE & FENCING)	STBG	RW	\$800,000	\$200,000	\$0	\$0	\$1,000,000
ADAIR TOTAL											\$2,534,025	\$7,633,506	\$0	\$19,657,801	\$29,825,332
ALFALFA	02	06	3426905	US064	6.40	RIGHT OF WAY	2024	US-64: BEGIN APPROX 7.4 MI EAST OF THE JCT SH-8, EXTEND EAST APPROX 6.4 MI TO THE GRANT C/L (RW FOR 34269(04))	r stbg	RW	\$652,000	\$163,000	\$0	\$0	\$815,000
ALFALFA TOTAL											\$652,000	\$163,000	\$0	\$0	\$815,000
ΑΤΟΚΑ	03	02	2406604	SH007	5.40	GRADE, DRAIN, BRIDGE & SURFACE		5H-7: FROM 6.0 MI EAST OF THE JOHNSTON C/L EAST 5.4 MI	STBG	PM	\$13,146,197	\$1,404,974	\$0	\$0	\$14,551,171
ΑΤΟΚΑ	03	02	3185805	US075	2.18	RIGHT OF WAY	2024	US-75: BEGIN 2.18 MILES WEST OF US-69, EXTEND NORTHWEST TO COAL C/L RW FOR 31858(04)	STBG	RW	\$218,000	\$54,500	\$0	\$0	\$272,500
ATOKA TOTAL											\$13,364,197	\$1,459,474	\$0	\$0	\$14,823,671
BEAVER	04	06	3496205	US064	5.98	RIGHT OF WAY	2024	US-64: BEGIN APPROX 6.0 MI WEST OF THE JCT US-270, EXTEND EAST APPROX 6 MI (THRU FORGAN) (RW FOR 34962(04))	STBG	RW	\$100,000	\$400,000	\$0	\$0	\$500,000
BEAVER TOTAL											\$100,000	\$400,000	\$0	\$0	\$500,000
BECKHAM	05	05	3423905	SH152	6.00	RIGHT OF WAY		5H-152: BEGIN AT SH-34 AND EXTEND EAST 6.0 M TO SH-6. RW FOR 34239(04)	STBG	RW	\$467,200	\$116,800	\$0	\$0	\$584,000
ВЕСКНАМ	05	05	3424805	SH152	4.99	RIGHT OF WAY		5H-152: BEGIN 1.5 MILES EAST OF I-40 AND EXTEND EAST 5.0 M TO SH-34. RW FOR 34248(04),	STBG	RW	\$200,000	\$50,000	\$0	\$0	\$250,000
ВЕСКНАМ	05	05	3425804	SH006	0.33	GRADE, DRAIN & SURFACE		5H-6: BEGIN .03 MILE SOUTH OF 7TH ST AND EXTD NORTH .33 MILE TO I-40B IN ELK CITY	STBG	PM	\$0	\$1,599,438	\$0	\$6,397,752	\$7,997,190
BECKHAM	05	05	3426105	SH006	5.50	RIGHT OF WAY		5H-6: BEGIN ON THE EAST SIDE OF THE SH-152 JCT & EXTEND EAST 5.5 MILES. RW FOR 34261(04)	STBG	RW	\$194,340	\$48,585	\$0	\$0	\$242,925
BECKHAM	05	05	3426305	US283	1.00	RIGHT OF WAY		JS-283: BEGIN AT THE SH-6 JCT AND EXTEND NORTH 3.3 MILES. RW FOR 34263(04).	STBG	RW	\$116,505	\$29,126	\$0	\$0	\$145,631
BECKHAM	05	05	3506105	SH006	5.20	RIGHT OF WAY	2024	SH-6: BEGIN 5.6 MILES EAST OF SH-152 AND EXT EAST 5.2 MILES TO US-283. RW FOR (04)	STBG	RW	\$119,802	\$29,951	\$0	\$0	\$149,753
BECKHAM TOTAL											\$1,097,847	\$1,873,900	\$0	\$6,397,752	\$9,369,499
BRYAN	07	02	3022204	US069	0.10	BRIDGE REPAIR	2024	US-69 UNDER COUNTY ROAD (REMEDIAL GROUTING)	STBG		\$71,680	\$17,920	\$0	\$0	\$89,600
BRYAN	07	02	3518605	US070	0.50	RIGHT OF WAY	2024	US-70: RAMPS AT EAST MAIN STREET IN DURANT, APPROX 3.0 MI EAST OF SH-78 RW FOR 35186(04)	STBG	RW	\$41,200	\$10,300	\$0	\$0	\$51,500
BRYAN TOTAL											\$112,880	\$28,220	\$0	\$0	\$141,100
CADDO	08	07	2965604	US281	0.65	PAVEMENT REHABILITATION		US-281: FROM WILSON STREET IN HINTON N. 0.65 MILES TO ELM ST.	STBG	PM	\$0	\$751,451	\$0	\$3,005,802	\$3,757,253
CADDO	08	07	3376204	IS040	2.04	RESURFACE		-40: BEGIN AT MP 102.2 AND EXT TO MP 104.26.	NHPP	FP	\$5,154,252	\$1,288,563	\$0	\$0	\$6,442,816
CADDO	08	07	3388707	US281	0.08	BRIDGE & APPROACHES	2024	JS-281 OVER CREEK (TOWER BRIDGE) 1.1 MI.WEST OF CANADIAN C/L	SSP	PM	\$0	\$5,724,923	\$0	\$0	\$5,724,923
CADDO TOTAL										_	\$5,154,252	\$7,764,937	\$0	\$3,005,802	\$15,924,991
CANADIAN	09	04	0475804	SH-4	3.65	GRADE, DRAIN & SURFACE	2024	SH 4: FROM 3.0 MIS. N. OF SH-66 IN YUKON @ WILSHIRE & EXT. N. TO SH-3 NW HW	STBG	SS	\$9,888,000	\$2,472,000	\$0	\$0	\$12,360,000
CANADIAN	09	04	2423710		0.00	JOINT SEAL/REPAIR	2024	DISTRICT 4 - JOINT SEAL/REPAIR	STBG	PM	\$436,000	\$109,000		\$0	\$545,000
CANADIAN	09	04	2710504	US270	0.20	BRIDGE & APPROACHES		US-270: OVER AN UNNAMED CREEK 10.5 MILES E. OF THE CANADIAN C/L	STBG	PM		\$218,000		\$0	\$1,090,000
CANADIAN	09	04	2710604	US270	0.20	BRIDGE & APPROACHES		JS-270: OVER UNNAMED CREEK 6.2 MILES E. OF THE BLAINE C/L	STBG	PM	\$1,040,000	\$260,000		\$0	\$1,300,000
CANADIAN	09	04	2790104	SH152	5.00	GRADE, DRAIN & SURFACE	2024	5H-152: FROM US-81 IN UNION CITY, EXTEND EAST 5.0 MI. TO BANNER RD.	STBG	PM	\$0			\$12,060,346	\$20,100,577
CANADIAN	09	04	2790109	SH152	5.00	GRADE, DRAIN & SURFACE	2024	SH-152: FROM BANNER RD. EAST, EXTEND 5.0 MI. TO CEMETERY RD. IN MUSTANG.	STBG	PM	\$0			\$10,592,042	\$21,184,083
CANADIAN	09	04	2795904	US281	0.20	BRIDGE & APPROACHES	2024	US-281 SPUR: OVER I-40 4.1 MIS. E. OF THE CADDO C/L	NHPP	PM	\$3,520,000	\$880,000	\$0	\$0	\$4,400,000
CANADIAN TOTAL											\$15,756,000	\$22,571,273	\$0	\$22,652,388	\$60,979,661
	10	07	3103604	US077	0.20	BRIDGE & APPROACHES	2024	US 77: OVER UNNAMED CREEK 0.5 MIS. N. OF THE LOVE C/L	STBG	PM	\$0	\$286,355	\$0	\$1,145,421	\$1,431,776
CARTER	10														
CARTER	10	07	3103704	SH053A	0.20	GRADE, DRAIN & SURFACE		SH 53A: OVER BIG BRANCH CREEK O'FLOW 0.11 MIS. S. OF SH 53 SH 199: OVER AN UNNAMED CREEK 9.8 MIS. E. OF US 77	STBG	PM	\$0	\$451,471	\$0	\$1,805,883	\$2,257,354



County	Co No	Div J	ob Piece		Length Miles	Proj Work Desc	FFY	JP Description	Fed Source	Prj Sfx	Fed Amt	State Amt	Other Amt	Advanced Construction	Total Amt
CARTER	10	07	3557904	US070	0.20	INTERSECTION SAFETY IMPROVEMENT	2024	US-70: AT THE US-70/SH-76 JUNCTION, 3.3 MIS. W. OF US-70A JCT	STBG	PM	\$0	\$337,631	\$0	\$1,350,522	\$1,688,153
CARTER	10	07	3580504	US077		GRADE, DRAIN & BRIDGE	2024	US-77: DRAINAGE IMPROVEMENTS ON EAST SIDE OF NB EXPWY IN ARDMORE, FROM 1.47 MIS. S OF SH-142, EXTEND N. 0.25 MIS.	. NHPP	PM	\$0	\$537,339	\$0	\$2,149,356	\$2,686,695
CARTER TOTAL											\$0			\$9,411,344	\$11,764,180
CHEROKEE	11	01	2710104	SH082	6.04	GRADE, DRAIN, BRIDGE & SURFACE	2024	SH-82: BEGIN 1.4 MI. S OF US-62/SH-51 JCT, EXT. NW TO SH-82/ W. 710 RD JCT	STBG	PM	\$0	\$8,517,715	\$0	\$34,070,858	\$42,588,573
CHEROKEE	11	01	3055304	SH051) WIDEN & RESURFACE	2024	SH-51: FROM HULBERT, EAST APPROX. 7.5 MILES TO TAHLEQUAH	STBG	PM	\$0		· · · ·	\$2,237,093	\$11,185,465
CHEROKEE	11	01	3209704	SH082	3.73	WIDEN, RESURFACE & BRIDGE	2024	SH-82: FROM 4 MILES SOUTH OF SH-100/SH-82 JCT. NORTH 4 MILES	STBG	PM	\$3,736,429	\$2,000,000	\$0	\$0	\$5,736,429
CHEROKEE TOTAL											\$3,736,429	\$19,466,087	\$0	\$36,307,951	\$59,510,467
CHOCTAW	12	02	3039407	US271	0.10	FORCE ACCOUNT		KIAMICHI RAILROAD CONSTRUCTION MANAGEMENT	NHPP	PM	\$64,240	\$16,060	\$0	\$0	\$80,300
СНОСТАЖ	12	02	3185305	US070	0.30	RIGHT OF WAY		US-70: BEGIN 11.5 MI EAST OF THE BRYAN C/L, EXTEND EAST 0.3 MI RW FOR 31853(04)	STBG	RW	\$100,200	\$8,800	\$0	\$0	\$109,000
СНОСТАЖ	12	02	3481104	US271	7.00) RESURFACE		US-271: BEGIN AT THE STATE LINE, EXTEND NORTH 7.0 MI	NHPP	FP	\$0	\$2,414,617	\$0	\$9,658,469	\$12,073,086
CHOCTAW	12	02	3481204	US271	2.13	RESURFACE	2024	US-271: BEGIN 7.0 MI NORTH OF STATE LINE, EXTEND NORTH 2.13 MI	NHPP	PM	\$0	\$1,195,629	\$0	\$4,782,515	\$5,978,144
CHOCTAW TOTAL											\$164,440	\$3,635,106	\$0	\$14,440,984	\$18,240,530
CIMARRON	13	06	1333724	US287	4.43	RIGHT OF WAY	2024	US-287: BEG APPROX 13.28 MILES NORTH OF VAN BUREN ST. IN BOISE CITY, EXT. NORTH APPROX 4.5 MILES (RW FOR 13337(23))		RW	\$480,000	\$120,000	\$0	\$0	\$600,000
CIMARRON	13	06	3186704	US056	7.96	WIDEN, RESURFACE & BRIDGE	2024	US-56: BEGIN 4.7 MI SW OF THE JCT US-385, EXTEND NE 7.96 MILES TO 1ST ST S IN BOISE CITY	NHPP	FP	\$10,000,000	\$7,000,000	\$0	\$0	\$17,000,000
CIMARRON TOTAL											\$10,480,000	\$7,120,000	\$0	\$0	\$17,600,000
CLEVELAND	14	03	3275805	SH009	4.55	RIGHT OF WAY	2024	SH-9: FROM 4.9 MILES WEST OF POTTAWATOMIE COUNTY LINE, EAST 4.6 MILES - RW FOR 32758(04)	STBG	RW	\$440,000	\$110,000	\$0	\$0	\$550,000
CLEVELAND	14	03	3302504	SH037	0.25	GRADE,DRAIN,BRIDGE & SURFACE	2024	SH-37: FROM 0.2 MILES EAST OF I-35, EAST 0.3 MILES	STBG	PM	\$15,000,000	\$6,500,000	\$6,500,000	\$0	\$28,000,000
CLEVELAND	14	03	3302505	SH037	0.30	FORCE ACCOUNT		BNSF FORCE ACCOUNT, RAIL BRIDGE DOT 014151F IN MOORE, OK	STBG	PM	\$1,600,000	\$400,000	\$0	\$0	\$2,000,000
CLEVELAND	14	03	3381504	SH009	0.10	BRIDGE & APPROACHES	2024	SH-9: OVER BISHOP CREEK, 0.8 MILES WEST OF US-77	NHPP	FP	\$7,200,000	\$1,800,000	\$0	\$0	\$9,000,000
CLEVELAND	14	03	3501704	IS044	0.10	BRIDGE REHABILITATION	2024		NHPP	FP	\$680,000	\$170,000	\$0	\$0	\$850,000
CLEVELAND	14	03	3501804	IS044	0.10	BRIDGE REHABILITATION	2024	SH-37: OVER I-44, 1.9 MILES NORTH OF THE MCCLAIN COUNTY LINE	NHPP	FP	\$680,000	\$170,000	\$0	\$0	\$850,000
CLEVELAND	14	3	2328415		0.00	BRIDGE PAINTING	2024		SSP	PM	\$0	\$200,000	\$0	\$0	\$200,000
CLEVELAND	14	3	2328515		0.00	JOINT SEAL/REPAIR	2024	DISTRICT 3: BRIDGE JOINT SEAL/REPAIR PROJECTS	SSP	PM	\$0	\$800,000	\$0	\$0	\$800,000
CLEVELAND TOTAL											\$25,600,000	\$10,150,000	\$6,500,000	\$0	\$42,250,000
COAL	15	03	3186605	SH048	4.57	7 RIGHT OF WAY	2024	SH-48: FROM 3.1 MILES NORTH OF SH-31, NORTH 4.6 MILES TO SH-3 - RW FOR 31866(04)	STBG	RW	\$440,000	\$110,000	\$0	\$0	\$550,000
COAL TOTAL											\$440,000	\$110,000	\$0	\$0	\$550,000
COMANCHE	16	07	2943809		0.00	JOINT SEAL/REPAIR	2024	DISTRICT 7: BRIDGE JOINT REPAIR	STBG	PM	\$1,760,000	\$440,000	\$0	\$0	\$2,200,000
COMANCHE	16	07	3375804	US277	0.40	GRADE, DRAIN & SURFACE	2024	US 277: FROM JUST E. OF THE NB H.E. BAILEY TPK OFF RAMP E. 0.4 MIS. TO THE US 277/SH 17 INTERSECTION	STBG	PM	\$4,478,478	\$1,119,620	\$0	\$0	\$5,598,098
COMANCHE	16	07	3424904	US062	5.87	7 SAFETY IMPROVEMENT	2024	US-62: FROM 82ND ST. IN LAWTON E. TO I-44	NHPP	PM	\$0	\$700,442	\$0	\$2,801,769	\$3,502,211
COMANCHE TOTAL											\$6,238,478	\$2,260,062	\$0	\$2,801,769	\$11,300,309
CRAIG	18	08	2890105	US060	9.12	RIGHT OF WAY		US 60: BEGIN 3.03 MILES EAST OF NOWATA C/L EXTEND EAST 9.16 MI TO JCT SH 66	NHPP	RW	\$1,702,932	\$425,733	\$0	\$0	\$2,128,665
CRAIG	18	08	2890106	US060	9.12	2 UTILITIES		US 60: BEGIN 3.03 MILES EAST OF NOWATA C/L EXTEND EAST 9.16 MI TO JCT SH 66	NHPP	UT	\$770,570	\$192,643	\$0	\$0	\$963,213
CRAIG	18	08	2968104	US069	0.10	BRIDGE & APPROACHES		US-69: OVER BILLINGSLIE CREEK, 4.6 MILES NORTH OF THE MAYES C/L	NHPP	PM	\$1,820,391	\$455,098	\$0	\$0	\$2,275,488
CRAIG	18	08	3195604	US069	0.20	BRIDGE REHABILITATION		US-69: OVER WHITE OAK CREEK, 5.6 MI NORTH OF MAYES C/L	NHPP	PM	\$1,209,326	\$302,332	\$0	\$0	\$1,511,658
CRAIG	18	08	3269605	SH082	0.09	RIGHT OF WAY		SH-82: AT JUNCTION OF US-60, 5 MILES E OF VINITARW FOR 32696(04)	STBG	RW	\$43,600	\$10,900	\$0	\$0	\$54,500
CRAIG	18	08	3269606	SH082	0.09	UTILITIES	2024	SH-82: AT JUNCTION US-60, 5 MILES E OF VINITAUT FOR 32696(04)	STBG	UT	\$54,500	\$0	\$0	\$0	\$54,500



County	Co No	Div Jo	b Piece		ength Viles		JP Description	Fed Source	Prj Sfx	Fed Amt	State Amt	Other Amt	Advanced Construction	Total Amt
CRAIG	18	08	3382805	US060	7.25 RIGHT OF WAY	2024	US-60: FROM 0.67 MILES EAST OF SH-2 EXTENDING EAST 7.23 MILES	STBG		\$313,838	\$78,459	\$0	\$0	\$392,297
CRAIG TOTAL	_									\$5,915,156	\$1,465,165		\$0	\$7,380,321
CUSTER	20	05	2413414		0.00 BRIDGE WATER PROOF SEAL	2024	DISTRICT 5 SILANE TREATMENT (WATERPROOF SEAL, SITES TO DETERMINED)	STBG	PM	\$0	\$69,309	\$0	\$277,237	\$346,546
CUSTER	20	05	3543404	IS040	0.40 BRIDGE PAINTING	2024	BRIDGE PAINT PROJECT	NHPP	PM	\$424,000	\$106,000	\$0	\$0	\$530,000
CUSTER	20	5	3846604		0.00 JOINT SEAL/REPAIR	2024	DISTRICT 5: BRIDGE PREVENTIVE MAINTENANCE PROGRAM, 2024 (JOINT SEAL/REPAIR)	STBG	ЗB	\$704,000	\$176,000	\$0	\$0	\$880,000
CUSTER TOTAL										\$1,128,000	\$351,309	\$0	\$277,237	\$1,756,546
DELAWARE	21	08	3037306	US412A	11.35 UTILITIES		US-412A: JCT. US-412A/US-412 EAST TO JCT US-412A/SH-10	STBG	UT	\$1,614,445	\$403,611	\$0	\$0	\$2,018,057
DELAWARE	21	08	3269905	SH010	0.10 RIGHT OF WAY		SH-10: BEGINNING APPROX. 1.10 MI E OF THE US-59/SH-10 JCT., EXTEND EAST APPROX. 1.35 MI	STBG	RW	\$43,600	\$10,900	\$0	\$0	\$54,500
DELAWARE	21	08	3269906	SH010	0.10 UTILITIES	2024	SH-10: BEGINNING APPROX. 1.10 MI E OF THE US-59/SH-10 JCT., EXTEND EAST APPROX. 1.35 MI	STBG	UT	\$54,500	\$0	\$0	\$0	\$54,500
DELAWARE TOTAL										\$1,712,545	\$414,511	\$0	\$0	\$2,127,057
DEWEY	22	05	1767114	US270	5.00 GRADE, DRAIN & SURFACE		US 270: BEGIN 8.4 MI SE OF THE SH-51 SOUTH JCT & EXTEND SE 5.0 MILES.	NHPP	FP	\$0	\$15,982,735	\$0	\$10,655,157	\$26,637,892
DEWEY	22	05	1767135	US270	2.97 GRADE, DRAIN & SURFACE	2024	US-270: BEGIN 6.35 MILES NW OF THE SH-58 JCT AND EXT SE 3.25 MILES	NHPP	FP	\$0	\$3,837,090	\$0	\$15,348,362	\$19,185,452
DEWEY	22	05	3267904	US060	0.40 BRIDGE & APPROACHES	2024	ICT	STBG	RW	\$4,034,142	\$1,008,536	\$0	\$0	\$5,042,678
DEWEY	22	05	3337104	US060	0.50 BRIDGE & APPROACHES	2024	US-60: AT CAMP AND DEEP CREEKS LOCATED 5.9 MI AND 2.1 MI WEST OF US-183.	STBG	PM	\$7,536,902	\$1,884,225	\$0	\$0	\$9,421,127
DEWEY TOTAL										\$11,571,044	\$22,712,586	\$0	\$26,003,518	\$60,287,149
GARFIELD	24	04	2637404	US060	4.38 PAVEMENT REHABILITATION		US 60: FROM CHESTNUT AVE. IN ENID N. APPROX. 4.4 MILES TO THE SH-45 JCT	STBG	PM	\$0	\$3,000,000	\$0	\$5,461,847	\$8,461,847
GARFIELD	24	04	3268806	US060	3.00 RIGHT OF WAY	2024	US-412: FROM GARLAND IN ENID, EXTEND EAST 6.0 MILES TO THE US-64 JUNCTION. (ROW FOR 04	I) NHPP	RW	\$400,000	\$100,000	\$0	\$0	\$500,000
GARFIELD TOTAL										\$400,000	\$3,100,000	\$0	\$5,461,847	\$8,961,847
GARVIN	25	03	3384405	SH029	4.30 RIGHT OF WAY		SH-29: FROM S. HOWELL AVE IN WYNNEWOOD, EAST 4.3 MILES - RW FOR 33844(04)	STBG	RW	\$320,000	\$80,000	\$0	\$0	\$400,000
GARVIN	25	03	3384604	SH145	1.00 BRIDGE & APPROACHES	2024	SH-145: OVER I-35	STBG	PM	\$0	\$1,166,781	\$0	\$4,667,124	\$5,833,905
GARVIN TOTAL										\$320,000	\$1,246,781	\$0	\$4,667,124	\$6,233,905
GRADY	26	07	3042608	SH019	0.89 GRADE, DRAIN & SURFACE		SH-19: FROM 16.76 MIS. E. OF US-81, EXTEND E. 0.89 MIS. TO THE WASHITA RIVER BRIDGE	STBG	PM	\$2,240,000	\$560,000	\$0	\$0	\$2,800,000
GRADY	26	07	3426207	SH-4	0.50 RIGHT OF WAY		SH 4: AT FOX LANE (EW 122) 2.24 MIS. N. OF I-44	STBG		\$200,000	\$50,000	\$0	\$0	\$250,000
GRADY	26	07	3823004	SH019	0.89 SAFETY IMPROVEMENT	2024	SH-19: FROM 16.76 MIS. E. OF US-81, EXTEND E. 0.89 MIS. TO THE WASHITA RIVER BRIDGE	STBG	PM	\$0	\$52,055	\$0	\$208,221	\$260,277
GRADY TOTAL										\$2,440,000	\$662,055	\$0	\$208,221	\$3,310,277
GREER	28	05	3110004	SH006	4.00 WIDEN & RESURFACE	2024	SH-6: BEGIN 1.0 MILE NORTH OF SH-9 AND EXTEND NORTH 4.0 MILES. NORTH BOUND LANES ONLY.	STBG	PM	\$5,359,223	\$1,339,806	\$0	\$0	\$6,699,029
GREER	28	05	3506305	US283	3.77 RIGHT OF WAY	2024	US-283: BEGIN 0.2 MILE N OF THE SH-9 SOUTH JCT AND EXT N 5.8 MILES. RW FOR (04)	STBG	RW	\$206,000	\$51,500	\$0	\$0	\$257,500
GREER TOTAL										\$5,565,223	\$1,391,306	\$0	\$0	\$6,956,529
HARMON	29	05	3423605	US062	0.40 RIGHT OF WAY	2024	US-62: AT THE EAST FORK OF SANDY CREEK LOCATED 0.9 M EAST OF SH-30. RW FOR 34236(04)	NHPP	RW	\$40,000	\$10,000	\$0	\$0	\$50,000
HARMON	29	05	3425505	US062	2.00 RIGHT OF WAY	2024	US-62: BEGIN 2.0 MILES WEST OF THE JACKSON C/L AND EXTEND EAST 7.0 MILES. RW FOR 34255(04).	NHPP	RW	\$649,520	\$162,380	\$0	\$0	\$811,900
HARMON	29	05	3496905	US062	0.20 RIGHT OF WAY	2024	US-62: AT THE WEST FORK OF SANDY CREEK, LOCATED 0.3 M EAST OF THE TEXAS STATE LINE. RW FOR (04).	V STBG	RW	\$77,670	\$19,417	\$0	\$0	\$97,087
						2024	SH-30: AT EAST FORK OF SANDY CREEK, LOCATED 3.4 M NORTH OF US-62. RW FOR (04).	STBG	RW	\$77,670	Ć40 447	\$0	ćo	\$97,087
HARMON	29	05	3497005	SH030	0.20 RIGHT OF WAY	2024				\$77,070	\$19,417		\$0	
HARMON HARMON TOTAL	29	05	3497005	SH030	0.20 RIGHT OF WAY					\$844,860	\$19,417 \$211,215		\$0 \$0	\$1,056,075
	_	05 06	3497005 2697411	SH030	0.20 RIGHT OF WAY JOINT SEAL/REPAIR	2024	DISTRICT 6 BRIDGE JOINT	SSP				\$0		\$1,056,075 \$200,000
HARMON TOTAL	_	06		SH030		2024	DISTRICT 6 BRIDGE JOINT DISTRICT 6 BRIDGE SILANE (WATERPROOF SEAL)	SSP SSP		\$844,860	\$211,215	\$0 \$0	\$0	
HARMON TOTAL HARPER	30	06	2697411	SH030	JOINT SEAL/REPAIR	2024 2024 2024 2024	DISTRICT 6 BRIDGE JOINT		PM	\$844,860 \$0	\$211,215 \$200,000	\$0 \$0 \$0	\$0 \$0	\$200,000



County	Co No	Div J	ob Piece		ength files Proj Work Desc	FFY	JP Description	Fed Source	Prj Sfx	Fed Amt	State Amt	Other Amt	Advanced Construction	Total Amt
HARPER TOTAL	_									\$0	\$2,770,981	\$0	\$9,083,924	\$11,854,905
HASKELL	31	01	3282405	SH071	0.30 RIGHT OF WAY	2024	SH-71: OVER LONGTOWN CREEK, FROM 1.15 MI. N. OF PITTSBURG C/L, N3 MI RW FOR 32824(04) SIBG	RW	\$50,000	\$200,000	\$0	\$0	\$250,000
HASKELL TOTAL	_									\$50,000	\$200,000	\$0	\$0	\$250,000
JACKSON	33	05	2686004	US062	0.30 SIDEWALK, NOISE ABATEMENT, ETC		ALTUS: NAVAJOE GATEWAY: US-62 FROM NAVAJOE TO PARK LANE(SIDEWALK) OK102	SEC1702	HP	\$719,921	\$0	\$179,980	\$0	\$899,901
JACKSON	33	05	2686005	US062	0.10 SIDEWALK, NOISE ABATEMENT, ETC	2024	ALTUS: NAVAJOE GATEWAY: US-62 FROM PARK LANE TO VETERAN'S DRIVE(SIDEWALK) OK126	SEC1702	HP	\$179,980	\$0	\$44,995	\$0	\$224,975
JACKSON TOTAL										\$899,901	\$0	\$224,975	\$0	\$1,124,876
JOHNSTON	35	03	2326705	SH099	5.31 RIGHT OF WAY		SH-99: FROM 0.6 MILES NORTH OF SH-22, NORTH 5.3 MILES - RW FOR 23267(04)	STBG	RW	\$2,320,000	\$580,000	\$0	\$0	\$2,900,000
JOHNSTON	35	03	2326706	SH099	5.31 UTILITIES		SH-99: FROM 0.6 MILES NORTH OF SH-22, NORTH 5.3 MILES - UT FOR 23267(04)	STBG	UT	\$760,000	\$190,000	\$0	\$0	\$950,000
JOHNSTON	35	03	3105304	SH048	0.89 BRIDGE & APPROACHES		SH-48: OVER DELAWARE & WALNUT CREEKS, 2.2 & 2.8 MILES NORTH OF SH-7	STBG	PM	\$0	\$1,081,348	\$0	\$4,325,393	\$5,406,741
JOHNSTON	35	03	3433605	SH007	7.25 RIGHT OF WAY	2024	SH-7/SH-1: FROM 1.3 MILES EAST OF MURRAY COUNTY LINE, SOUTH 7.2 MILES - RW FOR 34336(04)	STBG	RW	\$1,200,000	\$300,000	\$0	\$0	\$1,500,000
JOHNSTON	35	03	3617805	SH099	0.31 RIGHT OF WAY	2024	US-377: AT THE JUNCTION OF SH-22 - RW FOR 36178(04)	STBG	RW	\$80,000	\$20,000	\$0	\$0	\$100,000
JOHNSTON TOTAL										\$4,360,000	\$2,171,348	\$0	\$4,325,393	\$10,856,741
КАҮ	36	04	3064606	SH011	0.10 RIGHT OF WAY	2025	SH-11: OVER ABANDONED RAILROAD, 0.63 MILES EASTOF US-177 JCT (REMOVE AND FILL)	NHPP	RW	\$1,200,000	\$300,000	\$0	\$0	\$1,500,000
KAY TOTAL										\$1,200,000	\$300,000	\$0	\$0	\$1,500,000
KIOWA	38	05	2763704	MISC	0.00 SCENIC BYWAY PROJECTS	2024	CONSTRUCT A RESTROOM AT THE WITCHITA MOUNTAIN GEOLOGICAL PLAZA(UNIVERSITY OF OKLAHOMA)	SB	DC	\$44,056	\$0	\$11,014	\$0	\$55,070
KIOWA	38	05	2951804	SH115	0.50 BRIDGE & APPROACHES	2024	SH-115: AT TWO TRIBS OF SADDLE MTN CRK AND ONE OVER SADDLE MTN CRK, LOCATED 1.8, 2.0, & 2.2 MILES NW OF THE COMANCHE C/L	STBG	PM	\$0	\$949,089	\$0	\$3,796,356	\$4,745,445
KIOWA	38	05	2952104	SH049	0.20 GRADE, DRAIN & SURFACE	2024	SH-49: AT AN UNNAMED CREEK LOCATED 1.2 EAST OF THE SH-54 JCT.	STBG	РМ	\$0	\$173,083	\$0	\$692,334	\$865,417
KIOWA	38	05	3423705	SH054	0.40 RIGHT OF WAY	2024	SH-54: OVER EAST OTTER CREEK LOCATED 8.9 MILES NORTH OF US-62. RW FOR 34237(04)	STBG	RW	\$105,986	\$26,496	\$0	\$0	\$132,482
										+				
KIOWA TOTAL										\$150,042	\$1,148,669	\$11,014	\$4,488,690	\$5,798,414
KIOWA TOTAL	39	02	2440305	SH002	6.40 RIGHT OF WAY	2025	SH-2: FROM 15.9 MI NORTH OF THE PUSHMATAHA C/L, EXT NORTH APPROX 6.4 MI RW FOR 24403(04)	STBG	RW				\$4,488,690 \$0	
	39	02	2440305	SH002	6.40 RIGHT OF WAY		24403(04)	STBG	RW	\$150,042	\$1,148,669	\$0		\$5,798,414
LATIMER		02 03	2440305 2418012	SH002 US177	6.40 RIGHT OF WAY 5.01 WIDEN, RESURFACE & BRIDGE	2024	24403(04) US-177: FROM SH-105, NORTH 5.0 MILES TO PAYNE COUNTY LINE	STBG STBG	RW PM	\$150,042 \$3,656,800	\$1,148,669 \$914,200	\$0 \$0	\$0	\$5,798,414 \$4,571,000
LATIMER LATIMER TOTAL	41					2024 2024	24403(04) US-177: FROM SH-105, NORTH 5.0 MILES TO PAYNE COUNTY LINE SH-99: OVER SAND & UNNAMED CREEKS, 12.0 & 12.9 MILES NORTH OF SH-66			\$150,042 \$3,656,800 \$3,656,800	\$1,148,669 \$914,200 \$914,200	\$0 \$0 \$1,000,000	\$0 \$0	\$5,798,414 \$4,571,000 \$4,571,000
LATIMER LATIMER TOTAL LINCOLN	41	03 03	2418012	US177	5.01 WIDEN, RESURFACE & BRIDGE	2024 2024 2024 2024	24403(04) US-177: FROM SH-105, NORTH 5.0 MILES TO PAYNE COUNTY LINE SH-99: OVER SAND & UNNAMED CREEKS, 12.0 & 12.9 MILES NORTH OF SH-66 SH-66: FROM SH-102, EAST 4.0 MILES TO US-177 - R/W FOR 34318(04)	STBG	PM	\$150,042 \$3,656,800 \$3,656,800 \$16,560,000	\$1,148,669 \$914,200 \$914,200 \$3,140,000	\$0 \$0 \$1,000,000 \$0	\$0 \$0 \$0	\$5,798,414 \$4,571,000 \$4,571,000 \$20,700,000
LATIMER LATIMER TOTAL LINCOLN LINCOLN	41 41	03 03 03	2418012 3039304	US177 SH099	5.01 WIDEN, RESURFACE & BRIDGE 1.20 BRIDGE & APPROACHES	2024 2024 2024 2024 2024	24403(04) US-177: FROM SH-105, NORTH 5.0 MILES TO PAYNE COUNTY LINE SH-99: OVER SAND & UNNAMED CREEKS, 12.0 & 12.9 MILES NORTH OF SH-66 SH-66: FROM SH-102, EAST 4.0 MILES TO US-177 - R/W FOR 34318(04) SH-66: FROM 2.6 MILES EAST OF SH-18, EAST 6.3 MILES	STBG STBG	PM PM	\$150,042 \$3,656,800 \$3,656,800 \$16,560,000 \$3,076,130	\$1,148,669 \$914,200 \$914,200 \$3,140,000 \$769,032	\$0 \$0 \$1,000,000 \$0 \$0	\$0 \$0 \$0 \$0	\$5,798,414 \$4,571,000 \$4,571,000 \$20,700,000 \$3,845,162
LATIMER LATIMER TOTAL LINCOLN LINCOLN	41 41 41	03 03 03 03	2418012 3039304 3431805	US177 SH099 SH066	5.01 WIDEN, RESURFACE & BRIDGE 1.20 BRIDGE & APPROACHES 4.00 RIGHT OF WAY	2024 2024 2024 2024 2024	24403(04) US-177: FROM SH-105, NORTH 5.0 MILES TO PAYNE COUNTY LINE SH-99: OVER SAND & UNNAMED CREEKS, 12.0 & 12.9 MILES NORTH OF SH-66 SH-66: FROM SH-102, EAST 4.0 MILES TO US-177 - R/W FOR 34318(04)	STBG STBG STBG	PM PM RW	\$150,042 \$3,656,800 \$3,656,800 \$16,560,000 \$3,076,130 \$460,000	\$1,148,669 \$914,200 \$914,200 \$3,140,000 \$769,032 \$115,000	\$0 \$0 \$1,000,000 \$0 \$0 \$0	\$0 \$0 \$0 \$0 \$0 \$0	\$5,798,414 \$4,571,000 \$4,571,000 \$20,700,000 \$3,845,162 \$575,000
LATIMER LATIMER TOTAL LINCOLN LINCOLN LINCOLN	41 41 41 41	03 03 03 03	2418012 3039304 3431805 3564304	US177 SH099 SH066 SH066	5.01 WIDEN, RESURFACE & BRIDGE 1.20 BRIDGE & APPROACHES 4.00 RIGHT OF WAY 6.37 RESURFACE	2024 2024 2024 2024 2024 2024	24403(04) US-177: FROM SH-105, NORTH 5.0 MILES TO PAYNE COUNTY LINE SH-99: OVER SAND & UNNAMED CREEKS, 12.0 & 12.9 MILES NORTH OF SH-66 SH-66: FROM SH-102, EAST 4.0 MILES TO US-177 - R/W FOR 34318(04) SH-66: FROM 2.6 MILES EAST OF SH-18, EAST 6.3 MILES SH-66: FROM 8.9 MILES EAST OF SH-18, EAST 5.6 MILES	STBG STBG STBG STBG STBG	PM PM RW PM	\$150,042 \$3,656,800 \$3,656,800 \$16,560,000 \$3,076,130 \$460,000 \$2,800,000	\$1,148,669 \$914,200 \$3,140,000 \$769,032 \$115,000 \$700,000	\$0 \$0 \$1,000,000 \$0 \$0 \$0 \$0	\$0 \$0 \$0 \$0 \$0 \$0 \$0	\$5,798,414 \$4,571,000 \$4,571,000 \$20,700,000 \$3,845,162 \$575,000 \$3,500,000
LATIMER LATIMER TOTAL LINCOLN LINCOLN LINCOLN LINCOLN	41 41 41 41 41	03 03 03 03	2418012 3039304 3431805 3564304	US177 SH099 SH066 SH066	5.01 WIDEN, RESURFACE & BRIDGE 1.20 BRIDGE & APPROACHES 4.00 RIGHT OF WAY 6.37 RESURFACE	2024 2024 2024 2024 2024 2024	24403(04) US-177: FROM SH-105, NORTH 5.0 MILES TO PAYNE COUNTY LINE SH-99: OVER SAND & UNNAMED CREEKS, 12.0 & 12.9 MILES NORTH OF SH-66 SH-66: FROM SH-102, EAST 4.0 MILES TO US-177 - R/W FOR 34318(04) SH-66: FROM 2.6 MILES EAST OF SH-18, EAST 6.3 MILES SH-66: FROM 8.9 MILES EAST OF SH-18, EAST 5.6 MILES SH-66: FROM 8.9 MILES EAST OF SH-18, EAST 5.6 MILES	STBG STBG STBG STBG	PM PM RW PM	\$150,042 \$3,656,800 \$16,560,000 \$3,076,130 \$460,000 \$2,800,000 \$2,000,000	\$1,148,669 \$914,200 \$3,140,000 \$769,032 \$115,000 \$700,000 \$500,000	\$0 \$0 \$1,000,000 \$0 \$0 \$0 \$1,000,000	\$0 \$0 \$0 \$0 \$0 \$0 \$0 \$0	\$5,798,414 \$4,571,000 \$4,571,000 \$20,700,000 \$3,845,162 \$575,000 \$3,500,000 \$2,500,000
LATIMER LATIMER TOTAL LINCOLN LINCOLN LINCOLN LINCOLN LINCOLN LINCOLN TOTAL	41 41 41 41 41	03 03 03 03 03 03	2418012 3039304 3431805 3564304 3564305	US177 SH099 SH066 SH066 SH066	5.01 WIDEN, RESURFACE & BRIDGE 1.20 BRIDGE & APPROACHES 4.00 RIGHT OF WAY 6.37 RESURFACE 5.56 RESURFACE	2024 2024 2024 2024 2024 2024 2024 2024	24403(04) US-177: FROM SH-105, NORTH 5.0 MILES TO PAYNE COUNTY LINE SH-99: OVER SAND & UNNAMED CREEKS, 12.0 & 12.9 MILES NORTH OF SH-66 SH-66: FROM SH-102, EAST 4.0 MILES TO US-177 - R/W FOR 34318(04) SH-66: FROM 2.6 MILES EAST OF SH-18, EAST 6.3 MILES SH-66: FROM 8.9 MILES EAST OF SH-18, EAST 5.6 MILES SH-66: FROM 8.9 MILES EAST OF SH-18, EAST 5.6 MILES SH-33: OVER GAR CREEK 2.8 MIS. E. OF SH-74 I-35: BEGINNING AT MM 156, EXTEND NORTH TO MM 158.19 (ROW FOR 04)	STBG STBG STBG STBG STBG	PM PM RW PM	\$150,042 \$3,656,800 \$16,560,000 \$3,076,130 \$460,000 \$2,800,000 \$2,800,000 \$24,896,130	\$1,148,669 \$914,200 \$914,200 \$3,140,000 \$769,032 \$115,000 \$700,000 \$500,000 \$5,224,032	\$0 \$0 \$1,000,000 \$0 \$0 \$0 \$1,000,000 \$0 \$0	\$0 \$0 \$0 \$0 \$0 \$0 \$0 \$0 \$0	\$5,798,414 \$4,571,000 \$20,700,000 \$3,845,162 \$575,000 \$3,500,000 \$2,500,000 \$31,120,162
LATIMER LATIMER TOTAL LINCOLN LINCOLN LINCOLN LINCOLN LINCOLN LOGAN	41 41 41 41 41 41 41 42 42	03 03 03 03 03 03	2418012 3039304 3431805 3564304 3564305 2984104	US177 SH099 SH066 SH066 SH066 SH033	5.01 WIDEN, RESURFACE & BRIDGE 1.20 BRIDGE & APPROACHES 4.00 RIGHT OF WAY 6.37 RESURFACE 5.56 RESURFACE 0.10 BRIDGE & APPROACHES	2024 2024 2024 2024 2024 2024 2024 2024	24403(04) US-177: FROM SH-105, NORTH 5.0 MILES TO PAYNE COUNTY LINE SH-99: OVER SAND & UNNAMED CREEKS, 12.0 & 12.9 MILES NORTH OF SH-66 SH-66: FROM SH-102, EAST 4.0 MILES TO US-177 - R/W FOR 34318(04) SH-66: FROM 2.6 MILES EAST OF SH-18, EAST 6.3 MILES SH-66: FROM 8.9 MILES EAST OF SH-18, EAST 5.6 MILES SH-66: FROM 8.9 MILES EAST OF SH-18, EAST 5.6 MILES	STBG STBG STBG STBG STBG STBG	PM PM RW PM	\$150,042 \$3,656,800 \$16,560,000 \$3,076,130 \$460,000 \$2,800,000 \$2,000,000 \$24,896,130 \$2,480,000	\$1,148,669 \$914,200 \$914,200 \$3,140,000 \$769,032 \$115,000 \$700,000 \$500,000 \$5500,000 \$5224,032	\$0 \$0 \$1,000,000 \$0 \$0 \$1,000,000 \$1,000,000 \$1,000,000 \$0 \$1,000,000	\$0 \$0 \$0 \$0 \$0 \$0 \$0 \$0 \$0 \$0 \$0 \$0 \$0	\$5,798,414 \$4,571,000 \$20,700,000 \$3,845,162 \$575,000 \$3,500,000 \$2,500,000 \$31,120,162 \$3,100,000
LATIMER LATIMER TOTAL LINCOLN LINCOLN LINCOLN LINCOLN LINCOLN LINCOLN TOTAL LOGAN	41 41 41 41 41 41 41 42 42	03 03 03 03 03 03 04 04	2418012 3039304 3431805 3564304 3564305 2984104 3044605	US177 SH099 SH066 SH066 SH066 SH033 IS035	5.01 WIDEN, RESURFACE & BRIDGE 1.20 BRIDGE & APPROACHES 4.00 RIGHT OF WAY 6.37 RESURFACE 5.56 RESURFACE 0.10 BRIDGE & APPROACHES 2.15 RIGHT OF WAY 5.00 WIDEN, RESURFACE & BRIDGE	2024 2024 2024 2024 2024 2024 2024 2024	24403(04) US-177: FROM SH-105, NORTH 5.0 MILES TO PAYNE COUNTY LINE SH-99: OVER SAND & UNNAMED CREEKS, 12.0 & 12.9 MILES NORTH OF SH-66 SH-66: FROM SH-102, EAST 4.0 MILES TO US-177 - R/W FOR 34318(04) SH-66: FROM 2.6 MILES EAST OF SH-18, EAST 6.3 MILES SH-66: FROM 8.9 MILES EAST OF SH-18, EAST 5.6 MILES SH-66: FROM 8.9 MILES EAST OF SH-18, EAST 5.6 MILES SH-33: OVER GAR CREEK 2.8 MIS. E. OF SH-74 I-35: BEGINNING AT MM 156, EXTEND NORTH TO MM 158.19 (ROW FOR 04) SH-51: FROM THE KINGFISHER COUNTY LINE, EAST 5.0 MILES TO THE SH-74 JUNCTION.	STBG STBG STBG STBG STBG STBG STBG	PM PM RW PM PM	\$150,042 \$3,656,800 \$16,560,000 \$3,076,130 \$460,000 \$2,800,000 \$2,800,000 \$2,4896,130 \$2,489,000 \$1,600,000	\$1,148,669 \$914,200 \$3,140,000 \$769,032 \$115,000 \$700,000 \$500,000 \$5,224,032 \$620,000 \$400,000	\$0 \$1,000,000 \$1,000,000 \$0 \$0 \$1,000,000 \$1,000,000 \$0 \$1,000,000 \$0 \$0 \$0 \$0 \$0 \$0 \$0 \$0	\$0 \$0 \$0 \$0 \$0 \$0 \$0 \$0 \$0 \$0 \$0 \$0 \$0 \$0	\$5,798,414 \$4,571,000 \$20,700,000 \$3,845,162 \$575,000 \$3,500,000 \$3,120,162 \$3,100,000 \$2,000,000
LATIMER LATIMER TOTAL LINCOLN LINCOLN LINCOLN LINCOLN LINCOLN LINCOLN TOTAL LOGAN LOGAN	41 41 41 41 41 41 42 42 42 42	03 03 03 03 03 03 04 04	2418012 3039304 3431805 3564304 3564305 2984104 3044605	US177 SH099 SH066 SH066 SH066 SH033 IS035	5.01 WIDEN, RESURFACE & BRIDGE 1.20 BRIDGE & APPROACHES 4.00 RIGHT OF WAY 6.37 RESURFACE 5.56 RESURFACE 0.10 BRIDGE & APPROACHES 2.15 RIGHT OF WAY	2024 2024 2024 2024 2024 2024 2024 2024	24403(04) US-177: FROM SH-105, NORTH 5.0 MILES TO PAYNE COUNTY LINE SH-99: OVER SAND & UNNAMED CREEKS, 12.0 & 12.9 MILES NORTH OF SH-66 SH-66: FROM SH-102, EAST 4.0 MILES TO US-177 - R/W FOR 34318(04) SH-66: FROM 2.6 MILES EAST OF SH-18, EAST 6.3 MILES SH-66: FROM 8.9 MILES EAST OF SH-18, EAST 5.6 MILES SH-66: FROM 8.9 MILES EAST OF SH-18, EAST 5.6 MILES SH-33: OVER GAR CREEK 2.8 MIS. E. OF SH-74 I-35: BEGINNING AT MM 156, EXTEND NORTH TO MM 158.19 (ROW FOR 04)	STBG STBG STBG STBG STBG STBG STBG	PM PM RW PM PM	\$150,042 \$3,656,800 \$16,560,000 \$3,076,130 \$460,000 \$2,800,000 \$2,800,000 \$24,896,130 \$2,480,000 \$1,600,000 \$9,000,000	\$1,148,669 \$914,200 \$3,140,000 \$769,032 \$115,000 \$700,000 \$500,000 \$5,224,032 \$620,000 \$400,000 \$8,000,000	\$0 \$0 \$1,000,000 \$0 \$0 \$0 \$1,000,000 \$0 \$1,000,000 \$0 \$0 \$0 \$0 \$0 \$0 \$0 \$0 \$0	\$0 \$0 \$0 \$0 \$0 \$0 \$0 \$0 \$0 \$0 \$0 \$0 \$0 \$0 \$0 \$0 \$0 \$0	\$5,798,414 \$4,571,000 \$20,700,000 \$3,845,162 \$3,500,000 \$3,500,000 \$31,120,162 \$3,100,000 \$2,000,000 \$17,000,000
LATIMER LATIMER TOTAL LINCOLN LINCOLN LINCOLN LINCOLN LINCOLN TOTAL LOGAN LOGAN LOGAN	41 41 41 41 41 41 42 42 42 42	03 03 03 03 03 03 03 04 04 04	2418012 3039304 3431805 3564304 3564305 2984104 3044605 3044707	US177 SH099 SH066 SH066 SH066 SH033 IS035 SH051	5.01 WIDEN, RESURFACE & BRIDGE 1.20 BRIDGE & APPROACHES 4.00 RIGHT OF WAY 6.37 RESURFACE 5.56 RESURFACE 0.10 BRIDGE & APPROACHES 2.15 RIGHT OF WAY 5.00 WIDEN, RESURFACE & BRIDGE	2024 2024 2024 2024 2024 2024 2024 2024	24403(04) US-177: FROM SH-105, NORTH 5.0 MILES TO PAYNE COUNTY LINE SH-99: OVER SAND & UNNAMED CREEKS, 12.0 & 12.9 MILES NORTH OF SH-66 SH-66: FROM SH-102, EAST 4.0 MILES TO US-177 - R/W FOR 34318(04) SH-66: FROM 2.6 MILES EAST OF SH-18, EAST 6.3 MILES SH-66: FROM 8.9 MILES EAST OF SH-18, EAST 5.6 MILES SH-66: FROM 8.9 MILES EAST OF SH-18, EAST 5.6 MILES SH-56: FROM 8.9 MILES EAST OF SH-18, EAST 5.6 MILES SH-56: FROM 8.9 MILES EAST OF SH-18, EAST 5.6 MILES SH-56: FROM 8.9 MILES EAST OF SH-18, EAST 5.6 MILES SH-56: FROM 8.9 MILES EAST OF SH-18, EAST 5.6 MILES SH-56: FROM 8.9 MILES EAST OF SH-18, EAST 5.6 MILES SH-56: FROM 8.9 MILES EAST OF SH-18, EAST 5.6 MILES SH-56: FROM 8.9 MILES EAST OF SH-18, EAST 5.6 MILES SH-56: FROM 8.9 MILES EAST OF SH-18, EAST 5.6 MILES SH-56: FROM 8.9 MILES EAST OF SH-18, EAST 5.6 MILES SH-56: FROM 8.9 MILES EAST OF SH-18, EAST 5.6 MILES SH-56: FROM 5H-775, EXTEND 8.6 MILES SH-74 SH-51: FROM THE KINGFISHER COUNTY LINE, EAST 5.0 MILES TO THE SH-74 JUNCTION.	STBG STBG STBG STBG STBG STBG STBG STBG	PM PM RW PM PM	\$150,042 \$3,656,800 \$16,560,000 \$3,076,130 \$460,000 \$2,800,000 \$2,800,000 \$24,896,130 \$2,480,000 \$1,600,000 \$9,000,000	\$1,148,669 \$914,200 \$3,140,000 \$769,032 \$115,000 \$700,000 \$500,000 \$5,224,032 \$620,000 \$400,000 \$8,000,000	\$0 \$0,000,000 \$1,000,000 \$0 \$0 \$0 \$1,000,000 \$0 \$0 \$0 \$0 \$0 \$0 \$0 \$0 \$0	\$0 \$0 \$0 \$0 \$0 \$0 \$0 \$0 \$0 \$0	\$5,798,414 \$4,571,000 \$20,700,000 \$3,845,162 \$3,500,000 \$3,500,000 \$31,120,162 \$3,100,000 \$2,000,000 \$17,000,000 \$22,100,000
LATIMER LATIMER TOTAL LINCOLN LINCOLN LINCOLN LINCOLN LINCOLN LINCOLN LOGAN LOGAN LOGAN LOGAN LOGAN	41 41 41 41 41 41 41 42 42 42 42 42	03 03 03 03 03 03 04 04 04 04	2418012 3039304 3431805 3564304 3564305 2984104 3044605 3044707	US177 SH099 SH066 SH066 SH066 SH033 IS035 SH031 SH032	5.01 WIDEN, RESURFACE & BRIDGE 1.20 BRIDGE & APPROACHES 4.00 RIGHT OF WAY 6.37 RESURFACE 5.56 RESURFACE 0.10 BRIDGE & APPROACHES 2.15 RIGHT OF WAY 5.00 WIDEN, RESURFACE & BRIDGE 6.45 GRADE,DRAIN,BRIDGE & SURFACE	2024 2024 2024 2024 2024 2024 2024 2024	24403(04) US-177: FROM SH-105, NORTH 5.0 MILES TO PAYNE COUNTY LINE SH-99: OVER SAND & UNNAMED CREEKS, 12.0 & 12.9 MILES NORTH OF SH-66 SH-66: FROM SH-102, EAST 4.0 MILES TO US-177 - R/W FOR 34318(04) SH-66: FROM 2.6 MILES EAST OF SH-18, EAST 6.3 MILES SH-66: FROM 8.9 MILES EAST OF SH-18, EAST 5.6 MILES SH-66: FROM 8.9 MILES EAST OF SH-18, EAST 5.6 MILES SH-33: OVER GAR CREEK 2.8 MIS. E. OF SH-74 I-35: BEGINNING AT MM 156, EXTEND NORTH TO MM 158.19 (ROW FOR 04) SH-51: FROM THE KINGFISHER COUNTY LINE, EAST 5.0 MILES TO THE SH-74 JUNCTION. SH-32: FROM SH-775, EXTEND E. 6.45 MIS TO WEST END OF HICKORY CREEK BR. I-35: SH-153 BRIDGE OVER I-35 & RECONSTRUCT INTERCHANGE 5.3 MIS. N. OF THE TEXAS STATE LINE I-35: RECONSTRUCT TO 6 LANES FROM MM 3.2, N. 1.5 MIS. TO MM 4.7	STBG STBG STBG STBG STBG STBG STBG STBG	PM PM RW PM PM PM PM	\$150,042 \$3,656,800 \$16,560,000 \$3,076,130 \$460,000 \$2,800,000 \$2,000,000 \$24,896,130 \$2,480,000 \$1,600,000 \$13,080,000 \$16,523,200	\$1,148,669 \$914,200 \$3,140,000 \$769,032 \$115,000 \$700,000 \$500,000 \$5,224,032 \$620,000 \$400,000 \$8,000,000 \$4,130,800	\$0 \$0 \$1,000,000 \$0 \$0 \$0 \$1,000,000 \$0 \$1,000,000 \$0 \$0 \$0 \$0 \$0 \$0 \$0 \$0 \$0	\$0 \$0 \$0 \$0 \$0 \$0 \$0 \$0 \$0 \$0 \$0 \$0	\$5,798,414 \$4,571,000 \$20,700,000 \$3,845,162 \$575,000 \$3,500,000 \$3,100,000 \$31,120,162 \$3,100,000 \$2,000,000 \$17,000,000 \$22,100,000
LATIMER LATIMER TOTAL LINCOLN LINCOLN LINCOLN LINCOLN LINCOLN LINCOLN TOTAL LOGAN LOGAN LOGAN LOGAN LOGAN LOGAN	41 41 41 41 41 41 41 42 42 42 42 42 43 43 43	03 03 03 03 03 03 04 04 04 04	2418012 3039304 3431805 3564304 3564304 3564305 2984104 3044605 3044707	US177 SH099 SH066 SH066 SH066 SH033 IS035 SH031 SH031 SH032 IS035	5.01 WIDEN, RESURFACE & BRIDGE 1.20 BRIDGE & APPROACHES 4.00 RIGHT OF WAY 6.37 RESURFACE 5.56 RESURFACE 0.10 BRIDGE & APPROACHES 2.15 RIGHT OF WAY 5.00 WIDEN, RESURFACE & BRIDGE 6.45 GRADE,DRAIN,BRIDGE & SURFACE 1.00 INTERCHANGE	2024 2024 2024 2024 2024 2024 2024 2024	24403(04) US-177: FROM SH-105, NORTH 5.0 MILES TO PAYNE COUNTY LINE SH-99: OVER SAND & UNNAMED CREEKS, 12.0 & 12.9 MILES NORTH OF SH-66 SH-66: FROM SH-102, EAST 4.0 MILES TO US-177 - R/W FOR 34318(04) SH-66: FROM 2.6 MILES EAST OF SH-18, EAST 6.3 MILES SH-66: FROM 8.9 MILES EAST OF SH-18, EAST 5.6 MILES SH-66: FROM 8.9 MILES EAST OF SH-18, EAST 5.6 MILES SH-56: FROM 8.9 MILES EAST OF SH-18, EAST 5.6 MILES SH-56: FROM 8.9 MILES EAST OF SH-18, EAST 5.6 MILES SH-56: FROM 8.9 MILES EAST OF SH-18, EAST 5.6 MILES SH-56: FROM 8.9 MILES EAST OF SH-18, EAST 5.6 MILES SH-56: FROM 8.9 MILES EAST OF SH-18, EAST 5.6 MILES SH-56: FROM 8.9 MILES EAST OF SH-18, EAST 5.6 MILES SH-56: FROM 8.9 MILES EAST OF SH-18, EAST 5.6 MILES SH-56: FROM 8.9 MILES EAST OF SH-18, EAST 5.6 MILES SH-56: FROM 8.9 MILES EAST OF SH-18, EAST 5.6 MILES SH-56: FROM 8.9 MILES EAST OF SH-18, EAST 5.6 MILES SH-56: FROM 5H-775, EXTEND 8.6 MILES SH-74 SH-51: FROM THE KINGFISHER COUNTY LINE, EAST 5.0 MILES TO THE SH-74 JUNCTION.	STBG STBG STBG STBG STBG STBG STBG STBG	PM PM RW PM PM PM PM	\$150,042 \$3,656,800 \$16,560,000 \$3,076,130 \$460,000 \$2,800,000 \$2,800,000 \$24,896,130 \$2,489,000 \$1,600,000 \$1,600,000 \$13,080,000 \$16,523,200 \$18,239,264	\$1,148,669 \$914,200 \$914,200 \$3,140,000 \$769,032 \$115,000 \$700,000 \$500,000 \$5,224,032 \$620,000 \$400,000 \$4,000,000 \$4,130,800 \$5,000,000	\$0 \$1,000,000 \$1,000,000 \$0 \$0 \$0 \$1,000,000 \$1,000,000 \$0 \$0 \$0 \$0 \$0 \$0 \$0 \$0 \$0	\$0 \$0 \$0 \$0 \$0 \$0 \$0 \$0 \$0 \$0	\$5,798,414 \$4,571,000 \$20,700,000 \$3,845,162 \$3,500,000 \$3,500,000 \$2,500,000 \$31,120,162 \$3,100,000 \$2,000,000 \$2,000,000 \$22,100,000 \$22,2100,000 \$20,654,000 \$23,239,264
LATIMER LATIMER TOTAL LINCOLN LINCOLN LINCOLN LINCOLN LINCOLN LINCOLN TOTAL LOGAN LOGAN LOGAN LOGAN LOGAN LOGA TOTAL LOVE	41 41 41 41 41 41 41 42 42 42 42 42 43 43 43	03 03 03 03 03 03 03 04 04 04 04 04	2418012 3039304 3431805 3564304 3564305 2984104 3044605 3044707 2881404 3189204 3189607	US177 SH099 SH066 SH066 SH066 SH033 IS035 SH032 IS035 IS035	5.01 WIDEN, RESURFACE & BRIDGE 1.20 BRIDGE & APPROACHES 4.00 RIGHT OF WAY 6.37 RESURFACE 5.56 RESURFACE 0.10 BRIDGE & APPROACHES 2.15 RIGHT OF WAY 5.00 WIDEN, RESURFACE & BRIDGE 6.45 GRADE,DRAIN,BRIDGE & SURFACE 1.00 INTERCHANGE 1.50 GRADE,DRAIN,BRIDGE & SURFACE	2024 2024 2024 2024 2024 2024 2024 2024	24403(04) US-177: FROM SH-105, NORTH 5.0 MILES TO PAYNE COUNTY LINE SH-99: OVER SAND & UNNAMED CREEKS, 12.0 & 12.9 MILES NORTH OF SH-66 SH-66: FROM SH-102, EAST 4.0 MILES TO US-177 - R/W FOR 34318(04) SH-66: FROM 2.6 MILES EAST OF SH-18, EAST 6.3 MILES SH-66: FROM 8.9 MILES EAST OF SH-18, EAST 5.6 MILES SH-66: FROM 8.9 MILES EAST OF SH-18, EAST 5.6 MILES SH-33: OVER GAR CREEK 2.8 MIS. E. OF SH-74 I-35: BEGINNING AT MM 156, EXTEND NORTH TO MM 158.19 (ROW FOR 04) SH-51: FROM THE KINGFISHER COUNTY LINE, EAST 5.0 MILES TO THE SH-74 JUNCTION. SH-32: FROM SH-775, EXTEND E. 6.45 MIS TO WEST END OF HICKORY CREEK BR. I-35: SH-153 BRIDGE OVER I-35 & RECONSTRUCT INTERCHANGE 5.3 MIS. N. OF THE TEXAS STATE LINE I-35: RECONSTRUCT TO 6 LANES FROM MM 3.2, N. 1.5 MIS. TO MM 4.7 I-35: FROM THE TEXAS S/L N. 1.0 MIS. TO THE MM 1 INTERCHANGE (TXDOT PARTICIPATION)	STBG STBG STBG STBG STBG STBG STBG STBG	PM PM RW PM PM PM PM	\$150,042 \$3,656,800 \$16,560,000 \$3,076,130 \$460,000 \$2,800,000 \$2,800,000 \$2,4896,130 \$2,480,000 \$1,600,000 \$1,600,000 \$13,080,000 \$13,080,000 \$13,232,264 \$10,564,687	\$1,148,669 \$914,200 \$3,140,000 \$769,032 \$115,000 \$700,000 \$500,000 \$50,224,032 \$620,000 \$400,000 \$4,130,800 \$5,000,000 \$3,000,000	\$0 \$1,000,000 \$1,000,000 \$0 \$0 \$0 \$1,000,000 \$1,000,000 \$0 \$0 \$0 \$0 \$0 \$0 \$0 \$0 \$0	\$0 \$0 \$0 \$0 \$0 \$0 \$0 \$0 \$0 \$0	\$5,798,414 \$4,571,000 \$20,700,000 \$3,845,162 \$3,500,000 \$31,120,162 \$3,100,000 \$22,000,000 \$17,000,000 \$22,100,000 \$22,100,000 \$22,654,000 \$23,239,264 \$13,564,687
LATIMER LATIMER TOTAL LINCOLN LINCOLN LINCOLN LINCOLN LINCOLN LINCOLN LINCOLN LOGAN LOGAN LOGAN LOGAN LOGAN LOGAN LOGAN LOYE LOVE	41 41 41 41 41 42 42 42 42 42 43 43 43 43	03 03 03 03 03 03 03 04 04 04 04 04	2418012 3039304 3431805 3564304 3564305 2984104 3044605 3044707 2881404 3189204 3189607	US177 SH099 SH066 SH066 SH066 SH033 IS035 SH032 IS035 IS035	5.01 WIDEN, RESURFACE & BRIDGE 1.20 BRIDGE & APPROACHES 4.00 RIGHT OF WAY 6.37 RESURFACE 5.56 RESURFACE 0.10 BRIDGE & APPROACHES 2.15 RIGHT OF WAY 5.00 WIDEN, RESURFACE & BRIDGE 6.45 GRADE,DRAIN,BRIDGE & SURFACE 1.00 INTERCHANGE 1.50 GRADE,DRAIN,BRIDGE & SURFACE	2024 2024 2024 2024 2024 2024 2024 2024	24403(04) US-177: FROM SH-105, NORTH 5.0 MILES TO PAYNE COUNTY LINE SH-99: OVER SAND & UNNAMED CREEKS, 12.0 & 12.9 MILES NORTH OF SH-66 SH-66: FROM SH-102, EAST 4.0 MILES TO US-177 - R/W FOR 34318(04) SH-66: FROM 2.6 MILES EAST OF SH-18, EAST 6.3 MILES SH-66: FROM 8.9 MILES EAST OF SH-18, EAST 5.6 MILES SH-66: FROM 8.9 MILES EAST OF SH-18, EAST 5.6 MILES SH-33: OVER GAR CREEK 2.8 MIS. E. OF SH-74 I-35: BEGINNING AT MM 156, EXTEND NORTH TO MM 158.19 (ROW FOR 04) SH-51: FROM THE KINGFISHER COUNTY LINE, EAST 5.0 MILES TO THE SH-74 JUNCTION. SH-32: FROM SH-775, EXTEND E. 6.45 MIS TO WEST END OF HICKORY CREEK BR. I-35: SH-153 BRIDGE OVER I-35 & RECONSTRUCT INTERCHANGE 5.3 MIS. N. OF THE TEXAS STATE LINE I-35: RECONSTRUCT TO 6 LANES FROM MM 3.2, N. 1.5 MIS. TO MM 4.7	STBG STBG STBG STBG STBG STBG STBG STBG	PM PM RW PM PM PM PM	\$150,042 \$3,656,800 \$16,560,000 \$3,076,130 \$460,000 \$2,800,000 \$2,800,000 \$24,896,130 \$2,480,000 \$1,600,000 \$13,080,000 \$13,080,000 \$13,23,200 \$16,523,200 \$18,239,264 \$10,564,687 \$29,640,000	\$1,148,669 \$914,200 \$3,140,000 \$769,032 \$115,000 \$700,000 \$500,000 \$5,224,032 \$620,000 \$400,000 \$4,130,800 \$5,000,000 \$3,000,000 \$3,000,000	\$0 \$1,000,000 \$1,000,000 \$0 \$0 \$1,000,000 \$0 \$1,000,000 \$0 \$0 \$0 \$0 \$0 \$0 \$0 \$0 \$0 \$0 \$0 \$0	\$0 \$0 \$0 \$0 \$0 \$0 \$0 \$0 \$0 \$0	\$5,798,414 \$4,571,000 \$20,700,000 \$3,845,162 \$3,500,000 \$31,120,162 \$3,100,000 \$2,500,000 \$17,000,000 \$22,100,000 \$22,100,000 \$22,654,000 \$23,239,264 \$13,564,687 \$34,050,000



County	Co No	Div J	ob Piece		ength Ailes	Proj Work Desc	FFY	JP Description	Fed Source	Prj Sfx	Fed Amt	State Amt	Other Amt	Advanced Construction	Total Amt
MAJOR TOTAL											\$12,000,000	\$3,000,000	\$0	\$0	\$15,000,000
MAYES	49	08	2966304	US069	4.88	RESURFACE	2024		STBG	PM	\$1,990,000	\$0	\$0	\$0	\$1,990,000
MAYES	49	08	3550706	SH020	0.11	UTILITIES	2024	SH-20: AT CARBIDE RD 3.5 MILES EAST OF PRYOR	STBG	UT	\$84,800	\$21,200	\$0	\$0	\$106,000
MAYES TOTAL											\$2,074,800	\$21,200	\$0	\$0	\$2,096,000
MCCLAIN	44	03	2314604	SH039	1.00	MONEY ONLY		SH-39: FROM GRADY C/L, EAST 1.0 MI TO SH-76 (FUNDING ONLY FOR DIVISION 7 - JP 20302(07)	SSP	PM	\$0	\$3,772,061	\$0	\$0	\$3,772,061
MCCLAIN	44	03	3425205	SH076	4.50	RIGHT OF WAY		SH-76: FROM NORTH FORK OF WALNUT CREEK, NORTH 4.5 MILES TO SH-130 - RW FOR 34252(04)	STBG	RW	\$960,000	\$240,000	\$0	\$0	\$1,200,000
MCCLAIN	44	03	3558906	IS035	4.15	UTILITIES	2024	1-35: FROM 1.0 MILE SOUTH OF LADD ROAD, NORTH 4.2 MILES TO SH-74- UT FOR 35589(04)	STBG	UT	\$400,000	\$100,000	\$0	\$0	\$500,000
MCCLAIN TOTAL											\$1,360,000	\$4,112,061	\$0	\$0	\$5,472,061
MCCURTAIN	45	02	1742722	US070	0.59	RIGHT OF WAY		US-70: FROM 15.11 MI EAST OF BROKEN BOW EAST 0.59 MI RW FOR 17427(21)	NHPP	RW	\$296,800	\$74,200	\$0	\$0	\$371,000
MCCURTAIN	45	02	2421904	SH003	5.09	GRADE, DRAIN & SURFACE	2024	SH-3: FROM JCT US-259 EXTEND WEST 5.09 MILES	NHPP	PM	\$3,247,925	\$9,743,774	\$0	\$0	\$12,991,698
MCCURTAIN	45	02	2440505	SH037	6.60	RIGHT OF WAY	2024	SH-37: FROM APPROX 0.9 MI NORTH OF TEXAS S/L, NORTH & EAST APPROX 6.6 MI RW FOR 24405(04)	STBG	RW	\$424,000	\$106,000	\$0	\$0	\$530,000
MCCURTAIN	45	02	2440605	SH037		RIGHT OF WAY	2024	SH-37: FROM APPROX 7.5 MI NORTH & EAST OF TEXAS S/L, EAST APPROX 5.0 MI RW FOR	STBG	RW	\$2,638,160	\$527,632		\$0	\$3,165,792
MCCURTAIN	45	02	2634304	US259	7.20	GRADE,DRAIN,BRIDGE & SURFACE	2024	US-259: BEG APPROX 8.0 MILE NORTH OF TEXAS S/L & EXT NORTH APPROX 7.2 MILE	NHPP	FP	\$0	\$6,769,081	\$0	\$15,794,523	\$22,563,604
MCCURTAIN	45	02	3433306	US259		UTILITIES	2024	US-259: FROM 6.25 MI N. OF JCT SH-3, EXTEND N. 6.00 MI UT FOR 34333(04)	NHPP	UT		\$206,000		\$0	\$1,030,000
MCCURTAIN	45	02	3557404	US070	2.30	PAVEMENT REHABILITATION	2024	US-70: FROM 5.5 MI NORTH JCT US-259, EXTEND NORTH 2.3 MI TO JCT SH-3	NHPP	PM	\$2,624,025	\$656,006	\$0	\$0	\$3,280,031
MCCURTAIN TOTAL	_										\$10,054,910	\$18,082,693	\$0	\$15,794,523	\$43,932,126
MCINTOSH	46	01	3346704	US069	6.88	RESURFACE		US-69: FROM 0.44 MI S OF JCT SH-150, N. 6.88 MI.	NHPP	PM	\$0	\$1,404,536	\$0	\$5,618,145	\$7,022,681
MCINTOSH	46	01	3379305	SH009	0.70	RIGHT OF WAY	2024	SH-9: OVER UNNAMED CRK & WALLACE CRK 6.0 & 6.2 MI E OF JCT SH-52	STBG	RW	\$100,000	\$400,000	\$0	\$0	\$500,000
MCINTOSH TOTAL											\$100,000	\$1,804,536	\$0	\$5,618,145	\$7,522,681
MURRAY	50	07	3189404	SH110	0.20	BRIDGE & APPROACHES	2024	SH 110: OVER UNNAMED CREEK 2.3 MIS. NE. OF DOUGHERTY	STBG	PM	\$0	\$235,415	\$0	\$941,659	\$1,177,073
MURRAY TOTAL											\$0	\$235,415		\$941,659	\$1,177,073
MUSKOGEE	51	01	3433805	US064B	0.48	RIGHT OF WAY	2024	US-64B: OVER UP R.R., APPROX. 2.25 MI S OF US-64B / US-62B JCT.RW FOR 34338(04)	NHPP	RW					
MUSKOGEE	51		3433805	US064B		UTILITIES		US-64B: OVER UP R.R., APPROX. 2.25 MI S OF US-64B / US-62B JCT.UT FOR 34338(04)	NHPP	UT	¢2 10,000	\$60,000		\$0	\$300,000
MUSKOGEE	51	1	3618904	030040		BRIDGE WATER PROOF SEAL	2024		SSP	PM	\$100,000	\$40,000		\$0	\$200,000
MUSKOGEE	51	1	3282604			BRIDGE WATER PROOF SEAL	2024	DISTRICT 1 BRIDGE WATER PROOF SEAL	SSP	PM	\$0	\$200,000	· · · ·	\$0	\$200,000
	51	-	5202004		0.10		202				γŪ	\$350,000		\$0	\$350,000
MUSKOGEE TOTAL								DISTRICT WIDE: BRIDGE APPROACH REHABILITATION	STBG		\$400,000	\$650,000		\$0	\$1,050,000
NOBLE		04	3102306			BRIDGE REHABILITATION	2024	DISTRICT WIDE: HIGHWAY SIGNING ENHANCEMENT	HSIP	PM	\$822,642	\$205,660	\$0		\$1,028,302
NOBLE	52	04	3386005			SIGNING			STBG	PM	\$1,696,000	\$424,000	\$0	\$0	\$2,120,000
NOBLE	52	04	3515506			BRIDGE WATER PROOF SEAL	2024	DISTRICT WIDE STRIPING	HSIP	PM	\$824,000	\$206,000	\$0	\$0	\$1,030,000
NOBLE	52	04	3565804		0.00	IMPROVEMENT	2024	DISTRICT WIDE: GUARDRAIL	HSIP	PM	\$848,000	\$212,000	\$0	\$0	\$1,060,000
NOBLE	52	04	3579304			HIGHWAY SAFETY		DISTRICT WIDE: GUARDRAIL	HSIP	PM	\$2,060,000	\$515,000	\$0	\$0	\$2,575,000
NOBLE	52	04	3579305		0.00	HIGHWAY SAFETY IMPROVEMENT	2024			PM	\$800,000	\$200,000	\$0	\$0	\$1,000,000
NOBLE TOTAL											\$7,050,642	\$1,762,660	\$0	\$0	\$8,813,302
OKLAHOMA	55	04	2423815		0.00	BRIDGE WATER PROOF SEAL	2024		STBG	PM	\$160,000	\$40,000	\$0	\$0	\$200,000
OKLAHOMA	55	04	2895104	IS040		BRIDGE REHABILITATION	2024		NHPP	FP	\$8,000,000	\$2,000,000	\$0	\$0	\$10,000,000
OKLAHOMA	55	04	3242505	IS035		GRADE,DRAIN,BRIDGE & SURFACE		I-35: FRONTAGE ROAD MODIFICATIONS FROM MEMORIAL RD, EXT N. 3 MILES TO SH-66	NHPP	FP	\$7,591,200	\$1,897,800	\$0	\$0	\$9,489,000



County	Co No	Div Jo	ob Piece	HWY No	Length Miles	FFY	JP Description	Fed Source	Prj Sfx	Fed Amt	State Amt	Other Amt	Advanced	otal Amt
OKLAHOMA	55	04	3288208	SH152	1.00 GRADE,DRAIN,BRIDGE & SURFACE	2024	SH-152: FROM MERIDIAN EAST TO I-44, AND SOUTH ALONG I-44 TO 74TH ST.	NHPP	PM	\$10,320,000	\$2,580,000		\$0	\$12,900,000
OKLAHOMA	55	04	3386304	US062	1.00 BRIDGE REHABILITATION	2024	US-62: FROM 11.0 MILES EAST OF I-35, EXTEND EAST 1 MILE	NHPP	PM	\$2,400,000	\$600,000	\$0	\$0	\$3,000,000
OKLAHOMA	55	04	3386305	US062	1.00 RIGHT OF WAY		US-62: FROM 11.0 MILES EAST OF I-35, EXTEND EAST 1 MILE (ROW FOR 33863(04))	STBG		\$212,000	\$53,000	\$0	\$0	\$265,000
OKLAHOMA	55	04	3634904	SH066	0.26 INTERSECT MODIF	2024	SH-66 BEGINING AT REDMON AVE. EXT W. TWO BLOCKS TO ASBURY DR. IN BETHANY	NHPP	PM	\$1,828,547	\$457,137	\$0	\$0	\$2,285,683
OKLAHOMA TOTAL										\$30,511,747	\$7,627,937	\$0	\$0	\$38,139,683
OKMULGEE	56	01	3057109	US075	0.70 RIGHT OF WAY CLEARANCE	2024	US-75: US-75 AT PRESTON RD. INTERSECTION, 7.00 MILES NORTH OF US-62EAST JCT. (RW CLEARANCE)	NHPP	RW	\$0	\$79,978	\$0	\$319,912	\$399,890
OKMULGEE	56	01	3434305	US075	1.02 RIGHT OF WAY		US-75: FROM US-62 N 1.02 MI TO SH-56 JCT.RW FOR 34343(04)	NHPP	RW	\$240,000	\$60,000	\$0	\$0	\$300,000
OKMULGEE	56	01	3834805	U\$075	0.20 RIGHT OF WAY	2024	US-75: AT FURGESON RD (RW ONLY)	NHPP	RW	\$40,000	\$160,000	\$0	\$0	\$200,000
OKMULGEE TOTAL										\$280,000	\$299,978	\$0	\$319,912	\$899,890
OSAGE	57	08	2426704	SH020	2.40 WIDEN, RESURFACE & BRIDGE		SH-20: FROM 4.06 MLES WEST OF THE TULSA C/L, EAST 2.4 MILES	STBG	PM	\$7,984,608	\$1,996,152	\$0	\$0	\$9,980,759
OSAGE	57	08	2704005	SH018	3.20 RIGHT OF WAY		SH18: FROM 5.68 MILES NORTH OF PAWNEE C/L, NORTH APRROX. 3.2 MILES	STBG	PM	\$0	\$2,308,949	\$0	\$0	\$2,308,949
OSAGE	57	08	2704006	SH018	3.20 UTILITIES	2024	SH18: FROM 5.68 MILES NORTH OF PAWNEE C/L, NORTH APRROX. 3.2 MILES	STBG		\$923,580	\$230,895	\$0	\$0	\$1,154,475
OSAGE TOTAL										\$8,908,187	\$4,535,996	\$0	\$0	\$13,444,183
ΟΤΤΑΨΑ	58	08	3549205	SH069A	1.05 RIGHT OF WAY		SH-69A: FROM 0.60 MI N OF JCT. SH-69A/SH-10 1.65 MI	STBG	RW	\$247,200	\$61,800	\$0	\$0	\$309,000
OTTAWA	58	08	3549206	SH069A	1.05 UTILITIES	2024	SH69A: FROM 0.60 MI N OF SH69A/SH10 TO 1.65 MI	STBG	UT	\$247,200	\$61,800	\$0	\$0	\$309,000
OTTAWA TOTAL										\$494,400	\$123,600	\$0	\$0	\$618,000
PAYNE	60	04	2797805	SH051	0.61 GRADE, DRAIN & SURFACE		SH 51: FROM 3.25 MILES EAST OF SH-18, EXTEND EAST 1.5 MILES THROUGH YALE (TIE WITH 06)	STBG	PM	\$7,200,000	\$1,800,000	\$0	\$0	\$9,000,000
PAYNE	60	04	3336505	SH018	2.00 RIGHT OF WAY		SH-18: FROM SH-33, EXTEND NORTH 2 MILES TO E690 (ROW FOR 04)	STBG	RW	\$400,000	\$100,000	\$0	\$0	\$500,000
PAYNE	60	04	3594504	IS035	1.00 JOINT SEAL/REPAIR	2024	AID GRANT: UHPC (ULTRA HIGH PERFORMANCE CONCRETE) JOINTS	NHPP	MS	\$839,807	\$369,452	\$0	\$0	\$1,209,259
PAYNE TOTAL										\$8,439,807	\$2,269,452	\$0	\$0	\$10,709,259
PITTSBURG	61	02	2894805	US069	2.10 RIGHT OF WAY	2024	US-69: BEGIN APPROX 2.5 MILES SOUTH OF INDIAN NATION TURNPIKE AND EXTENDNORTH APPROX 2.1 MILES RW FOR 28948(04)	NHPP	RW	\$1,480,707	\$370,177	\$0	\$0	\$1,850,883
PITTSBURG	61	02	3185907	US270	0.01 UTILITIES		US-270 OVER UPRR RAILROAD IN MCALESTER UT FOR 31859(04)	STBG	UT	\$44,436	\$8,609	\$0	\$0	\$53,045
PITTSBURG	61	02	3186006	US270	0.01 UTILITIES		US-270 OVER A OK RAILROAD & 9TH ST UNDER UT FOR 31860(04)	STBG	UT	\$44,436	\$8,609	\$0	\$0	\$53,045
PITTSBURG	61	02	3186106	US270	0.01 UTILITIES	2024	US-270 OVER A OK RAILROAD & 16TH ST UNDER UT FOR 31861(04)	STBG	UT	\$42,436	\$10,609	\$0	\$0	\$53,045
PITTSBURG TOTAL										\$1,612,015	\$398,004	\$0	\$0	\$2,010,018
PONTOTOC	62	3	3823104		0.00 SAFETY IMPROVEMENT		DISTRICT 3: SAFETY IMPROVEMENTS	SSP	PM	\$0	\$1,000,000	\$0	\$0	\$1,000,000
PONTOTOC	62	3	2506706	SH001	0.40 RIGHT OF WAY	2024	MISSISSIPPI (SH-99) AT ARLINGTON (SH-1) INTERSECTION RECONSTRUCTION (RW FOR 25067(04) - LOCAL GVMT)	STBG		\$0	\$675,000		\$0	\$675,000
PONTOTOC TOTAL		_						SSP		\$0	\$1,675,000	\$0	\$0	\$1,675,000
POTTAWATOMIE	63	03	3225504	US270B	0.87 GRADE, DRAIN & SURFACE	2024	KICKAPOO STREET (US-270B): FROM KICKAPOO SPUR, SOUTH 1.6 MILES TO SH-18		PM	\$0	\$18,500,000	\$0	\$0	\$18,500,000
POTTAWATOMIE	63	3	3385004	US270B	0.87 ENVIRONMENTAL MITIGATION	2024	KICKAPOO STREET (US-270B) FROM KICKAPOO SPUR SOUTH 1.6 MILES TO SH-18 HAZ-MAT REMEDIATION FOR 32255(04)	SSP	PM	\$0	\$100,000		\$0	\$100,000
POTTAWATOMIE TOTAL							DISTRICT 2: MAINTENANCE - VARIOUS LOCATIONS (BRIDGE PAINTING)	SSP		\$0	\$18,600,000	\$0	\$0	\$18,600,000
PUSHMATAHA	64	2	2314518		0.00 BRIDGE PAINTING			SSP	PM	\$0	\$500,000	\$0	\$0	\$500,000
PUSHMATAHA	64	2	2314419		0.00 BRIDGE WATER PROOF SEAL	2024	DISTRICT 2: DISTRICT WIDE SILANE PROJECTS (BRIDGE WATERPROOFING SEAL)	357	PM	\$0	\$500,000		\$0	\$500,000
PUSHMATAHA TOTAL							SH-66: OVER BIRD CREEK (NORTHBOUND) & ROAD UNDER, 3.68 MILES NORTH OF I-44	STBG		\$0	\$1,000,000	\$0	\$0	\$1,000,000
ROGERS	66	08	2089909	SH066	0.16 BRIDGE & APPROACHES	2024		NHPP	FP	\$4,760,000	\$1,190,000	\$0	\$0	\$5,950,000
ROGERS	66	08	2624214	SH020	1.40 FORCE ACCOUNT	2024	BNSF CONSTRUCTION MANAGEMENT FOR NEW SH-20 OVERPASSDOT NO. 014140T		PM	\$213,312	\$53,328	\$0	\$0	\$266,640
ROGERS	66	08	3109204	SH066	5.23 WIDEN & RESURFACE	2024	SH-66: BEGIN 5.25 MI SW OF CRAIG CL AND EXTEND NE 5.25 MI	STBG	PM	\$8,257,118	\$2,064,280	\$0	\$0	\$10,321,398



County	Co No	Div .	Job Piece		ength Viles		JP Description	Fed Source	Prj Sfx	Fed Amt	State Amt	Other Amt	Advanced Construction	Total Amt
ROGERS	66	08	3549304	IS044	1.00 INTERCHANGE		SH-66/I-44/US-412: OPERATIONAL IMPROVEMENTS	NHPP	FP	\$24,011,360	\$6,002,840	\$0		\$30,014,200
ROGERS	66	08	3653604	CO RD	GRADE,DRAIN,BRIDGE & SURFACE	2024	GRADE DRAIN BRIDGE & SURFACE: NS4190 NEAR INOLA, BEGIN APPROX 2.5 MILES SOUTH OF US- 412 EXT SOUTH APPROXIMATELY 1 MILE.	STBG		\$0	\$5,000,000	\$0	\$0	\$5,000,000
ROGERS TOTAL		_			John Ac				_	\$37,241,790			-	\$51,552,238
SEMINOLE	67	03	2328905	SH003E	8.00 RIGHT OF WAY	2024	SH-99: FROM 3.0 MILES SOUTH OF US-270, SOUTH 8.0 MI - RW FOR 23289(04)(13)	STBG	RW	\$2,200,000	\$550,000		\$0	\$2,750,000
SEMINOLE	67		3424705	US270	0.20 RIGHT OF WAY		US-270: OVER UNNAMED CREEK, 0.6 MILES SOUTHEAST OF SH-56 - RW FOR 34247(04)	STBG	RW	\$40,000	\$330,000			\$2,750,000
SEMINOLE	67	03	3425105	SH059	0.20 RIGHT OF WAY	2024	SH-59: OVER UNNAMED CREEK, 1.0 MILE EAST OF US-270 - RW FOR 34251(04)	STBG	RW	\$40,000	\$10,000			\$50,000
SEMINOLE	67	03	3428507	SH039	1.04 RIGHT OF WAY		SH-39: FROM 1.0 MILE EAST OF POTTAWATOMIE COUNTY LINE, SOUTH AND EAST 1.0 MILE FROM KONAWA ST TO SWAN AVE IN KONAWA: RW FOR 34285(04)	STBG	RW	\$60,000	\$15,000			\$75,000
SEMINOLE	67	03	3565604	SH099	1.01 PAVEMENT REHABILITATION	2024	SH-99: FROM 1.0 MILES SOUTH OF SH-9, NORTH 3.1 MILES	NHPP	PM	\$1,080,000	\$270,000		\$0	\$1,350,000
SEMINOLE	67	3	2297322		0.00 BRIDGE WATER PROOF SEAL	2024	DISTRICT 3: BRIDGE WATER PROOFING SEAL (SILANE)	SSP	PM	\$0	\$150,000		\$0	\$150,000
SEMINOLE TOTAL										\$3,420,000	\$1,005,000	\$0	\$0	\$4,425,000
SEQUOYAH	68	01	2711604	SH082	0.31 BRIDGE & APPROACHES	2024	SH-82: OVER SNAKE CREEK, 11.1 MILES NORTH OF US-64 JCT	STBG	PM	\$2,455,208	\$613,802		\$0	\$3,069,010
SEQUOYAH	68	01	3056209		4.36 LANDSCAPING	2024	SH-10A: FROM 2 MI. E. OF SH-10 JCT. EAST TO SH-100 JCT. (TREE & FENCING)	STBG	PM	\$800,000	\$200,000			\$1,000,000
SEQUOYAH	68	01	3057404	SH082	2.59 GRADE, DRAIN & SURFACE		SH-82: FROM 0.5 MILES S. OF CHEROKEE C/L, SOUTH APPROX. 2.5 MILES	STBG	PM	\$5,500,000	\$5,000,000	\$0	\$0	\$10,500,000
SEQUOYAH	68	1	3467107	US064	0.34 MONEY ONLY	2024	US-64: OVER ARKANSAS RIVER (MONEY ONLY WITH ARDOT) JOINT PAINT/SEAL PROJECT	SSP	PM	\$0	\$1,833,981		\$0	\$1,833,981
SEQUOYAH TOTAL										\$8,755,208	\$7,647,783	\$0	\$0	\$16,402,991
STEPHENS	69	07	3007808		BRIDGE WATER PROOF SEAL	2024	DISTRICT 7: BRIDGE WATER PROOF SEAL	SSP	PM	\$0	\$450,000	\$0	\$0	\$450,000
STEPHENS	69	07	3376104	US081	0.20 INTERSECT MODIF	2024	US-81: AT THE US-81/SH-7 JUNCTION JUST S. OF MARLOW (LAWTON/DUNCAN WYE)	NHPP	FP	\$2,260,197	\$565,049			\$2,825,246
STEPHENS	69	07	3376105	US081	0.20 RIGHT OF WAY	2024	US 81: AT THE US 81/SH 7 JUNCTION JUST S. OF MARLOW (LAWTON/DUNCAN WYE) RW FOR 33761(04)	NHPP	RW	\$80,000	\$20,000	\$0	\$0	\$100,000
STEPHENS	69	07	3376106	US081	0.20 UTILITIES		US 81: AT THE US 81/SH 7 JUNCTION JUST S. OF MARLOW (LAWTON/DUNCAN WYE) UT FOR 33761(04)	NHPP	UT	\$131,006	\$32,751	\$0	\$0	\$163,757
STEPHENS TOTAL										\$2,471,202	\$1,067,801	\$0	\$0	\$3,539,003
TEXAS	70	06	3332304	SH094	1.00 BRIDGE & APPROACHES	2024	SH-94: OVER THE BEAVER RIVER, 3.1 MILES NORTH OF JCT SH-3	STBG	PM	\$0	\$1,574,157	\$0	\$6,296,629	\$7,870,786
TEXAS TOTAL										\$0	\$1,574,157	\$0	\$6,296,629	\$7,870,786
TULSA	72	08	3018604	US075	0.02 BRIDGE REPAIR	2024	TULSA: 66TH STREET OVER US-75(REMEDIAL GROUTING)	NHPP		\$136,880	\$34,220	\$0	\$0	\$171,100
TULSA	72	08	3036704	IS244	0.10 BRIDGE REHABILITATION		I-244:2ND STREET OVER I-244 & BNSF RR, 5.1 MILES NORTH I-44	NHPP	PM	\$2,800,000	\$700,000			\$3,500,000
TULSA	72	08	3109506	SH011	1.00 UTILITIES		SH-11 @ 86TH ST NORTH: 5.6 MI N OF GILCREASE INTERSECTION MOD UT FOR 3109504	STBG	UT	\$638,768	\$159,692	\$0	\$0	\$798,460
TULSA	72	08	3270604	IS244	0.10 BRIDGE REHABILITATION		I-244: W-N RAMP TO SH-11, 5.54 MILES EAST OF JCT I-444	NHPP	PM	\$4,724,696	\$1,181,174	\$0	\$0	\$5,905,870
TULSA	72	08	3378808	IS044	1.00 INTERCHANGE		I-44: AT THE US-75 INTERCHANGE WP 2	NHPP	FP	\$59,552,168	\$14,888,042	\$0		\$74,440,210
TULSA	72	08	3378809	IS044	1.00 INTERCHANGE		I-44: AT THE US-75 INTERCHANGE WP 3	NHPP	PM	\$70,658,877	\$17,664,719	\$0	\$0	\$88,323,596
TULSA	72	08	3378811	IS044	1.00 INTERCHANGE		I-44: AT THE US-75 INTERCHANGE WP 5	NHPP	FP	\$65,951,672	\$16,487,918	\$0	\$0	\$82,439,590
TULSA	72	08	3512008	US075	0.40 GRADE,DRAIN,BRIDGE & SURFACE		US-75: AT 141ST STREET 1 MILE NORTH OF SH-67.	NHPP	PM	\$0	\$6,465,607	\$0	\$25,862,429	\$32,328,036
TULSA	72	08	3513504	IS244	0.20 BRIDGE REHABILITATION		I-244: OVER I-444 & BNSF RR (EB)	SSP	FP	\$0	\$5,806,680	\$0	\$0	\$5,806,680
TULSA	72	8	3031813		0.00 BRIDGE PAINTING		DISTRICT 8 BRIDGE PAINT (MULTIPLE LOCATIONS)	SSP	PM	\$0	\$750,000	\$0	\$0	\$750,000
TULSA	72	8	3194311		0.00 BRIDGE WATER PROOF SEAL		DISTRICT 8 SILANE PROJECTS	SSP	PM	\$0	\$250,000	\$0	\$0	\$250,000
TULSA	72	8	3194412		0.00 JOINT SEAL/REPAIR		DISTRICT 8 JOINT SEAL PROJECTS	SSP	PM	\$0	\$750,000	\$0	\$0	\$750,000
TULSA	72	8	3448706	IS244	0.25 MONEY ONLY	2024	I-244 ELGIN AVE TO GREENWOOD AVE	SSP	PM	\$0	\$0	\$0	\$0	\$0



County	Co No	Div	lob Piece	HWY No	Length Miles	Proj Work Desc	FFY	JP Description	Fed Source	Prj Sfx	Fed Amt	State Amt	Other Amt	Advanced Construction	Total Amt
TULSA	72	8	3109505	SH011	1.0	0 RIGHT OF WAY	2024	SH-11: AT 86TH ST NORTH: 5.6 MI N OF GILCREASE INTERSECTION MOD RW FOR 3109504	SSP	RW	\$0	\$54,500	\$0	\$0	\$54,500
TULSA TOTAL											\$204,463,060	\$65,192,552	\$0	\$25,862,429	\$295,518,042
WAGONER	73	01	3064804	SH051	0.3	0 INTERSECT MODIF	2024	SH-51: AT MP 2.20 (91ST ST S)	NHPP	FP	\$0	\$463,732	\$0	\$1,854,927	\$2,318,659
WAGONER	73	01	3120909	US069	1.2	0 FORCE ACCOUNT	2024	US-69: OVER UP R.R.(NB), .7 MI. & 1.5 MI. NORTH OF SH-51 JCT.BRIDGE A, UNION PACIFIC RAILROAD, DOT NO. 434069V, MILE POST 582.60	NHPP	PM	\$40,000	\$10,000	\$0	\$0	\$50,000
WAGONER	73	01	3120910	US069	1.2	0 FORCE ACCOUNT	2024	US-69: OVER UP R.R.(NB), .7 MI. & 1.5 MI. NORTH OF SH-51 JCT.BRIDGE B, UNION PACIFIC RAILROAD, DOT NO. 413584M, MILE POST 486.90	NHPP	PM	\$40,880	\$10,220	\$0	\$0	\$51,100
WAGONER	73	01	3380605	SH051	0.9	9 RIGHT OF WAY	2024	SH-51: BEGIN 0.43 MI E OF MIDWAY RD, EXTEND NE TO MUSKOGEE TURNPIKE RW FOR 33806(04)		RW	\$5,250,000	\$5,250,000	\$0	\$0	\$10,500,000
WAGONER	73	01	3380606	SH051	0.9	9 UTILITIES	2024	SH-51: BEGIN 0.43 MI E OF MIDWAY RD, EXTEND NE TO MUSKOGEE TURNPIKE UT FOR 33806(04)	NHPP	UT	\$60,000	\$240,000	\$0	\$0	\$300,000
WAGONER	73	1	2966507	SH051	1.5	9 RESURFACE	2024	SH-51: FROM US-69 JCT. E 1.59 MILES	SSP	PM	\$0	\$1,500,104	\$0	\$0	\$1,500,104
WAGONER TOTAL											\$5,390,880	\$7,474,055	\$0	\$1,854,927	\$14,719,862
WASHINGTON	74	08	3196505	US060	3.7	1 RIGHT OF WAY	2024		NHPP	RW	\$21,218	\$0	\$0	\$0	\$21,218
WASHINGTON	74	08	3196506	US060	3.7	1 UTILITIES	2024	US-60: FROM SH-123 E 3.71 MILES (UT FOR (04))	NHPP	UT	\$21,218	\$0	\$0	\$0	\$21,218
WASHINGTON TOTAL											\$42,436	\$0	\$0	\$0	\$42,436
WASHITA	75	05	2791407	SH152	5.0	5 WIDEN & RESURFACE	2024	SH-152: BEGIN 0.15 MILE EAST OF SH-44 AND EXTEND EAST 5.05 MILES.	STBG	PM	\$8,433,145	\$2,108,286	\$0	\$0	\$10,541,431
WASHITA	75	05	3423805	SH054B	0.4	0 RIGHT OF WAY	2024	SH-54B: AT AN UNNAMED CREEK LOCATED 2.6 M EAST OF SH-54. RW FOR 34238(04)	STBG	RW	\$40,000	\$10,000	\$0	\$0	\$50,000
WASHITA TOTAL											\$8,473,145	\$2,118,286	\$0	\$0	\$10,591,431
WOODS	76	06	3280704	US281	1.4	4 GRADE, DRAIN & SURFACE	2024	US-281: BEGIN 1.44 MILES SOUTH OF JCT US-64 (IN ALVA), EXTEND NORTH 1.44 MI	NHPP	PM	\$4,533,624	\$4,533,624	\$0	\$0	\$9,067,247
WOODS TOTAL											\$4,533,624	\$4,533,624	\$0	\$0	\$9,067,247
Grand Total											\$596,665,252	\$327,955,597	\$7,735,989	\$225,879,969	\$1,158,236,807

FFY2025 PROJECTS



County	Co No	iv Job	Piece	HWY No	Length Miles	Proj Work Desc	FFY	JP Description	Approval Date	Category	Fed Amt	State Amt	Other Amt	Adv fed Amt	Total Amt
STATEWIDE LINE ITEM	99	9	1704931	RR	0.00	CROSSING IMPR. & R/R SIGNALS	2025	FFY 2025 STIP: STATEWIDE RAIL CROSSING PROJECTS=PROTECTION DEVICES, CROSSING SURFACES, ADVANCE WARNING SIGNS, STRIPING, CLOSURES, ETC		STBG					40 000 000
PROJECTS											\$8,000,000	\$0		0 \$0	\$8,000,000
											\$0	\$0) Ş	0 \$0	\$0
	:	STATEW	IDE RAIL	CROSSING	PROJECTS	;		FEDERAL FUNDS OBLIGATED BALANCE	\$8,000,000	4	\$0	\$0	\$0	\$0	\$0
		_						FEDERAL FUNDS REMAINING BALANCE FFY 2025 STIP: STATEWIDE-SMALL SCALE BRIDGE IMPROVEMENT PAINTING	\$8,000,000	STBG					
STATEWIDE LINE ITEM PROJECTS	99	9	1705031		0.00	BRIDGE REHABILITATION	2025	MINOR REPARS, SEAL COAT/WATERPROOFING, SILANE TREATMENT, ETC		5100	\$2,000,000	\$0	n é	0 \$0	\$2,000,000
											\$2,000,000	\$(0 \$0 0 \$0	\$2,000,000
								FEDERAL FUNDS OBLIGATED BALANCE	\$2,000,000			, c	· · · · ·	, , , , , , , , , , , , , , , , , , , 	, c
	STATE	WIDE SI	MALL SCA	LE BRIDGE	IMPROVE	MENT		FEDERAL FUNDS REMAINING BALANCE	\$2,000,000	4	\$0	\$0	\$0	\$0	\$0
								FFY 2025 STIP: STATEWIDE SMALL SCALE TRAFFIC SAFETY: SIGNING, INT MOD,	\$2,000,000	HSIP					
STATEWIDE LINE ITEM PROJECTS	99	9	1705131		0.00	SAFETY IMPROVEMENT	2025	LIGHTING, INTERCONNECT SYSTEMS, GUARDRAIL, DELINEATION, ETC			\$12,000,000	\$(0 \$0	\$12,000,000
									1	1	\$0	\$0) \$	0 \$0	\$0
	ST	ATEWIC	E SMALL	SCALE TRA	FFIC SAFE	тү		FEDERAL FUNDS OBLIGATED BALANCE	\$12,000,000	0	\$0	\$0	\$0	\$0	\$0
								FEDERAL FUNDS REMAINING BALANCE	\$12,000,000						
STATEWIDE LINE ITEM PROJECTS	99	9	1766331	ENHAN	0.00	ENHANCEMENT	2025	FFY 2025 STIP: STATEWIDE ENHANCEMENT, BICYCLE & PEDESTRIAN PATHS, SCENIC OR HISTORIC HIGHWAY PROGRAMS, LANDSCAPING, HISTORIC PRESERVATION, ETC		TAP	\$8,200,000	\$0) \$	0 \$0	\$8,200,000
											\$0	\$0) \$	0 \$0	\$0
								FEDERAL FUNDS OBLIGATED BALANCE	\$8,200,000	D					
		ST/	ATEWIDE	ENHANCEN	IENT			FEDERAL FUNDS REMAINING BALANCE	\$8,200,000	0	\$0	\$0	\$0	\$0	\$0
STATEWIDE LINE ITEM PROJECTS	99	9	1826228		0.00	MONEY ONLY	2025	FFY 2025 STIP: STATEWIDE LINE ITEM: RECREATIONAL TRAILS		ТАР	\$1,800,000	\$0) \$	0 \$0	\$1,800,000
											\$0	\$0) \$	0 \$0	\$0
		CTATE						FEDERAL FUNDS OBLIGATED BALANCE	\$1,800,000	D	60	ćo	ćo	ćo	ćo
		STATE	WIDE REG	CREATIONA	LIKAILS			FEDERAL FUNDS REMAINING BALANCE	\$1,800,000	þ	\$0	\$0	\$0	\$0	\$0
STATEWIDE LINE ITEM PROJECTS	99	9	1972026		0.00	RIGHT OF WAY CLEARANCE	2025	FFY 2025 STIP: R/W CLEARANCE: REMOVAL & DISPOSAL OF OBSTRUCTIONS ON PUBLIC R/W PRIOR TO UTILITY RELOCATION OR PROJECT STARTUP		STBG	\$1,000,000	\$0	\$	0 \$0	\$1,000,000
											\$0	\$0) \$	0 \$0	\$0
						-		FEDERAL FUNDS OBLIGATED BALANCE	\$1,000,000	D	40	40	60	60	40
	5	IAIEW	DE RIGH	T OF WAY C	LEARANC	E		FEDERAL FUNDS REMAINING BALANCE	\$1,000,000	D	\$0	\$0	\$0	\$0	\$0
STATEWIDE LINE ITEM PROJECTS	99	9	2078025		0.00	RESURFACE	2025	FFY 2025 STIP:3R/3P (RDY, IN CONJUNCTION WITH FHWA, SIMPLE PAVEMENT PRESERVE & RESTORE (ASPHALT OVERLAY, STRIPE, SIGNING & GUARDRAILS		STBG	\$35,000,000	\$0) s	0 \$0	\$35,000,000
											\$0	\$0) \$	0 \$0	Ś
								FEDERAL FUNDS OBLIGATED BALANCE	\$35,000,000	D					
			STATEV	NIDE 3R/3P				FEDERAL FUNDS REMAINING BALANCE	\$35,000,000	5	\$0	\$0	\$0	\$0	\$0
STATEWIDE LINE ITEM PROJECTS	99	9	2078125		0.00	JOINT SEAL/REPAIR	2025	FY 2025 STIP: 3B(BRIDGE) IN CONJUNCTION WITH FHWA-PREVENTIVE MAINTENANCE INCLUDING PAINT, JOINTS, BEARINGS & DECK REPAIR		NHPP	\$5,000,000	Ś) 5	0 \$0	\$5,000,000
											\$3,000,000	\$0		0 \$0	\$3,000,000
								FEDERAL FUNDS OBLIGATED BALANCE	\$5,000,000		ŞŪ	Ş	, ş		Ş
			STAT	EWIDE 3B				FEDERAL FUNDS OBLIGATED BALANCE	\$5,000,000	4	\$0	\$0	\$0	\$0	\$0
STATEWIDE LINE ITEM PROJECTS	99	9	2101625		0.00	CONTRACT P.E. (AS OF 10/1/2013)	2025	FFY 2025 STIP: STATEWIDE PRELIMINARY ENGINEERING	\$5,000,000	STBG	\$31,000,000	\$0		0 \$0	\$31,000,000
11052015											\$0	\$0		0 \$0	\$0
								FEDERAL FUNDS OBLIGATED BALANCE	\$31,000,000	0	ŲÇ	, ,			ŲÇ
	ST	ATEWI	DE PRELI	MINARY EN	GINEERIN	G		FEDERAL FUNDS REMAINING BALANCE	\$31,000,000	4	\$0	\$0	\$0	\$0	\$0
									\$31,000,000						



County Co Div Job Piece HWY No Length Proj Work Desc FFY	JP Description	Approval Date	Funding Category	Fed Amt S	tate Amt	Other Amt	Adv fed Amt	Total Amt
STATEWIDE LINE ITEM 99 9 2361225 CO BRGE 0.00 BRIDGE & APPROACHES 2025	STATEWIDE COUNTY BRIDGE PROGRAM FFY 2025		STBG	\$22,000,000	Ş	0 \$1) \$0	\$22,000,000
PROJECTS 55 5 2501225 CO BIOL 0.00 BIOLE 0.00				\$0	\$			\$22,000,000
	FEDERAL FUNDS OBLIGATED BALANCE	\$22,000,000			· · ·			, ço
STATEWIDE COUNTY BRIDGE PROGRAM	FEDERAL FUNDS REMAINING BALANCE	\$22,000,000	1	\$0	\$0	\$0	\$0	\$0
STATEWIDE LINE ITEM 99 9 2361325 CO RD 0.00 GRADE, DRAIN, & SURFACE 2025	STATEWIDE COUNTY ROAD PROGRAM FEY 2025		STBG					
PROJECTS 33 3 2301323 CO KD 0.00 Clinet, or and a 2023				\$6,000,000		0 \$1		\$6,000,000
				\$0	\$	0 \$() \$0	\$0
STATEWIDE COUNTY ROAD PROGRAM	FEDERAL FUNDS OBLIGATED BALANCE	\$6,000,000	1	\$0	\$0	\$0	\$0	\$0
STATEWIDE LINE ITEM	FEDERAL FUNDS REAMINING BALANCE STATEWIDE SMALL CITY ROAD & BRIDGE PROGRAM FFY 2025	\$6,000,000	SRS					
PROJECTS 99 9 2361425 CT ST 0.00 GRADE, DRAIN, & SURFACE 2025				\$3,000,000	\$	0 \$1	\$0	\$3,000,000
				\$0	\$	0 \$1	\$0	\$0
STATEWIDE SMALL CITY ROAD AND BRIDGE PROGRAM	FEDERAL FUNDS OBLIGATED BALANCE	\$3,000,000		\$0	\$0	\$0	\$0	\$0
	FEDERAL FUNDS REMAINING BALANCE	\$3,000,000		ΨŪ	ψŪ	ψŪ	ψŪ	çõ
STATEWIDE LINE ITEM 99 9 2562525 0.00 SAFETY IMPROVEMENT 2025	FFY 2025: SAFE ROUTES TO SCHOOL: DESIGN, DEVELOPMENT, & CONSTRUCTION & EDUCATIONAL PROGRAMS STATEWIDE		STBG	\$1,800,000	\$	0 \$1	50 \$0	\$1,800,000
				\$0	\$	0 \$() \$0	\$0
	FEDERAL FUNDS OBLIGATED BALANCE	\$1,800,000						
STATEWIDE SAFE ROUTES TO SCHOOL	FEDERAL FUNDS REMAINING BALANCE	\$1,800,000		\$0	\$0	\$0	\$0	\$0
STATEWIDE LINE ITEM 99 9 3102425 0.00 RIGHT OF WAY 2025	FFY-2025 STATEWIDE R/W ACQUISITION & UTILITY RELOCATION ESTIMATED COST \$750,000 OR LESS (FOR PROJECTS NOT IN THE STIP)		NHPP	\$3,500,000	\$	0 \$1	\$0	\$3,500,000
				\$0	\$	0 \$1) \$0	\$0
	FEDERAL FUNDS OBLIGATED BALANCE	\$3,500,000		\$0	\$0	\$0	ćo	\$0
STATEWIDE R/W ACQUISITION & UTILITY RELOCATION	FEDERAL FUNDS REMAINING BALANCE	\$3,500,000		ŞU	ŞU	ŞU	\$0	ŞU
STATEWIDE LINE ITEM 99 9 3330725 0.00 A.D.A. COMPLIANCE 2025	FFY 2025 STIP: STATEWIDE A.D.A. PROJECTS FOR COMPLIANCE		STBG	\$5,000,000	\$	0 \$1	D \$0	\$5,000,000
				\$0	\$	0 \$(\$0	\$0
STATEWIDE A.D.A. PROJECTS	FEDERAL FUNDS OBLIGATED BALANCE	\$5,000,000		\$0	\$0	\$0	\$0	\$0
STATEWIDE A.D.A. PROJECTS	FEDERAL FUNDS REMAINING BALANCE	\$5,000,000		ŞU	ŞU	ŞU	ŞU	ŞU
STATEWIDE LINE ITEM 99 9 3330825 0.00 ITS MAINTENANCE & OPERATIONS 2025	FFY 2025 STIP: PROJECTS FOR INTELLIGENT TRANSPORTATION SYSTEM ACTIVITIES		STBG	\$5,000,000	\$	0 \$1	\$0	\$5,000,000
				\$0	\$	0 \$0	\$0	\$0
STATEWIDE INTELLIGENT TRANSPORTATION SYSTEM	FEDERAL FUNDS OBLIGATED BALANCE	\$5,000,000		ćo.	\$0	\$0	ćo.	ćo
	FEDERAL FUNDS REMAINING BALANCE	\$5,000,000		\$0	ŞU	ŞU	\$0	\$0
STATEWIDE LINE ITEM 99 9 3633106 0.00 ELECTRIC VEHICLE CHARGING STATION 2025	FFY 2025 NATIONAL ELECTRIC VEHICLE INFRASTRUCTURE APPORTIONMENT		STBG	\$14,000,000	\$	0 \$1	D \$0	\$14,000,000
				\$0	\$	0 \$() \$0	\$C
STATEWIDE ELECTRIC VEHICLE CHARGING STATION BUILDOUT	FEDERAL FUNDS OBLIGATED BALANCE	\$14,000,000	1	\$0	\$0	\$0	\$0	\$0
	FEDERAL FUNDS REMAINING BALANCE	\$14,000,000						
STATEWIDE LINE ITEMFEDERAL FUNDING AMOUNT TOTAL				\$164,300,000			1	
OBLIGATED FEDERAL FUNDS / OBLIGATED STATE FUNDS / OBLIGATED OTHER FUNDS / OBLIGATED ADV	ANCED CONSTRUCTION FUNDS / TOTAL			\$0	\$	0 \$0	\$0	\$0



County	Co No	Div	lob Piece		ength liles	Proj Work Desc	FFY JP Description	Fed Source	Prj Sfx	Fed Amt	State Amt	Other Amt	Advanced Construction	Total Amt
ADAIR	01	01	3346105	US059	4.83	RIGHT OF WAY	US-59: FR APPROX 200' N OF SHELL BRANCH CRK, N APPROX 4.83 MI TO WESTVILLE RW FOR 2025 33461(04)	NHPP	RW	\$5,600,000	\$1,400,000	Şi	D \$0	\$7,000,000
ADAIR TOTAL	_									\$5,600,000	\$1,400,000	Ş	D \$0	\$7,000,000
ALFALFA	02	06	2649604	SH008	3.99	GRADE,DRAIN,BRIDGE & SURFACE	SH-8: BEGIN 4.0 MI NORTH OF THE MAJOR C/L, EXTEND NORTH 4.0 MI 2025	STBG	PM	\$2,200,000	\$8,800,000	Şi	D \$0	\$11,000,000
ALFALFA	2	6	3584105	SH008	7.00	RIGHT OF WAY	SH-08: BEGIN AT THE JCT OF US-64, EXTEND NORTH 7.0 MI TO THE JCT OF SH-58 (ROW FOR 2025 35841(04))	STBG		\$400,000	\$100,000		\$0	\$500,000
ALFALFA	2	6	3426906	US064	6.40	UTILITIES	US-64: BEGIN APPROX 7.4 MI EAST OF THE JCT SH-8, EXTEND EAST APPROX 6.4 MI TO THE 2025 GRANT C/L (UT FOR 34269(04))	STBG	UT	\$1,043,099	\$260,775		\$0	\$1,303,874
ALFALFA TOTAL										\$3,643,099	\$9,160,775	Ş	D \$0	\$12,803,874
ΑΤΟΚΑ	03	02	3185806	US075	2.18	UTILITIES	US-75: BEGIN 2.18 MILES WEST OF US-69, EXTEND NORTHWEST TO COAL C/L UT FOR 31858(04) 2025	NHPP	UT	\$276,040	\$4,635	Şi	D \$0	\$280,675
ATOKA TOTAL										\$276,040	\$4,635	\$	D \$0	\$280,675
BEAVER	04	06	3496206	US064	5.98		US-64: BEGIN APPROX 6.0 MI WEST OF THE JCT US-270, EXTEND EAST APPROX 6 MI (THRU 2025 FORGAN) (UT FOR 34962(04))	STBG	UT	\$720,000	\$180,000	Şi	D \$0	\$900,000
BEAVER	04	06	3573605	US270	8.00	RIGHT OF WAY	US-270: FROM THE JCT OF US-64, EXTEND SOUTH 8.0 MI (ROW FOR 3573604) 2025	STBG	RW	\$400,000	\$100,000	Şi	0 \$0	\$500,000
BEAVER	04	06	3577505	US083	0.56	RIGHT OF WAY	US-83: AT JCT SH-3 (ROW FOR 35775(04)) 2025	STBG	RW	\$80,000	\$20,000	ŞI	o \$0	\$100,000
BEAVER TOTAL										\$1,200,000	\$300,000	Ş	D \$0	\$1,500,000
ВЕСКНАМ	05	05	3099504	SH152	0.89	WIDEN, RESURFACE & BRIDGE	SH-152: BEGIN ON THE EAST SIDE OF THE SH-30 JCT AND EXTEND EAST 4.1 MILES. 2025	STBG	PM	\$6,633,558	\$1,658,389	ŞI	D \$0	\$8,291,947
ВЕСКНАМ	05	05	3331105	IS040	1.89	RIGHT OF WAY	I-40: BEGIN AT MP 40.1 AND EXT TO MP 45.17 (WB ONLY) AND ADJUST EXISTING CABLE BARRIER. 2025 RW FOR 33311(07).	NHPP	RW	\$42,400	\$10,600	ŞI	o \$0	\$53,000
ВЕСКНАМ	05	05	3331106	IS040	5.07	UTILITIES	I-40: BEGIN AT MP 40.1 AND EXT TO MP 45.17 (WB ONLY) AND ADJUST EXISTING CABLE BARRIER. 2025 UT FOR 33311(07).	NHPP	UT	\$42,400	\$10,600	ŞI	D \$0	\$53,000
BECKHAM	05	05	3424806	SH152	4.99	UTILITIES	SH-152: BEGIN 1.5 MILES EAST OF I-40 AND EXTEND EAST 5.0 M TO SH-34. UT FOR 34248(04), 2025	STBG	UT	\$200,000	\$50,000	Şi	D \$0	\$250,000
BECKHAM	05	05	3426106	SH006			SH-6: BEGIN ON THE EAST SIDE OF THE SH-152 JCT & EXTEND EAST 5.5 MILES. UT FOR 34261(04) 2025	STBG	UT	\$194,340	\$48,585	Şi	D \$0	\$242,925
BECKHAM	05	05	3426306	US283	1.00	UTILITIES	US-283: BEGIN AT THE SH-6 JCT AND EXTEND NORTH 3.3 MILES. UT FOR 34263(04). 2025	STBG	UT	\$116,505	\$29,126	Şi	o \$0	\$145,631
BECKHAM	05	05	3543504	15040		BRIDGE PAINTING	BRIDGE PAINT PROJECTS 2025	NHPP	PM	\$616,981	\$154,245	Şi	D \$0	\$771,226
BECKHAM	05	05	3557805	SH152	0.40	RIGHT OF WAY	SH-152: OVER DEEP CREEK, 1.9 MILES EAST OF US-283. RW FOR (04). 2025	STBG	RW	\$43,672	\$10,918	Şi	o \$0	\$54,590
BECKHAM	05	05	3557806	SH152	0.40		SH-152: OVER DEEP CREEK, 1.9 MILES EAST OF US-283. UT FOR (04).	STBG	UT	\$42,400	\$10,600	Şi	\$0	\$53,000
BECKHAM	05	05	3570505	SH030	8.00	RIGHT OF WAY	SH-30: BEGIN AT I-40 AND EXTEND NORTH 8.0 MILES.RW FOR (04) 2025	STBG	RW	\$174,400	\$43,600	Şi	o \$0	\$218,000
BECKHAM	05	05	3570605	SH030	7.45	RIGHT OF WAY	SH-30: BEGIN 8.0 MILES NORTH OF I-40 & EXT NORTH 7.45 MILES.RW FOR (04). 2025	STBG	RW	\$174,400	\$43,600	Şi	o \$0	\$218,000
BECKHAM	5	5	3423906	SH152			SH-152: BEGIN AT SH-34 AND EXTEND EAST 6.0 M TO SH-6. UT FOR 34239(04) 2025	STBG	UT	\$218,000	\$54,500		\$0	\$272,500
BECKHAM TOTAL										\$8,499,055	\$2,124,764	Ş	D \$0	\$10,623,819
BRYAN	07	02	3039804	SH048	6.21	WIDEN, RESURFACE & BRIDGE	SH-48: FROM APPROXIMATELY 1.0 MILE NORTH OF SH-78 EXTEND NORTH 6.2 MILES 2025	STBG	PM	\$19,531,260	\$88,740	ŞI	D \$0	\$19,620,000
BRYAN	07	02	3387005	US069	4.50	RIGHT OF WAY	US-69: FROM APPROX 4.25 MI NORTH OF THE OK/TX STATE LINE, EXT NORTH APPROX 4.5 MI RW 2025 FOR 33870(04)	NHPP	RW	\$0	\$1,030,000	Şi	D \$0	\$1,030,000
BRYAN	07	02	3387305	US070	3.75	RIGHT OF WAY	US-70: OVER LAKE TEXOMA (ROOSEVELT BRIDGE) RW FOR 33873(04) 2025	NHPP	RW	\$113,208	\$28,302	Şi	D \$0	\$141,509
BRYAN	07	02	3438404	SH078	0.20	INTERSECT MODIF	SH-78: AT GERLACH DRIVE, APPROX. 2.5 MI NORTH OF MAIN ST INTERSECTION IMPROVEMENTS 2025	STBG	PM	\$1,651,603	\$412,901	Şi	o \$0	\$2,064,504
BRYAN	07	02	3518606	US070	0.50	UTILITIES	US-70: RAMPS AT EAST MAIN STREET IN DURANT, APPROX 3.0 MI EAST OF SH-78 UT FOR 35186(0 2025	1) NHPP	UT	\$41,200	\$10,300	ŞI	D \$0	\$51,500
BRYAN	07	02	3838104	US069		RIGHT OF WAY CLEARANCE	DISTRICT 2: TREE CLEARANCE & OPERATIONS 2025	NHPP	PM	\$824,000	\$206,000	Şi	o \$0	\$1,030,000
BRYAN TOTAL										\$22,161,270	\$1,776,243	Ş	D \$0	\$23,937,513
CADDO	08	07	2707206	SH008	5.00	UTILITIES	SH-8: FROM JCT SH-19/US-277 IN CYRIL, EXTEND WEST AND NORTH APPROX 5.0 MIS UT FOR 2025 27072(04)	STBG	PM	\$3,571,035	\$892,759			\$4,463,794
CADDO	08	07	2883104	SH152		INTERSECT MODIF	SH-152: INTERSECTION MODIFICATION AT JCT SH-58, EAST AND WEST 2025	STBG	PM	\$2,080,000	\$520,000	Şi	D \$0	\$2,600,000
CADDO	08	07	2958004	US062	2.91	GRADE,DRAIN,BRIDGE & SURFACE	US-62: FROM 3.79 MILES E. OF SH-85. JCT IN ANADARKO, EXTEND E. 2.91 MILES	STBG	PM	\$3,493,592	\$13,974,369	ŞI	D \$0	\$17,467,961



County	Co No	Div J	ob Piece		ength Niles	Proj Work Desc	FFY	JP Description	Fed Source	Prj Sfx	Fed Amt	State Amt	Other Amt	Advanced Construction	Total Amt
CADDO	08	07	3109604	IS040	3.45	RESURFACE	2025	I-40: BEGIN AT MP 86.27 AND EXT TO MP 89.72.	NHPP	FP	\$9,032,781	\$2,258,195	\$		\$11,290,976
CADDO	08	07	3268204	I-40		RESURFACE	2025	I-40: BEGIN AT MP 95.76 AND EXT TO MP 102.2	NHPP	SS	\$9,843,895	\$2,460,974	ş	0 \$0	\$12,304,869
CADDO	08	07	3554204	SH058	5.65	WIDEN, RESURFACE & BRIDGE	2025	SH-58: FROM 0.65 MIS. SOUTH OF JCT SH-58/SH-19W, EXTEND N. 5.65 MIS.	STBG	PM	\$9,457,600	\$2,364,400	ş	0 \$0	\$11,822,000
CADDO	08	07	3557704	SH058	5.00	WIDEN & RESURFACE	2025	SH-58: FROM 6.00 MIS. N. OF SH-152, EXTEND N. 5.00 MIS.	STBG	PM	\$8,687,703	\$2,171,926	ş	0 \$0	\$10,859,629
CADDO TOTAL											\$46,166,606	\$24,642,622	\$	0 \$0	\$70,809,229
CANADIAN	9	4	3843805	IS040	0.50		2025	I-40: GARTH BROOKS BLVD AND I-40 INTERCHANGE RAMPS	NHPP	UT	\$154,500	\$51,500	\$	0 \$0	\$206,000
CANADIAN	09	04	3844504	SH066	0.03	INTERSECT MODIF	2025	SH-66: INTERSECTION MODIFICATION OF SH-66 AND GRANT BLVD IN YUKON	STBG	PM	\$824,000	\$206,000	\$	0 \$0	\$1,030,000
CANADIAN TOTAL											\$978,500	\$257,500	\$	0 \$0	\$1,236,000
CARTER	10	07	3375705	US070	3.60	RIGHT OF WAY	2025	US 70: FROM 0.23 MIS. E. OF BROCK RD. E. APPROX 3.6 MIS. TO JUST E. OF I-35 RW FOR 33757(04		RW	\$5,566,640	\$1,391,660	\$	0 \$0	\$6,958,300
CARTER	10	07	3557504	SH053	3.05	WIDEN & RESURFACE	2025	SH-53: FROM JCT SH-53/SH-76S, EXTEND N. 3.05 MIS.	STBG	PM	\$4,304,800	\$1,076,200			\$5,381,000
CARTER TOTAL		_			_				6770 F		\$9,871,440	\$2,467,860	\$	0 \$0	\$12,339,300
CHEROKEE	11	01	3124604	SH080	0.93	GRADE,DRAIN,BRIDGE & SURFACE	2025	SH-80: FROM 0.85 MI. S. OF JCT. SH-80/SH-51, N. 0.5 MI. (ON NEW ALIGNMENT)	STBG	PM	\$4,044,542	\$1,011,135	\$	0 \$0	\$5,055,677
CHEROKEE	11	01	3346305	SH080	0.50	RIGHT OF WAY	2025	SH-80: FROM JCT SH-251A N. APPROX5 MI. RW FOR 33463(04)	STBG	RW	\$800,000	\$200,000	\$	0 \$0	\$1,000,000
CHEROKEE TOTAL											\$4,844,542	\$1,211,135	\$	0 \$0	\$6,055,677
CHOCTAW	12	2	3185304	US070	0.30	BRIDGE & APPROACHES	2025	US-70: BEGIN 11.5 MI EAST OF THE BRYAN C/L, EXTEND EAST 0.3 MI	NHPP		\$3,000,000	\$2,000,000	\$	0 \$0	\$5,000,000
CHOCTAW	12	02	3185306	US070	0.30		2025	US-70: BEGIN 11.5 MI EAST OF THE BRYAN C/L, EXTEND EAST 0.3 MI UT 31853(04)	NHPP	UT	\$95,996	\$16,274	\$	0 \$0	\$112,270
CHOCTAW	12	02	3185405	US070	5.76	RIGHT OF WAY	2025	US-70: BEGIN JCT SH-209 EXTEND EAST 5.76 MILES TO MCCURTAIN COUNTY LINE RW FOR 31854(04)	NHPP	RW	\$424,000	\$106,000	\$	0 \$0	\$530,000
CHOCTAW	12	2	2314521		0.00	JOINT SEAL/REPAIR	2025	DISTRICT 2: BRIDGE MAINTENANCE - VARIOUS LOCATIONS (JOINT REPAIR)	SSP	PM	\$0	\$200,000	\$	0 \$0	\$200,000
CHOCTAW TOTAL											\$3,519,996	\$2,322,274	\$	0 \$0	\$5,842,270
CIMARRON	13	06	1333725	US287	4.43		2025	US-287: BEG APPROX 13.28 MILES NORTH OF VAN BUREN ST. IN BOISE CITY, EXT. NORTH APPROX 4.5 MILES (UT FOR 13337(23))	. NHPP	UT	\$480,000	\$120,000	\$	0 \$0	\$600,000
CIMARRON	13	06	3577305	SH325	0.50	RIGHT OF WAY	2025	SH-325: OVER S CARRIZO CREEK, 9.8 MI EAST OF THE NEW MEXICO S/L (ROW FOR 35773(04))	STBG	RW	\$80,000	\$20,000	\$	0 \$0	\$100,000
CIMARRON TOTAL											\$560,000	\$140,000	\$	0 \$0	\$700,000
CLEVELAND	14	03	2099720	US077	1.15	RIGHT OF WAY	2025	US-77: FROM 0.7 MILES EAST OF MCCLAIN COUNTY LINE, EAST AND NORTH 1.2 MILES - RW FOR 20997(19)	NHPP	RW	\$2,600,000	\$650,000	\$	0 \$0	\$3,250,000
CLEVELAND	14	03	2910605	IS035	0.50	INTERCHANGE	2025	I-35: AT INDIAN HILLS ROAD, 7.4 MILES NORTH OF MCCLAIN COUNTY LINE	BR		\$20,400,000	\$12,600,000	\$	0 \$0	\$33,000,000
CLEVELAND	14	03	3039105	IS044	0.25	RIGHT OF WAY	2025	I-44: FROM 4.8 MILES NORTH OF MCCLAIN COUNTY LINE, NORTH 0.8 MILES ENDING 0.5 MILES NORTH OF OKLAHOMA COUNTY LINE IN OKC - RW FOR 30391(04)	NHPP	RW	\$880,000	\$220,000	\$	0 \$0	\$1,100,000
CLEVELAND	14	03	3523504	IS035	1.70	GRADE, DRAIN & SURFACE	2025	I-35 FRONTAGE: OPERATIONAL IMPROVEMENT FROM SW 34TH STREET TO SW 19TH STREET IN MOORE	NHPP	FP	\$8,000,000	\$2,000,000	\$	0 \$0	\$10,000,000
CLEVELAND	14	3	3618104	SH037	4.03	MONEY ONLY	2025	SH-37: FROM 0.5 MILES EAST OF I-44, EAST 4.0 MILES REPLACE DETECTION LOOPS WITH RADAR DETECTION	SSP	PM	\$0	\$500,000	\$	0 \$0	\$500,000
CLEVELAND TOTAL											\$31,880,000	\$15,970,000	\$	0 \$0	\$47,850,000
COAL	15	03	3105604	SH048	0.20	BRIDGE & APPROACHES	2025	SH-48: OVER UNNAMED CREEK, 3.0 MILES SOUTH OF SH-3	STBG		\$660,000	\$165,000	\$	0 \$0	\$825,000
COAL TOTAL											\$660,000	\$165,000	\$	0 \$0	\$825,000
COMANCHE	16	07	2881304	US277	3.00	WIDEN & RESURFACE	2025	US-277: FROM 1.56 MIS N. OF COTTON C/L, EXTEND N. 3.0 MILES	STBG		\$7,600,000	\$1,900,000	\$	0 \$0	\$9,500,000
COMANCHE	16	07	3189004	SH007	0.10	BRIDGE & APPROACHES	2025	SH 7: WESTBOUND BRIDGE OVER EAST CACHE CREEK 1.1 MIS. E. OF US281B	STBG		\$700,000	\$2,800,000	\$	0 \$0	\$3,500,000
COMANCHE	16	07	3573004	US062	0.89	INTERCHANGE	2025	US-62: GOODYEAR BLVD EXTENSION FROM CACHE ROAD, N. 0.50 MILES, AND NEW INTERCHANG AT US-62	ie NHPP		\$12,800,000	\$3,200,000	\$5,333,33	3 \$0	\$21,333,333
COMANCHE TOTAL											\$21,100,000	\$7,900,000	\$5,333,33	3 \$0	\$34,333,333
CRAIG	18	08	2890105	US060	9.12	RIGHT OF WAY	2025	US 60: BEGIN 3.03 MILES EAST OF NOWATA C/L EXTEND EAST 9.16 MI TO JCT SH 66	NHPP	RW	\$1,702,932	\$425,733	\$	0 \$0	\$2,128,665
CRAIG TOTAL											\$1,702,932	\$425,733	\$	0 \$0	\$2,128,665
CREEK	10	-	3108705	SH048		RIGHT OF WAY	2025	SH-48: BEGIN AT CREEK/ OKFUSKEE CL EXTEND NORTH 6.5 MILES	STBG	RW	\$530,450	\$265,225	Ś	0 \$0	\$795,675



County	Co No D	iv Jo	ob Piece		ength Proj Work Desc	FFY	JP Description	Fed Source	Prj Sfy	Fed Amt	State Amt	Other Amt	Advanced Construction	Total Amt
CREEK	19	08	3269704	SH066	8.00 PAVEMENT REHABILITATION	2025	SH-66: FROM THE LINCOLN C/L, EXTEND EAST 8.0 MILES	STBG	PM	\$4,404,721	\$1,022,524	\$0		\$5,427,245
CREEK	19	08	3270104	SH117	0.18 RETAINING, VISUAL & SOUND	2025	SH-117: 3.5 MILES WEST OF US-75 IN SAPULPA	STBG	PM	\$1,920,000	\$480,000	\$0	\$0	\$2,400,000
CREEK	19	08	3511305	US075A	5.63 RIGHT OF WAY	2025	US-75A: FROM 5.17 MILES NORTH TO THE OKMULGEE CL, EXT. NORTH 6.30 MILES TOSH-33	NHPP	RW	\$245,283	\$66,038	\$0	\$0	\$311,321
CREEK TOTAL										\$7,100,454	\$1,833,787	\$	\$0	\$8,934,241
CUSTER	20	05	2414507	SH054B	5.00 WIDEN & RESURFACE	2025	SH-54: BEGIN 6.8 NORTH OF I-40 AND EXT NORTH 5.0 MI	STBG		\$6,731,120	\$1,682,780	\$0	\$0	\$8,413,900
CUSTER	20	05	3184204	IS040	GRADE,DRAIN,BRIDGE & SURFACE	2025	I-40: AT EXIT 65, I-40B WEST JCT IN CLINTON.	NHPP	PM	\$25,493,640	\$27,617,160	\$5,901,200	\$0	\$59,012,000
CUSTER	20	05	3497105	SH033	0.20 RIGHT OF WAY	2025	SH-33: AT UNNAMED CREEK LOCATED 1.4 M EAST OF SH-34. RW FOR (04).	STBG		\$80,000	\$20,000	\$0	\$0	\$100,000
CUSTER	20	05	3571205	SH033	7.19 RIGHT OF WAY	2025	SH-33: BEGIN ON THE EAST SIDE OF THOMAS AND EXT NE 7.2 MILES TO THE DEWEY C/L. RW FOR (04).	STBG	RW	\$174,400	\$43,600	\$0	\$0	\$218,000
CUSTER TOTAL										\$32,479,160	\$29,363,540	\$5,901,200	\$0	\$67,743,900
DELAWARE	21	08	2415004	US059	5.46 WIDEN & RESURFACE	2025	US-59: FROM 0.69 MI SOUTH OF SH-127 NORTH, NORTH 5.46 MILES	SSP	PM	\$20,600,000	\$8,240,000	\$0	\$0	\$28,840,000
DELAWARE	21	08	2415104	US059	2.75 GRADE, DRAIN & SURFACE	2025	US-59: FROM APPROX. 1.55 MILES NORTH OF SH-20, NORTH APPROX. 2.70 MILES	STBG	PM	\$10,300,000	\$4,120,000	\$0	\$0	\$14,420,000
DELAWARE	21	08	2791704	SH125	0.78 WIDEN & RESURFACE	2025		STBG		\$4,406,565	\$1,101,641	\$0	\$0	\$5,508,206
DELAWARE	21	08	3037305	US412A	11.35 RIGHT OF WAY	2025	US-412A: JCT. US-412A/US-412 EAST TO JCT US-412A/SH-10	STBG	RW	\$3,133,923	\$783,481	\$0	\$0	\$3,917,404
DELAWARE	21	08	3269904	SH010	1.35 GRADE, DRAIN & SURFACE	2025	SH-10: BEGINNING APPROX. 1.10 MI E OF THE US-59/SH-10 JCT., EXTEND EAST APPROX. 1.35 MI	STBG		\$4,500,000	\$1,300,000	\$0	\$0	\$5,800,000
DELAWARE TOTAL										\$42,940,488	\$15,545,122	\$0	\$0	\$58,485,610
DEWEY	22	05	3556805	SH051	5.00 RIGHT OF WAY	2025	SH-51: BEGIN 0.25 MILE EAST OF US-270 & EXT EAST 5.0 MILES. RW FOR (04)	STBG	RW	\$123,396	\$30,849	\$0	\$0	\$154,245
DEWEY	22	05	3571105	US183	6.00 RIGHT OF WAY	2025	US-183: BEGIN 7.75 MILES SOUTH OF US-270 AND EXT NORTH 7.75 MILES TO US-270 RW FOR (04)	NHPP	RW	\$174,400	\$43,600	\$0	\$0	\$218,000
DEWEY	22	05	3571305	SH033	1.53 RIGHT OF WAY	2025	SH-33: BEGIN AT THE CUSTER C/L AND EXTEND NE 4.2 MILES TO US-270. RW FOR (04).	STBG	RW	\$174,400	\$43,600	\$0	\$0	\$218,000
DEWEY TOTAL										\$472,196	\$118,049	\$0	\$0	\$590,245
ELLIS	23	06	3574505	US060	5.24 RIGHT OF WAY	2025	US-60: BEGIN 2.0 MI EAST OF THE TEXAS S/L, EXTEND EAST 5.24 MI (0.5 MI EAST OF JCT US-283) (ROW FOR 35745(04))	STBG	RW	\$400,000	\$100,000	\$0	\$0	\$500,000
ELLIS	23	06	3574605	US060	6.49 RIGHT OF WAY		US-60: BEGIN 0.5 MI EAST OF JCT US-283, EXTEND 6.5 MI EAST TO JCT OF US-283 (EAST OF ARNETT) (ROW FOR 35746(04)	STBG	RW	\$400,000	\$100,000	\$0	\$0	\$500,000
ELLIS TOTAL										\$800,000	\$200,000	\$0	\$0	\$1,000,000
GARFIELD	24	04	3268807	US060	3.00 UTILITIES	2025	US-412: FROM GARLAND IN ENID, EXTEND EAST 6.0 MILES TO THE US-64 JUNCTION (UT FOR 04)	NHPP	UT	\$360,500	\$154,500	\$0	\$0	\$515,000
GARFIELD TOTAL										\$360,500	\$154,500	\$0	\$0	\$515,000
GARVIN	25	03	3424605	SH076	0.35 RIGHT OF WAY	2025	SH-76: OVER UNNAMED CREEK, 4.8 MILES NORTH OF CARTER COUNTY LINE - RW FOR 34246(04)		RW	\$112,000	\$28,000	\$0	\$0	\$140,000
GARVIN	25	03	3502005	US177	4.00 RIGHT OF WAY	2025	US-177: FROM SH-19, NORTH 4.0 MILES TO MCCLAIN COUNTY LINE - RW FOR 35020(04)	STBG	RW	\$800,000				\$1,000,000
GARVIN TOTAL										\$912,000	\$228,000	\$0	\$0	\$1,140,000
GRADY	26	07	2442804		6.52 GRADE, DRAIN & BRIDGE	2025	US-81 REALIGNMENT: FROM QUAIL RD. N. 6.52 MIS TO US-62 INCLUDES BR. F, H & K AND RAMP GRADING (PHASE 1)		PM	\$0	\$0	\$82,322,078	3 \$0	\$82,322,078
GRADY	26	07	2442812		3.70 BRIDGE & APPROACHES		US-81 REALIGNMENT: NEW BRIDGES FROM I-44 N. 3.7 MIS TO IDAHO AVE. INCLUDES BR. J,M,O,P,Q & U (PHASE 2)	NHPP	PM	\$0	\$0	\$21,106,258	3 \$0	\$21,106,258
GRADY	26	07	3042608	SH019	0.89 GRADE, DRAIN & SURFACE	2025	SH-19: FROM 16.76 MIS. E. OF US-81, EXTEND E. 0.89 MIS. TO THE WASHITA RIVER BRIDGE	STBG	PM	\$2,240,000	\$560,000	\$0	\$0	\$2,800,000
GRADY	26	07	3426208	SH004	0.50 UTILITIES	2025		NHPP	UT	\$200,000	\$50,000	\$0	\$0	\$250,000
GRADY	26	07	3516105	SH004	5.22 RIGHT OF WAY	2025	SH-4: FROM H.E. BAILEY TPK., N. 5.26 MIS. TO SH-37	NHPP	RW	\$200,000				\$250,000
GRADY TOTAL										\$2,640,000	\$660,000	\$103,428,336	5 \$0	\$106,728,336
GRANT	27	04	3192204	SH132	0.10 BRIDGE & APPROACHES	2025	SH-132: OVER UNNAMED CREEK, 0.35 MILES NORTH OF US-64 JCT	STBG	PM	\$384,000				
GRANT TOTAL						_			_	\$384,000	\$896,000	\$0	\$0	\$1,280,000
0.0.0.0							US-283: BEGIN 0.2 MILE N OF THE SH-9 SOUTH JCT AND EXT N 5.8 MILES. UT FOR (04)	STBG						
GREER	28	05	3506306	US283	3.77 UTILITIES	2025	US-283: BEGIN 2.0 MILES N OF THE SH-9 NORTH JCT & EXT N 6.1 MILES TO THE SH-34 JCT. RW FOR		UT	\$206,000	\$51,500	\$0	\$0	\$257,500



County	Co No	Div J	ob Piece	HWY No	Length Miles	Proj Work Desc	FFY JP Description	Fed Source	Prj Sfx	Fed Amt	State Amt	Other Amt	Advanced Construction	Total Amt
GREER	28	05	3543006	US283	6.1		US-283: BEGIN 2.0 MILES N OF THE SH-9 NORTH JCT & EXT N 6.1 MILES TO THE SH-34 JCT. UT FOR 2025 (04)		UT	\$123,475	\$30,874	\$0		\$154,349
GREER	28	05	3556205	US283		BO RIGHT OF WAY	US-283: BEGIN AT THE SH-6 N JCT & EXT WEST 7.3 MILES. RW FOR (04) 2025	STBG	RW	\$124,000	\$31,000	\$0	\$0	\$155,000
GREER	28	05	3556206	US283	7.3		US-283: BEGIN AT THE SH-6 N JCT & EXT WEST 7.3 MILES.UT FOR (04) 2025	STBG	UT	\$123,496	\$30,874	\$0	\$0	\$154,370
GREER	28	05	3556305	SH009	6.2	20 RIGHT OF WAY	SH-9: BEGIN AT THE US-283 JCT & EXT EAST 6.2 MILES. RW FOR (04) 2025	STBG	RW	\$124,000	\$31,000	\$0	\$0	\$155,000
GREER	28	05	3556306	SH009	6.2		SH-9: BEGIN AT THE US-283 JCT & EXT EAST 6.2 MILES.UT FOR (04) 2025	STBG	UT	\$123,496	\$30,874	\$0	\$0	\$154,370
GREER TOTAL										\$948,467	\$237,122			
HARMON	29	05	3423606	US062	0.4	10 UTILITIES	US-62: AT THE EAST FORK OF SANDY CREEK LOCATED 0.9 M EAST OF SH-30. UT FOR 34236(04) 2025	NHPP	UT		\$10,000		\$0	\$50,000
HARMON	29	05	3556005	US062	7.1	LO RIGHT OF WAY	US-62: BEGIN 1.0 M EAST OF SH-30 & EXT EAST 7.1 MILES. RW FOR (04) 2025	NHPP	RW	\$124,000	\$31,000	\$0	\$0	\$155,000
HARMON	29	05	3556006	US062	7.1		US-62: BEGIN 1.0 M EAST OF SH-30 & EXT EAST 7.1 MILES.UT FOR (04) 2025	NHPP	UT	\$123,496	\$30,874	\$0	\$0	\$154,370
HARMON	29	5	3425506	US062	7.0		US-62: BEGIN 2.0 MILES WEST OF THE JACKSON C/L AND EXTEND EAST 7.0 MILES. UT FOR 34255(04)	NHPP	UT	\$200,000	\$50,000	\$0	\$0	\$250,000
HARMON TOTAL	_									\$487,496	\$121,874	\$0	\$0	\$609,370
HARPER	30	06	2094504	US183	4.0	GRADE,DRAIN,BRIDGE & SURFACE	US-183: BEGIN 4.6 MI NORTH OF HARPER/WOODWARD C/L, EXTEND NORTH 4.0 MI 2025	STBG	PM	\$15,842,631	\$3,960,658	\$0	\$0	\$19,803,289
HARPER	30	06	2697314		0.0	00 BRIDGE PAINTING	2025 DISTRICT 6 BRIDGE PAINT	SSP	PM	\$0	\$100,000	\$0	\$0	\$100,000
HARPER	30	06	2697412		0.0	00 JOINT SEAL/REPAIR	DISTRICT 6 BRIDGE JOINT	SSP	PM	\$0	\$100,000	\$0	\$0	\$100,000
HARPER	30	06	2697512		0.0	00 BRIDGE WATER PROOF SEAL	DISTRICT 6 BRIDGE SILANE (WATERPROOF SEAL)	SSP	PM	\$0	\$50,000	\$0	\$0	\$50,000
HARPER	30	06	2700518		0.0	00 SAFETY IMPROVEMENT	DISTRICT SIX SAFETY IMPROVEMENTS (SITES TO BE DETERMINED)	SSP	PM	\$0	\$250,000	\$0	\$0	\$250,000
HARPER	30	06	3103204	US183	3.9	WIDEN, RESURFACE & BRIDGE	US-183: BEGIN 12.9 MI NORTH OF THE WOODWARD C/L, EXTEND NORTH 4.5 MI TO ELM STREET 2025 IN BUFFALO	STBG	SS	\$5,500,000	\$5,000,000	\$0	\$0	\$10,500,000
HARPER TOTAL										\$21,342,631	\$9,460,658	\$0	\$0	\$30,803,289
JACKSON	33	05	3099704	SH019	0.3	BRIDGE & APPROACHES	SH-19: AT THE N. FORK OF THE RED RIVER LOCATED AT THE JACKSON/KIOWA COUNTY LINE.	STBG		\$9,404,901	\$2,351,225	\$0	\$0	\$11,756,127
JACKSON	33	05	3556505	SH006	8.0	00 RIGHT OF WAY	SH-6: BEGIN AT THE SH-34 JCT & EXT NE 8.0 MILES. RW FOR (04)	STBG	RW	\$127,200	\$31,800	\$0	\$0	\$159,000
JACKSON	33	05	3556506	SH006	8.0		SH-6: BEGIN AT THE SH-34 JCT & EXT NE 8.0 MILES.UT FOR (04)	STBG	UT	\$123,495	\$30,688	\$0	\$0	\$154,184
JACKSON	33	05	3556605	SH006	6.8	33 RIGHT OF WAY	SH-6: BEGIN 8.0 MILES NE OF SH-34 & EXT N 6.8 MILES. RW FOR (04)	STBG	RW	\$124,000	\$31,000	\$0	\$0	\$155,000
JACKSON	33	05	3556606	SH006	6.8	33 UTILITIES	SH-6: BEGIN 8.0 MILES NE OF SH-34 & EXT N 6.8 MILES.UT FOR (04) 2025	STBG	UT	\$123,495	\$30,874	\$0	\$0	\$154,369
JACKSON TOTAL										\$9,903,092	\$2,475,587	\$0	\$0	\$12,378,679
JEFFERSON	34	7	3426004	US070	0.5	50 BANK PROTECTION	US 70 OVER BEAVER CREEK 7.58 MIS. E. OF THE COTTON C/L 2025	SSP	PM	\$0	\$1,258,306	\$0	\$0	\$1,258,306
JEFFERSON TOTAL									_	\$0	\$1,258,306	\$0	\$0	\$1,258,306
JOHNSTON	34	03	3042807	SH007	1.2		SH 7: PROJECT BEING DESIGNED & LET BY DISTRICT 7 UNDER 30428(04) 2025	STBG		\$2,720,000	\$680,000	\$0	\$0	\$3,400,000
JOHNSTON	35	03	3617806	SH099	0.3	31 UTILITIES	US-377: AT THE JUNCTION OF SH-22 - UT FOR 36178(04)	STBG	UT	\$120,000	\$30,000	\$0	\$0	\$150,000
JOHNSTON TOTAL										\$2,840,000	\$710,000	\$0	\$0	\$3,550,000
КАҮ	36	04	2797905	US060	1.8	30 RIGHT OF WAY	2025 US-60: FROM WAVERLY ST. IN PONCA CITY, EXT E. 1.8 MILES TO THE US-177 JCT. (ROW FOR 04)	NHPP	RW	\$412,000	\$103,000	\$0	\$0	\$515,000
КАҮ	36	04	3064607	SH011	0.1		SH-11: OVER ABANDONED RAILROAD, 0.63 MILES EASTOF US-177 JCT (REMOVE AND FILL)	NHPP	UT	\$375,000	\$375,000	\$0	\$0	\$750,000
КАҮ	36	04	3340605	US060	6.5	50 RIGHT OF WAY	US-60: FROM GRANT CL, EXTEND EAST 6.5 MILES TO I-35 (ROW FOR JP 33406(04))	STBG	RW	\$800,000	\$200,000	\$0	\$0	\$1,000,000
KAY TOTAL										\$1,587,000	\$678,000	\$0	\$0	\$2,265,000
KINGFISHER	37	04	3100304	SH033	4.4	14 WIDEN & RESURFACE	2025 SH-33: FROM 0.56 MILES EAST OF US-81 JCT, EXTEND EAST 4.44 MILES	STBG		\$10,609,000	\$2,121,800	\$0	\$0	\$12,730,800
KINGFISHER	37	04	3100307	SH033	4.9	WIDEN & RESURFACE	SH-33: FROM 5.00 MILES EAST OF US-81 JCT, EXTEND EAST 4.97 MILES.	STBG		\$5,092,320	\$1,273,080			\$6,365,400
KINGFISHER TOTAL										\$15,701,320	\$3,394,880	\$0	\$0	\$19,096,200



matrix matrix matrix <th>County</th> <th>Co No</th> <th>Div J</th> <th>ob Piece</th> <th></th> <th>ength Ailes</th> <th>FFY</th> <th>JP Description</th> <th></th> <th>Prj Sfx F</th> <th>ed Amt</th> <th>State Amt</th> <th>Other Amt</th> <th>Advanced . Construction</th> <th>Total Amt</th>	County	Co No	Div J	ob Piece		ength Ailes	FFY	JP Description		Prj Sfx F	ed Amt	State Amt	Other Amt	Advanced . Construction	Total Amt
Vertical Vertical <t< td=""><td>KIOWA</td><td>38</td><td>05</td><td>1606351</td><td>US183</td><td>2.76 RIGHT OF WAY</td><td>2025</td><td>US 183: BEGIN 0.2 MILE NORTH OF SH-9 NORTH JCT, EXT NORTH 5.6 MI TO SH-55RW FOR (31)</td><td>NHPP</td><td>RW</td><td>\$174,688</td><td>\$43,672</td><td>\$0</td><td></td><td>\$218,360</td></t<>	KIOWA	38	05	1606351	US183	2.76 RIGHT OF WAY	2025	US 183: BEGIN 0.2 MILE NORTH OF SH-9 NORTH JCT, EXT NORTH 5.6 MI TO SH-55RW FOR (31)	NHPP	RW	\$174,688	\$43,672	\$0		\$218,360
Name	KIOWA	38	05	1606352	US183		2025	US 183: BEGIN 0.2 MILE NORTH OF SH-9 NORTH JCT, EXT NORTH 5.6 MI TO SH-55UT FOR (31)	NHPP	UT	\$424,000	\$106,000	\$0	\$0	\$530,000
No.	KIOWA	38	05	3556105	SH009	5.48 RIGHT OF WAY	2025	SH-9: BEGIN AT THE SH-44 WEST JCT & EXT EAST 7.8 MILES. RW FOR (04)	STBG	RW	\$124,000	\$31,000	\$0	\$0	\$155,000
nmm	KIOWA	38	05	3556106	SH009		2025	SH-9: BEGIN AT THE SH-44 WEST JCT & EXT EAST 7.8 MILES.UT FOR (04)	STBG	UT	\$123.495	\$30.874	ŚC	ŚO	\$154.369
MA A A B	KIOWA						2025	SH-44: BEGIN 0.15 MI SW OF SH-44A/SH-44 JCT EXT NE APPROX 2.15 MIRW FOR (04)	STBG					· · · ·	
Norm	KIOWA						2025	SH-44: BEGIN 0.15 MI SW OF SH-44A/SH-44 JCT EXT NE APPROX 2.15 MIUT FOR (04)	STBG					· · ·	
var	KIOWA							SH-9B: OVER AN UNNAMED CREEK, 1.5 MILES NORTH AND EAST OF SH-9 INHOBART. RW FOR (04).	STBG					· · · · ·	
unit	KIOWA							SH-9B: OVER AN UNNAMED CREEK, 1.5 MILES NORTH AND EAST OF SH-9 INHOBART. UT FOR (04).	STBG						
image image <t< td=""><td></td><td></td><td></td><td></td><td></td><td></td><td></td><td>SH-54: OVER EAST OTTER CREEK LOCATED 8.9 MILES NORTH OF US-62. UT FOR 34237(04)</td><td>STBG</td><td></td><td></td><td></td><td></td><td></td><td></td></t<>								SH-54: OVER EAST OTTER CREEK LOCATED 8.9 MILES NORTH OF US-62. UT FOR 34237(04)	STBG						
LATMAR Sta Variable Variable Latter to the state of the s		38	5	3423706	SH054	0.40	2025			UT					
International International<		20	02	2002207	116270	2 50 WIDEN & RESURFACE	2025	US-270: FROM PITTSBURG C/L EXTEND EAST APPROXIMATELY 2.5 MILES	STBG						
		39	02	2092207	US270		2025	US-270: FROM 4.5 MI FAST OF PITTSBURG C/L. EXTEND FAST APPROX 6.38 MI RW FOR 31856(04)	STBG	PM	\$5,724,770	\$1,431,193	\$0	\$0	\$7,155,963
LEPLORE 40 62 171272 9309 5.00 0.000 9300 <		39	02	3185605	US270	6.38 RIGHT OF WAY	2025		5150	RW					
	LATIMER TOTAL		_						NHDD		\$6,204,080	\$1,451,883	\$0	\$0	\$7,655,963
Let No. Let No. Vol. Sec No.	LEFLORE	40	02	1712728	US059	5.90 GRADE, DRAIN & SURFACE	2025			FP	\$30,624,653	\$7,656,163	\$0	\$0	\$38,280,816
Line control Line contro Line control Line control<	LEFLORE	40	02	2969704	SH112	1.60 BRIDGE & APPROACHES	2025				\$1,673,396	\$12,005,849	\$0	\$0	\$13,679,245
$ \begin{array}{ c c c c c c c c c c c c c c c c c c c$	LEFLORE	40	2	3106204	US271	0.10 BRIDGE & APPROACHES	2025				\$0	\$3,000,934	\$0	\$0	\$3,000,934
LNCLAN A1 B3 S3 21705 S1000 B0.00 B0.00 B0.00 B0.00 B0.000 B0.0000 B0.0000<	LEFLORE	40	2	2790704	US271	0.10 BRIDGE & APPROACHES	2025		SSP	SS	\$0	\$8,915,891	\$0	\$0	\$8,915,891
URCOLN 4 9 90 90 90 90	LEFLORE TOTAL										\$32,298,049	\$31,578,838	\$0	\$0	\$63,876,887
LOGAN 42 64 304400 1503 2.15 United 2025 Filter ROM NM 156, DETEN HOW FILTO NORTH TO MM 158, 9 (UT FOR OH) NHP U 51,648,00 541,200 551,200	LINCOLN	41	03	3521705	SH066	0.20 RIGHT OF WAY	2025	SH-66: OVER SLWC RAILROAD, 0.9 MILES EAST OF SH-18 - RW FOR 35217(04)	STBG		\$40,000	\$10,000	\$0	\$0	\$50,000
LloGAN 42 64 304460 1503 2.15 Units 2025 Company and and an antipapy and antipapy antipap	LINCOLN TOTAL										\$40,000	\$10,000	\$0	\$0	\$50,000
LIDGAN 42 04 343005 SH051 2.87 Merry 202 Merry 2025 Merry Merry 2025 Merry Merry Merry St152,87 St122,87 St122,87	LOGAN	42	04	3044606	IS035	2.15 UTILITIES	2025	I-35: BEGINNING AT MM 156, EXTEND NORTH TO MM 158.19 (UT FOR 04)	NHPP	UT	\$1,648,000	\$412,000	\$0	\$0	\$2,060,000
LOGAN 4 2 0 3623805 SH105 7.90 ^{MIRHIDE} MAY 2025 LINE RW FOR (QI) Cold RW S412,000 S412,000 S103,000 S0 S00 S515,000 LOGAN TOTAL V V S413,000 S580,500 S50 S00 S50 S50 S50 S50 S52,733,300 S56,000,000	LOGAN	42	04	3430905	SH051	2.87 RIGHT OF WAY	2025	SH-51: FROM 8 MILES EAST OF SH-74 N3120, EXTEND EAST TO US-77 (RW FOR 04)	STBG	RW	\$152,852	\$65,508	\$0	\$0	\$218,360
LOGAN TOTAL Stand	LOGAN	42	04	3629805	SH105	7.90 RIGHT OF WAY	2025		STBG	RW	\$412,000	\$103,000	\$0	\$0	\$515,000
MACOR 47 08 310304 0.508 0.519 Mote, MEXAMAGE & BNORD 2025 Section AT US-220 is Sectin AT US-220 is Sectin AT US-220 is Sectin AT US-220 is Sectin AT US	LOGAN TOTAL										\$2,212,852	\$580,508	\$0	\$0	\$2,793,360
MADOR 47 06 3428405 US060 3.82 MIND WAY 2025 (W FOR 34284(04)) PW FW RW 540,000 510,000 500,000 51,500,000 500,000 500,000 51,500,000 500,000 500,000 51,500,000 500,000 500,000 51,500,000 500,000 500,000 51,500,000 500,000 51,500,000 51,500,000 51,500,000 51,500,000 51,500,000	MAJOR	47	06	3105904	US060	6.19 WIDEN, RESURFACE & BRIDGE	2025	US-60: BEGIN 6.2 MI WEST OF THE GARFIELD C/L, EXTEND EAST 6.2 MI	NHPP	FP	\$18,000,000	\$6,000,000	\$0	\$0	\$24,000,000
MAJOR 47 66 350830 100 <t< td=""><td>MAJOR</td><td>47</td><td>06</td><td>3428405</td><td>US060</td><td>3.82 RIGHT OF WAY</td><td>2025</td><td>US-60: BEGIN AT US-270 IN SEILING, EXTEND NORTH APPROX 4.5 MI TO JCT US-281 IN CHESTER (RW FOR 34284(04))</td><td>STBG</td><td>RW</td><td>\$400,000</td><td>\$100,000</td><td>\$0</td><td>\$0</td><td>\$500,000</td></t<>	MAJOR	47	06	3428405	US060	3.82 RIGHT OF WAY	2025	US-60: BEGIN AT US-270 IN SEILING, EXTEND NORTH APPROX 4.5 MI TO JCT US-281 IN CHESTER (RW FOR 34284(04))	STBG	RW	\$400,000	\$100,000	\$0	\$0	\$500,000
MARCE TOTALStart Start	MAJOR	47	06	3508305	US060	1.00 RIGHT OF WAY		US-60: BEGIN APPROX 0.5 MILES WEST OF JCT SH-58, EXTEND EAST APPROX 1.0 MI (RW FOR	NHPP	RW	\$80,000	\$20,000	\$0	\$0	\$100,000
MARSHALL 48 02 2441005 SH199 5.00 RefH of WAY 2025 24410(04) Cold RW S1,200,000 S300,000 S300,000 S0 S00 <	MAJOR TOTAL										\$18,480,000	\$6,120,000	\$0	\$0	\$24,600,000
MARCHALL 48 02 2441105 SH19 4.97 Nor of WAY 2025 24411(04) Color RW S1,200,000 S300,000 S300,000 S00 S00,000 S00,000 <th< td=""><td>MARSHALL</td><td>48</td><td>02</td><td>2441005</td><td>SH199</td><td>5.00 RIGHT OF WAY</td><td>2025</td><td></td><td>SSP</td><td>RW</td><td>\$1,200,000</td><td>\$300,000</td><td>\$0</td><td>\$0</td><td>\$1,500,000</td></th<>	MARSHALL	48	02	2441005	SH199	5.00 RIGHT OF WAY	2025		SSP	RW	\$1,200,000	\$300,000	\$0	\$0	\$1,500,000
MARSHALL TOTAL Second Marshall Second Marshall <ths< td=""><td>MARSHALL</td><td>48</td><td>02</td><td>2441105</td><td>SH199</td><td>4.97 RIGHT OF WAY</td><td>2025</td><td>SH-199: FROM APPROX. 6.6 MI EAST OF JCT SH-99, EXTEND EAST APPROX. 5.3 MI RW FOR 24411(04)</td><td>SSP</td><td>RW</td><td>\$1,200,000</td><td>\$300,000</td><td>\$0</td><td>\$0</td><td>\$1,500,000</td></ths<>	MARSHALL	48	02	2441105	SH199	4.97 RIGHT OF WAY	2025	SH-199: FROM APPROX. 6.6 MI EAST OF JCT SH-99, EXTEND EAST APPROX. 5.3 MI RW FOR 24411(04)	SSP	RW	\$1,200,000	\$300,000	\$0	\$0	\$1,500,000
MARES 49 08 303704 SH02 6.50 GRADE, DRAIN & SUPACE 2025 Control Contrectica Contecontrol Contecontrol Control Contecontrol Contrectence	MARSHALL TOTAL										\$2,400,000	\$600,000	\$0	\$0	\$3,000,000
MAYES 49 08 3109104 US069 6.70 SURFACE 2025 Company FP \$3,753,200 \$15,013,280 \$0 \$0 \$18,766,600 MAYES 49 08 3382104 \$14,128 \$5,33 PAVEMENT REHABILITATION 2025 \$14,128: FROM \$1-69,ATO US-412 \$TBG \$53,090,000 \$512,360,000 \$512,360,000 \$612,360,000 \$512,360,000 <th< td=""><td>MAYES</td><td>49</td><td>08</td><td>3037004</td><td>SH082</td><td>6.50 GRADE, DRAIN & SURFACE</td><td>2025</td><td>SH-82: CHEROKEE C/L NORTH APPROX. 6.5 MILES</td><td>SSP</td><td>PM</td><td>\$2,678,000</td><td>\$10,712,000</td><td>\$0</td><td>\$0</td><td>\$13,390,000</td></th<>	MAYES	49	08	3037004	SH082	6.50 GRADE, DRAIN & SURFACE	2025	SH-82: CHEROKEE C/L NORTH APPROX. 6.5 MILES	SSP	PM	\$2,678,000	\$10,712,000	\$0	\$0	\$13,390,000
MAYES 4 0 3382104 SH412 S.3 PAVEMENT REHABILITATION 202 SH412B: FROM SH-69A TO US-412 STBG 1 53,090,00 \$12,360,00	MAYES	49	08	3109104	US069		2025	US-69: BEGIN AT MAYES/WAGONER CL AND EXTEND NORTH APPROX 6.7 MI SB	SSP	FP	\$3,753,320	\$15,013,280	\$0	\$0	\$18,766,600
MAYES 49 08 3382305 SH082 1.98 Right of way 2025 SH82: FROM 2.82 MILES NORTH OF SH-20 EXTENDING NORTH TO SH-28 AND SH-28 STBG RW \$231,276 \$575,819 \$60 \$60 \$289,095 MAYES Image: Show 2 might of way US-69: BEGIN AT THE MAYES C/L EXTEND NORTH 3.5 MILES NHP Image: Show 2 might of way Image: Show 2 might of way	MAYES		08	3382104	SH412B		2025	SH-412B: FROM SH-69A TO US-412	STBG		\$3,090,000	\$12,360,000	\$0	\$0	\$15,450,000
US-69: BEGIN AT THE MAYES C/L EXTEND NORTH 3.5 MILES NHPP 6 6 6 6 6 6 6 6 6 6 6 6 6 6 6 6 6 6		49	00												
					SH082		2025	SH-82: FROM 2.82 MILES NORTH OF SH-20 EXTENDING NORTH TO SH-28 AND SH-28	STBG	RW	\$231,276	\$57,819	\$0	\$0	\$289,095



County	Co No)iv J	ob Piece		ength Ailes	FFY JP Description		Prj Sfx	Fed Amt	State Amt	Other Amt	Advanced Construction	Total Amt
MAYES	49	08	3505004	SH412B	0.10 INTERCHANGE	SH-412B: AT US-412 JUNCTION 2025	STBG	PM	\$22,660,000	\$8,240,000	\$0	\$0	\$30,900,000
MAYES	49	08	3535304	SH412B	0.50 INTERSECT MODIF	SH-412B: AT PATROL RD 2025	SSP	PM	\$0	\$4,243,600	\$0	\$0	\$4,243,600
MAYES	49	08	3550705	SH020	0.11 RIGHT OF WAY	SH-20: AT CARBIDE RD 3.5 MILES EAST OF PRYOR 2025	STBG	RW	\$87,344	\$21,836	\$0	\$0	\$109,180
MAYES	49	08	3550804	SH020	3.30 SAFETY IMPROVEMENT	SH-20: FROM THE ROGERS C/L EAST 3.3 MILES 2025	STBG	PM	\$873,440	\$218,360	\$0	\$0	\$1,091,800
MAYES TOTAL									\$33,933,380	\$51,006,895	\$0	\$0	\$84,940,275
MCCLAIN	44	03	2957106	SH074	0.30 RIGHT OF WAY	2025	STBG	RW	\$2,000,000	\$500,000	\$0	\$0	\$2,500,000
MCCLAIN	44	03	2967104	SH076	3.00 GRADE, DRAIN & SURFACE	2025 SH-76: FROM SH-130, NORTH 3.0 MI TO SH-37	STBG	PM	\$10,500,000	\$6,000,000	\$0	\$0	\$16,500,000
MCCLAIN	44	03	3280204	IS035	1.00 INTERCHANGE	I-35: INTERCHANGE AT SH-74 (GRANT STREET), IN PURCELL 2025	NHPP	SS	\$18,000,000	\$18,000,000	\$0	\$0	\$36,000,000
MCCLAIN	44	03	3558904	IS035	GRADE,DRAIN,BRIDGE & 4.15 SURFACE	I-35: FROM 1.0 MILE SOUTH OF LADD ROAD, NORTH 4.2 MILES TO SH-74 2025	NHPP	PM	\$14,200,000	\$32,300,000	\$0	\$0	\$46,500,000
MCCLAIN TOTAL									\$44,700,000	\$56,800,000	\$0	\$0	\$101,500,000
MCCURTAIN	45	02	1742723	US070	0.59 UTILITIES	US-70: FROM 15.11 MI EAST OF BROKEN BOW EAST 0.59 MI UT FOR 17427(21) 2025	NHPP	UT	\$296,800	\$74,200	\$0	\$0	\$371,000
MCCURTAIN	45	02	2440504	SH037	6.60 WIDEN, RESURFACE & BRIDGE	SH-37: FROM APPROX 0.9 MI NORTH OF TEXAS S/L, NORTH & EAST APPROX 6.6 MI 2025	STBG		\$19,570,000	\$1,030,000	\$0	\$0	\$20,600,000
MCCURTAIN	45	02	2440506	SH037	6.60 UTILITIES	SH-37: FROM APPROX 0.9 MI NORTH OF TEXAS S/L, NORTH & EAST APPROX 6.6 MI UT FOR 2025 24405(04)	STBG	UT	\$424,000	\$106,000	\$0	\$0	\$530,000
MCCURTAIN	45	02	2440606	SH037	5.00 UTILITIES	SH-37: FROM APPROX 7.5 MI NORTH & EAST OF TEXAS S/L, EAST APPROX 5.0 MI UT FOR 24406(04) 2025	STBG	UT	\$424,000	\$106,000	\$0	\$0	\$530,000
MCCURTAIN	45	02	3433308	US259	2.43 GRADE, DRAIN & SURFACE	2025 US-259: FROM APPROX 0.12 MI SOUTH OF US-259A SOUTH JCT OF US-259, EXTEND NORTH APPROX 2.28 MI	NHPP	PM	\$10,000,000	\$10,000,000	\$0	\$0	\$20,000,000
MCCURTAIN TOTAL									\$30,714,800	\$11,316,200	\$0	\$0	\$42,031,000
MCINTOSH	46	01	3124704	US069B	0.91 PAVEMENT REHABILITATION	US-69B: FROM APPROX 0.2 MI. N. OF SH-9/US-69B IN EUFAULA SOUTH 0.9 MI. 2025	STBG	PM	\$1,804,000	\$451,000	\$0		\$2,255,000
MCINTOSH	46	01	3379306	SH009	0.70 UTILITIES	SH-9: OVER UNNAMED CRK & WALLACE CRK 6.0 & 6.2 MI E OF JCT SH-52 2025	STBG	UT	\$400,000	\$100,000	\$0	\$0	\$500,000
MCINTOSH TOTAL									\$2,204,000	\$551,000	\$0	\$0	\$2,755,000
MURRAY	50	07	3042804	SH007	GRADE,DRAIN,BRIDGE & 5.26 SURFACE	SH-7: FROM 9.97 MILES E. OF I-35 E. 5.31 MILES TO SH-1 IN JOHNSTON CO. (DIST. 3 2025 PARTICIPATION JP 30428(07))	STBG		\$2,962,400	\$11,849,600	\$0	\$0	\$14,812,000
MURRAY TOTAL		_							\$2,962,400	\$11,849,600	\$0	\$0	\$14,812,000
MUSKOGEE	51	01	2710804	US069	GRADE, DRAIN, BRIDGE & 2.50 SURFACE	US-69: BEGIN 0.48 MI N OF US-64 E (PEAK BLVD) & EXT N 2.5 MILES 2025	NHPP	FP	\$16,509,434	\$16,509,434	\$0	\$0	\$33,018,868
MUSKOGEE	51	01	3282304	US062	GRADE,DRAIN,BRIDGE & 0.43 SURFACE	US-62/SH16/US-64/SH-72 INTERSECTION(BRIDGE OVER SH-72) 2025	STBG	PM	\$6,130,730	\$1,532,683	\$0	\$0	\$7,663,413
MUSKOGEE	51	01	3433405	15040	0.35 RIGHT OF WAY	I-40: OVER ARKANSAS RIVER, BEGIN MP 290, E 1.0 MIRW FOR 34334(04) 2025	NHPP	RW	\$240,000	\$60,000	\$0	\$0	\$300,000
MUSKOGEE	51	01	3434905	US062	7.86 RIGHT OF WAY	US-62: FROM 0.26 MI N OF CLOUD CREEK, N 7.86 MI TO US-62/US-64/SH-16 JCT.RW FOR 34349(04) 2025	STBG	RW	\$1,600,000	\$400,000	\$0	\$0	\$2,000,000
MUSKOGEE	51	01	3434906	US062	7.86 UTILITIES	US-62: FROM 0.26 MI N OF CLOUD CREEK, N 7.86 MI TO US-62/US-64/SH-16 JCT.UT FOR 34349(04) 2025	STBG	UT	\$800,000	\$200,000	\$0		\$1,000,000
MUSKOGEE	51	01	3525704		0.00 SAFETY IMPROVEMENT		SSP	PM	\$0	\$3,200,000	\$0	· · · ·	\$3,200,000
MUSKOGEE	51	1	3346804		0.00 BRIDGE WATER PROOF SEAL	DISTRICT WIDE BRIDGE SILANE	STBG	PM	\$0	\$500,000	\$0		\$500,000
MUSKOGEE TOTAL									\$25,280,164	\$22,402,117	\$0	\$0	\$47,682,281
NOBLE	52	04	2423711		0.00 JOINT SEAL/REPAIR	DISTRICT 4 - JOINT SEAL/REPAIR 2025	STBG	PM	\$412,000	\$103,000	\$0		
NOBLE		04	2423808		0.00 BRIDGE WATER PROOF SEAL	DISTRICT 4 - BRIDGE WATERPROOF SEAL 2025	STBG	PM	\$150,943	\$37,736	\$0		\$188,679
	52	04	2423908		0.00 BRIDGE PAINTING		STBG	PM	\$754,717	\$188,679	\$0	· · · ·	\$943,396
NOBLE	52						STBG	PM	\$755,963	\$188,991	\$0	· · · ·	\$944,954
NOBLE		04	3102307		BRIDGE REHABILITATION						γu		+= 1,551
	52	04	3102307		BRIDGE WATER PROOF SEAL	DISTRICT 4: DISTRICT WIDE SILANE	STBG	PM			ŚO	· · · · ·	\$1,236,000
NOBLE	52 52	04	3515507		BRIDGE WATER PROOF SEAL	2025 DISTRICT 4: DISTRICT WIDE SILANE DISTRICT WIDE: PAVEMENT MARKING (STRIPE)	STBG STBG	PM	\$927,000	\$309,000	\$0	\$0	\$1,236,000 \$2,650,000
NOBLE	52	04				2025 DISTRICT 4: DISTRICT WIDE SILANE		PM PM			\$0 \$0 \$0	\$0 \$0	\$2,650



County	Co No	Div J	ob Piece	HWY No	Length Miles	Proj Work Desc	FFY	JP Description	Fed Source	Prj Sfx	Fed Amt	State Amt	Other Amt	Advanced Construction	Total Amt
NOWATA	53	08	3381905	US169	1.89	RIGHT OF WAY	2025	US-169: FROM 1.9 MI S OF US-60, N TO US-60	NHPP		\$323,787	\$80,947	\$0	\$0	\$404,733
NOWATA TOTAL											\$323,787	\$80,947	\$0	\$0	\$404,733
OKLAHOMA	55	04	0903206	IS035	0.50	INTERCHANGE	2025	I-35: OVER THE I-240 JCT. (PHASE II) RECONST INTERCHG.	NHPP		\$8,678,586	\$34,714,345	\$0	\$0	\$43,392,931
OKLAHOMA	55	04	0903207	IS035	0.50	INTERCHANGE	2025	I-35 @ THE I-240 JCT (PHASE III) RECONST INTERCHG. SMC 90/10	NHPP		\$7,107,824	\$28,431,296	\$0	\$0	\$35,539,120
OKLAHOMA	55	04	2914307	IS040	0.10	RIGHT OF WAY	2025	I-40: SCOTT STREET OVER EB & WB I-40 1.1 MIS. E. OF I-35 (ROW FOR 04)	NHPP		\$873,440	\$218,360	\$0	\$0	\$1,091,800
OKLAHOMA	55	04	2984304	IS035	0.05	INTERCHANGE	2025	I-35:OVER WATERLOO ROAD AT THE LOGAN C/L	NHPP	PM	\$29,785,952	\$12,765,408	\$0	\$0	\$42,551,360
OKLAHOMA	55	04	2984605	IS040	0.10	RIGHT OF WAY	2025	I-40: EB & WB OVER SUNNYLANE 1.9 MIS. E. OF I-35 (RW FOR 04)	NHPP	RW	\$412,000	\$103,000	\$0	\$0	\$515,000
OKLAHOMA	55	04	2985204	IS040	1.00	GRADE, DRAIN, BRIDGE & SURFACE	2025	I-40: EB & WB BRIDGES OVER PORTLAND AVE. 5.0 MIS. E. OF THE CANADIAN C/L	NHPP	FP	\$14,228,900	\$6,098,100	\$0	\$0	\$20,327,000
OKLAHOMA	55	04	3063707	IS044	0.10) RIGHT OF WAY	2025	I-44: OVER THE UPRR, 0.7 MILES NORTH OF I-40 (ROW FOR 04)	NHPP	RW	\$400,000	\$100,000	\$0	\$0	\$500,000
OKLAHOMA	55	04	3063708	IS044			2025	I-44: OVER THE UPRR, 0.7 MILES NORTH OF I-40 (UT FOR 04)	NHPP	UT	\$400,000	\$100,000	\$0	\$0	\$500,000
OKLAHOMA	55	04	3242508	IS035	3.34	GRADE, DRAIN, BRIDGE & SURFACE	2025	I-35: FRONTAGE ROAD MODIFICATIONS FROM MEMORIAL RD, EXT N. 3 MILESTO SH-66 (ROADWAY PORTION)	NHPP	FP	\$39,457,802	\$2,864,451	\$7,000,000	\$0	\$49,322,253
OKLAHOMA	55	04	3335405	IS044	0.50	RIGHT OF WAY	2025	I-44/SH-74/SH-66 INTERCHANGE, OPERATIONAL IMPROVEMENTS(ROW FOR JP 33354(04))	NHPP	RW	\$874,182	\$218,545	\$0	\$0	\$1,092,727
OKLAHOMA	55	04	3377405	IS035	5.28	RIGHT OF WAY	2025	I-35: FROM SH-66, EXTEND NORTH 5.28 MILES TO THE LOGAN COUNTY LINE(ROW FOR (04))	NHPP	RW	\$424,360	\$106,090	\$0	\$0	\$530,450
OKLAHOMA	55	04	3386306	IS036	1.00		2025	US-62: FROM 11.0 MILES EAST OF I-35, EXTEND EAST 1 MILE (UT FOR 33863(04))	STBG	UT	\$218,360	\$54,590	\$0	\$0	\$272,950
OKLAHOMA	55	04	3519305	IS040	0.20	RIGHT OF WAY	2025	I-40: EB & WB OVER SE 29TH IN MWC (ROW FOR 04)	NHPP	RW	. ,	\$53,000	\$0	\$0	\$265,000
OKLAHOMA TOTAL	_	_							11100		\$103,073,406	\$85,827,185	\$7,000,000	\$0	\$195,900,591
OKMULGEE	56	01	3057104	US075	0.70	INTERCHANGE	2025	US-75: US-75 AT PRESTON RD. INTERSECTION, 7.00 MILES NORTH OF US-62EAST JCT.	NHPP	PM	\$1,900,000	\$7,600,000	\$0	\$0	\$9,500,000
OKMULGEE	56	01	3434306	US075	1.02	UTILITIES	2025	US-75: FROM US-62 N 1.02 MI TO SH-56 JCT.UT FOR 34343(04)	NHPP	UT	\$1,280,000	\$320,000	\$0	\$0	\$1,600,000
OKMULGEE TOTAL											\$3,180,000	\$7,920,000	\$0	\$0	\$11,100,000
OSAGE	57	08	2704005	SH018	3.20	RIGHT OF WAY	2023	SH18: FROM 5.68 MILES NORTH OF PAWNEE C/L, NORTH APRROX. 3.2 MILES	STBG	PM	\$0	\$2,308,949	\$0	\$0	\$2,308,949
OSAGE	57	08	3107504	SH018	0.20	BRIDGE & APPROACHES	2025	SH-18: OVER SALT CREEK LOCATED 5.3 MI N PAWNEE CL	STBG	PM	\$926,037	\$4,153,972	\$0	\$0	\$5,080,009
OSAGE TOTAL											\$926,037	\$6,462,921	\$0	\$0	\$7,388,959
OTTAWA	58	08	2794404	SH069A	1.30	GRADE,DRAIN,BRIDGE & SURFACE	2025	SH-69A: FROM APPROX. 1.65 MILES NORTH OF SH-10, NORTH 1.3 MILES	STBG	PM	\$898,158	\$3,592,632	\$0	\$0	\$4,490,790
OTTAWA	58	08	2961005	US060	0.10	RIGHT OF WAY	2025	US-60: OVER SPRING AND NEOSHO RIVER, 11.1 MI EAST OF US-69	STBG	RW	\$103,861	\$25,966	\$0	\$0	\$129,827
OTTAWA	58	08	3381605	SH069A		RIGHT OF WAY		US-60: FROM 2.6 MILES NORTH OF THE DELAWARE CO LN EXTENDING NORTH TO US-59; US-59 FROM US-60 W EXT NORTH 0.17 MI SH-137: FROM US-60 TO SH-10	STBG STBG	RW	\$462,552	\$115,638	\$0	\$0	\$578,191
OTTAWA	58	08	3503005	SH137	6.31	RIGHT OF WAY	2025			RW	\$270,000	\$60,000	\$0	\$0	\$330,000
OTTAWA	58	08	3548504	SH069A	1.66	RESURFACE	2025	SH-69A: E066 NORTH 1.66 MILES TO US-69	STBG	PM	\$568,218	\$142,055	\$0	\$0	\$710,273
OTTAWA	58	08	3549204	SH069A	1.05	WIDEN & RESURFACE	2025	SH-69A: FROM 0.60 MILES NORTH OF JCT. SH-69A/SH-10 1.65 MILES	STBG	PM	\$6,108,893	\$1,527,223	\$0	\$0	\$7,636,117
OTTAWA	58	08	3578904	SH069A	0.56	WIDEN & RESURFACE	2025	SH-69A: BEGIN 2.9 MILES NORTH OF SH-10 EXTEND NORTH .60 MILES TO E 066 RD	STBG	PM		\$608,957	\$0	\$0	\$3,044,783
OTTAWA TOTAL					_				STRC		\$10,847,509	\$6,072,470	\$0	\$0	\$16,919,979
PAWNEE	59	08	2031404	US064	2.01	GRADE, DRAIN & SURFACE	2025	US-64: FROM JCT SH-18 NORTH, EXTEND SOUTH TO SH-18 SOUTH	STBG	PM	\$2,802,478	\$700,619	\$0	\$0	\$3,503,097
PAWNEE	59	08	2432207	US064		GRADE, DRAIN & SURFACE	2025	US-64: FROM JCT. SH-18 EAST 4.2 MILES	STBG	PM	\$9,810,218	\$1,706,939	\$0	\$0	\$11,517,157
PAWNEE	59	08	3382507	SH018	6.31	RIGHT OF WAY	2025	SH-18: FROM THE CIMARRON TURNPIKE TO US-64	STBG	RW	\$254,616	\$63,654	\$0	\$0	\$318,270
PAWNEE TOTAL	_										\$12,867,312	\$2,471,213	\$0	\$0	\$15,338,524
PAYNE	60	04	2033113	SH033	1.00	GRADE, DRAIN & SURFACE		SH-33: FROM 2.62 MILES WEST OF PAYNE CL, EXTEND EAST 3.62 MILES INTO PAYNE COUNTY AT THE PAVEMENT CHANGE. SURFACING FOR 20331(10)	STBG	PM	\$5,300,000	\$5,300,000	\$0	\$0	\$10,600,000



County	Co No	Div J	ob Piece		ength liles	Proj Work Desc	FFY	JP Description	Fed Source	Prj Sfx	Fed Amt	State Amt	Other Amt	Advanced Construction	Total Amt
PAYNE	60	04	2033114	SH033	6.90	GRADE, DRAIN & SURFACE	2025	SH-33: FROM 1.0 MILE EAST OF LOGAN CL, EXTEND EAST 6.9 MILE TO THE FIVE LANE SECTION. SURFACING FOR JP 20331(11)	STBG	PM	\$14,310,000	\$14,310,000	\$0		\$28,620,000
PAYNE	60	04	3101206	SH051	2.00	RIGHT OF WAY	2025	SH-51: FROM WESTERN ROAD, EXTEND EAST 2.0 MILES TO JCT OF US-177 (ROW FOR 04)	NHPP	RW	\$800,000	\$200,000	\$0	\$0	\$1,000,000
PAYNE	60	04	3101207	SH051	2.00	UTILITIES	2025	SH-51: FROM WESTERN ROAD, EXTEND EAST 2.0 MILES TO JCT OF US-177 (UT FOR 04)	NHPP	UT	\$800,000	\$200,000	\$0	\$0	\$1,000,000
PAYNE	60	04	3336506	SH018	2.00	UTILITIES	2025	SH-18: FROM SH-33, EXTEND NORTH 2 MILES TO E690 (UT FOR 04)	STBG	UT	\$400,000	\$100,000	\$0	\$0	\$500,000
PAYNE TOTAL											\$21,610,000	\$20,110,000	\$0	\$0	\$41,720,000
PITTSBURG	61	02	2894806	US069	2.10	UTILITIES	2025	US-69: BEGIN APPROX 2.5 MILES SOUTH INDIAN NATION TURNPIKE AND EXTEND NORTH APPROX 2.1 MILES UT FOR 28948(04)	NHPP	UT	\$625,709	\$156,427	\$0	\$0	\$782,136
PITTSBURG	61	02	3185904	US270	0.01	BRIDGE REHABILITATION	2025	US-270: OVER UPRR RAILROAD IN MCALESTER	STBG		\$2,400,000	\$600,000	\$0	\$0	\$3,000,000
PITTSBURG TOTAL											\$3,025,709	\$756,427	\$0	\$0	\$3,782,136
PONTOTOC	62	3	2328516		0.00	JOINT SEAL/REPAIR	2025	DISTRICT 3: BRIDGE JOINT SEAL/REPAIR PROJECTS	SSP	PM	\$0	\$800,000	\$0	\$0	\$800,000
PONTOTOC	62	3	3823105		0.00	SAFETY IMPROVEMENT	2025	DISTRICT 3: SAFETY IMPROVEMENTS	SSP	PM	\$0	\$1,000,000	\$0	\$0	\$1,000,000
PONTOTOC	62	3	3565204	SH001	3.77	PAVEMENT REHABILITATION	2025	SH-1: FROM THE JUNCTION OF SH-3, EAST 3.8 MI.	NHPP	PM	\$1,600,000	\$400,000	\$0	\$0	\$2,000,000
PONTOTOC TOTAL	_										\$1,600,000	\$2,200,000	\$0	\$0	\$3,800,000
POTTAWATOMIE	63	03	2100707	IS040	2.50	GRADE, DRAIN, BRIDGE & SURFACE	2025	I-40: FROM OKLAHOMA COUNTY LINE, EAST 2.5 MILES	NHPP	FP	\$10,250,000	\$10,250,000	\$0	\$0	\$20,500,000
POTTAWATOMIE	63	03	3187204	US270	2.26	GRADE, DRAIN & SURFACE	2025		NHPP	FP	\$14,400,000	\$3,600,000	\$0	\$0	\$18,000,000
POTTAWATOMIE	63	03	3562304	IS040	0.03	BRIDGE REHABILITATION	2025	I-40: EB & WB BRIDGES OVER BNSF RAILROAD, 0.2 MILES WEST OF SH-18	NHPP	PM	\$1,920,000	\$480,000	\$0	\$0	\$2,400,000
POTTAWATOMIE	63	03	3575905	SH102	1.94	RIGHT OF WAY	2025	SH-102: SH-102: FROM SH-270, NORTH 4.0 MILES TO US-62 - RW FOR 35759(04)	STBG	RW	\$336,000	\$84,000	\$0	\$0	\$420,000
POTTAWATOMIE	63	03	3618204	IS040	5.00	RESURFACE	2025	I-40: FROM US-177, EAST 5.0 MILES TO SH-18	STBG	PM	\$1,350,000	\$1,350,000	\$0	\$0	\$2,700,000
POTTAWATOMIE	63	03	3844304	SH018	0.20	INTERSECTION SAFETY IMPROVEMENT	2025	SH-18: AT GARRETT'S LAKE RD, 1.5 MILES NORTH OF I-40	STBG	PM	\$0	\$500,000	\$0	\$0	\$500,000
POTTAWATOMIE TOTAL											\$28,256,000	\$16,264,000	\$0	\$0	\$44,520,000
PUSHMATAHA	64	02	3114004	SH003	0.20	BRIDGE & APPROACHES	2025	SH-3 BRIDGE OVER BEAVER CREEK 0.89 MILES EAST OF JCT. US-271	NHPP		\$988,800	\$247,200	\$0	\$0	\$1,236,000
PUSHMATAHA	64	02	3157404	SH003	0.55	BRIDGE & APPROACHES	2025	SH-3 OVER DUMPLING CREEK, 1.45 E JCT US-271	NHPP	SB	\$515,000	\$2,060,000	\$0	\$0	\$2,575,000
PUSHMATAHA	64	02	3387405	SH003	7.50	RIGHT OF WAY	2025	SH-3: FROM JCT. US-271, EXT. EAST APPROX 7.5 MI RW FOR 33874(04)	NHPP	RW	\$784,800	\$196,200	\$0	\$0	\$981,000
PUSHMATAHA	64	02	3387505	SH003	7.95	RIGHT OF WAY	2025	SH-3: FROM APPROX 7.5 MI EAST OF JCT US-271, EXT EAST APPROX 8.0 MIRW FOR 33875(04)	NHPP	RW	\$784,800	\$196,200	\$0	\$0	\$981,000
PUSHMATAHA	64	02	3435404	SH003	0.80	GRADE, DRAIN & SURFACE	2025	SH-3: FROM 0.9 MI E. OF JCT US-271, EXTEND E. 0.8 MI	NHPP	PM	\$281,560	\$4,305,596	\$0	\$0	\$4,587,156
PUSHMATAHA	64	02	3837904	MAINT	0.00	SIGNING	2025	DISTRICT 2: SIGNAGE - VARIOUS LOCATIONS	STBG	PM	\$1,648,000	\$412,000	\$0	\$0	\$2,060,000
PUSHMATAHA	64	2	2314520		0.00	BRIDGE PAINTING	2025	DISTRICT 2: MAINTENANCE - VARIOUS LOCATIONS (BRIDGE PAINTING)	SSP	PM	\$0	\$800,000	\$0	\$0	\$800,000
PUSHMATAHA	64	2	2314420		0.00	BRIDGE WATER PROOF SEAL	2025	DISTRICT 2: DISTRICT WIDE SILANE PROJECTS (BRIDGE WATERPROOFING SEAL)	SSP	PM	\$0	\$50,000	\$0	\$0	\$50,000
PUSHMATAHA TOTAL											\$5,002,960	\$8,267,196	\$0	\$0	\$13,270,156
ROGER MILLS	65	05	3556706	US283	8.00	UTILITIES	2025	US-283: BEGIN AT SH-33 SOUTH JCT & EXT NORTH 8.0 MILES TO THE SH-47 NORTH JCT. UT FOR (04		UT	\$123,495	\$30,874	\$0	\$0	\$154,369
ROGER MILLS	65	05	3570705	US283	5.30	RIGHT OF WAY	2025	US-283: BEGIN AT THE SH-47 NORTH JCT AND EXT N 5.3 MILES TO THE ELLIS C/L. RW FOR (04).	STBG	RW	\$174,400	\$43,600	\$0	\$0	\$218,000
ROGER MILLS	65	5	3556705	US283	8.00	RIGHT OF WAY	2025	US-283: BEGIN AT SH-33 SOUTH JCT & EXT NORTH 8.0 MILES TO THE NORTH SH-47 JCT. RW FOR (04)	STBG	RW	\$123,495	\$30,874		\$0	
ROGER MILLS TOTAL											\$421,390	\$105,348	\$0	\$0	\$526,738
ROGERS	66	08	3032304	SH266	2.55	GRADE, DRAIN & BRIDGE	2025	SH-266: 0.45 MILES EAST OF TULSA C/L EAST TO JCT SH-266/SH-167ROADWAY FILL ONLY	STBG	PM	\$3,054,447	\$763,612	\$0	\$0	\$3,818,058
ROGERS	66	08	3109305	US412	0.30	RIGHT OF WAY	2025	US-412: AT 265TH E AVE, APPROX. 2.8 MILES EAST OF I-44 JCT	NHPP	PM	\$127,200	\$31,800	\$0	\$0	\$159,000
ROGERS	66	08	3109306	US412	0.00	UTILITIES	2025	US-412: AT 265TH E AVE, APPROX. 2.8 MILES EAST OF I-44 JCT	NHPP	UT	\$21,200	\$53,000	śc	\$0	\$74,200



County	Co No	Div	Job Piece	HWY No	Length Miles Proj Work Desc	FFY	JP Description	Fed Source	Prj Sfx	Fed Amt	State Amt	Other Amt	Advanced Construction	Total Amt
ROGERS	66	08	3270004	SH066	0.10 INTERSECT MODIF	2025	SH-66: AT DENBO ST., 1.5 MILES N US-412	NHPP		\$823,301	\$205,825	\$0	\$0	\$1,029,126
ROGERS	66	08	3509104	SH266	0.04 INTERSECT MODIF	2025	SH-266: AT SH-167 JUNCTION TO SH-66 JUNCTION	STBG	PM	\$436,000	\$109,000	\$0	\$0	\$545,000
ROGERS	66	08	3636905	US412	0.10 RIGHT OF WAY	2025	US-412: AT 289TH E AVE. APPROX. 4.3 MILES EAST OF I-44 JCT.	NHPP	PM	\$127,200	\$31,800	\$0	\$0	\$159,000
ROGERS	66	08	3636906	US412	0.10 UTILITIES	2025	US-412: AT 289TH E AVE. APPROX. 4.3 MILES EAST OF I-44 JCT.	NHPP	PM	\$53,000	\$21,200	\$0	\$0	\$74,200
ROGERS	66	08	3640904	US412	0.20 INTERCHANGE	2025	US-412: AT 4190RD APPROX. 1.50 MILES WEST OF SH-88.	NHPP		\$12,360,000	\$3,090,000	\$0	\$0	\$15,450,000
ROGERS TOTAL										\$17,002,348	\$4,306,237	\$0	\$0	\$21,308,584
SEMINOLE	67	03	3501505	SH009	0.40 RIGHT OF WAY	2025	SH-9: OVER TIGER & UNNAMED CREEKS, 4.9 & 5.0 MILES EAST OF SH-99 - RW FOR 35015(04)	STBG		\$224,000	\$56,000	\$0	\$0	\$280,000
SEMINOLE TOTAL										\$224,000	\$56,000	\$0	\$0	\$280,000
SEQUOYAH	68	01	2310707	US059	GRADE,DRAIN,BRIDGE & 3.50 SURFACE	2025	US-59 FROM US-64 NORTH 3.5 MI (INCLUDES HOG CR BR)	NHPP	FP	\$9,565,257	\$2,391,314	\$0	\$0	\$11,956,571
SEQUOYAH	68	01	3346505	US064	2.72 RIGHT OF WAY		US-64: OVER GARRISON CR. TRIB. O'FLOW, & GENERAL OVERFLOWSAPPROX. 20 MI. EAST OF US- 59 JCT RW FOR 33465(04) & (07)	STBG	RW	\$800,000	\$200,000	\$0	\$0	\$1,000,000
SEQUOYAH	68	1	3209904	SH100	0.15 MONEY ONLY	2025	SH-100: LAKE TENKILLER SPILLWAY USACE LET	STBG	PM	\$0	\$4,000,000	\$0	\$0	\$4,000,000
SEQUOYAH TOTAL										\$10,365,257	\$6,591,314	\$0	\$0	\$16,956,571
STEPHENS	69	07	2965704	SH029	5.44 GRADE,DRAIN,BRIDGE & SURFACE	2025	SH-29: FROM 11.48 MILES E. OF US-81 EXTEND E. 5.44 MILES	STBG	PM	\$14,423,052	\$10,000,000	\$0	\$0	\$24,423,052
STEPHENS	69	07	3103904	SH053	0.60 BRIDGE & APPROACHES	2025	SH-53: OVER 3 UNNAMED CREEKS 1.2, 1.1 & 0.8 MIS. W. OF SH-89	STBG	PM	\$2,786,863	\$696,716	\$0	\$0	\$3,483,579
STEPHENS	69	07	3189504	SH053	0.20 BRIDGE & APPROACHES	2025	SH-53: OVER WALKER CREEK 3.3 MIS. E. OF THE COTTON C/L	STBG	PM	\$2,850,556	\$712,639	\$0	\$0	\$3,563,195
STEPHENS	69	07	3425004	SH000	1.00 INTERCHANGE	2025	DUNCAN BYPASS: INTERCHANGE CONSTRUCTION AT ELK AVENUE	NHPP	PM	\$9,258,902	\$2,314,726	\$0	\$0	\$11,573,628
STEPHENS	69	7	3007909		0.00 BRIDGE PAINTING	2025	DISTRICT 7: BRIDGE PAINTING	SSP	PM	\$0	\$1,200,000	\$0	\$0	\$1,200,000
STEPHENS	69	7	3007809		0.00 BRIDGE WATER PROOF SEAL	2025	DISTRICT 7: BRIDGE WATER PROOF SEAL	SSP		\$0	\$80,000	\$0	\$0	\$80,000
STEPHENS	69	7	2943810		0.00 JOINT SEAL/REPAIR	2025	DISTRICT 7: BRIDGE JOINT REPAIR	SSP	PM	\$0	\$800,000	\$0	\$0	\$800,000
STEPHENS TOTAL										\$29,319,374	\$15,804,080	\$0	\$0	\$45,123,454
TEXAS	70	06	3180104	US064	0.45 BRIDGE REHABILITATION	2025	US-64: OVER BEAVER RIVER, 20.0 MILES EAST OF JCT SH-95	NHPP	PM	\$1,000,000	\$4,000,000	\$0	\$0	\$5,000,000
TEXAS	70	06	3574205	SH136	6.15 RIGHT OF WAY		SH-136: BEGIN 10.9 MI NORTH OF JCT US-64, EXTEND NORTH 6.15 MI TO THE KANSAS S/L (ROW FOR 35742(04))	STBG		\$400,000	\$100,000	\$0	\$0	\$500,000
TEXAS TOTAL										\$1,400,000	\$4,100,000	\$0	\$0	\$5,500,000
TULSA	72	08	1098007	IS044	0.30 UTILITIES	2025	I-44: AT BROKEN ARROW EXPRESSWAY INTERCHANGE	NHPP	UT	\$1,566,899	\$391,725	\$0	\$0	\$1,958,625
TULSA	72	08	1098010	IS044	0.30 RIGHT OF WAY	2025	I-44: AT BROKEN ARROW EXPRESSWAY INTERCHANGE	NHPP	RW	\$0	\$4,040,450	\$0	\$0	\$4,040,450
TULSA	72	08	2889605	US064	2.00 RIGHT OF WAY	2025	US-64: FROM SOUTH 161ST STREET EXTEND SE 1.85 MILES TO MINGO ROAD	NHPP	RW	\$0	\$3,581,965	\$0	\$0	\$3,581,965
TULSA	72	08	3037404	US075	0.20 BRIDGE & APPROACHES	2025	US-75: OVER 81ST STREET SOUTH, NORTHBOUND AND SOUTHBOUND, 7 MILES NORTH OF JCT. US- 75/SH-67	NHPP		\$11,416,473	\$3,674,773	\$4,132,452	\$0	\$19,223,698
TULSA	72	08	3108404	US075	0.20 BRIDGE REHABILITATION	2025	US-75: REHAB BRIDGE OVER BIRD CREEK OVERFLOW LOCATED .4 MI N OF 56 ST	NHPP	PM	\$2,536,994	\$634,248	\$0	\$0	\$3,171,242
TULSA	72	08	3109504	SH011	1.00 INTERSECT MODIF	2025	SH-11: 86TH ST APPROXIMATELY 5.6 MI NORTH OF GILCREASE	STBG	PM	\$1,315,200	\$328,800	\$0	\$0	\$1,644,000
TULSA	72	08	3422405	SH020	4.07 RIGHT OF WAY	2025	SH-20: EAST FROM SH-11 TO 0.09 MILES EAST OF US-75	STBG		\$164,528	\$41,132	\$0	\$0	\$205,660
TULSA	72	08	3443604	US169	2.00 GRADE, DRAIN & SURFACE	2025	US-169: FROM EAST 66TH STREET NORTH 2 MILES TO 86TH STREET	NHPP		\$8,281,200	\$2,070,300	\$0	\$0	\$10,351,500
TULSA	72	08	3551305	US064	6.37 RIGHT OF WAY	2025	US-64: FROM SOUTH MINGO ROAD EXTEND EAST APPROX. 6.39 MILES TO WAGONER C/L	STBG		\$436,720	\$109,180	\$0	\$0	\$545,900
TULSA	72	08	3555004	IS244	0.40 BRIDGE REHABILITATION	2025	I-244: UNDER 41ST STREET & S.W. BLVD. 1.6 MILES NORTH OF I-44	NHPP	PM	\$1,236,000	\$309,000	\$0	\$0	\$1,545,000
TULSA TOTAL										\$26,954,014	\$15,181,574	\$4,132,452	\$0	\$46,268,039
WAGONER	73	01	3346004	SH051	5.00 RESURFACE	2025	SH-51: FROM 0.23 MI S OF 81ST TO 0.1 MI S OF 111TH IN COWETA	NHPP	FP	\$2,400,000	\$600,000	\$0	\$0	\$3,000,000



County	Co No	Div	Job Piece	HWY No	ength ⁄liles	Proj Work Desc	FFY	JP Description	Fed Source	Prj Sfx	Fed Amt	State Amt	Other Amt	Advanced Construction	Total Amt
WAGONER	73	01	3438005	US064	4.18	RIGHT OF WAY	2025	US-64: FROM 0.53 MI. S OF TULSA C/L, S 7.44 MI. TO SH-104 JCT IN HASKELLRW FOR 34380(04)	STBG	RW	\$720,000	\$180,000	\$0	\$0	\$900,000
WAGONER	73	01	3438006	US064	4.18	UTILITIES	2025	US-64: FROM 0.53 MI. S OF TULSA C/L, S 7.44 MI. TO SH-104 JCT IN HASKELL	STBG	UT	\$760,000	\$190,000	\$0	\$0	\$950,000
WAGONER	73	1	3281704	SH051	0.02	MONEY ONLY		SH-51: SH-51 @ ONETA RD. CONTRIBUTION TO LOCAL GOV PROJECT 24347(07)	SSP	PM	\$0	\$350,000		\$0	\$350,000
WAGONER TOTAL											\$3,880,000	\$1,320,000	\$0	\$0	\$5,200,000
WASHITA	75	05	3423806	SH054B	0.40	UTILITIES	2025	SH-54B: AT AN UNNAMED CREEK LOCATED 2.6 M EAST OF SH-54. UT FOR 34238(04)	STBG	UT	\$40,000	\$10,000	\$C	\$0	\$50,000
WASHITA	75	05	3542705	SH152	0.74	RIGHT OF WAY		SH-152: OVER THE WASHITA RIVER AND OVERFLOW LOCATED 8.25 AND 8.5 MILES EAST OF US- 183. UT FOR 35472(04)	STBG	RW	\$174,688	\$43,672	\$0	\$0	\$218,360
WASHITA	75	05	3542706	SH152	0.74	UTILITIES		SH-152: OVER THE WASHITA RIVER AND OVERFLOW LOCATED 8.25 AND 8.5 MILES EAST OF US- 183. RW FOR 35472(04)	STBG	UT	\$169,600	\$42,400	\$C	\$0	\$212,000
WASHITA	75	05	3542905	SH055	5.90	RIGHT OF WAY	2025	SH-55: BEGIN .54 MILES EAST OF SH-44 AND EXTEND EAST 5.9 MILES RW FOR (04)	STBG	RW	\$123,396	\$30,849	\$C	\$0	\$154,245
WASHITA TOTAL											\$507,684	\$126,921	\$0	\$0	\$634,605
WOODS	76	06	3186504	US064	8.10	WIDEN, RESURFACE & BRIDGE	2025	US-64: BEGIN 3.05 MI EAST OF THE JCT SH-14, EXTEND EAST 8.1 MILES	STBG	SS	\$15,840,000	\$3,960,000	\$0	\$0	\$19,800,000
WOODS	76	06	3379104	US064	2.00	GRADE,DRAIN,BRIDGE & SURFACE	2025	US-64: BEGIN APPROX 0.25 MI EAST OF JCT US-281, EXTEND EAST APPROX 2.0 MI	STBG	PM	\$960,000	\$3,840,000	\$0	\$0	\$4,800,000
WOODS	76	06	3584005	US281	6.93	RIGHT OF WAY	2025	US-281: BEGIN 0.07 MI NORTH OF THE JCT OF US-64, EXTEND NORTH 6.93 MI (RW FOR 35840(04))	STBG	RW	\$560,000	\$140,000	\$0	\$0	\$700,000
WOODS TOTAL											\$17,360,000	\$7,940,000	\$0	\$0	\$25,300,000
WOODWARD	77	06	3427005	SH034	6.96	RIGHT OF WAY	2025	SH-34: BEGIN AT THE JCT US-60 IN VICI, EXTEND NORTH APPROX 8.0 MILES (RW FOR 34270(04))	STBG	RW	\$400,000	\$100,000	\$0	\$0	\$500,000
WOODWARD	77	06	3496705	SH034	4.20	RIGHT OF WAY		SH-34: BEGIN APPROX 8.0 MI NORTH OF JCT US-60, EXTEND NORTH APPROX 4.2 MI (RW FOR 34967(04))	STBG	RW	\$400,000	\$100,000	\$0	\$0	\$500,000
WOODWARD	77	06	3496805	SH034	5.22	RIGHT OF WAY	2025	SH-34: BEGIN AT THE JCT US-183, EXTEND SOUTH 5.22 MILES (RW FOR 34968(04))	STBG	RW	\$400,000	\$100,000	\$0	\$0	\$500,000
WOODWARD TOTAL											\$1,200,000	\$300,000	\$0	\$0	\$1,500,000
Grand Total											\$808,812,377	\$545,330,485	\$125,795,321	. \$0	\$1,478,679,877

FFY2026 PROJECTS



County	Co No Div	Job Pi	ece	HWY No	Length Miles	Proj Work Desc	FFY	JP Description	Approval Date	Funding Category	Fed Amt	State Amt	Other Amt	Adv fed Amt	Total Amt
STATEWIDE LINE ITEM PROJECTS	99	9 170	4932	RR	0.00	CROSSING IMPR. & R/R SIGNALS	2026	FFY 2026 STIP: STATEWIDE RAIL CROSSING PROJECTS-PROTECTION DEVICES, CROSSING SURFACES, ADVANCE WARNING SIGNS, STRIPING, CLOSURES, ETC		5186	\$8,000,000	Ś) \$I	\$0	\$8,000,000
											\$0,000,000	\$0			\$0,000,000
								FEDERAL FUNDS OBLIGATED BALANCE	\$8,000,00	o					
	ST	ATEWIDE	RAIL	CROSSING	PROJECTS	5		FEDERAL FUNDS REMAINING BALANCE	\$8,000,00	0	\$0	\$0	\$0	\$0	\$0
STATEWIDE LINE ITEM								FFY2026 STIP - STATEWIDE SMALL SCALE BRIDGE IMPROVEMENT- PAINTING		STBG					
PROJECTS	99	9 170	5032		0.00	BRIDGE REHABILITATION	2026	MINOR REPARS, SEAL COAT/WATERPROOFING, SILANE TREATMENT, ETC			\$2,000,000	\$0) și	\$0	\$2,000,000
											\$0	\$0) \$I) \$0	\$0
	CTATEN					AFAIT		FEDERAL FUNDS OBLIGATED BALANCE	\$2,000,00	o	60	\$0	\$0	\$0	ćo
	STATEW	IDE SIVIAL	LSCA	LE BRIDGE	INIPROVE			FEDERAL FUNDS REMAINING BALANCE	\$2,000,00	0	\$0	ŞU	ŞU	ŞU	\$0
STATEWIDE LINE ITEM PROJECTS	99	9 170	5132		0.00	SAFETY IMPROVEMENT	2026	FFY 2026 STIP: STATEWIDE SMALL SCALE TRAFFIC SAFETY: SIGNING, INT MOD, LIGHTING, INTERCONNECT SYSTEMS,GUARDRAIL, DELINEATION, ETC		HSIP	\$12,000,000	\$0) \$(\$0	\$12,000,000
											\$0	\$0) \$I) \$0	\$0
						TV		FEDERAL FUNDS OBLIGATED BALANCE	\$12,000,00	0	60	ćo.	ć0	ćo	ćo.
	STA	IEWIDE S	VIALL	SCALE TRA	FFIC SAFE			FEDERAL FUNDS REMAINING BALANCE	\$12,000,00	0	\$0	\$0	\$0	\$0	\$0
STATEWIDE LINE ITEM PROJECTS	99	9 176	6332	ENHAN	0.00) ENHANCEMENT	2026	FFY 2026 STIP: STATEWIDE ENHANCEMENT, BICYCLE & PEDESTRIAN PATHS, SCENIC OR HISTORIC HIGHWAY PROGRAMS, LANDSCAPING, HISTORIC PRESERVATION, ETC		ТАР	\$8,200,000	\$0) şı	\$0	\$8,200,000
											\$0	\$0) \$() \$0	\$0
		CTATE						FEDERAL FUNDS OBLIGATED BALANCE	\$8,200,00	o	60	ća	ćo	ćo.	ćo
		STATE	VIDE	ENHANCEN	IENI			FEDERAL FUNDS REMAINING BALANCE	\$8,200,00	0	\$0	\$0	\$0	\$0	\$0
STATEWIDE LINE ITEM PROJECTS	99	9 182	6229		0.00	MONEY ONLY	2026	FFY 2026 STIP: STATEWIDE LINE ITEM: RECREATIONAL TRAILS		ТАР	\$1,800,000	\$0			\$1,800,000
									1		\$0	\$0) \$1) \$0	\$0
		STATEWID	E REC	REATIONA	L TRAILS			FEDERAL FUNDS OBLIGATED BALANCE	\$1,800,00	0	\$0	\$0	\$0	\$0	\$0
								FEDERAL FUNDS REMAINING BALANCE	\$1,800,00						
STATEWIDE LINE ITEM PROJECTS	99	9 197	2027		0.00	RIGHT OF WAY CLEARANCE	2026	FFY 2026 STIP: R/W CLEARANCE: REMOVAL & DISPOSAL OF OBSTRUCTIONS ON PUBLIC R/W PRIOR TO UTILITY RELOCATION OR PROJECT STARTUP		STBG	\$1,000,000	\$(\$1,000,000
											\$0	\$0) \$(\$0	\$0
	ST	ATEWIDE	RIGHT	OF WAY C	LEARANC	E		FEDERAL FUNDS OBLIGATED BALANCE	\$1,000,00	0	\$0	\$0	\$0	\$0	\$0
								FEDERAL FUNDS REMAINING BALANCE	\$1,000,00						
STATEWIDE LINE ITEM PROJECTS	99	9 207	8026		0.00	RESURFACE	2026	FFY 2026 STIP:3R/3P (RDY, IN CONJUNCTION WITH FHWA, SIMPLE PAVEMENT PRESERVE & RESTORE (ASPHALT OVERLAY, STRIPE, SIGNING & GUARDRAILS		STBG	\$35,000,000	\$0) \$I	\$0	\$35,000,000
								1			\$0	\$0) \$(\$0	\$0
		ST	ATEW	/IDE 3R/3P				FEDERAL FUNDS OBLIGATED BALANCE	\$35,000,00	o	\$0	\$0	\$0	\$0	\$0
								FEDERAL FUNDS REMAINING BALANCE	\$35,000,00		**	,,,	<i>v</i> •	<i></i>	ţ.
STATEWIDE LINE ITEM PROJECTS	99	9 207	8126		0.00	JOINT SEAL/REPAIR	2026	FY 2026 STIP: 3B(BRIDGE) IN CONJUNCTION WITH FHWA-PREVENTIVE MAINTENANCE INCLUDING PAINT, JOINTS, BEARINGS & DECK REPAIR		NHPP	\$5,000,000	\$0) \$I	\$0	\$5,000,000
											\$0	\$0) \$(\$0	\$0
			STATE	WIDE 3B				FEDERAL FUNDS OBLIGATED BALANCE	\$5,000,00	0	\$0	\$0	\$0	\$0	\$0
								FEDERAL FUNDS REMAINING BALANCE	\$5,000,00			<i></i>			
STATEWIDE LINE ITEM PROJECTS	99	9 210	1626		0.00	CONTRACT P.E. (AS OF 10/1/2013)	2026	FFY 2026 STIP: STATEWIDE PRELIMINARY ENGINEERING		STBG	\$31,000,000	\$0			\$31,000,000
											\$0	\$0) \$I	\$0	\$0
	STA		RELIN	INARY EN	GINEERIN	G		FEDERAL FUNDS OBLIGATED BALANCE	\$31,000,00	0	\$0	\$0	\$0	\$0	\$0
								FEDERAL FUNDS REMAINING BALANCE	\$31,000,00	0					



County	Co No Div	Job I	Piece H		ength 1iles	Proj Work Desc	FFY	JP Description	Approval Dat	Funding Category	Fed Amt	State Amt	Other Amt	Adv	fed Amt	otal Amt
STATEWIDE LINE ITEM PROJECTS	99	9 2	361226 0	CO BRGE	0.00	BRIDGE & APPROACHES	202	STATEWIDE COUNTY BRIDGE PROGRAM FFY 2026		STBG	\$22,000,000		\$0	\$0	\$0	\$22,000,000
											\$0		\$0	\$0	\$0	\$0
	67			BRIDGE PR	OCDANA			FEDERAL FUNDS OBLIGATED BALANCE	\$22,000,0	00	ć0	\$0	\$0		\$0	\$0
	51/		COUNTY	DRIDGE PR	UGRAIVI			FEDERAL FUNDS REMAINING BALANCE	\$22,000,0	00	\$0	ŞU	ŞU		ŞU	ŞU
STATEWIDE LINE ITEM PROJECTS	99	9 2	361326	CO RD	0.00	GRADE, DRAIN, & SURFACE	202	STATEWIDE COUNTY ROAD PROGRAM FFY 2026		STBG	\$6,000,000		\$0	\$0	\$0	\$6,000,000
											\$0		\$0	\$0	\$0	\$0
								FEDERAL FUNDS OBLIGATED BALANCE	\$6,000,0	00	60	ćo	ćo		ćo.	ćo
	51	ATEWIL	DE COUNTY	(ROAD PRO	JGRAM			FEDERAL FUNDS REMAINING BALANCE	\$6,000,0	00	\$0	\$0	\$0		\$ 0	\$0
STATEWIDE LINE ITEM PROJECTS	99	9 2	361426	ст ѕт	0.00	GRADE, DRAIN, & SURFACE	202	STATEWIDE SMALL CITY ROAD & BRIDGE PROGRAM FFY 2026		SRS	\$3,000,000		\$0	\$0	\$0	\$3,000,000
											\$0		\$0	\$0	\$0	\$0
						202444		FEDERAL FUNDS OBLIGATED BALANCE	\$3,000,0	00	60	ćo	ćo		ćo	ćo
	STATEWID	E SIVIAL		AD AND BRI	DGE PRO	JGRAM		FEDERAL FUNDS REMAINING BALANCE	\$3,000,0	00	\$0	\$0	\$0		\$ 0	\$0
STATEWIDE LINE ITEM PROJECTS	99	9 2	562526		0.00	SAFETY IMPROVEMENT	202	FFY 2026: SAFE ROUTES TO SCHOOL: DESIGN, DEVELOPMENT, & CONSTRUCTION & EDUCATIONAL PROGRAMS STATEWIDE		STBG	\$1,800,000		\$0	\$0	\$0	\$1,800,000
											\$0		\$0	\$0	\$0	\$0
								FEDERAL FUNDS OBLIGATED BALANCE	\$1,800,0	00						
	S	TATEWI	DE SAFE RO	DUTES TO S	CHOOL			FEDERAL FUNDS REMAINING BALANCE	\$1,800,0	00	\$0	\$0	\$0		\$0	\$0
STATEWIDE LINE ITEM PROJECTS	99	93	102426		0.00	RIGHT OF WAY	202	FFY-2026 STATEWIDE R/W ACQUISITION & UTILITY RELOCATION ESTIMATED COST \$750,000 OR LESS (FOR PROJECTS NOT IN THE STIP)		NHPP	\$3,500,000		\$0	\$0	\$0	\$3,500,000
											\$0		\$0	\$0	\$0	\$0
								FEDERAL FUNDS OBLIGATED BALANCE	\$3,500,0	00	_					
	STATEWID	E R/W A	ACQUISITIC	ON & UTILI	TY RELOO	CATION		FEDERAL FUNDS REMAINING BALANCE	\$3,500,0	00	\$0	\$0	\$0		\$0	\$0
STATEWIDE LINE ITEM PROJECTS	99	9 3	330726		0.00	A.D.A. COMPLIANCE	202	FFY 2026 STIP: STATEWIDE A.D.A. PROJECTS FOR COMPLIANCE		STBG	\$5,000,000		\$0	\$0	\$0	\$5,000,000
											\$0		\$0	\$0	\$0	\$0
								FEDERAL FUNDS OBLIGATED BALANCE	\$5,000,0	00						
		STAT	EWIDE A.D	D.A. PROJEC	TS			FEDERAL FUNDS REMAINING BALANCE	\$5,000,0	00	\$0	\$0	\$0		\$0	\$0
STATEWIDE LINE ITEM PROJECTS	99	9 3	330826		0.00	ITS MAINTENANCE & OPERATIONS	202	FFY 2026 STIP: PROJECTS FOR INTELLIGENT TRANSPORTATION SYSTEM ACTIVITIES		STBG	\$5,000,000		\$0	\$0	\$0	\$5,000,000
											\$0		\$0	\$0	\$0	\$0
								FEDERAL FUNDS OBLIGATED BALANCE	\$5,000,0	00						
	STATEWI	DE INTE	LLIGENT TF	RANSPORT	ATION SY	YSTEM		FEDERAL FUNDS REMAINING BALANCE	\$5,000,0	00	\$0	\$0	\$0		\$0	\$0
STATEWIDE LINE ITEM PROJECTS	99	9 3	633107		0.00	ELECTRIC VEHICLE CHARGING STATION	202	FFY 2026 NATIONAL ELECTRIC VEHICLE INFRASTRUCTURE APPORTIONMENT		STBG	\$14,000,000		\$0	\$0	\$0	\$14,000,000
											\$0		\$0	\$0	\$0	\$0
STA		ECTRIC	VEHICLE C	HARGING	TATION	BUILDOUT		FEDERAL FUNDS OBLIGATED BALANCE	\$14,000,0	-	\$0	\$0	\$0		\$0	\$0
								FEDERAL FUNDS REMAINING BALANCE	\$14,000,0	00						
STATEWIDE LINE ITEMFE											\$164,300,000					
OBLIGATED FEDERAL FUI	NDS / OBL	GATED	STATE FUN	IDS / OBLIG	GATED O	THER FUNDS / OBLIGAT	TED AD	ANCED CONSTRUCTION FUNDS / TOTAL			\$0		\$0	\$0	\$0	\$0



County	Co No	Div .	lob Piece	HWY No	Length Miles Proj Work Desc	FFY JP Description	Fed Source	Prj Sfx	Fed Amt	State Amt	Other Amt	Advanced Construction	Total Amt
ADAIR	01	01	3209804	SH100	6.12 WIDEN & RESURFACE	SH-100: FROM 3 MILES NORTH OF CHEROKEE C/L EAST APPROX 6 MILES 2026		PM	\$5,360,000	\$1,340,000	\$C	\$0	\$6,700,000
ADAIR TOTAL									\$5,360,000	\$1,340,000			
ALFALFA	02	06	3379504	US064	7.24 WIDEN, RESURFACE & BRIDGE	US-64: BEGIN AT THE JCT SH-8, EXTEND EAST APPROX 7.2 MILES 2026			\$6,930,000	\$12,870,000			\$19,800,000
ALFALFA	02	06	3584106	SH008	7.00 UTILITIES	SH-08: BEGIN AT THE JCT OF US-64, EXTEND NORTH 7.0 MI TO THE JCT OF SH-58(UT FOR 35841(04) 2026)		\$400,000	\$100,000	\$0	\$0	\$500,000
ALFALFA TOTAL									\$7,330,000	\$12,970,000	\$(\$0	\$20,300,000
АТОКА	03	02	3041004	US069	2.50 GRADE, DRAIN & SURFACE	US-69: FROM 12 MI NORTH OF BRYAN C/L, EXT NORTH APPROX 2.5 MI THRU TUSHKA 2026			\$0	\$23,276,000	\$0	\$0	\$23,276,000
АТОКА	03	02	3545305	SH007	6.00 RIGHT OF WAY	SH-7: FROM JOHNSTON CL, EXTEND EAST APPROX 6.0 MI RW FOR JP 35453(04)		RW	\$848,000	\$212,000	\$0	\$0	\$1,060,000
АТОКА	03	02	3573204	US069	1.60 GRADE, DRAIN & SURFACE	US-69: FROM 14.5 MI NORTH OF BRYAN C/L, EXTEND NORTH APPROX 1.6 MI		PM	\$4,000,000	\$1,000,000			\$5,000,000
ATOKA TOTAL		_					_		\$4,848,000	\$24,488,000	\$I	\$0	\$29,336,000
BEAVER	04	06	3379704	US064	6.00 WIDEN & RESURFACE	US-64: BEGIN AT JCT US-83, EXTEND EAST 6.0 MILES		PM	\$11,600,000	\$2,900,000	\$0	\$0	\$14,500,000
BEAVER	04	06	3573606	US270	8.00 UTILITIES	US-270: FROM THE JCT OF US-64, EXTEND SOUTH 8.0 MI(UT FOR 3573604) 2026		UT	\$800,000	\$200,000	\$0	\$0	\$1,000,000
BEAVER	04	6	3573905	US270	7.21 RIGHT OF WAY	US-270: BEGIN 8.0 MI SOUTH OF JCT US-64, EXTEND SOUTH 7.21 MI (ROW FOR 35739(04))		RW	\$400,000	\$100,000	\$0	\$0	\$500,000
BEAVER	04	06	3574005	US270	4.95 RIGHT OF WAY	US-270: BEGIN 15.21 MI SOUTH OF JCT US-64, EXTEND SOUTH 4.95 MI TO JCT SH-03 (ROW FOR 35740(04))		RW	\$400,000	\$100,000	\$0	\$0	\$500,000
BEAVER	04	06	3577506	US083	0.56 UTILITIES	US-83: AT JCT SH-3 (UT FOR 35775(04)) 2026		UT	\$80,000	\$20,000	\$0	\$0	\$100,000
BEAVER TOTAL									\$13,280,000	\$3,320,000	\$0	\$0	\$16,600,000
BECKHAM	05	05	3169204	IS040	0.20 BRIDGE & APPROACHES	I-40: AT TURKEY CR, EAST & WEST BOUND LANES AND SAND CR EAST BOUND LANES, LOCATED 2026 16.2 & 19.9 MILES EAST OF THE TEXAS STATE LINE.			\$6,528,047	\$1,632,012	\$0	\$0	\$8,160,058
BECKHAM	05	05	3169304	IS040	0.20 BRIDGE REHABILITATION	1-40: AT US-283 LOCATED 13.4 MILES EAST OF THE SH-30 JCT. 2026			\$4,935,849	\$1,233,962	\$0		\$6,169,811
BECKHAM	05	05	3423904	SH152	6.00 WIDEN, RESURFACE & BRIDGE	SH-152: BEGIN AT SH-34 AND EXTEND EAST 6.0 M TO SH-6.		PM	\$9,336,797	\$3,163,203	\$0	\$0	\$12,500,000
BECKHAM	05	05	3425604	IS040	7.50 RESURFACE	I-40: BEGIN AT MP 25.1 AND EXT TO MP 32.6. 2026		PM	\$12,814,560	\$3,203,640	\$0	\$0	\$16,018,200
BECKHAM	05	05	3426104	SH006	5.50 WIDEN, RESURFACE & BRIDGE	SH-6: BEGIN ON THE EAST SIDE OF THE SH-152 JCT & EXTEND EAST 5.5 MILES. 2026		PM	\$11,889,454	\$2,972,364	\$0	\$0	\$14,861,818
BECKHAM	05	05	3506106	SH006	5.20 UTILITIES	SH-6: BEGIN 5.6 MILES EAST OF SH-152 AND EXT EAST 5.2 MILES TO US-283. UT FOR (04) 2026		UT	\$123,495	\$30,874	\$0	\$0	\$154,369
BECKHAM	05	05	3570506	SH030	8.00 UTILITIES	SH-30: BEGIN AT I-40 AND EXTEND NORTH 8.0 MILES.UT FOR (04) 2026		UT	\$174,400	\$43,600	\$0	\$0	\$218,000
BECKHAM	05	05	3570606	SH030	7.45 UTILITIES	SH-30: BEGIN 8.0 MILES NORTH OF I-40 & EXT NORTH 7.45 MILES.UT FOR (04). 2026		UT	\$174,400	\$43,600	\$0	\$0	\$218,000
BECKHAM	05	05	3614005	IS040	0.31 RIGHT OF WAY	I-40: SOUTH FRONTAGE ROAD OVER TIMBER CREEK AND OVERFLOW, 2.7 & 2.8 MILES EAST OF 2026 EAST I-40B JCT IN SAYRE. RW FOR (04)		RW	\$43,600	\$10,900	\$(\$0	\$54,500
BECKHAM TOTAL									\$46,020,602	\$12,334,154	\$0	\$0	\$58,354,756
BLAINE	06	05	1767142	US270	4.21 GRADE, DRAIN & SURFACE	US-270; BEGIN 3.09 MILES NW OF THE SH-58 JCT AND EXT SE 3.93 MILES AND TIE TO EXISTING 4 LANE DIVIDED SEC.			\$7,664,000	\$20,466,000	\$0	\$0	\$28,130,000
BLAINE	06	05	1767143	US270	0.10 FORCE ACCOUNT	US-270: RAILROAD PROJECT, C&M FOR GNBC RAILROAD FOR SIGNAL/SURFACE DOT 671. 2026 LOCATED 0.3 MILE SE OF THE DEWEY C/L. RR PROJECT FOR 17671(42).			\$280,000	\$70,000	\$(\$0	\$350,000
BLAINE TOTAL									\$7,944,000	\$20,536,000	\$0	\$0	\$28,480,000
BRYAN	07	02	3387306	US070	3.75 UTILITIES	US-70: OVER LAKE TEXOMA (ROOSEVELT BRIDGE) UT FOR 33873(04) 2026		UT	\$41,165	\$10,291	\$0	\$0	\$51,456
BRYAN TOTAL									\$41,165	\$10,291	\$0	\$0	\$51,456
CADDO	08	07	3569105	US281	0.25 RIGHT OF WAY	US-281: OVER WILDCAT & FLAT DRAW CREEKS, APPROX. 0.52 MIS. & 0.64 MIS. W. OF JCT US- 281/SH-152E		RW	\$720,000	\$180,000	\$0	\$0	\$900,000
CADDO	08	07	3569205	US281	0.20 RIGHT OF WAY	US-281: OVER MEDICINE CREEK, APPROX. 2.64 MIS. W. OF JCT US-281/SH-152E RW FOR 35692(04) 2026		RW	\$720,000	\$180,000	\$0	\$0	\$900,000
CADDO	08	07	3569305	SH037	0.25 RIGHT OF WAY	SH-37: OVER BUGGY CREEK, APPROX. 0.80 MIS. S. OF CANADIAN C/L RW FOR 35693(04) 2026		RW	\$360,000	\$90,000	\$0	\$0	\$450,000
CADDO	08	07	2095304	US277	2.57 GRADE, DRAIN & SURFACE	US-277: FROM 2.57 MIS W. OF GRADY C/L AT THE N. CURVE IN THE E. EDGE OF CEMENT, EXT E. APPROX 4.0 MIS TO MIDDLE BILLS CR BR. (NEW ALIGN)		PM	\$0	\$13,443,500	\$0	\$0	\$13,443,500
CADDO	08	07	2441804	SH008	5.00 GRADE, DRAIN & SURFACE	SH-8: FROM APPROX. 8.0 MIS S. OF US-62 IN ANADARKO, EXT N. 5.0 MIS 2026		PM	\$10,147,461	\$6,764,974	\$C	\$0	\$16,912,435
CADDO TOTAL									\$11,947,461	\$20,658,474	\$0	\$0	\$32,605,935



County	Co No	Div Jo	b Piece		ength Ailes	Proj Work Desc	FFY	JP Description		Prj Sfx	Fed Amt	State Amt	Other Amt	Advanced Construction	Total Amt
CANADIAN	09	04	3276506	SH066	0.20	RIGHT OF WAY	2026	SH-66; WB & EB OVER SHELL CREEK, APPROX. 8.2 MILES EAST OF US-81 JCT. (ROW FOR 04)		RW	\$424,000	\$106,000	\$0		\$530,000
CANADIAN	09	04	3276507	SH066		UTILITIES	2026	SH-66; WB & EB OVER SHELL CREEK, APPROX. 8.2 MILES EAST OF US-81 JCT. (UT FOR 04)		UT	\$424,000	\$106,000	\$0	\$0	\$530,000
CANADIAN	09	04	3585106	US270		RIGHT OF WAY	2026	US-270: FROM THE KINGFISHER C/L IN GEARY, EXT EAST APPX 11 MILES TO CALUMET THEN SOUTH APPX 5 MILES TO I-40 (ROW)		RW	\$448,699	\$112,175	\$0	\$0	\$560,874
CANADIAN	09	04	3585107	US270		UTILITIES		US-270: FROM THE KINGFISHER C/L IN GEARY, EXT EAST APPX 11 MILES TO CALUMET THEN SOUTH APPX 5 MILES TO I-40 (UT)		UT	\$224,350	\$56,087	\$0	\$0	\$280,437
CANADIAN TOTAL											\$1,521,049	\$380,262	\$0	\$0	\$1,901,311
CARTER	10	07	3189304	SH142	0.20	BRIDGE & APPROACHES	2026	SH-142: OVER THE BNSF RAILROAD 3.8 MIS. E. OF I-35		PM	\$10,176,861	\$2,544,215	\$0	\$0	\$12,721,076
CARTER	10	07	3375706	US070	3.60	UTILITIES	2026	US 70: FROM 0.23 MIS. E. OF BROCK RD. E. APPROX 3.6 MIS. TO JUST E. OF I-35 UT FOR 33757(04)		UT	\$1,574,442	\$393,611	\$0	\$0	\$1,968,053
CARTER TOTAL											\$11,751,303	\$2,937,826	\$0	\$0	\$14,689,129
CHEROKEE	11	01	2710109	SH082	2.25	GRADE, DRAIN & SURFACE	2026	SH-82: BEGIN @ SH-82/W. 710 RD JCT, N. APPROX 2.25 MI. TO FOURTEEN MILE CRK		PM	\$2,300,000	\$9,200,000	\$0	\$0	\$11,500,000
CHEROKEE	11	01	2710110	SH082	6.60	RESURFACE	2026	SH-82: BEGIN 1.4 MI. NORTH OF US-62/SH-51 JCT, NORTH APPROX 6.5 MI.		PM	\$800,000	\$200,000	\$0	\$0	\$1,000,000
CHEROKEE	11	01	3437205	SH100	1.65	RIGHT OF WAY	2026	SH-100: FROM CR S585 RD, EXTEND E 5.10 MIRW FOR 34372(04)		RW	\$3,200,000	\$800,000	\$0	\$0	\$4,000,000
CHEROKEE	11	01	3833704	SH010	0.32	SAFETY IMPROVEMENT	2026	SH-10: APPROX 12.3 MI NE. OF JCT SH-51 (ILLINOIS RIVER)		PM	\$3,200,000	\$800,000	\$0	\$0	\$4,000,000
CHEROKEE TOTAL											\$9,500,000	\$11,000,000	\$0	\$0	\$20,500,000
СНОСТАЖ	12	02	3185406	US070	5.76	UTILITIES	2026	US-70: BEGIN JCT SH-209 EXTEND EAST 5.76 MILES TO MCCURTAIN COUNTY LINE UT FOR 31854(04	Ļ	UT	\$212,000	\$53,000	\$0	\$0	\$265,000
CHOCTAW	12	02	3500905	US271	0.37	RIGHT OF WAY	2026	US-271: OVER THE RED RIVER & CO RD AT THE OK/TX STATELINE RW FOR 35009(04)		RW	\$40,000	\$10,000	\$0	\$0	\$50,000
CHOCTAW	12	02	3507705	US271	8.00	RIGHT OF WAY	2026	US-271: FROM JCT US-70, EXTEND NORTH 8.0 MI TO THE PUSHMATAHA CL RW FOR 35077(04)		RW	\$293,578	\$73,395	\$0	\$0	\$366,972
CHOCTAW TOTAL											\$545,578	\$136,395	\$0	\$0	\$681,972
CIMARRON	13	06	3577306	SH325	0.50	UTILITIES	2026	SH-325: OVER S CARRIZO CREEK, 9.8 MI EAST OF NEW MEXICO S/L (UT FOR 35773(04))		UT	\$200,000	\$50,000	\$0	\$0	\$250,000
CIMARRON TOTAL											\$200,000	\$50,000	\$0	\$0	\$250,000
CLEVELAND	14	03	2026614	SH009		GRADE,DRAIN,BRIDGE & SURFACE	2026	SH-9: FROM 7.7 MILES EAST OF US-77, EAST 4.6 MILES			\$7,100,000	\$17,400,000	\$0	\$0	\$24,500,000
CLEVELAND	14	03	2099721	US077	1.15	UTILITIES	2026	US-77: FROM 0.7 MILES EAST OF MCCLAIN COUNTY LINE, EAST AND NORTH 1.2 MILES - UT FOR 20997(19)		UT	\$1,000,000	\$250,000	\$0	\$0	\$1,250,000
CLEVELAND	14	03	3039106	IS044	0.25	UTILITIES	2026	I-44: FROM 4.8 MILES NORTH OF MCCLAIN COUNTY LINE, NORTH 0.8 MILES ENDING 0.5 MILES NORTH OF OKLAHOMA COUNTY LINE IN OKC - UT FOR 30391(04)		UT	\$700,000	\$175,000	\$0	\$0	\$875,000
CLEVELAND	14	03	3275806	SH009	4.55	UTILITIES	2026	SH-9: FROM 4.9 MILES WEST OF POTTAWATOMIE COUNTY LINE, EAST 4.6 MILES - UT FOR 32758(04)		UT	\$464,000	\$116,000	\$0	\$0	\$580,000
CLEVELAND	14	03	3585704	US077	0.15	MONEY ONLY	2026	US-77: AT THE INTERSECTION OF VENTURE DRIVE IN NORMAN		PM	\$0	\$400,000	\$0	\$0	\$400,000
CLEVELAND TOTAL											\$9,264,000	\$18,341,000	\$0	\$0	\$27,605,000
COAL	15	03	3105404	SH048	0.94	BRIDGE & APPROACHES	2026				\$2,400,000	\$600,000	\$0	\$0	\$3,000,000
COAL	15	03	3105504	SH048	2.99	BRIDGE & APPROACHES	2026	SH-48: OVER ELM CREEK & TWO UNNAMED CREEKS, FROM 5.8 MILES NORTH OF JOHNSTON COUNTY LINE, NORTH 3.0 MILES		PM	\$3,120,000	\$780,000	\$0	\$0	\$3,900,000
COAL	15	03	3186604	SH048	4.57	GRADE, DRAIN & SURFACE	2026	SH-48: FROM 3.1 MILES NORTH OF SH-31, NORTH 4.6 MILES TO SH-3			\$8,560,000	\$2,140,000	\$0	\$0	\$10,700,000
COAL	15	03	3186606	SH048	4.57	UTILITIES	2026	SH-48: FROM 3.1 MILES NORTH OF SH-31, NORTH 4.6 MILES TO SH-3 - UT FOR 31866(04)		UT	\$232,000	\$58,000	\$0		\$290,000
COAL TOTAL								SH-17: FROM CYPRESS LANE ON THE E. SIDE OF ELGIN E. 6.47 MIS. TO SH-65 RW FOR 35176(04)			\$14,312,000	\$3,578,000	\$0	\$0	\$17,890,000
	100	07	3517605	SH017	6.47	RIGHT OF WAY	2026	ST 17. THOM OF RESIDENCE ON THE E. SIDE OF ELGINE C. 0.47 WID. TO SHOD KW FOR SS1/6(04)			\$1,552,800	\$388,200	\$0	\$0	\$1,941,000
COMANCHE	16										\$1,552,800	\$388,200	\$0	\$0	\$1,941,000
COMANCHE COMANCHE TOTAL	16														
	16	8	3106804	US069	0.20	BRIDGE REHABILITATION	2026			SB	\$0	\$4,039,660	\$0	\$0	\$4,039,660
COMANCHE TOTAL		8 08	3106804 3196204	US069 US069	1.72	PAVEMENT REHABILITATION	2026	US-69: FROM 2.75 MILES NORTH OF MAYES C/LNORTH 1.72 MILES		SB	\$0 \$4,078,562	\$4,039,660 \$1,123,600	\$0 \$0	· · · ·	\$4,039,660 \$5,202,162
COMANCHE TOTAL CRAIG	18 18	-			1.72			US-69: FROM 2.75 MILES NORTH OF MAYES C/LNORTH 1.72 MILES US-60: FROM 0.67 MILES EAST OF SH-2 EXTENDING EAST 7.23 MILES.		SB			· · · ·	\$0	
COMANCHE TOTAL CRAIG CRAIG	18 18	08	3196204	US069	1.72	PAVEMENT REHABILITATION	2026	US-69: FROM 2.75 MILES NORTH OF MAYES C/LNORTH 1.72 MILES US-60: FROM 0.67 MILES EAST OF SH-2 EXTENDING EAST 7.23 MILES.		SB	\$4,078,562	\$1,123,600	\$0	\$0 \$0	\$5,202,162



County	Co No	Div Job	Piece	HWY No	Length Miles	Proj Work Desc	FFY	JP Description	Fed Source	Prj Sfx	Fed Amt	State Amt	Other Amt	Advanced Construction	Total Amt
CREEK	19	08	3108706	SH048	6.5		2026	SH-48: BEGIN AT CREEK/ OKFUSKEE CL EXTEND NORTH 6.5 MILES			\$327,540	\$81,885	Ś		\$409,425
CREEK	10		3511306	US075A		53 UTILITIES	2026	US-75A: FROM 5.17 MILES NORTH TO THE OKMULGEE CL, EXT. NORTH 6.30 MILES TO SH-33			\$82,330	\$20,583			\$102,913
CREEK TOTAL	19	08	3511306	US075A	5.6	53	2026				\$82,330 \$4,119,870	\$20,583 \$2,222,468			\$102,913
CUSTER						BRIDGE WATER PROOF SEAL		DISTRICT 5 SILANE TREATMENT DISTRICT 5 SILANE TREATMENT							
	20	05	2413415					SH-33: AT UNNAMED CREEK LOCATED 1.4 M EAST OF SH-34. UT FOR (04).			\$73,395	\$18,349	\$I	0 \$0	\$91,743
CUSTER	20	05	3497106	SH033	0.2	20 UTILITIES	2026				\$80,000	\$20,000	\$	0 \$0	\$100,000
CUSTER	20	05	3571206	SH033	7.1	19 UTILITIES	2026	SH-33: BEGIN ON THE EAST SIDE OF THOMAS AND EXT NE 7.2 MILES TO THE DEWEY C/L. UT FOR (04).		UT	\$174,400	\$43,600	şı şı	0 \$0	\$218,000
CUSTER TOTAL											\$327,795	\$81,949	Ş	0 \$0	\$409,743
DELAWARE	21	08	2889404	US059	3.0	8 GRADE, DRAIN & SURFACE	2026	US 59: FROM SAILBOAT BRIDGE TO JCT OF SH-125			\$2,847,584	\$11,390,336	şı şı	0 \$0	\$14,237,920
DELAWARE	21	08	3382705	SH010	3.2	7 RIGHT OF WAY	2026	SH-10: FROM US-59 EXTEND EAST TO SH-25			\$949,674	\$237,418	ş	0 \$0	\$1,187,092
DEWEY TOTAL											\$3,797,258	\$11,627,754	\$	0 \$0	\$15,425,012
DEWEY	22	05	3423504	US060	0.4	O BRIDGE & APPROACHES	2026	US-60: AT SEILING CREEK LOCATED 0.9 M EAST OF US-183.		PM	\$872,000	\$218,000	s	0 \$0	\$1,090,000
DEWEY	22	05	2556906	611051			2026	SH-51: BEGIN 0.25 MILE EAST OF US-270 & EXT EAST 5.0 MILES. UT FOR (04)						· · · · ·	
			3556806	SH051			2026	US-183: BEGIN 7.75 MILES SOUTH OF US-270 AND EXT NORTH 7.75 MILES TO US-270UT FOR (04).		UT		\$30,849			\$154,245
DEWEY	22	05	3571106	US183		00 UTILITIES	2026			UT	\$174,400	\$43,600	\$	0 \$0	\$218,000
DEWEY	22	05	3571306	SH033	1.5	3 UTILITIES	2026	SH-33: BEGIN AT THE CUSTER C/L AND EXTEND NE 4.2 MILES TO US-270. UT FOR (04).		UT	\$174,400	\$43,600	\$	0 \$0	\$218,000
DEWEY TOTAL											\$1,344,196	\$336,049	\$	0 \$0	\$1,680,245
ELLIS	23	06	3574506	US060	5.2	24 UTILITIES	2026	US-60: BEGIN 2.0 MI EAST OF THE TEXAS S/L, EXTEND EAST 5.24 MI (0.5 MI EAST OF JCT US-283) (UT FOR 35745(04))		UT	\$400,000	\$100,000	\$	0 \$0	\$500,000
ELLIS	23	06	3574606	US060	6.4		2026	US-60: BEGIN 0.5 MI EAST OF JCT US-283, EXTEND 6.5 MI EAST TO JCT OF US-283 (EAST OF ARNETT) (ROW FOR 35746(04)		UT	\$400,000	\$100,000	Ś	0 \$0	\$500,000
ELLIS TOTAL									_		\$800,000	\$200,000		0 \$0	\$1,000,000
GARFIELD	24	04	3268812	US060	0.7	9 RIGHT OF WAY	2026	US-60: FROM JCT US-412 EXT NORTH APPROX .7 MI TO OAK AVE RW FOR (11)		RW	\$424,000	\$106,000	s	0 \$0	\$530,000
GARFIELD	24	04	3631605	US081		80 RIGHT OF WAY	2026	US-81: FROM JCT SH-51 EXT NORTH APPROX 17 MI TO SOUTHGATE DR. IN ENID ROW FOR (04)		RW	\$424,000	\$106,000	Ś	0 \$0	\$530,000
GARFIELD TOTAL	24	04	3031005	03081	10.0		2020			1.00	\$848,000	\$212,000			\$1,060,000
GARVIN			20072004	C11040		0 WIDEN, RESURFACE & BRIDGE	2026	SH-19: FROM 2.0 MILES NORTHEAST OF US-77, NORTHEAST THEN EAST 5.0 MILES							
	25	03	2967204	SH019			2026	US-177: FROM MURRAY COUNTY LINE, NORTH 5.5 MILES		PM	\$7,750,000	\$7,750,000	\$I	0 \$0	\$15,500,000
GARVIN	25	03	3187304	US177	5.5	WIDEN, RESURFACE & BRIDGE	2026				\$4,500,000	\$4,500,000	\$	0 \$0	\$9,000,000
GARVIN	25	03	3384406	SH029	4.3	30 UTILITIES	2026	SH-29: FROM S. HOWELL AVE IN WYNNEWOOD, EAST 4.3 MILES - UT FOR 33844(04)		UT	\$136,000	\$34,000	\$	0 \$0	\$170,000
GARVIN	25	03	3502006	US177	4.0		2026	US-177: FROM SH-19, NORTH 4.0 MILES TO MCCLAIN COUNTY LINE - UT FOR 35020(04)		UT	\$296,000	\$74,000	ş	0 \$0	\$370,000
GARVIN	25	03	3521805	SH019		4 RIGHT OF WAY	2026	SH-19: FROM 2.0 MILES EAST OF GRADY COUNTY LINE, EAST 3.2 MILES TO SH-59B - RW FOR 35218(04)		RW		\$29,000		0 \$0	\$145,000
GARVIN						IO RIGHT OF WAY		35218(04) SH-76: OVER RUSH CREEK, 1.1 MILES NORTH OF STEPHENS COUNTY LINE - RW FOR 36187(04)							
	25	03	3618705	SH076	0.4		2026			RW		\$10,000			\$50,000
GARVIN TOTAL								US-277: OVER SMITH CREEK 2.7 MIS. W. OF US-81			\$12,838,000	\$12,397,000	şı Şı	0 \$0	\$25,235,000
GRADY	26	07	3036404	US277	0.2	BRIDGE & APPROACHES	2026			PM	\$3,600,285	\$900,071	. \$I	0 \$0	\$4,500,356
GRADY	26	07	3516106	SH004	5.2	22 UTILITIES	2026	SH-4: FROM H.E. BAILEY TPK., N. 5.26 MIS. TO SH-37			\$80,000	\$20,000	\$	0 \$0	\$100,000
GRADY	26	07	3517005	SH092	10.4	O RIGHT OF WAY	2026	SH-92: FROM US-62, EXTEND N. 10.4 MIS. TO SECTION LINE E1260 RW FOR 35170(04)(07)		RW	\$2,496,000	\$624,000	\$	0 \$0	\$3,120,000
GRADY	26		3517009	SH092		6 RIGHT OF WAY	2026	SH-92: FROM SECTION LINE E1260, EXTEND N. 7.36 MIS. RW FOR 35170(08)		RW		\$200,000			\$1,000,000
GRADY	26		3517205	US081		50 RIGHT OF WAY	2020	US-81: AT SH 37 W. JCT. 1.4 MIS N. OF THE SH-37 E. JCT. IN MINCO RW FOR 35172(04)		RW		\$50,000	· · ·		\$250,000
								SH-37: FROM 0.83 MIS. W. OF SH-92, EXTEND E. 0.83 MIS.							
GRADY	26	07	3558405	SH037	0.8	33 RIGHT OF WAY	2026			RW		\$100,000			\$500,000
GRADY TOTAL								US 60: FROM 1.10 MILES EAST OF US-81, EXTEND EAST 8.0 MILES(ROW FOR 29838(04))			\$7,576,285	\$1,894,071	. \$	0 \$0	\$9,470,356
GRANT			2983805	US060		0 RIGHT OF WAY	2026	03 00. TROW 1.10 WILLS EAST OF 03-61, EXTEND EAST 6.0 WILLES (ROW FOR 29838(04))		RW	\$674,160	\$168,540	Ś	0 \$0	\$842,700



Image: state in the state	County	Co No	Div	ob Piece		ength Viles	FFY	JP Description	Fed Source	Prj Sfx	Fed Amt	State Amt	Other Amt	Advanced Construction	Total Amt
Image: state sta	RANT	27	04	2983806	US060	7.50 UTILITIES	2026	US 60: FROM 1.10 MILES EAST OF US-81, EXTEND EAST 8.0 MILES(UT FOR 29838(04))			\$848,000	\$212,000	\$0		\$1,060,000
Hand 27 8 3528 5901 0.00 1000	RANT	27	04	3333205	SH011		2026	SH-11: FROM US-81, EXTEND EAST 10 MILES TO SH-74 JUNCTION (ROW FOR JP 33332(04))		RW	\$424,000	\$106,000	\$0	\$0	\$530,000
Math	RANT	27	04	3519405	SH074	0.20 RIGHT OF WAY	2026	SH-74: OVER THE SALT FORK OF THE ARKANSAS RIVER APPROX. 3.15 MILES N OF GARF/GRANT C/L. (ROW FOR 04)		RW	\$448,699	\$112,175	\$0	\$0	\$560,874
NAME VICUAL	RANT	27	04	3519406	SH074	0.20 UTILITIES		SH-74: OVER THE SALT FORK OF THE ARKANSAS RIVER APPROX. 3.15 MILES N OF GARF/GRANT		UT	\$448,699	\$112,175	\$C	\$0	\$560,874
NAMEAL Part Book Disk	RANT TOTAL														\$3,554,448
Mach Matrix	ARMON	29	05	3496906	US062	0.20 UTILITIES	2026	US-62: AT THE WEST FORK OF SANDY CREEK, LOCATED 0.3 M EAST OF THE TEXAS STATE LINE. UT FOR (04).		UT	\$80,000	\$20,000	\$C	\$0	\$100,000
NARER So	ARMON	29	05	3497006	SH030	0.20 UTILITIES				UT	\$80,000	\$20,000	\$0	\$0	\$100,000
HARPR 00 00 2673 000 000000000000000000000000000000000000	ARMON TOTAL										\$160,000	\$40,000	\$0	\$0	\$200,000
NAME No	ARPER	30	06	2697315		0.00 BRIDGE PAINTING	2026			PM	\$20,000	\$80,000	\$0	\$0	\$100,000
NAME 30 66 2005 V 0.00000000000000000000000000000000000	ARPER	30	06	2697413		0.00 JOINT SEAL/REPAIR	2026			PM	\$20,000	\$80,000	\$0	\$0	\$100,000
NAME No O S O <td>ARPER</td> <td>30</td> <td>06</td> <td>2697513</td> <td></td> <td>0.00 BRIDGE WATER PROOF SEAL</td> <td>2026</td> <td>DISTRICT 6 BRIDGE SILANE (WATERPROOF SEAL)</td> <td></td> <td></td> <td>\$10,000</td> <td>\$40,000</td> <td>\$0</td> <td>\$0</td> <td>\$50,000</td>	ARPER	30	06	2697513		0.00 BRIDGE WATER PROOF SEAL	2026	DISTRICT 6 BRIDGE SILANE (WATERPROOF SEAL)			\$10,000	\$40,000	\$0	\$0	\$50,000
Handwers Bod Bit Bi	ARPER	30	06	2700519		0.00 SAFETY IMPROVEMENT	2026	DISTRICT SIX SAFETY IMPROVEMENTS (SITES TO BE DETERMINED)		PM	\$200,000	\$50,000	\$C	\$0	\$250,000
HASKELL 31 01 3282.06 SH07 0.30 UTHES 2006 SH17: OVER LONGTOW GREER, FROM 1.1S ML N. OF PITSBURG C/L, N. 3. ML UT OR 3282409 UT S580.00 S90.00 S90.00 <t< td=""><td>ARPER</td><td>30</td><td>06</td><td>3574305</td><td>US283</td><td>7.00 RIGHT OF WAY</td><td>2026</td><td>US-283: BEGIN AT JCT US-270, EXTEND NORTH 7.0 MI (THRU LAVERNE)(ROW FOR 35743(04))</td><td></td><td>RW</td><td>\$400,000</td><td>\$100,000</td><td>\$0</td><td>\$0</td><td>\$500,000</td></t<>	ARPER	30	06	3574305	US283	7.00 RIGHT OF WAY	2026	US-283: BEGIN AT JCT US-270, EXTEND NORTH 7.0 MI (THRU LAVERNE)(ROW FOR 35743(04))		RW	\$400,000	\$100,000	\$0	\$0	\$500,000
MASELL 13 01 32 a01 0.30 0.30 0.00	ARPER TOTAL	_									\$650,000	\$350,000	\$0	\$0	\$1,000,000
NAMEL No	ASKELL	31	01	3282406	SH071	0.30 UTILITIES	2026	SH-71: OVER LONGTOWN CREEK, FROM 1.15 MI. N. OF PITTSBURG C/L, N3 MI. UT FOR 32824(04)		UT	\$360,000	\$90,000	\$0	\$0	\$450,000
HUGHES 32 93 358584 SH02 4.00 WICEN & RESUMPACE 2026 SH27: FROM SH-9, NORTH CANADIAN RIVER PM S6,250,00	ASKELL	31	01	3380105	SH009	4.00 RIGHT OF WAY	2026	SH-9: FROM 1.0 MI E OF SH-2 JCT., EAST 4.0 MI		RW	\$3,200,000	\$800,000	\$0	\$0	\$4,000,000
HODENS 200 SSESSION SH02P 4.00 WINER & RESUMFACE 2026 Control PC PC SESSION	ASKELL TOTAL										\$3,560,000	\$890,000	\$0	\$0	\$4,450,000
IOHNSTON 35 03 3039204 SH078 4.00 WIDEN & RESUMFACE 2026 SH78: FROM 5.4 MI NORTH OF BRYAN COUNTY LINE, NORTH 4.0 MILES 58,800,000 \$2,200,000 \$0 \$00 JOHNSTON 35 03 3104704 SH048 1.00 WIDEN & RESUMFACE 2025 SH-75: FROM 5.4 MI NORTH OF BRYAN COUNTY LINE, NORTH 4.0 MILES PM \$5,800,000 \$52,200,000 \$50 \$50 JOHNSTON 35 03 343366 SH007 7.25 UTUTES 2026 SH-75:H1: FROM 1.3 MILES EAST OF MURRAY COUNTY LINE, SOUTH 7.2 MILES- UT FOR 3438(04) UT \$400,000 \$51,000,00 \$50 \$50 JOHNSTON 35 03 3617804 SH099 0.31 INFERSECT MODIF 2026 SH-27/8/48: FROM 5.4 MILES EAST OF SH-1, EAST AND NORTH 7.0 MILES TO MILBUR NORTH PM \$1,100,000 \$10,000 \$51,000,00 \$50 \$50 JOHNSTON 35 03 3621005 SH02 1.57 RGHT oF WAY 2026 FIF2/7/8/48: FROM 5.4 MILES EAST OF SH-1, EAST AND NORTH 7.0 MILES TO MILBUR NORTH RW \$1,400,000 \$31,000,000	UGHES	32	03	3585804	SH027	4.00 WIDEN & RESURFACE	2026	SH-27: FROM SH-9, NORTH 7.8 MILES TO NORTH CANADIAN RIVER		PM	\$6,250,000	\$6,250,000	\$0	\$0	\$12,500,000
JOHNSTON 35 03 3039204 SH07 4.00 WHEN & RESUMACE 2025 JOHNSTON 35 03 3104704 SH08 1.00 WHEN & RESUMACE 2026 H-48: FEOM 2.0 MLES NORTH OS H-7, NORTH 6.0 MLES PM SE8, 800,000 S57,850,000 S57,850,000 S57,850,000 S50,000 S50,000<	UGHES TOTAL										\$6,250,000	\$6,250,000	\$0	\$0	\$12,500,000
JOHNSION 35 03 310470 SH048 1.00 Meene Resonance 2026 Common	OHNSTON	35	03	3039204	SH078	4.00 WIDEN & RESURFACE	2026	SH-78: FROM 5.4 MI NORTH OF BRYAN COUNTY LINE, NORTH 4.0 MILES			\$8,800,000	\$2,200,000	\$0	\$0	\$11,000,000
JOHNSTON 35 63 343366 5H007 7.25 OLLINES 2026 Company of the second of the	OHNSTON	35	03	3104704	SH048	1.00 WIDEN & RESURFACE	2026	SH-48: FROM 2.0 MILES NORTH OF SH-7, NORTH 6.0 MILES		PM	\$7,850,000	\$7,850,000	\$C	\$0	\$15,700,000
JOHNSTON 35 03 3617804 SH09 0.11 INTERSET MODE 2026 PM S1,100,000 S1,100,000 S1,100,000 S1,100,000 S0 S0 JOHNSTON 35 03 3621005 SH022 1.57 Right OF WAY 2026 SH-22/78/48A: FROM 5.4 MILES EAST OF SH-1, EAST AND NORTH 7.0 MILES TO MILBURN NORTH RW S1,400,000 S350,000 S0 S0 S0 JOHNSTON TOTAL Strange Stra	OHNSTON	35	03	3433606	SH007	7.25 UTILITIES	2026	SH-7/SH-1: FROM 1.3 MILES EAST OF MURRAY COUNTY LINE, SOUTH 7.2 MILES - UT FOR 34336(04)		UT	\$400,000	\$100,000	\$C	\$0	\$500,000
JOHNSTON 35 03 362 003 SH022 1.57 REHT OF WAY 2026 CITY LIMITS - RW FOR 36210(04) RW S1,400,000 S350,000 S350,000 S00	OHNSTON	35	03	3617804	SH099	0.31 INTERSECT MODIF	2026	US-377: AT THE JUNCTION OF SH-22		PM	\$1,100,000	\$1,100,000	\$C	\$0	\$2,200,000
KAY 36 04 279790 USG0 1.80 UTILITIES 2026 USG0: FROM WAVERLY ST. IN PONCA CITY, EXT. E. 1.8 MILES TO THE US-177 JCT. (UT FOR 04) UT \$412,000 \$5103,000 \$600 \$600 KAY 36 04 2984004 SH011 0.0 BRIDGE & APPROACHES 2026 \$11: VER THOMPSON CREEK 4.5 MIS. E. OF THE GRANT C/L S1,744,000 \$436,000 \$436,000 \$600	OHNSTON	35	03	3621005	SH022	1.57 RIGHT OF WAY	2026			RW	\$1,400,000	\$350,000	\$0	\$0	\$1,750,000
KAY 36 04 2797906 US060 1.80 UILITIES 2026 Company 01 \$412,000 \$103,000 \$103,000 \$0 \$00 KAY 36 04 2984004 \$H01 0.00 BRIDGE & APPROACHES 2026 \$11: OVER THOMPSON CREEK 4.5 MIS. E. OF THE GRANT C/L Company \$11: AVER THOMPSON CREEK 4.5 MIS. E. OF THE GRANT C/L \$11: AVER THOMPSON CREEK 4.5 MIS. E. OF THE GRANT C/L \$11: AVER THOMPSON CREEK 4.5 MIS. E. OF THE GRANT C/L \$11: AVER THOMPSON CREEK 4.5 MIS. E. OF THE GRANT C/L \$11: AVER THOMPSON CREEK 4.5 MIS. E. OF THE GRANT C/L \$11: AVER THOMPSON CREEK 4.5 MIS. E. OF THE GRANT C/L \$11: AVER THOMPSON CREEK 4.5 MIS. E. OF THE GRANT C/L \$11: AVER THOMPSON CREEK 4.5 MIS. E. OF THE GRANT C/L \$11: AVER THOMPSON CREEK 4.5 MIS. E. OF THE GRANT C/L \$11: AVER THOMPSON CREEK 4.5 MIS. E. OF THE GRANT C/L \$11: AVER THOMPSON CREEK 4.5 MIS. E. OF THE GRANT C/L \$11: AVER THOMPSON CREEK 4.5 MIS. E. OF THE GRANT C/L \$11: AVER THOMPSON CREEK 4.5 MIS. E. OF THE GRANT C/L \$11: AVER THOMPSON CREEK 4.5 MIS. E. OF THE GRANT C/L \$11: AVER THOMPSON CREEK 4.5 MIS. E. OF THE GRANT C/L \$11: AVER THOMPSON CREEK 4.5 MIS. E. OF THE GRANT C/L \$11: AVER THOMPSON CREEK 4.5 MIS. E. OF THE GRANT C/L \$11: AVER THOMPSON CREEK 4.5 MIS. E. OF THE GRANT C/L \$11: AVER THOMPSON CREEK 4.5 MIS. E. OF THE GRANT C/L \$11: AVER THOMPSON CREEK 4.5 MIS. E. OF THOM CREEK 4.5 MIS. E. OF THE GRANT C/L \$11: AVER TH	OHNSTON TOTAL										\$19,550,000	\$11,600,000	\$0	\$0	\$31,150,000
KAY 36 04 2984004 SH011 0.0 BNDGE & APPROACHES 2026 Company State	AY	36	04	2797906	US060	1.80 UTILITIES	2026	US-60: FROM WAVERLY ST. IN PONCA CITY, EXT. E. 1.8 MILES TO THE US-177 JCT. (UT FOR O4)		UT	\$412,000	\$103,000	\$0	\$0	\$515,000
KAY 36 04 3180905 SH011 6.50 WIDE & RESURFACE 2026 PM \$3,270,000 \$3,270,000 \$3,270,000 \$3,270,000 \$3,270,000 \$3,270,000 \$3,270,000 \$3,000	AY	36	04	2984004	SH011	0.10 BRIDGE & APPROACHES	2026				\$1,744,000	\$436,000	\$C	\$0	\$2,180,000
KAY 36 04 3335105 SH011 3.91 RIGHT OF WAY 2026 NEW ALIGNMENT (NOW FOR JP 3335104)) RW \$872,699 \$218,175 \$0 \$0 KAY 36 04 3335106 SH011 3.91 UTILITIES 2026 SH-11: FROM ROCKY RIDGE ROAD, EXTEND EAST 3.91 MI TO GRANDVIEW DRIVE IN KAW CITY- UTILITIES \$100 <td>AY</td> <td>36</td> <td>04</td> <td>3180905</td> <td>SH011</td> <td>6.50 WIDEN & RESURFACE</td> <td>2026</td> <td></td> <td></td> <td>PM</td> <td>\$3,270,000</td> <td>\$3,270,000</td> <td>\$C</td> <td>\$0</td> <td>\$6,540,000</td>	AY	36	04	3180905	SH011	6.50 WIDEN & RESURFACE	2026			PM	\$3,270,000	\$3,270,000	\$C	\$0	\$6,540,000
KAY 36 04 3335106 SH011 3.91 Olilities 2026 NEW ALIGNMENT (UT FOR JP 33351(04)) UT \$872,699 \$218,175 \$0 \$0	AY	36	04	3335105	SH011	3.91 RIGHT OF WAY	2026			RW	\$872,699	\$218,175	\$0	\$0	\$1,090,874
	AY	36	04	3335106	SH011	3.91 UTILITIES	2026			UT	\$872,699	\$218,175	\$0	\$0	\$1,090,874
KAY 36 04 3340606 US060 6.50 UTILITIES 2026 US060 FROM GRANT CL, EXTEND EAST 6.5 MILES TO F35 (UT FOR JP 33406(04)) UT \$848,000 \$212,000 \$0 \$0	AY	36	04	3340606	US060	6.50 UTILITIES		US-60: FROM GRANT CL, EXTEND EAST 6.5 MILES TO I-35 (UT FOR JP 33406(04))		UT	\$848,000	\$212,000	\$0	\$0	\$1,060,000
KAY 36 04 3568004 US060 2.00 RESURFACE 2026 US-60: FROM I-35 EXT EAST TO TONKAWA \$2,333,945 \$583,486 \$0 \$0	AY	36	04	3568004	US060	2.00 RESURFACE	2026	US-60: FROM I-35 EXT EAST TO TONKAWA			\$2,333,945	\$583,486	\$C	\$0	\$2,917,431
KAY 36 04 362960 US177 8.00 RIGHT OF WAY 2026 US177; FROM JCT OF US-60; EXTEND NORTH 8 MILES RW \$872,000 \$218,000 \$0 \$0 \$0 \$0	АУ	36	04	3629606	US177	8.00 RIGHT OF WAY	2026	US-177; FROM JCT OF US-60; EXTEND NORTH 8 MILES		RW	\$872,000	\$218,000	\$C	\$0	\$1,090,000
KAY TOTAL \$11,225,343 \$5,258,836 \$0 \$0	AY TOTAL										\$11,225,343	\$5,258,836	\$0	\$0	\$16,484,179
KINGFISHER 37 04 2984904 US081 0.10 BRIDGE & APPROACHES 2026 US-81: NB & SB BRIDGES OVER THE UP RAILROAD 5.3 MIS. N. OF SH-33 \$\$3,162,358 \$\$12,649,513 \$\$0 \$\$0 \$\$0	INGFISHER	37	04	2984904	US081	0.10 BRIDGE & APPROACHES	2026	US-81: NB & SB BRIDGES OVER THE UP RAILROAD 5.3 MIS. N. OF SH-33				\$12,649,513	\$C	\$0	\$15,811,872
KINGFISHER 37 04 3181105 SH051 7.52 RIGHT OF WAY 2026 SH-51: FROM SH-132, EXTEND EAST TO US-81(ROW FOR 3181104) RW \$\$873,440 \$\$218,360 \$\$0 \$\$0 \$\$0 \$\$0 \$\$0 \$\$0 \$\$0 \$\$0 \$\$0 \$	INGFISHER	37	04	3181105	SH051	7.52 RIGHT OF WAY	2026	SH-51: FROM SH-132, EXTEND EAST TO US-81(ROW FOR 3181104)		RW	\$873,440	\$218,360	\$C	\$0	\$1,091,800



County	Co No	Div Job	Piece	HWY No	Length Miles	Proj Work Desc	FFY	JP Description	Fed Source	Prj Sfx	Fed Amt	State Amt	Other Amt	Advanced Construction	Total Amt
KINGFISHER	37	04	3377005	US081	4.70	RIGHT OF WAY	2026	US-81: FROM 0.5 MILES NORTH OF THE CANADIAN COUNTY LINE, EXTEND NORTH 4.7 MILES (ROW FOR 33770(04))		RW	\$2,544,000	\$636,000	\$0		\$3,180,000
KINGFISHER	37	04	3377006	US081	4.70			US-81: FROM 0.5 MILES NORTH OF THE CANADIAN COUNTY LINE, EXTEND NORTH 4.7 MILES (UT FOR 33770(04))		UT	\$800,000	\$200,000	\$0	\$0	\$1,000,000
KINGFISHER	37	04	3430605	SH003		RIGHT OF WAY		SH-3: FROM THE KINGFISHER COUNTY LINE, EXTEND EAST 8 MILES TO N2820 1 MI WEST OF KINGFISHER (ROW FOR 04)		RW	\$898,880	\$224,720	\$0	\$0	\$1,123,600
KINGFISHER	37	04	3430606	SH003	8.00			SH-3: FROM THE KINGFISHER COUNTY LINE, EXTEND EAST 8 MILES TO 1 MILE WEST OF .KINGFISHER (UT FOR 04)		UT	\$449,440	\$112,360	\$0	\$0	\$561,800
KINGFISHER	37	04	3498205	SH003		RIGHT OF WAY		SH-33: FROM 8 MILES EAST OF KINGFISHER/BLAINE C/L EXTEND EAST APPROX 7.2 MILES TO SH-81 (ROW FOR 04)		RW	\$898,880	\$224,720	\$C	\$0	\$1,123,600
KINGFISHER	37	04	3498206	SH003				SH-33: FROM 8 MILES EAST OF KINGFISHER/BLAINE C/L EXTEND EAST APPROX 7.2 MILES TO SH-81 (UT FOR 04)		UT	\$898,880	\$224,720	\$C	\$0	\$1,123,600
KINGFISHER	37	04	3567605	US081		RIGHT OF WAY		US-81: FROM THE CIMARRON RIVER S OF DOVER- EXT SOUTH APPX 5.5 MI TO AIRPORT RD APPX 0.2 NORTH OF KINGFISHER (RW FOR 04)		RW	\$424,000	\$106,000	\$C	\$0	\$530,000
KINGFISHER TOTAL											\$10,949,878	\$14,596,393	\$0	\$0	\$25,546,272
KIOWA	38	05	3423704	SH054	0.40	BRIDGE & APPROACHES	2026	SH-54: OVER EAST OTTER CREEK LOCATED 8.9 MILES NORTH OF US-62.		PM	\$2,423,815	\$605,954	\$0	\$0	\$3,029,769
KIOWA TOTAL											\$2,423,815	\$605,954	\$0	\$0	\$3,029,769
LATIMER	39	02	3185606	US270	6.38		2026	US-270: FROM 4.5 MI EAST OF PITTSBURG C/L, EXTEND EAST APPROX 6.38 MI UT FOR 31856(04)		UT	\$411,650	\$102,913	\$C	\$0	\$514,563
LATIMER	39	02	3560005	SH002	0.50	RIGHT OF WAY	2026	SH-2: OVER FOURCHE MALINE CREEK, 2.3 MI NORTH OF JCT US-270 RW FOR JP 35600(04)		RW	\$73,395	\$18,349	\$C	\$0	\$91,743
LATIMER TOTAL											\$485,045	\$121,261	\$0	\$0	\$606,306
LEFLORE	40	02	2421304	SH063	5.00	GRADE,DRAIN,BRIDGE & SURFACE	2026	SH-63: FROM JCT US-271 IN TALIHINA, EXTEND EAST 5.0 MI		PM	\$12,908,991	\$577,248	\$C	\$0	\$13,486,239
LEFLORE	40	02	3559705	SH083	0.50	RIGHT OF WAY	2026	SH-83: OVER COWSKIN CREEK, 7.55 EAST OF JCT US-59 RW FOR JP 35597(04)		RW	\$73,395	\$18,349	\$C	\$0	\$91,743
LEFLORE TOTAL											\$12,982,385	\$595,596	\$0	\$0	\$13,577,982
LINCOLN	41	3	3559005	SH018	6.35	RIGHT OF WAY	2026	SH-18: FROM US-62, NORTH 6.4 MILES TO SH-18B - RW FOR 35590(04)			\$480,000	\$120,000	\$C	\$0	\$600,000
LINCOLN	41	03	3559008	SH018	7.13	RIGHT OF WAY	2026	SH-18: FROM SH-18B, NORTH 7.1 MILES TO SH-66 - RW FOR 35590(07)		RW	\$520,000	\$130,000	\$0	\$0	\$650,000
LINCOLN	41	03	3617905	US177	0.02	RIGHT OF WAY	2026	US-177: OVER BELLCOW CREEK, 6.2 MILES NORTH OF SH-66 - RW FOR 36179(04)		RW	\$40,000	\$10,000	\$C	\$0	\$50,000
LINCOLN TOTAL											\$1,040,000	\$260,000	\$0	\$0	\$1,300,000
LOGAN	42	04	3430805	SH051	8.00	RIGHT OF WAY	2026	SH-51: FROM SH-74, EXTEND EAST 8 MILES TO APPX 2.5 MI WEST OF US-77 (ROW FOR 04)		RW	\$449,440	\$112,360	\$0	\$0	\$561,800
LOGAN	42	04	3430806	SH051	8.00		2026	SH-51: FROM SH-74, EXTEND EAST 8 MILES TO APPX 2.5 MI WEST OF US-77 (UT FOR		UT	\$449,440	\$112,360	\$0	\$0	\$561,800
LOGAN	42	04	3430906	SH051	2.87	7 UTILITIES	2026	SH-51: FROM 8 MILES EAST OF SH-74 N3120, EXTEND EAST TO US-77 (UT FOR 04)		UT	\$157,304	\$67,416	\$0	\$0	\$224,720
LOGAN	42	04	3498407	SH074	11.12	RIGHT OF WAY	2026	SH-74: FROM THE GARFIELD/LOGAN CL EXTEND SOUTH APPROX 8 MILES (ROW FOR 04)		PM	\$898,880	\$224,720	\$0	\$0	\$1,123,600
LOGAN	42	04	3580806	SH033	1.00		2026	SH-33: FROM 0.5 MI WEST OF BROADWAY ON SH-33, EXT EAST APPX 1 MILE. (UT FOR 04)		UT	\$424,000	\$106,000	\$0	\$0	\$530,000
LOGAN	42	04	3629506	SH074	9.95	RIGHT OF WAY	2026	SH-74: FROM WATERLOO RD; EXTEND NORTH TO SH-74 F		RW	\$1,744,000	\$436,000	\$0	\$0	\$2,180,000
LOGAN	42	04	3629507	SH074	9.95		2026	SH-74: FROM WATERLOO RD; EXTEND NORTH TO SH-74 F (RW FOR 04)		UT	\$848,000	\$212,000	\$0	\$0	\$1,060,000
LOGAN	42	04	3629705	SH074F	5.00	RIGHT OF WAY	2026	SH-74F: FROM JCT OF SH-74; EXTEND WEST TO CASHION, THEN NORTH TO JCT SH-33 RW FOR (04)		RW	\$424,000	\$106,000	\$0	\$0	\$530,000
LOGAN	42	04	3629806	SH105	7.90		2026	SH-105: FROM HENNEY ROAD APPROX 6 MILES FROM JCT OF SH-33; EXTEND EAST TO THE COUNTY LINE	(UT	\$424,000	\$106,000	\$0	\$0	\$530,000
LOGAN TOTAL											\$5,819,064	\$1,482,856	\$0	\$0	\$7,301,920
MAJOR	47	06	3428406	US060	3.82		2026	US-60: BEGIN JCT US-270 IN SEILING, EXTEND NORTH APPROX 4.5 MI TO JCT US-281 IN CHESTER (UT FOR 34284(04))		UT	\$400,000	\$100,000	\$0	\$0	\$500,000
MAJOR	47	06	3508306	US060	1.00			US-60: BEGIN APPROX 0.5 MILES WEST OF JCT SH-58, EXTEND EAST APPROX 1.0 MI (UT FOR 35083(04))		UT	\$200,000	\$50,000	\$C	\$0	\$250,000
MAJOR TOTAL											\$600,000	\$150,000	\$0	\$0	\$750,000
MARSHALL	48	02	2441006	SH199	5.00		2026	SH-199: FROM APPROX. 1.6 MI EAST OF JCT SH-99, EXTEND EAST APPROX. 5.0 MI UT FOR 24410(04)		UT	\$411,650	\$102,913	\$0	\$0	\$514,563
MARSHALL	48	02	2441106	SH199	4.97		2026	SH-199: FROM APPROX. 6.6 MI EAST OF JCT SH-99, EXTEND EAST APPROX. 5.3 MI UT FOR 24411(04)		UT	\$411,650	\$102,913	\$C	\$0	\$514,563
MARSHALL TOTAL											\$823,301	\$205,825	ŚO	\$0	\$1,029,126



County)iv J	ob Piece		ength Ailes	FFY JP Description	Fed Source	Prj Sfx	Fed Amt	State Amt	Other Amt	Advanced Construction	Total Amt
MAYES	49	08	3196304	US069	8.00 PAVEMENT REHABILITATION	US-69: PAVEMENT REHABILITATION FROM SH-20 EXTEND NORTH 8 MILES 2026			\$27,984,000	\$6,360,000	\$0		\$34,344,000
MAYES	49	08	3382306	SH082	1.98 UTILITIES	SH-82: FROM 2.82 MILES NORTH OF SH-20 EXTENDING NORTH TO SH-28 AND SH-28 2026		UT		\$23,801	\$0	\$0	\$119,006
MAYES	49	08	3386106	US069	3.50 UTILITIES	US-69: BEGIN AT THE MAYES C/L EXTEND NORTH 3.5 MILES 2026		UT	\$155,340	\$38,835	\$0	\$0	\$194,175
MAYES	49	08	3550704	SH020	0.11 SAFETY IMPROVEMENT	SH-20: AT CARBIDE RD 3.5 MILES EAST OF PRYOR 2026		PM	\$400,000	\$100,000	\$0	\$0	\$500,000
MAYES TOTAL									\$28,634,545		\$0		\$35,157,181
MCCLAIN	44	03	2957107	SH074	0.30 UTILITIES	SH-74: AT I-35, 2.8 MILES SOUTH OF CLEVELAND COUNTY LINE - UT FOR 29571(04) 2026		UT	\$40,000	\$10,000	\$0	\$0	\$50,000
MCCLAIN	44	03	3425206	SH076	4.50 UTILITIES	SH-76: FROM NORTH FORK OF WALNUT CREEK, NORTH 4.5 MILES TO SH-130 - UT FOR 34252(04) 2026		UT	\$400,000	\$100,000	\$0	\$0	\$500,000
MCCLAIN	44	03	3575205	SH039	3.10 RIGHT OF WAY	SH-39: FROM SH-24, EAST 3.1 MILES - RW FOR 35752(04) 2026		RW	\$160,000	\$40,000	\$0	\$0	\$200,000
MCCLAIN	44	03	3576905	SH059	7.99 RIGHT OF WAY	SH-59: FROM US-77, EAST 8.0 MILES - RW FOR 35769(04) 2026		RW		\$160,000	\$0		\$800,000
MCCLAIN TOTAL									\$1,240,000	\$310,000	\$0		\$1,550,000
MCCURTAIN	15	02	1740704	116070	GRADE,DRAIN,BRIDGE &	US-70: FROM 15.11 MI EAST OF BROKEN BOW EAST 0.59 MI							
MCCURTAIN	45		1742721	US070	0.59 SURFACE GRADE,DRAIN,BRIDGE &	2026 SH-3: FROM 17.55 MI EAST OF THE PUSHMATAHA C/L EAST 4.5 MI			\$4,000,000	\$1,000,000	\$0		\$5,000,000
MCCORTAIN	45	02	2440908	SH003	4.50 SURFACE GRADE,DRAIN,BRIDGE &	2026 US-259: FROM 8.25 MI N. OF JCT SH-3, EXTEND N. 4.00 MI			\$13,144,000	\$1,166,000	\$0	\$0	\$14,310,000
MCCURTAIN	45	02	3433304	US259	4.07 SURFACE	2026		FP	\$27,468,693	\$10,026,121	\$0	\$0	\$37,494,814
MCCURTAIN	45	02	3547106	US259	5.91 UTILITIES	US-259: FROM 0.34 MI NORTH OF JCT SH-3, EXTEND NORTH APPROX 5.9 MI UT FOR JP 35471(04) 2026		UT	\$800,000	\$200,000	\$0	\$0	\$1,000,000
MCCURTAIN TOTAL									\$45,412,693	\$12,392,121	\$0	\$0	\$57,804,814
MCINTOSH	46	01	3282204	US069	2.54 PAVEMENT REHABILITATION	US-69: FROM MCINTOSH/MUSKOGEE C/L, S. 2.5 MI. 2026		PM	\$3,769,834	\$942,459	\$0	\$0	\$4,712,293
MCINTOSH	46	01	3379304	SH009	0.70 BRIDGE & APPROACHES	SH-9: OVER UNNAMED CRK & WALLACE CRK 6.0 & 6.2 MI E OF JCT SH-52 2026			\$1,345,400	\$5,381,600	\$0	\$0	\$6,727,000
MCINTOSH	46	01	3434205	SH009	0.30 RIGHT OF WAY	SH-9: SLIDE REPAIR 1.0 MI E OF INDIAN NATION TURNPIKERW FOR 34342(04) 2026		RW	\$240,000	\$60,000	\$0	\$0	\$300,000
MCINTOSH TOTAL		_							\$5,355,234	\$6,384,059	\$0	\$0	\$11,739,293
MURRAY	50	07	2880204	US077	0.15 BRIDGE REHABILITATION	US-77: OVER HONEY CREEK, BEGIN APPROX. 5.0 MI N. OF CARTER C/L, EXTEND N. 0.15 MIS. 2026			\$1,519,464	\$379,866	\$0	\$0	\$1,899,330
MURRAY	50	07	3374405	IS035	3.21 RESURFACE	I-35: FROM MM 52.46 N. TO MM 59.85 2026		PM	\$9,517,782	\$2,379,445	\$0	\$0	\$11,897,227
MURRAY	50	07	3516205	US177	2.30 RIGHT OF WAY	US-177: FROM 8.9 MIS. N. OF THE CARTER C/L N. 2.3 MIS. RW FOR 35162(04) 2026		RW	\$640,000	\$160,000	\$0	\$0	\$800,000
MURRAY TOTAL		_						-	\$11,677,246	\$2,919,311	\$0	\$0	\$14,596,557
MUSKOGEE	51	01	3346205	SH010	1.89 RIGHT OF WAY	SH-10: FROM CR E0870 EXTEND NORTH APPROX. 1.89 MI. TO CR N4390 RD RW FOR 33462(04) 2026		RW		\$60,000	\$0	\$0	\$300,000
MUSKOGEE		01	3433406	IS040	0.35 UTILITIES	1-40: OVER ARKANSAS RIVER, BEGIN MP 290, E 1.0 MIUT FOR 34334(04) 2026		UT		\$60,000	\$0		\$300,000
MUSKOGEE	51	1	3619104		0.00 BRIDGE WATER PROOF SEAL	DISTRICT 1 BRIDGE FLOOD COAT		PM		\$200,000	\$0	· · · ·	\$200,000
MUSKOGEE TOTAL									\$480,000	\$320,000	\$0		\$800,000
NOBLE	52	04	2423712		0.00 JOINT SEAL/REPAIR	DISTRICT 4 - JOINT SEAL/REPAIR 2026		PM		\$100,000	\$0		\$500,000
NOBLE	52	04	2423816		JOINT SEAL/REPAIR	2026 DISTRICT 4 - DISTRICT WIDE BRIDGE WATERPROOF SEAL 2026			\$436,000	\$109,000	\$0		\$545,000
NOBLE	52	04	3386006		0.00 SIGNING	2020 DISTRICT WIDE: HIGHWAY SIGNING ENHANCEMENT 2026		PM		\$366,972	\$0		\$1,834,862
NOBLE	52	04	3515508		BRIDGE WATER PROOF SEAL	DISTRICT 4: DISTRICT WIDE SILANE		1.101	\$848,000	\$212,000	\$0		\$1,060,000
NOBLE					HIGHWAY SAFETY	DISTRICT WIDE STRIPING		DIA					
NOBLE	52		3565805		0.00 IMPROVEMENT HIGHWAY SAFETY	2026 DISTRICT WIDE: GUARDRAIL		PM		\$200,000	\$0	· · · ·	\$1,000,000
	52	04	3579307			2026 US-64: FROM CIMARRON TPK EAST RAMP, EXT EAST APPX 4 MILES TO SH-108 (ROW FOR 04)			\$872,000	\$218,000	\$0		\$1,090,000
NOBLE	52	04	3589505	US412	3.36 RIGHT OF WAY	2026		RW	, ,	\$106,000	\$0		\$530,000
NOBLE TOTAL						US-169: FROM 1.9 MI S OF US-60, N TO US-60			\$5,247,890	\$1,311,972	\$0	\$0	\$6,559,862
NOWATA	53	08	3381906	US169	1.89 UTILITIES	2026		UT	\$190,410	\$47,602	\$0	\$0	\$238,012



County	Co No Div	Job Piec	HWY No	Length Miles	FFY	JP Description	Fed Source	Prj Sfx	ed Amt	State Amt	Other Amt	Advanced Construction	Total Amt
NOWATA TOTAL									\$190,410	\$47,602	\$	\$0	\$238,012
OKFUSKEE	54 (03 12972	04 US075	4.30 WIDEN & RESURFACE	2026	US-75: FROM 4.2 MILES NORTH OF HUGHES COUNTY LINE, NORTH 4.3 MILES		PM	\$7,200,000	\$1,800,000	\$	\$0	\$9,000,000
OKFUSKEE	54 (31946	04 IS040	0.50 BRIDGE REHABILITATION	2026	I-40: OVER NORTH CANADIAN RIVER, 2.4 MILES EAST OF SEMINOLE COUNTY LINE (EASTBOUND AND WESTBOUND BRIDGES)		PM	\$2,560,000	\$640,000	\$	\$0	\$3,200,000
OKFUSKEE TOTAL									\$9,760,000	\$2,440,000	\$	\$0	\$12,200,000
OKLAHOMA	55 (09032	08 ISO35	0.50 INTERCHANGE	2026	I-35 @ THE I-240 JCT (PHASE IV)RECONST INTERCHG			\$21,721,520	\$21,721,520	\$	\$0	\$43,443,040
OKLAHOMA	55 (20330	08 ISO35	4.36 RIGHT OF WAY	2026	I-35: FROM FORT SMITH JCT, EXTEND NORTH 4.5 MILES TO I-44(ROW FOR 07).			\$448,699	\$112,175	\$	\$0	\$560,874
OKLAHOMA	55 (26422	05 ISO40	1.91 GRADE, DRAIN & SURFACE	2026	I-40: FROM MILE MARKER 171 EAST TO MILE MARKER 173.		FP	\$6,340,550	\$25,362,202	\$	\$0	\$31,702,752
OKLAHOMA	55 (28951	09 IS040	0.10 RIGHT OF WAY	2026	I-40: OVER I-44 5.3 MIS. E. OF THE CANADIAN C/L ("K" INTERCHANGE ULTIMATE). (ROW FOR 08)		RW	\$848,000	\$212,000	\$	\$0	\$1,060,000
OKLAHOMA	55	29143	08 ISO40	0.10 UTILITIES	2026	I-40: SCOTT STREET OVER EB & WB I-40 1.1 MIS. E. OF I-35 (UT FOR 04)		UT	\$898,880	\$224,720	\$	\$0	\$1,123,600
OKLAHOMA	55 (29846	06 ISO40	0.10 UTILITIES	2026	I-40: EB & WB OVER SUNNYLANE 1.9 MIS. E. OF I-35 (UT FOR 04)		UT	\$424,000	\$106,000	\$	\$0	\$530,000
OKLAHOMA	55 (04 31787	06 IS044	1.75 UTILITIES	2026	I-44: RECONSTRUCTION OF I-44 BETWEEN MAY AVE AND I-235 IN OKLAHOMACITY (UT FOR 04)		UT	\$800,000	\$200,000	\$	\$0	\$1,000,000
OKLAHOMA	55 (32882	19 SH152	1.80 RIGHT OF WAY		SH-152: EB & WB SH-152 FROM RR CROSSING 2600' EAST OF COUNCIL TO MERIDIAN INCLUDES INTERCHANGES AT MERIDIAN AND MACARTHUR (ROW FOR 15)		RW	\$388,991	\$97,248	\$	\$0	\$486,239
OKLAHOMA	55	04 33354	06 IS044	0.50 UTILITIES		I-44/SH-74/SH-66 INTERCHANGE, OPERATIONAL IMPROVEMENTS(UT FOR JP 33354(04))		UT	\$899,643	\$224,911	\$	\$0	\$1,124,554
OKLAHOMA	55 (04 33771	04 IS035	1.00 GRADE, DRAIN & SURFACE	2026	I-35: SOUTHBOUND BETWEEN MEMORIAL ROAD AND NE 122ND STREET, 4 MILES NORTH OF I-44/ 35 INTERCHANGE	-	РМ	\$5,319,200	\$1,329,800	\$	\$0	\$6,649,000
OKLAHOMA	55 (04 33774	06 IS035	5.28 UTILITIES		I-35: FROM SH-66, EXTEND NORTH 5.28 MILES TO THE LOGAN COUNTY LINE(UT FOR (04))		UT	\$436,720	\$109,180	ş	\$0	\$545,900
OKLAHOMA	55 (04 35193	06 IS040	0.20 UTILITIES	2026	I-40: EB & WB OVER SE 29TH IN MWC (UT FOR 04)		UT	\$218,175	\$54,544	ş	\$0	\$272,718
OKLAHOMA	55 (04 35749	05 ISO40	0.20 RIGHT OF WAY	2026	I-40: COUNCIL ROAD OVER APPROX 1.5 MILES EAST OF CANADIAN C/L(ROW FOR 04)		RW	\$448,699	\$112,175	ş		\$560,874
OKLAHOMA	55	36299	05 SH074	8.00 RIGHT OF WAY	2026	SH-74: FROM JCT OF SH-66 IN OKC; EXTEND NORTH 8 MILES TO MEMORIAL RD		RW	\$848,000	\$212,000	Ś		\$1,060,000
OKLAHOMA TOTAL							_		\$40,041,077	\$50,078,474	Ś	\$0	\$90,119,550
OSAGE	57 (20288	04 SH011	GRADE, DRAIN, BRIDGE &	2026	SH-11: FR BARNSDALL, EXTEND SOUTHEAST APPROX. 2.0 MILES			\$0		ş		
	57 0	J8 20288	U4 SHUII	2.00 SURFACE	2026	SH-11: FROM 2.0 MILES S.E. OF BARNSDALL EXTEND S.E. 3.75 MILES			\$0	\$9,850,142	\$	۶ <u>۵</u>	\$9,850,142
OSAGE	57	24265	04 SH011	3.75 WIDEN & RESURFACE	2026	US-64: AT DIAMOND HEAD RD APPROX. 0.5 MILES WEST OF SH-151			\$2,591,132	\$2,591,132	\$	\$0	\$5,182,264
OSAGE	57	36353	05 US064	1.31 RIGHT OF WAY	2026			RW	\$174,400	\$43,600	\$	\$0	\$218,000
OSAGE	57	36353	06 US064	1.31 UTILITIES	2026	US-64: AT DIAMOND HEAD RD APPROX. 0.5 MILES WEST OF SH-151		UT	\$87,200	\$21,800	\$		\$109,000
OSAGE TOTAL						US-60: OVER SPRING AND NEOSHO RIVER, 11.1 MI EAST OF US-69			\$2,852,732	\$12,506,674	\$	\$0	\$15,359,406
OTTAWA	58 (29610	06 US060	0.10 UTILITIES	2026			UT	\$106,886	\$26,722	\$	\$0	\$133,608
OTTAWA	58	33816	06 US060	1.74 UTILITIES		US-60: FROM 2.6 MILES NORTH OF THE DELAWARE CO LN EXTENDING NORTH TO US-59; US-59 FROM US-60 W EXT NORTH 0.17 MI		UT	\$238,012	\$59,503	\$	\$0	\$297,516
OTTAWA	58 (35030	06 SH137	6.31 UTILITIES	2026	SH-137: FROM US-60 TO SH-10		UT	\$82,330	\$20,583	\$		\$102,913
OTTAWA TOTAL					_				\$427,229	\$106,807	\$	\$0	\$534,036
PAWNEE	59 (08 24322	04 US064	2.30 GRADE,DRAIN,BRIDGE & SURFACE	2026	US-64: FROM APPROX. 4.2 MILES EAST OF SH-18 EAST 2.3 MILES			\$1,462,898	\$7,982,303	\$	\$0	\$9,445,200
PAWNEE	59	33825	06 SH018	6.31 UTILITIES	2026	SH-18: FROM THE CIMARRON TURNPIKE TO US-64		UT	\$109,180	\$54,590	\$		\$163,770
PAWNEE TOTAL									\$1,572,078	\$8,036,893	\$	\$0	\$9,608,970
PITTSBURG	61	28948	04 US069	GRADE,DRAIN,BRIDGE & 2.10 SURFACE	2026	US-59: BEGIN APPROX 2.5 MILES SOUTH OF INDIAN NATION TURNPIKE AND EXTEND NORTH APPROX 2.1 MILES			\$11,843,582	\$6,483,713	\$	\$0	\$18,327,294
PITTSBURG	61	34946	05 SH031	0.80 RIGHT OF WAY	2026	SH-31: OVER BLUE CREEK, 13.45 MI EAST OF JCT US-270 RW FOR 34946(04)		RW	\$178,020	\$21,980	\$		\$200,000
PITTSBURG TOTAL					_				\$12,021,602	\$6,505,693	\$	\$0	\$18,527,294
PONTOTOC	62	03 23284	17	0.00 BRIDGE PAINTING	2026	DISTRICT 3: BRIDGE PAINT PROJECTS DISTRICT 3: BRIDGE JOINT SEAL/REPAIR PROJECTS		PM	\$0	\$200,000	\$	\$0	\$200,000



County	Co No	Div Jo	ob Piece	HWY No	Length Miles Proj Work Desc	FFY	JP Description	Fed Source	Prj Sfx F	ed Amt	State Amt	Other Amt	Advanced Construction	Total Amt
PONTOTOC	62	03	3188004	SH001	1.41 BRIDGE & APPROACHES	2026	SH-1: OVER TWO UNNAMED CREEKS, 2.3 AND 2.8 MILES EAST OF HICKORY ST IN ROFF		PM	\$2,640,000	\$660,000	\$0	\$0	\$3,300,000
PONTOTOC	62	03	3823106		0.00 SAFETY IMPROVEMENT	2026	DISTRICT 3: SAFETY IMPROVEMENTS		PM	\$0	\$1,000,000	ŚC	\$0	\$1,000,000
PONTOTOC TOTAL										\$2,640,000	\$2,660,000	\$0		\$5,300,000
POTTAWATOMIE	63	03	3501604	SH003E	0.20 BRIDGE REHABILITATION	2026	SH-3E: OVER THE N. CANADIAN RIVER, 2.2 MILES EAST OF SH-18		PM	\$3,120,000	\$780,000	\$0	\$0	\$3,900,000
POTTAWATOMIE		03	3575906	SH102	1.94 UTILITIES		SH-102: FROM SH-270, NORTH 4.0 MILES TO US-62 - UT FOR 35759(04)		UT	\$360,000	\$90,000	\$0		\$450,000
POTTAWATOMIE		03	3576405	SH009A	3.54 RIGHT OF WAY	2026	SH-9A: FROM SH-3E, NORTH 3.5 MILES TO I-40 - RW FOR 35764(04)		RW	\$240,000	\$60,000	\$0		\$300,000
POTTAWATOMIE	63	03	3618605	US177	0.40 RIGHT OF WAY	2026	US-177: OVER LITTLE RIVER, 1.9 MILES NORTH OF SH-59B - RW FOR 36186(04)		RW	\$40,000	\$10,000	\$0	\$0	\$50,000
POTTAWATOMIE	63	03	3621608	SH270	2.21 RIGHT OF WAY	2026	SH-270: FROM 0.9 MILES WEST OF THE OKLAHOMA COUNTY LINE, EAST 3.1 MI - RW FOR 36216(04	.)	RW	\$600,000	\$150,000	\$0	\$0	\$750,000
POTTAWATOMIE TOTAL										\$4,360,000	\$1,090,000	\$0	\$0	\$5,450,000
PUSHMATAHA	64	02	2314421		0.00 BRIDGE WATER PROOF SEAL	2026	DISTRICT 2: DISTRICT WIDE SILANE PROJECTS (BRIDGE WATERPROOFING SEAL)		PM	\$0	\$50,000	\$0	\$0	\$50,000
PUSHMATAHA	64	02	2314522		0.00 BRIDGE PAINTING	2026	DISTRICT 2: MAINTENANCE - VARIOUS LOCATIONS(BRIDGE PAINTING)		PM	\$0	\$800,000	\$0	\$0	\$800,000
PUSHMATAHA	64	02	2314523		0.00 JOINT SEAL/REPAIR	2026	DISTRICT 2: BRIDGE MAINTENANCE - VARIOUS LOCATIONS (JOINT REPAIR)		PM	\$0	\$200,000	\$0	\$0	\$200,000
PUSHMATAHA	64	02	3387406	SH003	7.50 UTILITIES	2026	SH-3: FROM JCT. US-271, EXT. EAST APPROX 7.5 MI UT FOR 33874(04)		UT	\$87,200	\$21,800	\$0	\$0	\$109,000
PUSHMATAHA	64	02	3507805	US271	4.55 RIGHT OF WAY	2026	US-271: FROM CHOCTAW CL, EXTEND NORTH 4.55 MI RW FOR 35078(04)		RW	\$160,000	\$40,000	\$0	\$0	\$200,000
PUSHMATAHA TOTAL										\$247,200	\$1,111,800	\$0	\$0	\$1,359,000
ROGER MILLS	65	05	3570706	US283	5.30 UTILITIES	2026	US-283: BEGIN AT THE SH-47 NORTH JCT AND EXT N 5.3 MILES TO THE ELLIS C/L. UT FOR (04).		UT	\$174,400	\$43,600	\$0	\$0	\$218,000
ROGER MILLS TOTAL										\$174,400	\$43,600	\$0	\$0	\$218,000
ROGERS	66	08	1998311	SH412P	0.50 INTERCHANGE	2026	SH-412P: INTERCHANGE AT US-412, 5.37 MI EAST OF I-44		PM	\$9,817,864	\$4,472,583	\$0	\$0	\$14,290,447
ROGERS	66	08	3109304	US412	0.30 INTERCHANGE	2026	US-412: AT 265TH E AVE, APPROX. 2.8 MILES EAST OF I-44 JCT			\$10,176,000	\$2,544,000	\$0	\$0	\$12,720,000
ROGERS	66	08	3636904	US412	0.10 BRIDGE & APPROACHES	2026	US-412: AT 289TH E AVE. APPROX. 4.3 MILES EAST OF I-44 JCT.			\$4,363,495	\$1,090,874	\$0	\$0	\$5,454,369
ROGERS TOTAL										\$24,357,359	\$8,107,456	\$0	\$0	\$32,464,815
SEMINOLE	67	03	2328906	SH003E	8.00 UTILITIES	2026	SH-99: FROM 3.0 MILES SOUTH OF US-270, SOUTH 8.0 MI - UT FOR 23289(04)(13)		UT	\$800,000	\$200,000	\$0	\$0	\$1,000,000
SEMINOLE	67	03	3424706	US270	0.20 UTILITIES	2026	US-270: OVER UNNAMED CREEK, 0.6 MILES SOUTHEAST OF SH-56 - UT FOR 34247(04)		UT	\$40,000	\$10,000	\$0	\$0	\$50,000
SEMINOLE	67	03	3425106	SH059	0.20 UTILITIES	2026	SH-59: OVER UNNAMED CREEK, 1.0 MILE EAST OF US-270 - UT FOR 34251(04)		UT	\$40,000	\$10,000	\$0	\$0	\$50,000
SEMINOLE	67	03	3621309	SH056	7.57 RIGHT OF WAY	2026	SH-56: FROM 7.6 MILES SOUTH OF US-270, NORTH 7.6 MILES - RW FOR 36213(06)		RW	\$1,400,000	\$350,000	\$0	\$0	\$1,750,000
SEMINOLE TOTAL										\$2,280,000	\$570,000	\$0	\$0	\$2,850,000
SEQUOYAH	68	01	3056204	SH010A	4.36 GRADE, DRAIN & SURFACE	2026	SH-10A: FROM 2 MI. E. OF SH-10 JCT. EAST TO SH-100 JCT.		PM	\$11,200,000	\$2,800,000	\$0	\$0	\$14,000,000
SEQUOYAH	68	01	3379804	SH082	1.50 RESURFACE	2026	SH-82: FROM JCT. US-64 N 1.5 MI TO VIAN CITY LIMITS		PM	\$450,000	\$1,800,000	\$0	\$0	\$2,250,000
SEQUOYAH TOTAL										\$11,650,000	\$4,600,000	\$0	\$0	\$16,250,000
STEPHENS	69	07	2943811		0.00 JOINT SEAL/REPAIR	2026	DISTRICT 7: BRIDGE JOINT REPAIR		PM	\$0	\$800,000	\$0	\$0	\$800,000
STEPHENS	69	07	2965710	SH029	6.08 GRADE,DRAIN,BRIDGE & SURFACE	2026	SH-29: FROM 16.92 MILES E. OF US-81 EXTEND E. 6.08 MIS. TO THE GARVIN C/L.		PM	\$14,783,946	\$14,783,946	\$0	\$0	\$29,567,891
STEPHENS	69	7	3007810		0.00 BRIDGE WATER PROOF SEAL	2026	DISTRICT 7: BRIDGE WATER PROOF SEAL			\$0	\$80,000	\$0	\$0	\$80,000
STEPHENS	69	07	3007910		0.00 BRIDGE PAINTING	2026	DISTRICT 7: BRIDGE PAINTING		PM	\$0		\$0		\$1,200,000
STEPHENS TOTAL										\$14,783,946	\$16,863,946	\$0	\$0	\$31,647,891
TEXAS	70	06	3555811	SH136	4.88 RIGHT OF WAY	2026	SH-136: BEGINNING AT JCT US-64, EXTEND NORTH 4.88 MI (ROW FOR 35558(04))		RW	\$400,000	\$100,000	\$0	\$0	\$500,000
TEXAS	70	06	3574105	SH136	6.02 RIGHT OF WAY	2026	SH-136: BEGIN 4.88 MI NORTH OF JCT US-64, EXTEND NORTH 6.1 MI (ROW FOR 35741(04))		RW	\$400,000	\$100,000	\$0	\$0	\$500,000



County	Co No	Div J	ob Piece	HWY No	Length Miles	Proj Work Desc	FFY	JP Description	Fed Source	Prj Sfx	Fed Amt	State Amt	Other Amt	Advanced Construction	Total Amt
TEXAS	70	06	3574206	SH136	6.15	UTILITIES	2026	SH-136: BEGIN 10.9 MI NORTH OF JCT US-64, EXTEND NORTH 6.15 MI TO THE KANSAS S/L (UT FOR 35742(04))		UT	\$400,000	\$100,000	\$0	\$0	\$500,000
TEXAS TOTAL								3J742(04))			\$1,200,000				\$1,500,000
TULSA	72	08	2093105	US169	0.50	RIGHT OF WAY	2026	US-169: INTERCHANGE AT BROKEN ARROW EXPRESSWAY		RW	\$0	\$3,596,177	\$0	\$0	\$3,596,177
TULSA	72	08	2889606	US064	2.00	UTILITIES	2026	US-64: FROM SOUTH 161ST STREET EXTEND SE 1.85 MILES TO MINGO ROAD		PM	\$1,737,986	\$434,496	\$0	\$0	\$2,172,483
TULSA	72	08	3060204	US064	0.01	BRIDGE REHABILITATION	2026	US-64: OVER 177TH WEST AVE. EAST AND WESTBOUND, 3.6 MILES SE C/L		PM	\$917,431	\$229,358	\$0	\$0	\$1,146,789
TULSA	72	08	3107804	IS244	0.20	BRIDGE REHABILITATION	2026	I-244: AT UTICA AND LEWIS LOCATED 0.65 AND 1.2 MILES EAST OF I-444		PM	\$0	\$4,511,321	\$0	\$0	\$4,511,321
TULSA	72	08	3108004	US064	0.20	BRIDGE REHABILITATION	2026	US-64: OVER MAIN ST, 49TH W AVE, & 33RD W AVE LOCATED.3 MILES.3 MILES EAST JCT SH 97, 12.3 & 13.3 MI S-E OSAGE CO			\$4,173,748	\$1,043,437	\$0	\$0	\$5,217,184
TULSA	72	08	3108204	IS444	0.20	BRIDGE REHABILITATION	2026	I-444: AT DENVER AVENUE, LOCATED 0.7 MI E OF I-244		PM	\$2,063,103	\$515,776	\$0	\$0	\$2,578,879
TULSA	72	08	3109804	SH020	0.04	INTERSECTION MOD. & TRAF. SIGNALS	2026	SH-20: AT 145TH 0.5 MILES EAST OF US-169		PM	\$895,733	\$223,933	\$154,437	\$0	\$1,274,103
TULSA	72	08	3195804	SH011	0.20	BRIDGE REHABILITATION	2026	SH-11: OVER MEMORIAL DR. 4.44 MILES SE US-75			\$2,070,943	\$517,736	\$0	\$0	\$2,588,679
TULSA	72	08	3196004	US064	0.20	BRIDGE REHABILITATION	2026	US-64: OVER QUANAH AVENUE, 14.5 MILES SE OSAGE C/L		PM	\$871,849	\$217,962	\$0	\$0	\$1,089,811
TULSA	72	08	3196104	SH051	0.20	BRIDGE REHABILITATION	2026	SH-51: AT PEORIA AVE OVER SH-51, 0.4 MILES E OF I-444			\$1,695,698	\$423,925	\$0	\$0	\$2,119,623
TULSA	72	08	3270404	SH051	0.20	BRIDGE REHABILITATION	2026	SH-51: OVER 21ST STREET, 1.8 MILES EAST OF PEORIA AVE.		PM	\$0	\$1,834,862	\$0	\$0	\$1,834,862
TULSA	72	08	3422406	SH020	4.07	UTILITIES	2026	SH-20: EAST FROM SH-11 TO 0.09 MILES EAST OF US-75			\$253,981	\$63,495	\$0	\$0	\$317,476
TULSA	72	08	3422504	US075	3.45	PAVEMENT REHABILITATION	2026	US-75: FROM SH-20 EXTEND NORTH 3.45 MILES		PM	\$5,833,087	\$5,833,087	\$0	\$0	\$11,666,175
TULSA	72	08	3551306	US064	6.37	UTILITIES	2026	US-64: FROM SOUTH MINGO ROAD EXTEND EAST APPROX. 6.39 MILES TO WAGONER C/L			\$224,720	\$56,180	\$0	\$0	\$280,900
TULSA	72	8	3632904		0.00	BRIDGE PAINTING	2026	POWDER COATING MULTIPLE LOCATIONS WITHIN CITY OF TULSA			\$0	\$545,000	\$0	\$0	\$545,000
TULSA	72	8	3633004		0.00	BRIDGE PAINTING	2026	US-169 AND I-244:PAINT MULTIPLE LOCATIONS IN TULSA			\$0	\$545,000	\$0	\$0	\$545,000
TULSA	72	8	3632704		0.13	GRADE, DRAIN & SURFACE	2026	LANSING RD ALONG I-444			\$0	\$545,000	\$0	\$0	\$545,000
TULSA TOTAL											\$20,738,279	\$21,136,745	\$154,437	\$0	\$42,029,461
WAGONER	73	01	2974604	SH051	0.98	GRADE, DRAIN & SURFACE	2026	SH-51:FROM 6.8 MILES EAST OF SH-51/US-69 JCT. IN WAGONER, EAST 0.95 MILES		PM	\$1,962,348	\$490,587	\$0	\$0	\$2,452,935
WAGONER	73	01	3281904	SH051	4.30	WIDEN & RESURFACE	2026	SH-51:FROM SH-51/SH-16, EAST 4.3 MI.		PM	\$2,176,120	\$8,704,480	\$0	\$0	\$10,880,600
WAGONER	73	01	3282104	US069	3.66	PAVEMENT REHABILITATION	2026	US-69: FROM APPROX 1.45 MI N OF MUSKOGEE TURNPIKE, N 3.7 MI.		PM	\$16,800,000	\$4,200,000	\$0	\$0	\$21,000,000
WAGONER	73	01	3380604	SH051	0.99	MONEY ONLY		SH-51: FROM 0.45 MI. NORTH OF E. 111TH ST. ALONG SH-51, EXTEND NE 0.85 MI. TO INTERCHANGE OVER THE MUSKOGEE TURNPIKE (OTA LET) MU-MC-48		PM	\$800,000	\$200,000	\$0	\$0	\$1,000,000
WAGONER	73	01	3475304	US069	0.16	BRIDGE REHABILITATION	2026	US-69: BRIDGES OVER VERDIGRIS RIVER AND NB COAL CREEK		PM	1				\$1,131,887
WAGONER TOTAL					_				_		\$22,643,978	\$13,821,444	\$0	\$0	\$36,465,422
WASHINGTON	74	08	3196504	US060	3.71	GRADE, DRAIN & SURFACE	2026	US-60: FROM SH-123 E 3.71 MILES		PM	\$15,264,000	\$2,756,000	\$0	\$0	\$18,020,000
WASHINGTON TOTAL											\$15,264,000	\$2,756,000	\$0	\$0	\$18,020,000
WASHITA	75	05	3423804	SH054B	0.40	BRIDGE & APPROACHES	2026	SH-54B: AT AN UNNAMED CREEK LOCATED 2.6 M EAST OF SH-54.		PM	\$872,000	\$218,000	\$0	\$0	\$1,090,000
WASHITA	75	05	3542906	SH055	5.90	UTILITIES	2026	SH-55: BEGIN .54 MILES EAST OF SH-44 AND EXTEND EAST 5.9 MILES UT FOR (04)		UT	\$123,396				\$154,245
WASHITA TOTAL	_						_			_	\$995,396	\$248,849	\$0	\$0	\$1,244,245
WOODS	76	06	3106604	US281	7.90	WIDEN & RESURFACE	2026	US-281: BEGIN AT THE JCT SH-14, EXTEND EAST 7.9 MILES			\$12,069,385	\$5,430,615	\$0	\$0	\$17,500,000
WOODS	76	06	3584006	US281	6.93	UTILITIES	2026	US-281: BEGIN 0.07 MI NORTH OF THE JCT OF US-64, EXTEND NORTH 6.93 MI (UT FOR 35840(04))		UT		\$200,000			\$1,000,000
WOODS TOTAL							_		_	_	\$12,869,385	\$5,630,615	\$0	\$0	\$18,500,000
WOODWARD	77	06	3336104	SH034	0.80	GRADE, DRAIN & SURFACE	2026	SH-34: BEGIN AT JCT US-412, EXTEND NORTH 0.8 MI		PM	\$3,150,000	\$3,850,000	\$0	\$0	\$7,000,000



County	Co No	Div	Job Piece	HWY No	Length Miles	Proj Work Desc	FFY	JP Description	Fed Source	Prj Sfx	Fed Amt	State Amt	Other Amt	Advanced Construction	Total Amt
WOODWARD	77	06	3336108	SH034	0.80	CROSSING IMPR. & R/R SIGNALS	2026	BNSF RAILROAD SURFACE, DOT 014439M, MP 387.77		PN	1 \$88,000	\$22,000	\$0	\$0	\$110,000
WOODWARD	77	06	3427006	SH034	6.96	UTILITIES	2026	SH-34: BEGIN AT THE JCT US-60 IN VICI, EXTEND NORTH APPROX 8.0 MILES (UT FOR 34270(04))		U	T \$480,000	\$120,000	\$0	\$0	\$600,000
WOODWARD	77	06	3496706	SH034	4.20	UTILITIES		SH-34: BEGIN APPROX 8.0 MI NORTH OF JCT US-60, EXTEND NORTH APPROX 4.2 MI (UT FOR 34967(04))		U	T \$400,000	\$100,000	\$0	\$0	\$600,000
WOODWARD	77	06	3496806	SH034	5.22	UTILITIES	2026	SH-34: BEGIN AT THE JCT US-183, EXTEND SOUTH 5.22 MILES (UT FOR 34968(04))		U	T \$800,000	\$200,000	\$0	\$0	\$1,000,000
WOODWARD TOTAL											\$4,918,000	\$4,292,000	\$0	\$0	\$9,210,000
Grand Total											\$582,564,989	\$410,785,462	\$154,437	\$0	\$993,504,887

FFY2027 PROJECTS



County	Co No Div	Job Piece	HWY No	Length Miles	Proj Work Desc	FFY	JP Description	Approval Date	Funding Category	Fed Amt	State Amt	Other Amt	Adv fed Amt	Total Amt
STATEWIDE LINE ITEM	99	9 170493	13 R	R 0.00	CROSSING IMPR. & R/R SIGNALS	2027	FFY 2027 STIP: STATEWIDE RAIL CROSSING PROJECTS-PROTECTION DEVICES, CROSSING SURFACES, ADVANCE WARNING SIGNS, STRIPING, CLOSURES, ETC		STBG					
PROJECTS							,,,_,			\$8,000,000	\$I			\$8,000,000
										\$0	Şi	0 \$) \$0	\$0
	ST	ATEWIDE RAI		PROJECTS	i		FEDERAL FUNDS OBLIGATED BALANCE	\$8,000,00	4	\$0	\$0	\$0	\$0	\$0
	_			_			FEDERAL FUNDS REMAINING BALANCE FFY2027 STIP - STATEWIDE SMALL SCALE BRIDGE IMPROVEMENT- PAINTING	\$8,000,00	STBG			1		
STATEWIDE LINE ITEM PROJECTS	99	9 170503	13	0.00	BRIDGE REHABILITATION	2027	MINOR REPARS, SEAL COAT/WATERPROOFING, SILANE TREATMENT, ETC		3180	\$2,000,000	Şi	o \$	\$0	\$2,000,000
										\$2,000,000	şı Şi			\$2,000,000
							FEDERAL FUNDS OBLIGATED BALANCE	\$2,000,00		ÛÇ	ې	¢ ¢	<u>ې</u> ې	ŲÇ
	STATEW	IDE SMALL SO	CALE BRIDGI	IMPROVE	MENT		FEDERAL FUNDS REMAINING BALANCE	\$2,000,00	4	\$0	\$0	\$0	\$0	\$0
							FEDERAL FUNDS REMAINING BALANCE FFY 2027 STIP: STATEWIDE SMALL SCALE TRAFFIC SAFETY: SIGNING, INT MOD,	\$2,000,000	HSIP					
STATEWIDE LINE ITEM PROJECTS	99	9 170513	13	0.00	SAFETY IMPROVEMENT	2027	LIGHTING, INTERCONNECT SYSTEMS, GUARDRAIL, DELINEATION, ETC			\$12,000,000	Şi			\$12,000,000
									-	\$0	Şi	0 \$	\$0	\$0
	STAT	EWIDE SMAI	LL SCALE TR	AFFIC SAFE	тү		FEDERAL FUNDS OBLIGATED BALANCE	\$12,000,00	ס	\$0	\$0	\$0	\$0	\$0
							FEDERAL FUNDS REMAINING BALANCE	\$12,000,00					••	
STATEWIDE LINE ITEM PROJECTS	99	9 176633	3 ENHAI	N 0.00) ENHANCEMENT	2027	FFY 2027 STIP: STATEWIDE ENHANCEMENT, BICYCLE & PEDESTRIAN PATHS, SCENIC OR HISTORIC HIGHWAY PROGRAMS, LANDSCAPING, HISTORIC PRESERVATION, ETC		TAP	\$8,200,000	Şi	0 \$	D \$0	\$8,200,000
										\$0	Ş	0 \$) \$0	\$0
							FEDERAL FUNDS OBLIGATED BALANCE	\$8,200,00	D					
		STATEWID	E ENHANCE	MENT			FEDERAL FUNDS REMAINING BALANCE	\$8,200,00	5	\$0	\$0	\$0	\$0	\$0
STATEWIDE LINE ITEM PROJECTS	99	9 182623	80	0.00	MONEY ONLY	2027	FFY 2027 STIP: STATEWIDE LINE ITEM: RECREATIONAL TRAILS		ТАР	\$1,800,000	Şi	0 \$	\$0	\$1,800,000
										\$0	\$	0 \$	\$0	\$0
							FEDERAL FUNDS OBLIGATED BALANCE	\$1,800,00	D	60	40	60	40	40
	5	TATEWIDE R	ECREATION	AL TRAILS			FEDERAL FUNDS REMAINING BALANCE	\$1,800,00	þ	\$0	\$0	\$0	\$0	\$0
STATEWIDE LINE ITEM PROJECTS	99	9 197202	.8	0.00	RIGHT OF WAY CLEARANCE	2027	FFY 2027 STIP: R/W CLEARANCE: REMOVAL & DISPOSAL OF OBSTRUCTIONS ON PUBLIC R/W PRIOR TO UTILITY RELOCATION OR PROJECT STARTUP		STBG	\$1,000,000	Şi	0 \$	\$0	\$1,000,000
										\$0	Şi	0 \$	\$0	\$0
					-		FEDERAL FUNDS OBLIGATED BALANCE	\$1,000,00	ס	60	40	60	40	40
	514	TEWIDE RIGI	HI OF WAY	LLEARANC	E		FEDERAL FUNDS REMAINING BALANCE	\$1,000,00	D	\$0	\$0	\$0	\$0	\$0
STATEWIDE LINE ITEM PROJECTS	99	9 207802	27	0.00	RESURFACE	2027	FFY 2027 STIP:3R/3P (RDY, IN CONJUNCTION WITH FHWA, SIMPLE PAVEMENT PRESERVE & RESTORE (ASPHALT OVERLAY, STRIPE, SIGNING & GUARDRAILS		STBG	\$35,000,000	Şi	o \$	\$0	\$35,000,000
										\$0	\$	0 \$) \$0	\$0
							FEDERAL FUNDS OBLIGATED BALANCE	\$35,000,00	D					
		STATE	EWIDE 3R/3	Р			FEDERAL FUNDS REMAINING BALANCE	\$35,000,00	þ	\$0	\$0	\$0	\$0	\$0
STATEWIDE LINE ITEM PROJECTS	99	9 207812	27	0.00	JOINT SEAL/REPAIR	2027	FY 2027 STIP: 3B(BRIDGE) IN CONJUNCTION WITH FHWA-PREVENTIVE MAINTENANCE INCLUDING PAINT, JOINTS, BEARINGS & DECK REPAIR		NHPP	\$5,000,000	Şi	0 \$	\$0	\$5,000,000
										\$0	şi Şi			\$0
							FEDERAL FUNDS OBLIGATED BALANCE	\$5,000,00	2					
		STA	TEWIDE 3B				FEDERAL FUNDS REMAINING BALANCE	\$5,000,00	4	\$0	\$0	\$0	\$0	\$0
STATEWIDE LINE ITEM PROJECTS	99	9 210162	27	0.00	CONTRACT P.E. (AS OF 10/1/2013)	2027	FFY 2027 STIP: STATEWIDE PRELIMINARY ENGINEERING		STBG	\$31,000,000	Şi	o \$	50 \$0	\$31,000,000
										\$0	\$			\$0
							FEDERAL FUNDS OBLIGATED BALANCE	\$31,000,00	0					
	STA	TEWIDE PREL	IMINARY E	IGINEERIN	G		FEDERAL FUNDS REMAINING BALANCE	\$31,000,00	4	\$0	\$0	\$0	\$0	\$0
								\$51,000,000						



County	Co No Div	Job Piece		ength Proj Work Desc Viles	FFY	JP Description	Approval Date	Funding Category	Fed Amt	State Amt	Other Amt	Adv fed	Amt T	otal Amt
STATEWIDE LINE ITEM PROJECTS	99 9	2361227	CO BRGE	0.00 BRIDGE & APPROACHES	2027	STATEWIDE COUNTY BRIDGE PROGRAM FFY 2027		STBG	\$22,000,000		\$0	\$0	\$0	\$22,000,000
									\$0		\$0	\$0	\$0	\$0
						FEDERAL FUNDS OBLIGATED BALANCE	\$22,000,000	D	60	4.0	40		_	40
	STAT	EWIDE COUN	TY BRIDGE P	ROGRAM		FEDERAL FUNDS REMAINING BALANCE	\$22,000,000	D	\$0	\$0	\$0	Şi	D	\$0
STATEWIDE LINE ITEM	99 9	2361327	CO RD	0.00 GRADE, DRAIN, & SURFACE	2027	STATEWIDE COUNTY ROAD PROGRAM FFY 2027		STBG						
PROJECTS	33 3	2001027	00110		2027				\$6,000,000 \$0			\$0 \$0	\$0 \$0	\$6,000,000
						FEDERAL FUNDS OBLIGATED BALANCE	\$6,000,000	0	ŞU		50	ŞU	ŞŪ	\$0
	STAT	TEWIDE COUN	ITY ROAD PR	OGRAM		FEDERAL FUNDS OBLIGATED DALANCE	\$6,000,000	-	\$0	\$0	\$0	\$	D	\$0
STATEWIDE LINE ITEM						STATEWIDE SMALL CITY ROAD & BRIDGE PROGRAM FEY 2027	\$8,000,000	SRS						
PROJECTS	99 9	2361427	CT ST	0.00 GRADE, DRAIN, & SURFACE	2027				\$3,000,000		\$0	\$0	\$0	\$3,000,000
							1		\$0		\$0	\$0	\$0	\$0
				RIDGE PROGRAM		FEDERAL FUNDS OBLIGATED BALANCE	\$3,000,000	D	\$0	\$0	\$0	Şi	n	\$0
	STATEWIDES		OAD AND BE			FEDERAL FUNDS REMAINING BALANCE	\$3,000,000	D	ŞU	ŞU	ŞU	Ş.	5	ŞU
STATEWIDE LINE ITEM	99 9	2562527		0.00 SAFETY IMPROVEMENT	2027	FFY 2027: SAFE ROUTES TO SCHOOL: DESIGN, DEVELOPMENT, & CONSTRUCTION & EDUCATIONAL PROGRAMS STATEWIDE		STBG						
PROJECTS	55 5	2502527			2027	CONSTRUCTION & EDUCATIONAL PROGRAMS STATEWIDE			\$1,800,000		\$0	\$0	\$0	\$1,800,000
									\$0		\$0	\$0	\$0	\$0
	STA	TEWIDE SAFE	ROUTES TO	SCHOOL		FEDERAL FUNDS OBLIGATED BALANCE	\$1,800,000	D	\$0	\$0	\$0	Ś	D	\$0
	•					FEDERAL FUNDS REMAINING BALANCE	\$1,800,000	D	,,,	,.	<i>4.</i>	· · ·	-	<i>v</i> ·
STATEWIDE LINE ITEM PROJECTS	99 9	3102427		0.00 RIGHT OF WAY	2027	FFY-2027 STATEWIDE R/W ACQUISITION & UTILITY RELOCATION ESTIMATED COST \$750,000 OR LESS (FOR PROJECTS NOT IN THE STIP)		NHPP	\$3,500,000		\$0	\$0	\$0	\$3,500,000
									\$0		\$0	\$0	\$0	\$0
	CTATEMEDE					FEDERAL FUNDS OBLIGATED BALANCE	\$3,500,000	D	ćo	ćo	¢0	¢		¢0
	STATEWIDE	R/W ACQUISI	HON & UTIL	ITY RELOCATION		FEDERAL FUNDS REMAINING BALANCE	\$3,500,000	D	\$0	\$0	\$0	Şi	U	\$0
STATEWIDE LINE ITEM	99 9	3330727		0.00 A.D.A. COMPLIANCE	2027	FFY 2027 STIP: STATEWIDE A.D.A. PROJECTS FOR COMPLIANCE		STBG	45 000 000		40	ćo.	to.	Á5 000 000
PROJECTS									\$5,000,000 \$0			\$0 \$0	\$0 \$0	\$5,000,000 \$0
						FEDERAL FUNDS OBLIGATED BALANCE	¢5 000 000		ŞU		50	ŞU	ŞU	ŲĘ
		STATEWIDE A	.D.A. PROJE	стѕ			\$5,000,000	-	\$0	\$0	\$0	\$	D	\$0
STATEWIDE LINE ITEM						FEDERAL FUNDS REMAINING BALANCE FFY 2027 STIP: PROJECTS FOR INTELLIGENT TRANSPORTATION SYSTEM	\$5,000,000	STBG						
PROJECTS	99 9	3330827		0.00 ITS MAINTENANCE & OPERATIONS	2027	ACTIVITIES			\$5,000,000		\$0	\$0	\$0	\$5,000,000
									\$0		\$0	\$0	\$0	\$0
						FEDERAL FUNDS OBLIGATED BALANCE	\$5,000,000	D	60	40	40		_	40
	STATEWIDE	INTELLIGENT	TRANSPORT	TATION SYSTEM		FEDERAL FUNDS REMAINING BALANCE	\$5,000,000	D	\$0	\$0	\$0	Şi	J	\$ 0
STATEWIDE LINE ITEM	99 9	3633108		0.00 ELECTRIC VEHICLE CHARGING STATION	2027	FFY 2027 NATIONAL ELECTRIC VEHICLE INFRASTRUCTURE APPORTIONMENT		STBG	\$14,000,000		\$0	\$0	\$0	\$14,000,000
PROJECTS									\$0		\$0	\$0	\$0	\$0
PROJECTS								1						
	ATEWIDE ELEC		CHARGING	STATION BUILDOUT		FEDERAL FUNDS OBLIGATED BALANCE	\$14,000,000	D	\$0	\$0	\$0	Ś	D	\$0
	ATEWIDE ELEC		CHARGING			FEDERAL FUNDS OBLIGATED BALANCE FEDERAL FUNDS REMAINING BALANCE	\$14,000,000	4	\$0	\$0	\$0	Şi	0	\$0
				STATION BUILDOUT				4	\$0 \$164,300,000	\$0	\$0	\$	D	\$0



County	Co No Div	J	ob Piece	HWY No	Length Miles	Proj Work Desc	FFY JP Description	Fed Source	Prj Sfx	ed Amt	State Amt	()ther Amt	vanced nstruction	Total Amt
ADAIR	01	01	3346106	US059	4.83	UTILITIES	US-59: FR APPROX 200' N OF SHELL BRANCH CRK, N APPROX 4.83 MI TO WESTVILLE UT FOR 2027 33461(04)	Jource	UT	\$2,000,000	\$500,000	\$0	so	\$2,500,000
ADAIR	01	01	3438305			RIGHT OF WAY	US-59: FROM SALEM RD.4.8 MI SOUTH OF SH-100, EXTEND N 4.75 MIRW FOR 34383(04) 2027		RW	\$800,000	\$200,000	\$0	\$0	
ADAIR TOTAL	01	01	5438505	03059	4.75		2027		RVV	\$2,800,000	\$200,000	\$0 \$0	\$0 \$0	
ALFALFA	02	06	3426904	US064	6.40	WIDEN & RESURFACE	US-64: BEGIN APPROX 7.4 MI EAST OF THE JCT SH-8, EXTEND EAST APPROX 6.4 MI TO THE G	ANT		\$12,000,000	\$3,000,000	\$0	\$0	
ALFALFA TOTAL	02	06	5420904	03064	6.40		2027 _{C/L}			\$12,000,000	\$3,000,000	\$0 \$0	\$0 \$0	
ΑΤΟΚΑ	02	02	2520005	115050	4.05	RIGHT OF WAY	US-69: FROM 6.8 MI N. OF JCT. SH-7W., EXTEND N. 1.85 MI THRU STRINGTOWN RW FOR							
АТОКА	03	02	3520005				2027 35200(04) SH-7: FROM JOHNSTON CL, EXTEND EAST APPROX 6.0 MI UT FOR JP 35453(04)		RW	\$400,000	\$100,000	\$0	\$0	
	03	02	3545306	SH007		UTILITIES	2027 US-69: NB/SB AT E FREDS FISH CAMP INTERSECTION IMPROVEMENTS		UT	\$490,500	\$54,500	\$0	\$0	
ATOKA	03	02	3837604		0.02	INTERSECT MODIF	2027		PM	\$763,000	\$327,000	\$0	\$0	
ATOKA TOTAL							US-270: OVER BEAVER RIVER, 5.9 MIILES SOUTH OF JCT US-64			\$1,653,500	\$481,500	\$0	\$0	
BEAVER	04	06	3394704	US270	0.25	BRIDGE REHABILITATION	2027		PM	\$1,600,000	\$400,000	\$0	\$0	\$2,000,000
BEAVER	04	06	3427104	US064	8.00	WIDEN & RESURFACE	US-64: BEGIN APPROX 6.0 MILES EAST OF JCT US-83, EXTEND EAST APPROX 8.0 MILES 2027			\$12,000,000	\$3,000,000	\$0	\$0	\$15,000,000
BEAVER	04	06	3573906	US270	7.21	UTILITIES	US-270: BEGIN 8.0 MI SOUTH OF JCT US-64, EXTEND SOUTH 7.21 MI (UT FOR 35739(04)) 2027		UT	\$400,000	\$100,000	\$0	\$0	\$500,000
BEAVER	04	06	3574006	US270	4.95	UTILITIES	US-270: BEGIN 15.21 MI SOUTH OF JCT US-64, EXTEND SOUTH 4.95 MI TO JCT SH-03 (UT FOR 35740(04))		UT	\$400,000	\$100,000	\$0	\$0	\$500,000
BEAVER	04	06	3577504	US083	0.56	INTERSECT MODIF	US-83: AT JCT SH-3 2027			\$1,281,000	\$219,000	\$0	\$0	\$1,500,000
BEAVER TOTAL										\$15,681,000	\$3,819,000	\$0	\$0	\$19,500,000
BECKHAM	05	05	3426304	US283	1.00	WIDEN & RESURFACE	US-283: BEGIN 350' NORTH OF SH-6 JCT AND EXTEND NORTH 3.3 MILES.		PM	\$5,784,480	\$1,446,120	\$0	\$0	\$7,230,600
BECKHAM	05	05	3506104	SH006	5.20	WIDEN, RESURFACE & BRIDGE	SH-6: BEGIN 5.6 MILES EAST OF SH-152 AND EXT EAST 5.2 MILES TO US-283. 2027		PM	\$2,383,463	\$9,533,852	\$0	\$0	\$11,917,315
BECKHAM	05	05	3614006	IS040	0.31	UTILITIES	I-40: SOUTH FRONTAGE ROAD OVER TIMBER CREEK AND OVERFLOW, 2.7 & 2.8 MILES EAST C 2027 EAST I-40B JCT IN SAYRE. UT FOR (04)	F	UT	\$43,600	\$10,900	\$0	\$0	\$54,500
BECKHAM	05	05	3614105	IS040B	0.20	RIGHT OF WAY	1-40B: OVER W FORK OF ELK CR, 4.0 MILES NE OF THE WEST I-40 JCT IN ELK CITY. RW FOR (04 2027		RW	\$16,000	\$4,000	\$0	\$0	\$20,000
BECKHAM TOTAL										\$8,227,543	\$10,994,872	\$0	\$0	
BRYAN	07	02	3387006	US069	4.50	UTILITIES	US-69: FROM APPROX 4.25 MI NORTH OF THE OK/TX STATE LINE, EXT NORTH APPROX 4.5 M 2027 FOR 33870(04)	UT	UT	\$0	\$1,090,000	\$0	\$0	\$1,090,000
BRYAN	07	02	3387104	US069	0.70	BRIDGES & APPROACHES	US-69: NORTHBOUND & SOUTHBOUND OVER W ARKANSAS ST., KIAMICHI R.R. & MAIN ST., 2027 & 3.88 N JCT US-69 BUS	1.77		\$15,804,887	\$831,836	\$0	\$0	\$16,636,723
BRYAN	07	02	3518604	US070	0.50	GRADE, DRAIN & SURFACE	US-70: RAMPS AT EAST MAIN STREET IN DURANT, APPROX 3.0 MI EAST OF SH-78 2027		PM	\$2,176,406	\$544,101	\$0	\$0	\$2,720,507
BRYAN TOTAL										\$17,981,293	\$2,465,938	\$0	\$0	\$20,447,230
CADDO	08	07	3517105	SH008	0.50	RIGHT OF WAY	SH 8: AT PETREE ROAD 1.0 MIS. S. OF US 62 RW FOR 35171(04) 2027			\$160,000	\$40,000	\$0	\$0	\$200,000
CADDO	08	07	3569106	US281		UTILITIES	US-281: OVER WILDCAT & FLAT DRAW CREEKS, APPROX. 0.52 MIS. & 0.64 MIS. W. OF JCT US 2027 281/SH-152E		UT	\$720,000	\$180,000	\$0	\$0	
CADDO	08	07	3569206	US281		UTILITIES	US-281: OVER MEDICINE CREEK, APPROX. 2.64 MIS. W. OF JCT US-281/SH-152E UT FOR 3569	!(04)	UT	\$720,000	\$180,000	\$0	\$0	
CADDO	08	07	3569306	SH037		UTILITIES	SH-37: OVER BUGGY CREEK, APPROX. 0.80 MIS. S. OF CANADIAN C/L UT FOR 35693(04) 2027		UT	\$360,000	\$90,000	\$0	\$0	
CADDO	08	07	3614205	15040		RIGHT OF WAY	140: SOUTH FRONTAGE ROAD OVER UNNAMED CR, 1.3 MILES E OF THE CUSTER C/L. RW FOF	(04)	RW	\$16,000	\$90,000	\$0	\$0	
CADDO TOTAL	00	0/	5514205	13040	0.20					\$1,976,000	\$494,000	\$0	\$0 \$0	
CANADIAN	09	04	3843804	IS040	0.50	GRADE, DRAIN & SURFACE	I-40: GARTH BROOKS BLVD AND I-40 INTERCHANGE RAMPS		PM	\$0	\$3,542,500	\$0	\$0	
CANADIAN TOTAL	09	04	3843804	15040	0.50		2027		PIVI	\$0 \$0		\$0 \$0	\$0 \$0	
CARTER	10	07	3569504	IS035	7,45	PAVEMENT REHABILITATION	I-35: FROM 0.31 MIS. N. OF US-70W, EXTEND N. 7.45 MIS. 2027		PM	\$2,800,000	\$700,000	\$0	\$0	
CARTER	10	07	3569604	15035		PAVEMENT REHABILITATION	1-35: FROM 7.76 MIS. N. OF US-70W, EXTEND N. 7.00 MIS. 2027		PM	\$2,720,000	\$680,000	\$0	\$0	
CARTER TOTAL	10	0,	55055004	13033	0.44					\$5,520,000	\$1,380,000	\$0	\$0 \$0	
CHEROKEE	11	01	2802904	SH100	0.57	BRIDGE & APPROACHES	SH-100: OVER DRY CREEK, 0.5 MILES EAST OF JCT SH-82 2027		PM	\$8,758,466	\$2,189,617	\$0	\$0 \$0	\$10,948,083
CHEROKEE	11	01	3151204	PK RD		RESURFACE	STATE PARK ROAD JUST SOUTH OF JCT SH-100/SH-82 & EXTENDING WEST APPROX 0.3 MILE.		PM	\$0,758,488	\$100,000	\$0	\$0	
	11	01	5151204	FKRD	0.32		2027		FIVI	ŞŪ	\$100,000	οÇ	ŞU	\$100,000



County	Co No Div	L	ob Piece	HWY No	Length Miles Proj Work Desc	FFY	JP Description	Fed Source	Prj Sfx F	ed Amt	State Amt	Other Amt	Advanced Construction	Total Amt
CHEROKEE	11	01	3346306	SH080	0.50 UTILITIES	2027	SH-80: FROM JCT SH-251A N. APPROX5 MI. UT FOR 33463(04)		UT	\$100,000	\$25,000	\$0		\$125,000
CHEROKEE	11	01	3435104	SH082	4.59 RESURFACE	2027	SH-82: BEGIN AT S. INDIAN RD. IN PETTIT, EXTEND N 4.6 MI TO US-62 JCT.		PM	\$2,378,228	\$594,557	\$0	\$0	\$2,972,785
CHEROKEE	11	01	3437405	SH100		2027	SH-100: FROM 0.75 MI N OF SH-82 JCT., EXTEND E 3.1 MI TO CRS585 RDRW FOR 34374(04)		RW	\$3,200,000	\$800,000	\$0	\$0	\$4,000,000
CHEROKEE TOTAL										\$14,436,694	\$3,709,174	\$0	\$0	\$18,145,868
СНОСТАЖ	12	02	3500906	US271	0.37 UTILITIES	2027	US-271: OVER THE RED RIVER & CO RD AT THE OK/TX STATELINE UT FOR 35009(04)		UT	\$41,132	\$10,283	\$0	\$0	\$51,415
сностаw	12	02	3507706	US271	8.00 UTILITIES	2027	US-271: FROM JCT US-70, EXTEND NORTH 8.0 MI TO THE PUSHMATAHA CL UT FOR 35077(04)		UT	\$164,528	\$41,132	\$0	\$0	\$205,660
сностаw	12	02	3560705	SH093	0.50 RIGHT OF WAY	2027	SH-93: OVER FRAZIER CREEK, 11.7 MI NORTH OF JCT US-70 RW FOR JP 35607(04)		RW	\$80,000	\$20,000	\$0	\$0	\$100,000
сностаw	12	02	3842004	US271	0.06 INTERSECT MODIF	2027	US-271: NB/SB AT E 2120 RD JCT INTERSECTION IMPROVEMENTS		PM	\$872,000	\$218,000	\$0	\$0	\$1,090,000
CHOCTAW TOTAL										\$1,157,660	\$289,415	\$0	\$0	\$1,447,075
CIMARRON	13	06	1333723	US287	GRADE,DRAIN,BRIDGE & 4.43 SURFACE	2027	US-287: BEGIN APPROX 13.28 MILES N OF VAN BUREN ST IN BOISE CITY, EXTEND NORTH APPROX 4.5 MILES			\$2,483,000	\$16,017,000	\$0	\$0	\$18,500,000
CIMARRON	13	06	3436704	US056	0.40 BRIDGE REHABILITATION	2027	US-56: OVER THE BNSF RAILROAD, 0.2 MILES WEST OF JCT US-287		PM	\$2,320,000	\$580,000	\$0	\$0	\$2,900,000
CIMARRON TOTAL										\$4,803,000	\$16,597,000	\$0	\$0	\$21,400,000
CLEVELAND	14	03	3338105	IS044	5.01 RIGHT OF WAY	2027	I-44: FROM OKLAHOMA COUNTY LINE, SOUTH 5.0 MILES TO CANADIAN RIVER BRIDGE - RW FOR 33381(04)		RW	\$3,200,000	\$800,000	\$0	\$0	\$4,000,000
CLEVELAND TOTAL										\$3,200,000	\$800,000	\$0	\$0	\$4,000,000
COAL	15	03	3215904	US075	0.50 BRIDGE & APPROACHES	2027	US-75: OVER BLACK CREEK, 6.5 MILES NORTH OF SH-3			\$2,160,000	\$540,000	\$0	\$0	\$2,700,000
COAL TOTAL										\$2,160,000	\$540,000	\$0	\$0	\$2,700,000
COMANCHE	16	07	3042704	SH058	6.40 GRADE,DRAIN,BRIDGE & SURFACE	2027	SH-58: FROM SH-49 NW 6.4 MIS.			\$0	\$19,381,730	\$0	\$0	\$19,381,730
COMANCHE	17	08	3517606	SH017	6.47 UTILITIES	2027	SH-17: FROM CYPRESS LANE ON THE E. SIDE OF ELGIN E. 6.47 MIS. TO SH-65 UT FOR 35176(04)			\$2,329,200	\$582,300	\$0	\$0	\$2,911,500
COMANCHE TOTAL										\$2,329,200	\$19,964,030	\$0	\$0	\$22,293,230
CRAIG	18	08	3269604	SH082	0.09 INTERSECT MODIF	2027	SH-82: AT JUNCTION OF US-60, 5 MILES E OF VINITA			\$2,064,016	\$516,004	\$0	\$0	\$2,580,019
CRAIG	18	08	3382806	US060	7.25 UTILITIES	2027	US-60: FROM 0.67 MILES EAST OF SH-2 EXTENDING EAST 7.23 MILES.		UT	\$1,897,826	\$47,446	\$0	\$0	\$1,945,272
CRAIG	18	08	3627605	SH002	8.00 RIGHT OF WAY	2027	SH-2: FROM APPROX 2 MILES NORTH OF US-60 EXTEND NORTH 8 MILES.		RW	\$240,000	\$60,000	\$0	\$0	\$300,000
CRAIG TOTAL										\$4,201,842	\$623,450	\$0	\$0	\$4,825,291
CREEK	19	08	2413104	SH016	4.50 GRADE, DRAIN & SURFACE	2027	SH-16: FROM 1.0 MILE EAST OF JCT. SH-48N, EAST 4.5 MILES			\$4,627,358	\$4,627,359	\$0	\$0	\$9,254,717
CREEK	19	08	2442504	US075A	5.50 WIDEN, RESURFACE & BRIDGE	2027	US-75A: APPROX. 0.34 MI. NORTH OF THE OKMULGEE C/L NORTH APPROX 5.5 MILES, TO KIEFER			\$8,428,785	\$2,107,196	\$0	\$0	\$10,535,981
CREEK	19	08	2889004	SH066	3.14 GRADE, DRAIN & SURFACE	2027	SH-66: FROM EAST OF DEPEW, EAST TO THE BRISTOW CITY LIMITS			\$8,720,000	\$2,289,000	\$0	\$0	\$11,009,000
CREEK	19	08	2968204	SH016	0.10 BRIDGE & APPROACHES	2027	SH-16: OVER SAND CREEK, 0.7 MILES EAST OF THE JCT. SH-48			\$3,291,321	\$822,830	\$0	\$0	\$4,114,151
CREEK	19	08	2982904	SH099	0.10 BRIDGE & APPROACHES	2027	SH-99: OVER THE CIMARRON RIVER, 4.4 MILES E S PAYNE C/L			\$1,516,442	\$6,065,774	\$0	\$0	\$7,582,216
CREEK	19	08	3270304	SH051	0.30 BRIDGE REHABILITATION	2027	SH-51: EB OVER SALT CREEK, 16.2 MILES EAST OF JCT. OF SH-99			\$2,264,151	\$566,038	\$0	\$0	\$2,830,189
CREEK	19	08	3511405	SH016	9.37 RIGHT OF WAY	2027	SH-16: FROM 6.0 MILES EAST OF SH-48, EAST 9.37 MILES		RW	\$100,000	\$50,000	\$0	\$0	\$150,000
CREEK	19	08	3627105	SH099	7.55 RIGHT OF WAY	2027	SH-99: FROM SH-51 EXTEND NORTH 7.5 MILES TO CIMARRON TURNPIKE.		RW	\$240,000	\$60,000	\$0	\$0	\$300,000
CREEK TOTAL										\$29,188,056	\$16,588,197	\$0	\$0	\$45,776,254
CUSTER	20	05	3099104	SH033	0.67 GRADE, DRAIN & SURFACE	2027	SH-33: BEGIN 0.37 M EAST OF SH-47 AND EXT EAST .67 MI IN THE CITY OF THOMAS.			\$7,655,162	\$1,913,791	\$0	\$0	\$9,568,953
CUSTER	20	05	3614305	IS040	0.20 RIGHT OF WAY	2027	I-40: S FRONTAGE ROAD OVER BEAR CR, 3.7 MILES EAST OF THE I-40B EAST JCT IN CLINTON. RW FOR (04).		RW	\$16,000	\$4,000	\$0	\$0	\$20,000
CUSTER	20	05	3614405	IS040	0.20 RIGHT OF WAY	2027	I-40: N FRONTAGE ROAD OVER UNNAMED CR, 0.4 MILE WEST OF SH-54. RW FOR (04).		RW	\$16,000	\$4,000	\$0	\$0	\$20,000
CUSTER TOTAL										\$7,687,162	\$1,921,791	\$0	\$0	\$9,608,953
DELAWARE	21	08	3196405	SH116	2.20 RIGHT OF WAY	2027	SH-116: FROM APPROX. 2 MI EAST OF US-59		RW	\$87,200	\$21,800	\$0	\$0	\$109,000



County	Co No Div	Jo	b Piece	HWY No	Length Miles	Proj Work Desc	FFY	JP Description	Fed Source	Prj Sfx F	ed Amt	State Amt	Other Amt	Advanced Construction	Total Amt
DELAWARE	21	08	3382706	SH010	3.27	UTILITIES	2027	SH-10: FROM US-59 EXTEND EAST TO SH-25		UT	\$488,276	\$122,069	\$0	\$0	\$610,345
DELAWARE TOTAL											\$575,476	\$143,869	\$0		\$719,345
DEWEY	22	05	2952905	SH034	1.02	MONEY ONLY	2027	SH-34: MONEY PLACE HOLDER			\$1,200,000	\$300,000	\$0	\$0	\$1,500,000
DEWEY	22	05	2952906	US060	0.66	MONEY ONLY	2027	US-60: MONEY PLACE HOLDER			\$800,000	\$200,000	\$0	\$0	\$1,000,000
DEWEY TOTAL											\$2,000,000	\$500,000	\$0	\$0	\$2,500,000
GARFIELD	24	04	3268813	US060	0 79	UTILITIES	2027	US-60: FROM JCT US-412 EXT NORTH APPROX .7 MI TO OAK AVE UT FOR (11)		UT	\$436,000	\$109,000	\$0	\$0	\$545,000
GARFIELD	24	04	3340904	SH015		GRADE, DRAIN & SURFACE	2027	SH-74: FROM US-412, NORTH 3.5 MILES THROUGH GARBER		0.	\$2,400,000	\$9,600,000	\$0	\$0	\$12,000,000
GARFIELD	24	04	3631606	SH019		UTILITIES		SH-19: FROM 2.0 MILES EAST OF GRADY COUNTY LINE, EAST 3.2 MILES TO SH-59B - UT FOR 35218(04)			\$436,000	\$109,000	\$0	\$0	\$545,000
GARFIELD TOTAL								33210(04)			\$3,272,000	\$9,818,000	\$0	\$0	\$13,090,000
GARVIN	25	03	3038904	IS035	2.23	GRADE, DRAIN & SURFACE	2027	I-35: FROM SH-145, NORTH 4.3 MILES		PM	\$35,300,000	\$19,700,000	\$0	\$0	\$55,000,000
GARVIN	25	03	3424606	SH076	0.35	UTILITIES	2027	SH-76: OVER UNNAMED CREEK, 4.8 MILES NORTH OF CARTER COUNTY LINE - UT FOR 34246(04)		UT	\$80,000	\$20,000	\$0	\$0	\$100,000
GARVIN	25	03	3521806	SH019		UTILITIES	2027	SH-19: FROM 2.0 MILES EAST OF GRADY COUNTY LINE, EAST 3.2 MILES TO SH-59B - UT FOR 35218(04)		UT	\$128,000	\$32,000	\$0	\$0	\$160,000
GARVIN TOTAL											\$35,508,000	\$19,752,000	\$0	\$0	\$55,260,000
GRADY	26	07	2442813	00PHWY	1.21	INTERCHANGE	2027	US-81 REALIGNMENT: QUAIL ROAD INTERCHANGE INCLUDES BR. A,B,C & D(PHASE 3)		PM	\$0	\$0	\$33,651,000	\$0	\$33,651,000
GRADY	26	07	3426204	SH004	0.50	INTERCHANGE	2027	SH 4: AT FOX LANE (EW 122) 2.24 MIS. N. OF I-44			\$3,686,039	\$5,529,059	\$0	\$0	\$9,215,098
GRADY	26	07	3516104	SH004	5.22	GRADE,DRAIN,BRIDGE & SURFACE	2027	SH-4: FROM H.E. BAILEY TPK., N. 5.26 MIS. TO SH-37		PM	\$17,263,584	\$4,315,896	\$0	\$0	\$21,579,480
GRADY	26	07	3517006	SH092		UTILITIES	2027	SH-92: FROM US-62, EXTEND N. 10.4 MIS. TO SECTION LINE E1260 UT FOR 35170(04)(07)		UT	\$3,744,000	\$936,000	\$0	\$0	\$4,680,000
GRADY	26	07	3517010	SH092	7.36	UTILITIES	2027	SH-92: FROM SECTION LINE E1260, EXTEND N. 7.36 MIS. UT FOR 35170(08)		UT	\$800,000	\$200,000	\$0	\$0	\$1,000,000
GRADY	26	07	3517206	US081	0.50	UTILITIES	2027	US-81: AT SH 37 W. JCT. 1.4 MIS N. OF THE SH-37 E. JCT. IN MINCO UT FOR 35172(04)		UT	\$300,000	\$75,000	\$0	\$0	\$375,000
GRADY	26	07	3558406	SH037	0.83	UTILITIES	2027	SH-37: FROM 0.83 MIS. W. OF SH-92, EXTEND E. 0.83 MIS. UT FOR 35584(04)		UT	\$600,000	\$150,000	\$0	\$0	\$750,000
GRADY TOTAL											\$26,393,623	\$11,205,955	\$33,651,000	\$0	\$71,250,578
GRANT	27	04	3333206	SH011	10.00	UTILITIES	2027	SH-11: FROM US-81, EXTEND EAST 10 MILES TO SH-74 JUNCTION (UT FOR JP 33332(04))		UT	\$500,000	\$100,000	\$0	\$0	\$600,000
GRANT TOTAL											\$500,000	\$100,000	\$0	\$0	\$600,000
GREER	28	05	3506304	US283	3.77	WIDEN & RESURFACE	2027	US-283: BEGIN 0.2 MILE N OF THE SH-9 SOUTH JCT AND EXT N 5.8 MILES.		PM	\$9,906,188	\$2,476,547	\$0	\$0	\$12,382,735
GREER	28	05	3556204	US283	7.30	WIDEN, RESURFACE & BRIDGE	2027	US-283: BEGIN AT THE SH-6 N JCT & EXT WEST 7.3 MILES.		PM	\$8,760,000	\$2,190,000	\$0	\$0	\$10,950,000
GREER	28	05	3556304	SH009	6.20	WIDEN, RESURFACE & BRIDGE	2027	SH-9: BEGIN AT THE US-283 JCT & EXT EAST 6.2 MILES.		PM	\$9,009,700	\$440,300	\$0	\$0	\$9,450,000
GREER TOTAL											\$27,675,888	\$5,106,847	\$0	\$0	\$32,782,735
HARMON	29	05	3425504	US062	2.00	WIDEN & RESURFACE	2027	US-62: BEGIN 2.0 MILES WEST OF THE JACKSON C/L AND EXTEND EAST 7.0 MILES.		PM	\$2,123,871	\$11,126,129	\$0	\$0	\$13,250,000
HARMON TOTAL											\$2,123,871	\$11,126,129	\$0	\$0	\$13,250,000
HARPER	30	06	2697316		0.00	BRIDGE PAINTING	2027	DISTRICT 6 BRIDGE PAINT		PM	\$80,000	\$20,000	\$0	\$0	\$100,000
HARPER	30	06	2697414		0.00	JOINT SEAL/REPAIR	2027	DISTRICT 6 BRIDGE JOINT		PM	\$80,000	\$20,000	\$0	\$0	\$100,000
HARPER	30	06	2697514			BRIDGE WATER PROOF SEAL	2027	DISTRICT 6 BRIDGE SILANE (WATERPROOF SEAL)			\$40,000	\$10,000	\$0	\$0	\$50,000
HARPER	30	06	2700509			SAFETY IMPROVEMENT	2027	DISTRICT SIX SAFETY IMPROVEMENTS (SITES TO BE DETERMINED)			\$200,000	\$50,000	\$0	\$0	\$250,000
HARPER	30	06	3574306	US283	7.00	UTILITIES	2027	US-283: BEGIN AT JCT US-270, EXTEND NORTH 7.0 MI (THRU LAVERNE)(UT FOR 35743(04))			\$400,000	\$100,000	\$0	\$0	\$500,000
HARPER TOTAL											\$800,000	\$200,000	\$0	\$0	\$1,000,000
HASKELL	31	01	3282404	SH071	0.30	BRIDGE & APPROACHES	2027	SH-71: OVER LONGTOWN CREEK, FROM 1.15 MI. N. OF PITTSBURG C/L, N3 MI		PM	\$528,464	\$2,113,855	\$0	\$0	\$2,642,319
HASKELL TOTAL											\$528,464	\$2,113,855	\$0	\$0	\$2,642,319
HUGHES	32	03	3381404	SH048	0.52	BRIDGE REHABILITATION	2027	SH-48: OVER SOUTH CANADIAN RIVER, 3.2 MILES NORTH OF SH-1			\$5,200,000	\$1,300,000	\$0	\$0	\$6,500,000



County	Co No Div	Job P	Piece H		Length Miles	Proj Work Desc	FFY	JP Description	Fed Source	Prj Sfx	Fed Amt	State Amt	Other Amt	Advanced Construction	Total Amt
HUGHES	32 (03	3577905	SH048	4.07	RIGHT OF WAY	2027	SH-48: FROM 6.6 MILES NORTH OF SH-1, NORTH 4.1 MILES TO US-270B - RW FOR 35779(04)		RW	\$320,000	\$80,000	\$0	\$0	\$400,000
HUGHES TOTAL											\$5,520,000	\$1,380,000	\$0	\$0	\$6,900,000
JOHNSTON	35 (03	2326704	SH099	5.31	WIDEN & RESURFACE	2027	SH-99: FROM 0.6 MILES NORTH OF SH-22, NORTH 5.3 MILES			\$5,500,000	\$5,500,000	\$0	\$0	\$11,000,000
JOHNSTON	35 (03	2892004	SH048	7.50	WIDEN & RESURFACE	2027	SH-48: FROM ATOKA COUNTY LINE, NORTH 7.5 MILES TO SH-48A			\$8,500,000	\$8,500,000	\$0	\$0	\$17,000,000
JOHNSTON	35 (03	3126704	SH022	0.20	BRIDGES & APPROACHES	2027	SH-22: OVER UNNAMED CREEK, 4.6 MI EAST AND SOUTH OF SH-99			\$1,200,000	\$300,000	\$0	\$0	\$1,500,000
JOHNSTON	35 (03	3433604	SH007	7.25	WIDEN & RESURFACE	2027	SH-7/SH-1: FROM 1.3 MILES EAST OF MURRAY COUNTY LINE, SOUTH 7.2 MILES		PM	\$13,000,000	\$13,000,000	\$0	\$0	\$26,000,000
JOHNSTON	35 (03	3561305	SH199	0.03	RIGHT OF WAY	2027	SH-199: OVER TURKEY CREEK, 4.5 MILES EAST OF CARTER COUNTY LINE - RW FOR 35613(04)		RW	\$40,000	\$10,000	\$0	\$0	\$50,000
JOHNSTON TOTAL											\$28,240,000	\$27,310,000	\$0	\$0	\$55,550,000
КАҮ	36 (04	2711904	US177	0.20	BRIDGE & APPROACHES	2027	US 177: OVER UNNAMED CREEK 7.3 MILES N. OF SH 11			\$640,000	\$160,000	\$0	\$0	\$800,000
КАҮ	36 (04	2712304	US177	0.20	BRIDGE & APPROACHES	2027	US 177: OVER UNNAMED CREEK 5.6 MILES N. OF SH 11			\$680,000	\$170,000	\$0	\$0	\$850,000
КАҮ	36 (04	2797904	US060	1.80	GRADE, DRAIN & SURFACE	2027	US-60: FROM WAVERLY ST. IN PONCA CITY, EXT E. 1.8 MILES TO THE US-177 JCT.			\$6,276,755	\$1,569,189	\$0	\$0	\$7,845,943
КАҮ	36 (04	2899304	US060B	0.10	BRIDGE & APPROACHES	2027	US-60B: EB & WB OVER BOIS D' ARC CREEK 0.5 MIS. E. OF THE US-60 JCT.			\$3,831,134	\$957,784	\$0	\$0	\$4,788,918
КАҮ		04	2983904	SH011	0.10	BRIDGE & APPROACHES		SH-11: OVER DEER CREEK 0.1 MIS. E. OF THE GRANT C/L		PM	\$696,777	\$174,194	\$0	\$0	\$870,972
КАУ	36 (04	3064604	SH011		GRADE,DRAIN,BRIDGE & SURFACE	2027	SH-11: OVER ABANDONED RAILROAD, 0.63 MILES EAST OF US-177 JCT (REMOVE AND FILL)			\$6,976,000	\$1,744,000	\$0	\$0	\$8,720,000
КАҮ	36 (04	3102204	SH011		GRADE,DRAIN,BRIDGE & SURFACE	2027	SH-11: FROM US-77, EXT. EAST 7.0 MILES TOWARDS KAW CITY			\$12,535,000	\$3,161,000	\$0	\$0	\$15,696,000
КАҮ	36 (04	3336204	US077		GRADE, DRAIN & SURFACE	2027	US-77: FROM US-60, EXT. SOUTH 1 MILE TO US-60B. EAST ALONG US-60B, THEN NORTH TO US-60	0		\$4,233,010	\$1,058,252	\$0	\$0	\$5,291,262
КАУ	36 (04	3561204	US060	0.20	BRIDGE REHABILITATION	2027	US-60: OVER US-77 APPROX 2.0 MILES EAST OF I-35 NEAR TONKAWA		PM	\$1,600,000	\$400,000	\$0	\$0	\$2,000,000
КАҮ	36 (04	3561404	SH011	0.02	BRIDGE REHABILITATION	2027	SH-11: OVER ARKANSAS RIVER APPROX 2.0 MILES EAST OF KAW CITY			\$3,200,000	\$800,000	\$0	\$0	\$4,000,000
КАҮ		04	3629607	US177		UTILITIES	2027	US-177; FROM JCT OF US-60; EXTEND NORTH 8 MILES			\$896,679	\$224,170	\$0	\$0	\$1,120,849
KAY TOTAL											\$41,565,355	\$10,418,589	\$0	\$0	\$51,983,945
KINGFISHER	37 (04	3044704	SH051	4.90	WIDEN, RESURFACE & BRIDGE	2027	SH-51: FROM THE LOGAN CL, EXTEND WEST 4.9 MILES			\$4,281,520	\$6,422,280	\$0	\$0	\$10,703,800
KINGFISHER	37 (04	3181106	SH051	7.52	UTILITIES	2027	SH-51: SH-132, EXTEND EAST TO US-81.(UT FOR 3181104)		UT	\$898,160	\$224,540	\$0	\$0	\$1,122,700
KINGFISHER	37 (04	3567606	US081	6.45	UTILITIES	2027	US-81: FROM THE CIMARRON RIVER S OF DOVER- EXT SOUTH APPX 5.5 MI TO AIRPORT RD APPX 0.2 NORTH OF KINGFISHER (UT FOR 04)		UT	\$436,000	\$109,000	\$0	\$0	\$545,000
KINGFISHER TOTAL											\$5,615,680	\$6,755,820	\$0	\$0	\$12,371,500
KIOWA	38 (05	3556104	SH009	5.48	WIDEN, RESURFACE & BRIDGE	2027	SH-9: BEGIN AT THE SH-44 WEST JCT & EXT EAST 7.8 MILES.		PM	\$7,320,000	\$1,830,000	\$0	\$0	\$9,150,000
KIOWA TOTAL											\$7,320,000	\$1,830,000	\$0	\$0	\$9,150,000
LATIMER	39 (02	2421204	SH002	5.42	WIDEN, RESURFACE & BRIDGE	2027	SH-2: FROM 10.5 MI NORTH OF THE PUSHMATAHA C/L, EXT NORTH APPROX 5.4 MI			\$13,228,579	\$3,307,145	\$0	\$0	\$16,535,724
LATIMER	39 (02	2440306	SH002	6.40	UTILITIES	2027	SH-2: FROM 15.9 MI NORTH OF THE PUSHMATAHA C/L, EXT NORTH APPROX 6.4 MI UT FOR 24403(04)		UT	\$2,609,454	\$652,364	\$0	\$0	\$3,261,818
LATIMER	39 (02	3560006	SH002	0.50	UTILITIES	2027	SH-2: OVER FOURCHE MALINE CREEK, 2.3 MI NORTH OF JCT US-270 UT FOR JP 35600(04)		UT	\$41,132	\$10,283	\$0	\$0	\$51,415
LATIMER TOTAL											\$15,879,165	\$3,969,791	\$0	\$0	\$19,848,957
LEFLORE	40 (02	3391605	SH112	5.50	RIGHT OF WAY	2027	SH-112: FROM APPROX 11.3 MI NE OF JCT US-59 IN POTEAU, EXT NORTH 5.5 MI TO JCT US-271 IN POCOLA RW FOR 33916(04)		RW	\$1,600,000	\$400,000	\$0	\$0	\$2,000,000
LEFLORE	40 (02	3559706	SH083		UTILITIES	2027	SH-83: OVER COWSKIN CREEK, 7.55 EAST OF JCT US-59 UT FOR JP 35597(04)		UT	\$41,132	\$10,283	\$0	\$0	\$51,415
LEFLORE	40 (02	3588205	US000	0.10	RIGHT OF WAY	2027	US-59B: AT PLEASANT VALLEY ROAD, APPROX 0.6 MI NORTH OF JCT US-59 (POTEAU BYPASS) RW FOR 35882(04)	1	RW	\$43,600	\$10,900	\$0	\$0	\$54,500
LEFLORE TOTAL											\$1,684,732	\$421,183	\$0	\$0	\$2,105,915
LINCOLN	41 (03	3132404	US177	5.00	WIDEN & RESURFACE	2027	US-177: FROM 8.0 MILES NORTH OF SH-66, NORTH 5.0 MILES TO SH-105		PM	\$6,200,000	\$6,200,000	\$0	\$0	\$12,400,000
LINCOLN	41 (03	3431806	SH066	4.00	UTILITIES	2027	SH-66: FROM SH-102, EAST 4.0 MILES TO US-177 - UT FOR 34318(04)		UT	\$160,000	\$40,000	\$0	\$0	\$200,000
LINCOLN	41 (03	3521706	SH066	0.20	UTILITIES	2027	SH-66: OVER SLWC RAILROAD, 0.9 MILES EAST OF SH-18 - UT FOR 35217(04)		UT	\$40,000	\$10,000	\$0	\$0	\$50,000



Actional and a bial and a bial and a bial and a sector of the sector	County	Co No Div	Job I	Piece	HWY No	Length Miles	Proj Work Desc	FFY	JP Description	Fed	Prj Sfx	ed Amt	State Amt	Other Amt	Advanced Construction	Tot	al Amt
cond dia dia <th< th=""><th>LINCOLN TOTAL</th><th></th><th></th><th></th><th></th><th></th><th>1</th><th></th><th></th><th></th><th>om </th><th>\$6,400,000</th><th>\$6,250,000</th><th>\$0</th><th></th><th>\$0</th><th>\$12,650,000</th></th<>	LINCOLN TOTAL						1				om	\$6,400,000	\$6,250,000	\$0		\$0	\$12,650,000
vorder	LOGAN	42	04	3100204	SH105	6.50	GRADE, DRAIN & SURFACE	2027	SH-105: FROM JCT OF SH-33,EXT EAST 6.5 MILES TO 1,000 FT EAST OF HENNEY RD		PM	\$8,966,792	\$24,658,679	\$C		\$0	\$33,625,472
Norm Norm <th< td=""><td>LOGAN</td><td>42</td><td>04</td><td>3498408</td><td>SH074</td><td>11.12</td><td>UTILITIES</td><td>2027</td><td></td><td></td><td>PM</td><td>\$924,320</td><td>\$231,080</td><td>\$0</td><td></td><td>\$0</td><td>\$1,155,400</td></th<>	LOGAN	42	04	3498408	SH074	11.12	UTILITIES	2027			PM	\$924,320	\$231,080	\$0		\$0	\$1,155,400
matrix matrix <thmatrix< th=""> matrix matrix</thmatrix<>	LOGAN	42	04	3629706	SH074F	5.00	UTILITIES	2027	SH-74F: FROM JCT OF SH-74; EXTEND WEST TO CASHION, THEN NORTH TO JCT SH-33 UT FOR (04)	UT	\$436,000	\$109,000	\$0		\$0	\$545,000
und u	LOGAN TOTAL											\$10,327,112	\$24,998,759	\$0	9	\$0	\$35,325,872
Image Image <t< td=""><td>LOVE</td><td>43</td><td>07</td><td>2965004</td><td>US077</td><td>1.20</td><td>WIDEN & RESURFACE</td><td>2027</td><td>US-77: FROM APPROX 5.0 MILES N. OF TEXAS STATE LINE, EXTEND N. 1.2 MILES</td><td></td><td>PM</td><td>\$1,600,000</td><td>\$400,000</td><td>\$C</td><td></td><td>50</td><td>\$2,000,000</td></t<>	LOVE	43	07	2965004	US077	1.20	WIDEN & RESURFACE	2027	US-77: FROM APPROX 5.0 MILES N. OF TEXAS STATE LINE, EXTEND N. 1.2 MILES		PM	\$1,600,000	\$400,000	\$C		50	\$2,000,000
Math	LOVE							2027	US-77: FROM APPROX 1.0 MILE N. OF TEXAS STATE LINE, EXTEND N. 5.1 MILES. RW FOR 29650(04)								
value value <th< td=""><td>LOVE</td><td>43</td><td>07</td><td>2965006</td><td>US077</td><td>5.10</td><td>UTILITIES</td><td></td><td>US-77: FROM APPROX 1.0 MILE N. OF TEXAS STATE LINE, EXTEND N. 5.1 MILES. UT FOR 29650(04)</td><td>)</td><td>UT</td><td>\$400,000</td><td>\$100,000</td><td>\$0</td><td></td><td>\$0</td><td>\$500,000</td></th<>	LOVE	43	07	2965006	US077	5.10	UTILITIES		US-77: FROM APPROX 1.0 MILE N. OF TEXAS STATE LINE, EXTEND N. 5.1 MILES. UT FOR 29650(04))	UT	\$400,000	\$100,000	\$0		\$0	\$500,000
Unit Of 3 372 Of P <th< td=""><td>LOVE</td><td>43</td><td>07</td><td>2965008</td><td>US077</td><td>4.00</td><td>WIDEN & RESURFACE</td><td>2027</td><td>US-77: FROM APPROX 1.0 MILE N. OF TEXAS STATE LINE, EXTEND N. 4.0 MILES</td><td></td><td>PM</td><td>\$1,600,000</td><td>\$400,000</td><td>\$0</td><td></td><td>\$0</td><td>\$2,000,000</td></th<>	LOVE	43	07	2965008	US077	4.00	WIDEN & RESURFACE	2027	US-77: FROM APPROX 1.0 MILE N. OF TEXAS STATE LINE, EXTEND N. 4.0 MILES		PM	\$1,600,000	\$400,000	\$0		\$0	\$2,000,000
NAME	LOVE	43	07	3572804	IS035	2.00	GRADE, DRAIN & SURFACE	2027	I-35: RECONSTRUCT TO 6 LANES FROM MM 5.7, N. 2.0 MIS. TO MM 7.7		PM	\$9,372,757	\$2,343,189	\$0		\$0	\$11,715,946
Marcine Market	LOVE TOTAL											\$13,372,757	\$3,343,189	\$0		\$0	\$16,715,946
MARKARLA Value Value <	MAJOR	47	06	3622805	SH008	4.00	RIGHT OF WAY	2027			PM	\$400,000	\$100,000	\$0		\$0	\$500,000
Machinelia Mail Mailis antraised and antraise antraise antraised antraise a	MAJOR TOTAL											\$400,000	\$100,000			\$0	
Markade Lor Markade Lor Signed all all all all all all all all all al	MARSHALL	48	02	1883504	00PHWY	3.20		2027	US-70: MADILL REALIGNMENT FROM SH-199, EAST 2.0 MI SMC=80/20 (2 ON 4)			\$2,056,596	\$26,909,536	\$C		\$0	\$28,966,132
MARS Al Al Set	MARSHALL	48	02	1883509	00PHWY	2.98	GRADE,DRAIN,BRIDGE & SURFACE	2027	US-70: MADILL REALIGNMENT FROM 2.0 MI EAST & SOUTH OF SH-199, SOUTH 2.8 MI			\$7,990,190	\$2,009,810	\$C		\$0	\$10,000,000
MARES 40 62 24.800 54.00 56.00 56.0	MARSHALL TOTAL											\$10,046,786	\$28,919,346	\$0		\$0	\$38,966,132
MARKS 44 64 538 539344 10569 8.00 10000 2000 1000000 1000000 1000000 1000000 1000000 1000000 1000000 1000000 1000000 1000000 1000000 1000000 1000000 1000000 1000000 10000000 10000000 1000000000000000000000000000000000000	MAYES	49	08	2889104	SH028	5.45	WIDEN & RESURFACE	2027	SH-28: FROM EAST END OF THE I-44 INTERCHANGE, EXTEND EAST APROX. 5.45 MILES			\$9,265,000	\$3,161,000	\$C	,	\$0	\$12,426,000
MARKS 4 6 390514 US69 0.10 ^{MUBERCHOOM 2027 4-HOM 1-HOM 5-LOB <t< sup=""></t<>}	MAYES	49	08	3269304	US069	8.00	GRADE,DRAIN,BRIDGE & SURFACE	2027				\$3,213,443	\$14,817,830	\$0		\$0	\$18,031,273
MATES Martes	MAYES	49	08	3505104	US069	0.10	INTERSECT MODIF	2027			PM	\$400,000	\$100,000	\$C		\$0	\$500,000
Mach Mark Mark Mark State	MAYES	49	08	3627505	SH028	3.00	RIGHT OF WAY	2027	SH-28: FROM THE ROGERS C/L EXTEND EAST APPROX. 3 MILES TO I-44.			\$240,000	\$60,000	\$C	, s	\$0	\$300,000
MALLAN A 03 310.20 51.02 0.000 51.02.000 548.000 548.000 548.000 548.000 548.000 548.000 558.000	MAYES TOTAL							_				\$13,118,443	\$18,138,830	\$0	9	\$0	\$31,257,273
MACLAIN 44 03 33555 51.00 20.0 MAIL SHORM TO GAUNY DUR, NORTH 2.0 MULES ORTH 0.0 MULE, NORTH 2.1 MULES DS149-R0W/RD k <td>MCCLAIN</td> <td>44</td> <td>03</td> <td>3105804</td> <td>SH024</td> <td>3.02</td> <td>GRADE, DRAIN, BRIDGE & SURFACE</td> <td>2027</td> <td>SH-24: FROM 3.0 MILES WEST OF SH-74, NORTH 3.0 MILES</td> <td></td> <td></td> <td>\$1,920,000</td> <td>\$480,000</td> <td>\$C</td> <td></td> <td>\$0</td> <td>\$2,400,000</td>	MCCLAIN	44	03	3105804	SH024	3.02	GRADE, DRAIN, BRIDGE & SURFACE	2027	SH-24: FROM 3.0 MILES WEST OF SH-74, NORTH 3.0 MILES			\$1,920,000	\$480,000	\$C		\$0	\$2,400,000
VALCUARIN 44 64 63 63.03 63.03 60.00 53.03 60.000 53.00,000 53.00,000 53.00,000 55.0	MCCLAIN	44	03	3585505	SH076			2027	35855(04)	2	RW	\$560,000	\$140,000	\$C		\$0	\$700,000
MACK DRAIN 45 92 244000 5403 500 MORAL RESUMPACE BRIND 2020 SH-21: FROM APPROX 7.5 MI NORTH & EAST OF TEXAS \$/L EAST APPROX 5.0 MI I S14, 522, 318 S3, 630, 730 S00 S18, 153, 684 MCURTAIN TOTAL V V 3335504 15040 4.68 RSUMPACE 2027 I ICON MP 271.6 TO MP 271.6 TO MP 271.6 TO MP 276.8 MI MI S2, 530, 730 S050 S050 S3, 318, 130 MURRAY V 31600 VS 107 2.0 VILINES 2027 I ICON MP 271.6 TO MP 271.6 T	MCCLAIN	44	03	3618505	IS035	2.03	RIGHT OF WAY	2027	I-35: FROM JOHNSON ROAD, NORTH 2.0 MILES - RW FOR 36185(04)		RW	\$400,000	\$100,000	\$C		\$0	\$500,000
MACLUARIAN 45 0.2 244060 5100 WERK, BELERANGE AND ALL & BINULA 2027 Control and	MCCLAIN TOTAL											\$2,880,000	\$720,000	\$0	<u>ا</u>	\$0	\$3,600,000
Mail Add O 3435504 Kisse 2007 Here Rom MP 27.6 TO M	MCCURTAIN	45	02	2440604	SH037	5.00	WIDEN, RESURFACE & BRIDGE	2027	SH-37: FROM APPROX 7.5 MI NORTH & EAST OF TEXAS S/L, EAST APPROX 5.0 MI			\$14,522,918	\$3,630,730	\$C		\$0	\$18,153,648
MCIN 10SH 46 01 3435504 1500 4.68 REMARCE 2027 Cold PM 52,248,152 5637,038 600 50 53,185,190 MCIN 10SH MC	MCCURTAIN TOTAL											\$14,522,918	\$3,630,730	\$0	, ș	\$0	\$18,153,648
MURRAY 50 07 3516206 $US17$ 2.30 UILITIES 2027 $US-177$: FROM 8.9 MIS. N. OF THE CARTER C/L N. 2.3 MIS. UT FOR 35162(04) U $5960,000$ $5240,000$ $5240,000$ 50 50 50 50 50 $5240,000$ $520,000$ $5240,000$ <	MCINTOSH	46	01	3435504	IS040	4.68	RESURFACE	2027			PM	\$2,548,152	\$637,038	\$0		\$0	\$3,185,190
WORKAY 50 07 351620 US177 2.00 Utilities 2027 Control ($1 < 0 < 0 < 0 < 0 < 0 < 0 < 0 < 0 < 0 < $	MCINTOSH TOTAL											\$2,548,152	\$637,038	\$0		\$0	\$3,185,190
MURRAY TOTAL Second Secon	MURRAY	50	07	3516206	US177	2.30	UTILITIES	2027	US-177: FROM 8.9 MIS. N. OF THE CARTER C/L N. 2.3 MIS. UT FOR 35162(04)		UT	\$960,000	\$240,000	\$0		\$0	\$1,200,000
MUSKOGEE 51 01 321000 $SH100$ 0.76 $BIDGE & APPROACHES$ 2007 $SH100: OVER ARKANSAS RIVER AT THE MUSKOGE/SEQUOYAH C/L PM $$4,900,000 $$19,600,000 $$00 $00 $$00 $$00 $	MURRAY TOTAL															\$0	
MOSCOGEE S1 O1 3346206 SH010 1.89 OULLIES 2027 Company 1.00 1.000 1.000 1.000 1.000 1.000 1.000 1.000 1.000 1.000 1.000 1.000 1.000 1.000 1.0000 1.0000 1.0000 1.0000 1.00000 1.00000 1.00000 1.00000 1.00000 1.00000 1.000000 1.000000 1.0000000 1.0000000000 $1.000000000000000000000000000000000000$	MUSKOGEE	51	01	3210004	SH100	0.76	BRIDGE & APPROACHES	2027	SH-100: OVER ARKANSAS RIVER AT THE MUSKOGEE/SEQUOYAH C/L		PM						
MUSKOGEE S1 O1 S43380 USO66 0.0 BRIDGE & APPROACHES 2027 US-64B: OVER UP R.R., APPROX.2.25 MI S OF US-64B / US-62B JCT. PM \$5,992,383 \$5,1498,097 \$5,992,383 \$5,1498,097 \$5,992,383 \$5,1498,097 \$5,992,383 \$5,1498,097 \$5,992,383 \$5,1498,097	MUSKOGEE	51	01	3346206	SH010	1.89	UTILITIES	2027	SH-10: FROM CR E0870 EXTEND NORTH APPROX. 1.89 MI. TO CR N4390 RD UT FOR 33462(04)		UT	\$80,000	\$20,000	\$C		\$0	\$100,000
MUSKOGEE 51 01 3437104 SH010 0.08 BRIDLE REHABILITATION 2027 MUSKOGEE 51 01 3619905 SH080 1.63 RIGHT OF WAY 2027 SH02 FROM US-62 JCT, N APPROX 1.63 MI TO E ELM AVE. RW \$80,000 \$20,000 \$50,000	MUSKOGEE	51	01	3433804	US064B			2027	US-64B: OVER UP R.R., APPROX. 2.25 MI S OF US-64B / US-62B JCT.		PM	\$5,992,389	\$1,498,097	\$0		\$0	\$7,490,486
MUSKOGEE 51 01 361905 SH080 1.63 RGH OF WAY 2027 MUSKOGEE 51 01 351640 0.00 PAVEMENT MARKING 2027 ISTRICT 1: DIVISION WIDE STRIPING PM \$80,000 \$20,000 \$0 \$0 \$100,000 MUSKOGEE 51 01 351640 0.00 PAVEMENT MARKING 2027 DISTRICT 1: DIVISION WIDE STRIPING PM \$80,000 \$20,000 \$0 \$0 \$1,000,000 \$1,000,	MUSKOGEE	51	01	3437104	SH010	0.08	BRIDGE REHABILITATION	2027	SH-10: OVER BIG GREEN LEAF CREEK		PM	\$3,933,332	\$983,333	\$0		\$0	\$4,916,665
MUSKOGEE 15 10 351640 10 0.0 PAVEMENT MARKING 20 DISTRICT 1: DIVISION WIDE STRIPING 20 DISTRICT 1: DIVISION	MUSKOGEE	51	01	3619905	SH080	1.63	RIGHT OF WAY	2027	SH-80: FROM US-62 JCT, N APPROX 1.63 MI TO E ELM AVE.		RW	\$80,000	\$20,000	\$C		\$0	\$100,000
MUSKOGEE 51 01 3516604 BRIDGE WATER PROOF SEAL 2027 DISTRICT 1 BRIDGE WATER PROOF SEAL 2027	MUSKOGEE	51	01	3516404				2027	DISTRICT 1: DIVISION WIDE STRIPING		PM	\$0	\$1,000,000	\$C		\$0	\$1,000,000
	MUSKOGEE	51	01	3516604			BRIDGE WATER PROOF SEAL	2027	DISTRICT 1 BRIDGE WATER PROOF SEAL		PM	\$0	\$350,000	\$0		\$0	\$350,000



County	Co No Div	Jo	ob Piece	HWY No	Length Miles	Proj Work Desc	FFY	JP Description	Fed Source	Prj Sfx	Fed Amt	State Amt	Other Amt	Advanced Construction	Total Amt
MUSKOGEE	51	01	3619204			BRIDGE WATER PROOF SEAL	2027	DISTRICT 1 BRIDGE FLOOD COAT		PM	\$0	\$200,000	\$0	\$0	\$200,000
MUSKOGEE TOTAL											\$14,985,721	\$23,671,430	\$0	\$0	\$38,657,151
NOBLE	52	04	2423713			JOINT SEAL/REPAIR	2027	DISTRICT 4 - JOINT SEAL/REPAIR			\$400,000	\$100,000	\$0	\$0	\$500,000
NOBLE	52	04	2423817			JOINT SEAL/REPAIR	2027	DISTRICT 4 - DISTRICT WIDE BRIDGE WATERPROOF SEAL			\$180,000	\$20,000	\$0	\$0	\$200,000
NOBLE	52	04	2423921		0.00	BRIDGE PAINTING	2027	DISTRICT 4 - BRIDGE PAINTING		PM	\$950,480	\$237,620	\$0	\$0	\$1,188,100
NOBLE	52	04	3102308			BRIDGE REHABILITATION	2027	DISTRICT WIDE: BRIDGE APPROACH REHABILITATION			\$872,000	\$218,000	\$0	\$0	\$1,090,000
NOBLE	52	04	3515509			BRIDGE WATER PROOF SEAL	2027	DISTRICT 4: DISTRICT WIDE SILANE			\$763,000	\$218,000	\$0	\$0	\$981,000
NOBLE	52	04	3561904	US177	0.20	BRIDGE REHABILITATION	2027	US-177: OVER BNSF RR APPROX 11.45 MI NORTH OF US-64		PM	\$960,000	\$240,000	\$0	\$0	\$1,200,000
NOBLE	52	04	3565505			HIGHWAY SAFETY IMPROVEMENT	2027	DISTRICT WIDE SAFETY IMPROVEMENT			\$800,000	\$200,000	\$0	\$0	\$1,000,000
NOBLE	52	04	3579204			PAVEMENT MARKING	2027	DISTRICT WIDE: PAVEMENT MARKING (STRIPE)			\$2,000,000	\$500,000	\$0	\$0	\$2,500,000
NOBLE	52	04	3589506	US412	3.36	UTILITIES	2027	US-64: FROM CIMARRON TPK EAST RAMP, EXT EAST APPX 4 MILES TO SH-108 (UT FOR 04)		UT	\$436,000	\$109,000	\$0	\$0	\$545,000
NOBLE TOTAL											\$7,361,480	\$1,842,620	\$0	\$0	\$9,204,100
NOWATA	53	08	3381904	US169	1.89	GRADE, DRAIN & SURFACE	2027	US-169: FROM 1.9 MI S OF US-60, N TO US-60			\$0	\$5,504,587	\$0	\$0	\$5,504,587
NOWATA	53	08	3382205	US060	7.32	RIGHT OF WAY	2027	US-60: FROM 6.37 MILES EAST OF WASHINGTON CL EXTEND EAST 7.33 MILES		RW	\$1,234,681	\$308,670	\$0	\$0	\$1,543,351
NOWATA	53	08	3627305	SH028	4.00	RIGHT OF WAY	2027	SH-28: FROM APPROX. 2.0 MILES EAST OF US-169 EXTEND EAST 4 MILES.		RW	\$240,000	\$60,000	\$0	\$0	\$300,000
NOWATA TOTAL											\$1,474,681	\$5,873,257	\$0	\$0	\$7,347,939
OKLAHOMA	55	04	2033009	IS035	4.36	UTILITIES	2027	I-35: FROM FORT SMITH JCT, EXTEND NORTH 4.5 MILES TO I-44(UT FOR 07).		UT	\$230,699	\$57,675	\$0	\$0	\$288,374
OKLAHOMA	55	04	2435607	SH066	1.31	GRADE, DRAIN & SURFACE	2027	SH-66: FROM 5.57 MIS. E. OF I-35 (DIVISION ST). EXTEND EAST APPR. 1 MILE THROUGH ARCADIA		PM	\$1,000,000	\$1,000,000	\$0	\$0	\$2,000,000
OKLAHOMA	55	04	2895110	IS040	0.10	UTILITIES	2027	I-40: OVER I-44 5.3 MIS. E. OF THE CANADIAN C/L ("K" INTERCHANGE ULTIMATE). (UT FOR 08)		UT	\$872,000	\$218,000	\$0	\$0	\$1,090,000
OKLAHOMA	55	04	3063704	IS044	0.10	BRIDGE REHABILITATION	2027	I-44: OVER THE UPRR, 0.7 MILES NORTH OF I-40		PM	\$2,241,698	\$14,571,038	\$0	\$0	\$16,812,736
OKLAHOMA	55	04	3101306	IS240	5.75	PAVEMENT REHABILITATION		I-240: DIAMOND GRINDING FROM 0.15 MILES EAST OF I-35, EXTEND EAST 5.75 MILES TO THE EAST SIDE OF AIR DEPOT			\$3,000,000	\$1,000,000	\$0	\$0	\$4,000,000
OKLAHOMA	55	04	3288220	SH152	1.80	UTILITIES	2027	SH-152: EB & WB SH-152 FROM RR CROSSING 2600' EAST OF COUNCIL TO MERIDIAN INCLUDES INTERCHANGES AT MERIDIAN AND MACARTHUR (UT FOR 15)			\$200,000	\$50,000	\$0	\$0	\$250,000
OKLAHOMA	55	04	3386304	US062	1.00	BRIDGE REHABILITATION	2027	US-62: FROM 11.0 MILES EAST OF I-35, EXTEND EAST 1 MILE			\$2,400,000	\$600,000	\$0	\$0	\$3,000,000
OKLAHOMA	55	04	3562404	US062	0.20	BRIDGE REHABILITATION	2027	US-62: OVER CRUTCHO CREEK APPROX. 0.1 MILE EAST OF AIR DEPOT BLVD			\$1,200,000	\$300,000	\$0	\$0	\$1,500,000
OKLAHOMA	55	04	3562904	IS240	0.20	BRIDGE REHABILITATION	2027	I-240: OVER EASTERN AVE. APPROX. 1.0 MILE EAST OF I-35		PM	\$2,400,000	\$600,000	\$0	\$0	\$3,000,000
OKLAHOMA	55	04	3574906	IS040	0.20	UTILITIES	2027	I-40: COUNCIL ROAD OVER APPROX 1.5 MILES EAST OF CANADIAN C/L(UT FOR 04)		UT	\$230,699	\$57,675	\$0	\$0	\$288,374
OKLAHOMA	55	04	3629906	SH074	8.00	UTILITIES	2027	SH-74: FROM JCT OF SH-66 IN OKC; EXTEND NORTH 8 MILES TO MEMORIAL RD		UT	\$872,000	\$218,000	\$0	\$0	\$1,090,000
OKLAHOMA TOTAL											\$14,647,096	\$18,672,387	\$0	\$0	\$33,319,483
OKMULGEE	56	01	3379605	SH052	0.94	RIGHT OF WAY	2027			RW	\$180,000	\$45,000	\$0	\$0	\$225,000
OKMULGEE	56	01	3434005	US075A	1.25	RIGHT OF WAY	2027	US-75A: UNDER BNSF R.R., 3.45 MI W & 4.51 MI NW OF US-75 JCT.RW FOR 34340(04)		RW	\$600,000	\$150,000	\$0	\$0	\$750,000
OKMULGEE	56	01	3434304	US075	1.02	GRADE,DRAIN,BRIDGE & SURFACE	2027	US-75: FROM US-62 N 1.02 MI TO SH-56 JCT.		PM	\$7,400,000		\$0	\$0	
OKMULGEE TOTAL											\$8,180,000	\$2,045,000	\$0	\$0	\$10,225,000
OSAGE	57	08	3511605	SH099	8.70	RIGHT OF WAY	2027				\$100,000	\$50,000	\$0	\$0	\$150,000
OSAGE	57	08	3511705	SH018	4.20	RIGHT OF WAY	2027				\$100,000	\$50,000	\$0	\$0	\$150,000
OSAGE	57	08	3550605	SH099	4.02	RIGHT OF WAY	2027				\$240,000	\$60,000	\$0	\$0	\$300,000
OSAGE	57	08	3627205	SH011	9.38	RIGHT OF WAY	2027	SH-11: FROM SH-99 EXTEND EAST APPROX. 9.40 MILES.			\$240,000	\$60,000	\$0	\$0	\$300,000



County	Co No Div	Job Piece	HWY No	Length Miles	Proj Work Desc	FFY	JP Description	Fed Source	Prj Sfv F	ed Amt	State Amt	Other Amt	Advanced . Construction	Total Amt
OSAGE TOTAL				Innes		1		Jource	JIX	\$680,000	\$220,000	\$0	\$0	\$900,000
OTTAWA	58 (8 12573	08 SH010	5.00	WIDEN, RESURFACE & BRIDGE	2027	SH-10: FROM JCT. SH-10/SH-137, EAST 5.0 MILES TO JCT. SH-10C			\$8,670,642	\$2,167,660	\$0	\$0	\$10,838,302
OTTAWA	58 (28893	04 US059	4.42	WIDEN, RESURFACE & BRIDGE	2027	US-59: FROM JCT OF SH-125 NORTHWEST TO JCT I-44			\$0	\$14,468,677	\$0	\$0	\$14,468,677
OTTAWA		8 32695			PAVEMENT REHABILITATION	2027	US-60: FROM (I-44) WILL ROGERS TOLL GATE TO SH-125			\$11,990,000	\$2,725,000	\$0	\$0	\$14,715,000
OTTAWA	58 0	8 33816	04 US060		WIDEN & RESURFACE	2027	US-60: FROM 2.6 MILES NORTH OF THE DELAWARE CO LN EXTENDING NORTH TO US-59;US-59 FROM US-60 W EXT NORTH 0.17 MI		PM	\$1,285,377	\$1,285,378	\$0	\$0	\$2,570,755
OTTAWA		8 35039			RIGHT OF WAY	2027	US-59: FROM 4 MILES WEST OF SH-10/US-59 JCT EXTEND WEST 2.69 MILES		RW	\$400,000	\$100,000	\$0	\$0	\$500,000
OTTAWA		8 35040			RIGHT OF WAY	2027	US-59: FROM SH-10/US-59 JCT WEST 2.24 MILES		RW	\$400,000	\$100,000	\$0	\$0	\$500,000
OTTAWA	58 0	8 35043	5 SH010		RIGHT OF WAY	2027	SH-10: FROM US-60 TO SH-10C		RW	\$400,000	\$100,000	\$0	\$0	\$500,000
OTTAWA TOTAL					1		1			\$23,146,019	\$20,946,716	\$0	\$0	\$44,092,735
PAWNEE	59 (8 35119	05 US064	4.17	RIGHT OF WAY	2027	US-64: FROM SH-99 WEST JCT EXTEND EAST 4.1 MILES		RW	\$240,000	\$60,000	\$0	\$0	\$300,000
PAWNEE	59 (8 36274	5 SH099		RIGHT OF WAY	2027	SH-99: FROM THE CIMARRON TURNPIKE EXTEND NORTH TO US-64		RW	\$240,000	\$60,000	\$0	\$0	\$300,000
PAWNEE TOTAL			_							\$480,000	\$120,000	\$0	\$0	\$600,000
PAYNE	60 0	4 26555	04 US177	6.00	GRADE, DRAIN & SURFACE	2027	US-177: FROM THE CIMARRON TURNPIKE SPUR, EXTEND NORTH 6 MILES			\$2,243,495	\$6,730,485	\$0	\$0	\$8,973,981
PAYNE	60 0	4 34979	04 IS035		PAVEMENT REHABILITATION	2027	I-35: FROM THE NORTH END OF THE CIMARRON RIVER BRIDGE NORTH OF GUTHRIE EXT 5 MILES TO MULHALL ROAD.		PM	\$2,500,000	\$2,500,000	\$0	\$0	\$5,000,000
PAYNE TOTAL				_	1					\$4,743,495	\$9,230,485	\$0	\$0	\$13,973,981
PITTSBURG	61 (31860	04 US270	0.01	BRIDGE REHABILITATION	2027	US-270: OVER A OK RAILROAD & 9TH ST UNDER			\$3,594,065	\$898,516	\$0	\$0	\$4,492,581
PITTSBURG	61 (31861	04 US270	0.01	BRIDGE REHABILITATION	2027	US-270: OVER A OK RAILROAD & 16TH ST UNDER		PM	\$3,594,065	\$898,516	\$0	\$0	\$4,492,581
PITTSBURG	61 (34946	06 SH031	. 0.80	UTILITIES	2027	SH-31: OVER BLUE CREEK, 13.45 MI EAST OF JCT US-270 UT FOR 34946(04)		UT	\$164,528	\$41,132	\$0	\$0	\$205,660
PITTSBURG	61 (2 38347	04 US270	0.02	BRIDGE & APPROACHES	2027	US-270: OVER RR, 11.3 MI EAST OF US-69B JCT		PM	\$5,613,500	\$926,500	\$0	\$0	\$6,540,000
PITTSBURG TOTAL			_						_	\$12,966,158	\$2,764,665	\$0	\$0	\$15,730,823
PONTOTOC	62 (3 23284	.8		BRIDGE PAINTING	2027	DIVISION 3: BRIDGE PAINT PROJECTS		PM	\$0	\$200,000	\$0	\$0	\$200,000
PONTOTOC	62 0	3 38231)7		SAFETY IMPROVEMENT	2027	DISTRICT 3: SAFETY IMPROVEMENTS		PM	\$0	\$1,000,000	\$0	\$0	\$1,000,000
PONTOTOC TOTAL										\$5,613,500	\$2,126,500	\$0	\$0	\$1,200,000
POTTAWATOMIE	63 (3 35764	06 SH009A	3.54	UTILITIES	2027	SH-9A: FROM SH-3E, NORTH 3.5 MILES TO I-40 - UT FOR 35764(04)		UT	\$264,000	\$66,000	\$0	\$0	\$330,000
POTTAWATOMIE	63 (3 36216	9 SH270	2.21	UTILITIES	2027	SH-270: FROM 0.9 MILES WEST OF THE OKLAHOMA COUNTY LINE, EAST 3.1 MI - UT FOR 36216(04)		UT	\$264,000	\$66,000	\$0	\$0	\$330,000
POTTAWATOMIE TOTAL										\$528,000	\$132,000	\$0	\$0	\$660,000
PUSHMATAHA	64 (35078	06 US271	. 4.55	UTILITIES	2027			UT	\$75,472	\$18,868	\$0	\$0	\$94,340
PUSHMATAHA	64 (35603	05 SH002	0.50	RIGHT OF WAY	2027	SH-2: OVER THE KIAMICHI RIVER, 17.0 MI NORTH OF JCT SH-3 RW FOR JP 35603(04)		RW	\$80,000	\$20,000	\$0	\$0	\$100,000
PUSHMATAHA	64 (35605	05 SH002	0.50	RIGHT OF WAY	2027			RW	\$80,000	\$20,000	\$0	\$0	\$100,000
PUSHMATAHA	64 (2 23144	22		BRIDGE WATER PROOF SEAL	2027			PM	\$0	\$50,000	\$0	\$0	\$50,000
PUSHMATAHA	64 (2 23145	24		BRIDGE PAINTING	2027			PM	\$0	\$800,000	\$0	\$0	\$800,000
PUSHMATAHA	64 (2 23145	!5		JOINT SEAL/REPAIR	2027	DISTRICT 2: BRIDGE MAINTENANCE - VARIOUS LOCATIONS (JOINT REPAIR)		PM	\$0	\$200,000	\$0	\$0	\$200,000
PUSHMATAHA TOTAL										\$235,472	\$1,108,868	\$0	\$0	\$1,344,340
ROGERS	66 (8 32694	04 US412	6.44	PAVEMENT REHABILITATION	2027				\$43,600,000	\$9,810,000	\$0	\$0	\$53,410,000
ROGERS			5 SH066	5.00	RIGHT OF WAY	2027	SH-66: FROM 2 MI WEST OF SH-266 EXTEND EAST 5 MI		PM	\$240,000	\$60,000	\$0	\$0	\$300,000
	66 (36288	5 511000	5.00		2027								
ROGERS TOTAL	66 (36288	5 511000	, 5.00		2027				\$43,840,000	\$9,870,000	\$0	\$0	\$53,710,000
ROGERS TOTAL SEMINOLE SEMINOLE TOTAL		18 36288 13 35015			UTILITIES	2027	SH-9: OVER TIGER & UNNAMED CREEKS, 4.9 & 5.0 MILES EAST OF SH-99 - UT FOR 35015(04)		UT	\$43,840,000 \$168,000 \$168,000	\$9,870,000 \$42,000 \$42,000	\$0 \$0 \$0	\$0 \$0 \$0	\$53,710,000 \$210,000 \$210,000



County	Co No Div	Job Pie	ece	HWY No	Length Miles	Proj Work Desc	FFY	JP Description	Fed Source	Prj Sfx	ed Amt	State Amt	Other Amt	Advanced Construction	otal Amt
SEQUOYAH	68	01	1767008	IS040	0.47	RIGHT OF WAY	2027	I-40/US-59 INTERCHANGE IN SALLISAW RW FOR 17670(07)		RW	\$915,600	\$228,900	\$0	\$0	\$1,144,500
SEQUOYAH	68	01	3122204	IS040	0.36	BRIDGE & APPROACHES	2027	I-40: OVER US-64, 9.10 MI. & OVER OLD US-64 (SEQUOYAH ST.), 15.0 MI E OF US-59 JCT.		PM	\$8,366,640	\$2,091,660	\$0	\$0	\$10,458,300
SEQUOYAH	68	01	3210604	IS040	0.50	INTERCHANGE	2027	I-40: ACCESS IMPROVEMENTS AT I-40/US-64 JCT. (MP 325)		PM	\$3,131,608	\$782,902	\$0	\$0	\$3,914,510
SEQUOYAH	68	01	3346506	US064	2.72	UTILITIES	2027	US-64: OVER GARRISON CR. TRIB. O'FLOW, & GENERAL OVERFLOWSAPPROX. 20 MI. EAST OF US- 59 JCT UT FOR 33465(04) & (07)		UT	\$400,000	\$100,000	\$0	\$0	\$500,000
SEQUOYAH	68	01	3585305	SH100	3.57	RIGHT OF WAY	2027	SH-100: FROM APPROX 3.6 MI W OF SH-82, EXTEND EAST TO SH-82 JCT.RW FOR 35853(04)		RW	\$4,000,000	\$1,000,000	\$0	\$0	\$5,000,000
SEQUOYAH TOTAL											\$16,813,848	\$4,203,462	\$0	\$0	\$21,017,310
STEPHENS	69	07	2943812			JOINT SEAL/REPAIR	2027	DISTRICT 7: BRIDGE JOINT REPAIR			\$0	\$800,000	\$0	\$0	\$800,000
STEPHENS	69	07	3007811			BRIDGE WATER PROOF SEAL	2027	DISTRICT 7: BRIDGE WATER PROOF SEAL			\$0	\$80,000	\$0	\$0	\$80,000
STEPHENS	69	07	3007911			BRIDGE PAINTING	2027	DISTRICT 7: BRIDGE PAINTING			\$0	\$1,200,000	\$0	\$0	\$1,200,000
STEPHENS TOTAL											\$0	\$2,080,000	\$0	\$0	\$2,080,000
								US-64: BEGIN AT JCT OF MAIN STREET IN GUYMON, EXTEND EAST 0.8 MILES TO JCT US-54				<i>+_,,</i>			+=,===,===
TEXAS	70	06	3280604	US064		GRADE, DRAIN & SURFACE	2027	UPRR CONCRETE SURFACE, DOT 596139E, MILEPOST 472.86			\$6,080,000	\$1,520,000	\$0	\$0	\$7,600,000
TEXAS	70	06	3280608	US064	0.77	CROSSING IMPR. & R/R SIGNALS				PM	\$48,000	\$12,000	\$0	\$0	\$60,000
TEXAS	70	06	3555812	SH136	4.88	UTILITIES	2027	SH-136: BEGINNING AT JCT US-64, EXTEND NORTH 4.88 MI (UT FOR 35558(04))		UT	\$400,000	\$100,000	\$0	\$0	\$500,000
TEXAS	70	06	3574106	SH136	6.02	UTILITIES	2027	SH-136: BEGIN 4.88 MI NORTH OF JCT US-64, EXTEND NORTH 6.1 MI (UT FOR 35741(04))		UT	\$400,000	\$100,000	\$0	\$0	\$500,000
TEXAS TOTAL											\$6,928,000	\$1,732,000	\$0	\$0	\$8,660,000
TULSA	72	08	2093106	US169	0.50	UTILITIES	2027	US-169: INTERCHANGE AT BROKEN ARROW EXPRESSWAY		UT	\$1,274,479	\$318,620	\$0	\$0	\$1,593,099
TULSA	72	08	2889604	US064	2.00	GRADE, DRAIN & SURFACE	2027	US-64: FROM SOUTH 161ST STREET EXTEND SE 1.85 MILES TO MINGO ROAD			\$5,600,000	\$5,600,000	\$0	\$0	\$11,200,000
TULSA	72	08	3196604	SH151	2.27	GRADE, DRAIN & SURFACE	2027	SH-151: FROM SH-51 TO US-64		PM	\$6,792,453	\$1,509,434	\$0	\$0	\$8,301,887
TULSA	72	08	3512005	US075	3.00	RIGHT OF WAY	2027	US-75: FROM 151ST NORTH 3 MILES TO 121ST.		RW	\$0	\$2,000,000	\$0	\$0	\$2,000,000
TULSA	72	08	3515604	US169	0.20	BRIDGE & APPROACHES	2027	US-169: UNDER E. 96TH STREET. APPROX. 5 MILES NORTH OF SH-266			\$7,547,170	\$1,886,792	\$0	\$0	\$9,433,962
TULSA TOTAL											\$21,214,102	\$11,314,846	\$0	\$0	\$32,528,948
WASHITA	75	05	3614505	IS040	0.20	RIGHT OF WAY	2027	I-40: N FRONTAGE ROAD OVER TURKEY CR, 6.5 MILES EAST OF THE BECKHAM C/L. RW FOR (04).		RW	\$16,000	\$4,000	\$0	\$0	\$20,000
WASHITA	75	05	3614605	IS040	0.20	RIGHT OF WAY	2027	I-40: S FRONTAGE ROAD OVER CLINTON LAKE, 8.1 MILES EAST OF THE BECKHAM C/L. RW FOR (04).		RW	\$16,000	\$4,000	\$0	\$0	\$20,000
WASHITA TOTAL											\$32,000	\$8,000	\$0	\$0	\$40,000
WOODS	76	06	3623005	US064	0.18	RIGHT OF WAY	2027	US-64: OVER UNNAMED CREEK (ALVA). 0.5 MI WEST JCT US-281(RW FOR 3623004)		PM	\$80,000	\$20,000	\$0	\$0	\$100,000
WOODS TOTAL											\$80,000	\$20,000	\$0	\$0	\$100,000
											<i>400,000</i>	<i>\$20,000</i>	, U	, U	<i>φ</i> 100,000
Grand Total											\$598,898,945	\$405,065,034	\$33,651,000	\$0	\$1,031,074,979

SECTION 6: FREIGHT INVESTMENT PLAN PROJECTS

ODOT updated the Oklahoma Freight Transportation Plan (OFTP) in January of 2023 to provide a safe, reliable, and productive freight transportation system that will support the growing economy and population in the state. It is intended to accomplish the following outcomes:

- Increase attention and focus on freight needs and opportunities.
- Improve coordination of freight planning across multiple modes.
- Provide guidance for other state and regional/metropolitan freight planning efforts.
- Obtain input from the public and private stakeholders regarding state freight planning.

This OFTP was developed to be consistent with the Fixing America's Surface Transportation Act (FAST Act) and the Infrastructure Investment and Jobs Act (IIJA). The FAST Act established a new funding category dedicated to freight – the National Highway Freight Program (NHFP) – and required that states identify the use of NHFP funds within a state freight plan, which includes certain specified elements. The IIJA calls for additional elements and updates every four years. The complete OFTP can be viewed <u>here</u>.

SECTION 7: TRANSIT PROGRAMS

The Federal Transit Administration (FTA) supports public transportation planning, capital purchases, construction, and operations in numerous ways. It administers grant programs to fund the multimodal transportation efforts of MPOs and the State and includes funding for five Mobility Management programs. FTA also provides technical assistance on a broad range of planning and operational topics including regional and statewide planning and programming; corridor planning; environmental project reviews; travel demand forecasting; financial planning; land use planning and public involvement. FTA planning assistance is organized within the following three areas: transportation systems planning, project planning and development, and environmental review of proposed projects. Financial assistance for capital construction, purchases, operational, and administrative expenses are also available under FTA administered programs.

FFY 2024 - 2027 STIP FFY 2024 TRANSIT STATEWIDE LINE ITEMS

County	JP No.	Project No.	HW	Work Type	Description	Project Program Year	Federal	State	Other
STATEWIDE	26107()	STPTRF-9025()	TRANS	TRANSIT PROGRAMS	STATE TRANSIT REVOVING FUND	2024	\$0	\$10,750,000	\$0
STATEWIDE	25928()	FTA5311-TP-24()	TRANS	TRANSIT PROGRAMS	FTA SECTION 5311/5340, NONURBANIZED AREA FORMULA GRANT PROGRAM, FY 2023 APPORTIONMENT	2024	\$18,574,765	\$0	\$34,236,732
STATEWIDE	34000()	FTA5310-TP-24()	TRANS	TRANSIT PROGRAMS	FTA SECTION 5310, TRANSPORTATION PROGRAM FOR ELDERLY & PERSONS WITH DISABILITIES, FY 2023 APPORTIONMENT	2024	\$2,950,591	\$0	\$278,134
STATEWIDE	15612()	FTA5303-TP-24()	TRANS	TRANSIT PROGRAMS	FTA SECTION 5303, METROPOLITAN PLANNING PROGRAM FY 2023 APPORTIONMENT	2024	\$2,495,594	\$0	\$790,463
STATEWIDE	26086()	FTARTAP-0945()	TRANS	TRANSIT PROGRAMS	FTA SECTION 5311 (b) - RURAL TRANSIT ASSISTANCE PROGRAM FY 2023 APPORTIONMENT	2024	\$335,002	\$0	\$0
STATEWIDE	32598()	FTA5304-TP-24()	TRANS	TRANSIT PROGRAMS	FTA SECTION 5304, STATEWIDE PLANNING PROGRAM FY 2023 APPORTIONMENT	2024	\$666,259	\$66,625	\$0
STATEWIDE	29129()	FTA-5339-BBF()	TRANS	TRANSIT PROGRAMS	FTA SECTION 5339(a) - BUS AND BUS FACILITIES (FY 2023 NONURBANIZED AREA APPORTIONMENT)	2024	\$3,500,000	\$0	\$617,647
STATEWIDE	32035()	FTA-5329-TP-24()	TRANS	TRANSIT PROGRAMS	FTA SECTION 5329 STATE SAFETY OVERSIGHT FORMULS GRANT PROGRAM (FY 2023 APPORTIONMENT)	2024	\$475,848	\$47,584	\$0
STATEWIDE	N/A	N⁄A	TRANS	CHOCTAW NATION OF OKLAHOMA- TRIBAL TRANSIT	FTA SECTION 5339 B BUS AND BUS FACILITIES GRANT FY24 DISCRETIONARY FUNDS - BUILD A TRIBAL TRANSIT ADMINISTRATION OFFICE BUILDING.	2024	\$5,000,000	\$0	\$1,250,000
STATEWIDE Total \$33,998,059 \$10,864,209									\$37,172,976

FFY 2024 - 2027 STIP FFY 2025 TRANSIT STATEWIDE LINE ITEMS

County	JP No.	Project No.	HW	Work Type	Description	Project Program Year	Federal	State	Other
STATEWIDE	26107()	STPTRF-9025()	TRANS	TRANSIT PROGRAMS	STATE TRANSIT REVOVING FUND	2025	\$0	\$10,750,000	\$0
STATEWIDE	25928()	FTA5311-TP-25()	TRANS	TRANSIT PROGRAMS	FTA SECTION 5311/5340, NONURBANIZED AREA FORMULA GRANT PROGRAM, FY 2024 APPORTIONMENT	2025	\$18,574,765	\$0	\$34,236,732
STATEWIDE	34000()	FTA5310-TP-25()	TRANS	TRANSIT PROGRAMS	FTA SECTION 5310, TRANSPORTATION PROGRAM FOR ELDERLY & PERSONS WITH DISABILITIES, FY 2024 APPORTIONMENT	2025	\$2,950,591	\$0	\$278,134
STATEWIDE	15612()	FTA5303-TP-25()	TRANS	TRANSIT PROGRAMS	FTA SECTION 5303, METROPOLITAN PLANNING PROGRAM FY 2024 APPORTIONMENT	2025	\$2,495,594	\$0	\$790,463
STATEWIDE	26086()	FTARTAP-0945()	TRANS	TRANSIT PROGRAMS	FTA SECTION 5311 (b) - RURAL TRANSIT ASSISTANCE PROGRAM (FY 2024 APPORTIONMENT)	2025	\$335,002	\$0	\$0
STATEWIDE	32598()	FTA5304-TP-25()	TRANS	TRANSIT PROGRAMS	FTA SECTION 5304, STATEWIDE PLANNING PROGRAM FY 2024 APPORTIONMENT	2025	\$666,259	\$66,625	\$0
STATEWIDE	29129()	FTA-5339-BBF()	TRANS	TRANSIT PROGRAMS	FTA SECTION 5339(a) - BUS AND BUS FACILITIES (FY 2024 NONURBANIZED AREA APPORTIONMENT)	2025	\$3,500,000	\$0	\$617,647
STATEWIDE	32035()	FTA-5329-TP-25()	TRANS	TRANSIT PROGRAMS	FTA SECTION 5329 STATE SAFETY OVERSIGHT FORMULS GRANT PROGRAM (FY 2024 APPORTIONMENT)	2025	\$475,848	\$47,584	\$0
STATEWIDE Total							\$28,998,059	\$10,864,209	\$35,922,976

FFY 2024 - 2027 STIP FFY 2026 TRANSIT STATEWIDE LINE ITEMS

County	JP No.	Project No.	HW	Work Type	Description	Project Program Year	Federal	State	Other
STATEWIDE	26107()	STPTRF-9025()	TRANS	TRANSIT PROGRAMS	STATE TRANSIT REVOVING FUND	2026	\$0	\$10,750,000	\$0
STATEWIDE	25928()	FTA5311-TP-25()	TRANS	TRANSIT PROGRAMS	FTA SECTION 5311/5340, NONURBANIZED AREA FORMULA GRANT PROGRAM, FY 2025 APPORTIONMENT	2026	\$18,574,765	\$0	\$34,236,732
STATEWIDE	34000()	FTA5310-TP-25()	TRANS	TRANSIT PROGRAMS	FTA SECTION 5310, TRANSPORTATION PROGRAM FOR ELDERLY & PERSONS WITH DISABILITIES, FY 2025 APPORTIONMENT	2026	\$2,950,591	\$0	\$278,134
STATEWIDE	15612()	FTA5303-TP-25()	TRANS	TRANSIT PROGRAMS	FTA SECTION 5303, METROPOLITAN PLANNING PROGRAM FY 2025 APPORTIONMENT	2026	\$2,495,594	\$0	\$790,463
STATEWIDE	26086()	FTARTAP-0945()	TRANS	TRANSIT PROGRAMS	FTA SECTION 5311 (b) - RURAL TRANSIT ASSISTANCE PROGRAM (FY 2025 APPORTIONMENT)	2026	\$335,002	\$0	\$0
STATEWIDE	32598()	FTA5304-TP-25()	TRANS	TRANSIT PROGRAMS	FTA SECTION 5304, STATEWIDE PLANNING PROGRAM FY 2025 APPORTIONMENT	2026	\$666,259	\$66,625	\$0
STATEWIDE	29129()	FTA-5339-BBF()	TRANS	TRANSIT PROGRAMS	FTA SECTION 5339(a) - BUS AND BUS FACILITIES (FY 2025 NONURBANIZED AREA APPORTIONMENT)	2026	\$3,500,000	\$0	\$617,647
STATEWIDE	32035()	FTA-5329-TP-25()	TRANS	TRANSIT PROGRAMS	FTA SECTION 5329 STATE SAFETY OVERSIGHT FORMULS GRANT PROGRAM (FY 2025 APPORTIONMENT)	2026	\$475,848	\$47,584	\$0
STATEWIDE Total \$28,998,059								\$10,864,209	\$35,922,976

FFY 2024 - 2027 STIP FFY 2027 TRANSIT STATEWIDE LINE ITEMS

County	JP No.	Project No.	HW	Work Type	Description	Project Program Year	Federal	State	Other
STATEWIDE	26107()	STPTRF-9025()	TRANS	TRANSIT PROGRAMS	STATE TRANSIT REVOVING FUND	2027	\$0	\$10,750,000	\$0
STATEWIDE	25928()	FTA5311-TP-25()	TRANS	TRANSIT PROGRAMS	FTA SECTION 5311/5340, NONURBANIZED AREA FORMULA GRANT PROGRAM, FY 2026 APPORTIONMENT	2027	\$18,574,765	\$0	\$34,236,732
STATEWIDE	34000()	FTA5310-TP-25()	TRANS	TRANSIT PROGRAMS	FTA SECTION 5310, TRANSPORTATION PROGRAM FOR ELDERLY & PERSONS WITH DISABILITIES, FY 2026 APPORTIONMENT	2027	\$2,950,591	\$0	\$278,134
STATEWIDE	15612()	FTA5303-TP-25()	TRANS	TRANSIT PROGRAMS	FTA SECTION 5303, METROPOLITAN PLANNING PROGRAM FY 2026 APPORTIONMENT	2027	\$2,495,594	\$0	\$790,463
STATEWIDE	26086()	FTARTAP-0945()	TRANS	TRANSIT PROGRAMS	FTA SECTION 5311 (b) - RURAL TRANSIT ASSISTANCE PROGRAM (FY 2026 APPORTIONMENT)	2027	\$335,002	\$0	\$0
STATEWIDE	32598()	FTA5304-TP-25()	TRANS	TRANSIT PROGRAMS	FTA SECTION 5304, STATEWIDE PLANNING PROGRAM FY 2026 APPORTIONMENT	2027	\$666,259	\$66,625	\$0
STATEWIDE	29129()	FTA-5339-BBF()	TRANS	TRANSIT PROGRAMS	FTA SECTION 5339(a) - BUS AND BUS FACILITIES (FY 2026 NONURBANIZED AREA APPORTIONMENT)	2027	\$3,500,000	\$0	\$617,647
STATEWIDE	32035()	FTA-5329-TP-25()	TRANS	TRANSIT PROGRAMS	FTA SECTION 5329 STATE SAFETY OVERSIGHT FORMULS GRANT PROGRAM (FY 2026 APPORTIONMENT)	2027	\$475,848	\$47,584	\$0
STATEWIDE Total \$28,998,059 \$10,8									\$35,922,976

ODOT Transit Asset Management – Transit State of Good Repair Targets

ODOT administers FTA Sections 5311, 5310, 5339(a), 5329, and 5303 program funds for the State of Oklahoma. Section 5311 funding is primarily used for operating and administrative purposes, while capital funding is primarily funded through the 5339(a), and 5310 grant programs. Capital funds for 5339 are allocated to subrecipients based on performance measures collected by ODOT annually as well as asset condition (percent past ULB). The measures used vary from year to year, and are determined by ODOT with input from the subrecipients at the time that funding is made available. Capital funds for 5310 are allocated based on the amount of funding available, and the number of applications received. Applicants must answer a series of questions regarding their agency and their service, which allows ODOT to take into consideration a prospective subrecipients state of good repair.

In order to include TAMP in the 5339(a) funding and performance measure decision process, ODOT determines the percent of our subrecipients' fleets that are past their ULB without taking into account the subrecipients fleet size or funding. Using these ULB percentages, ODOT then looks at each subrecipients' fleet size, population in their service area, passenger trips and revenue miles to determine a final dollar amount for ODOT's participating subrecipients. This process allows ODOT to see which agencies needed funding, based off how much of their fleet is past the ULB, but also takes into consideration the population they serve, and the amount of service the subrecipient provides that population. Utilizing these performance measures and statistics allows ODOT to evenly distribute funding between the participating subrecipients based on the needs of the subrecipients fleet but also the population to whom they provide service.

Performance Targets										
Asset Category	Asset Class	Performance Measure	FY 2023 Target*	FY 2024 Target*						
	Automoblie (AO)		33.33	83.33						
	Bus (BU)		43.59	33.33						
	Over the Road Bus (OTR)		45.45	50						
Rolling Stock	Cutaway (CU)		42.4	30.32						
Koning Stock	Minivan (MV)	Percentage vehicles that	17.63	14.65						
	School Bus (SB)	have met or exceeded their Useful Life Benchmark (ULB)		0						
	Sport Utility Vehicle (SV)		86.86	80						
	Van (VN)		3.84	6.72						
	Automoblie (AO)		45	50						
Equipment	Trucks (TR)		38	38						
Facilities	Administrative and Maintenance	Percentage of facilities within asset class rated	11.00	10.00						
Facilities	Passenger and Parking	below condition 3 on the TERM Scale	0	33.33						
*Percent at or Past ULB (Rolling Stock and Equipement) or Percent below 3 on the TERM Scale (facilities)										

SECTION 8: METROPOLITAN PLANNING ORGANIZATIONS

Federal regulations require a Metropolitan Planning Organization (MPO) to implement transportation planning processes to include the development of a transportation improvement program (TIP) in cooperation with the State and public transit operators. TIPs are developed by MPOs, designated by the governor, and dictate priorities for each individual metropolitan area. The TIPs are included in the STIP without modification.

The Department partners with the state's four major MPO areas (Oklahoma City, Tulsa, Lawton, and Enid) to ensure consistency between the TIPs and the STIP. These ongoing partnerships strengthen the working relationships between the Department and the MPOs in their day-to- day planning activities.

The Department also coordinates with the Frontier MPO and the Arkansas DOT in maintaining the planning process for the bi-state MPO in the Ft. Smith area.

The new Chisholm Trail MPO, representing the Enid area, was designated on December 29, 2023. ODOT is working with Chisholm Trail MPO to establish a TIP for their region. The Chisholm Trail MPO TIP will be added via amendment once it has been developed and approved

METROPOLITAN PLANNING ORGANIZATIONS

Association of Central Oklahoma Governments (ACOG) Mark W. Sweeney, AICP, Executive Director 4205 N. Lincoln BLVD Oklahoma City, OK 73105 Fax: (405) 234-2200; Phone: (405) 234-2264 www.acogok.org

ACOG TIP

The transportation planning boundary includes all of Oklahoma and Cleveland Counties and portions of Canadian, Grady, Logan and McClain Counties.

Lawton Metropolitan Planning Organization (LMPO) Stanley Booker, Chairperson 212 S.W. 9th Street Lawton, OK 73501 Phone: (580) 581-3375 www.lawtonmpo.org LMPO TIP The transportation planning boundary consists of the area within the Lawton city limits, with minor adjustments, excluding Fort Sill.

Chisholm Trail Metropolitan Planning Organization (MPO)

David Mason, Chairperson 401 W Owen K Garriot Rd. Enid, OK 73701 Phone: (580) 616-7246 www.chisholmtrailmpo.org

Chisholm Trail TIP*

The transportation planning boundary consists of the City of Enid, the Town of North Enid, and portions of Garfield County.

Indian Nations Council of Government (INCOG) Rich Brierre, Executive Director 2 W. 2nd Street, STE 800 Tulsa, OK 74103 Fax: (918) 583-1024; Phone: (918) 584-7526 www.incog.org INCOG TIP

The transportation planning boundary includes Tulsa County and portions of Creek, Osage, Rogers and Wagoner Counties.

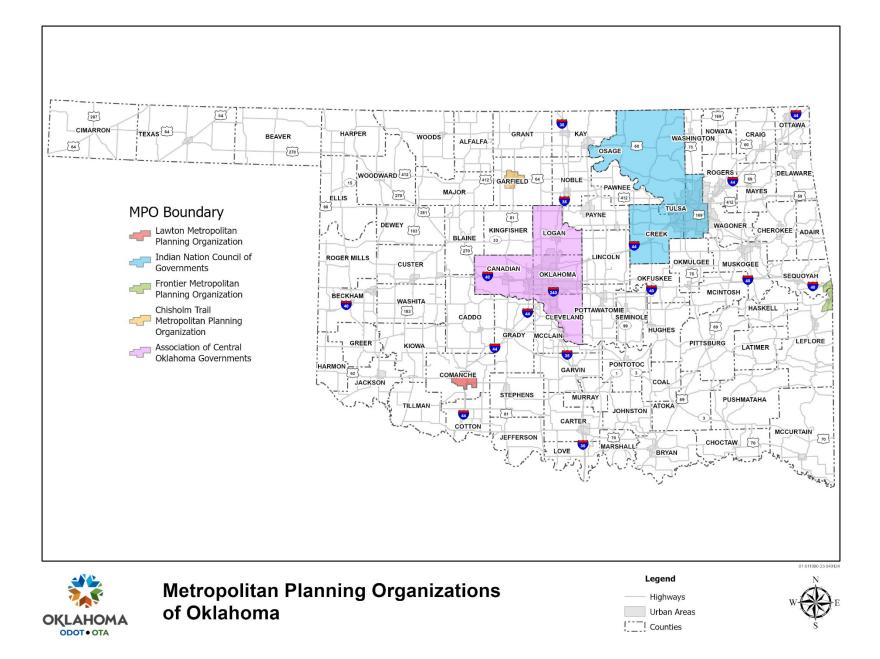
Frontier Metropolitan Planning Organization (Bi-State MPO) Reese Brewer, Director

1109 S. 16th Street Ft. Smith AR, 72902 Fax: (479) 785-1964 Phone: (479) 785-2652 <u>www.frontiermpo.org</u> Frontier MPO TIP

The transportation planning boundary includes portions of Leflore and Sequoyah Counties in Oklahoma, as well as two Counties in Arkansas.

*The Chisholm Trail MPO TIP is forthcoming and will be amended to STIP upon approval.

MPO BOUNDARY MAP



SECTION 9: TRIBAL TRANSPORTATION PROGRAM

Tribal Governments and the Bureau of Indian Affairs (BIA) work in partnership with the Federal Highway Administration of Tribal Transportation to achieve Tribal Transportation Program (TTP) planning on Tribal lands. The Tribal transportation planning process includes development of a long-range transportation plan (LRTP) that is approved by the Tribal Government.

Tribal Governments develop a financially constrained year-by-year plan, detailing projects and activities with funding sources expected to be carried out over the next four years, known as a Tribal Transportation Improvement Program (TTIP). The TTIP must be consistent with the Tribe's LRTP, updated as necessary by the Tribal Government, and be changed only by the Tribal Government. FHWA approval of the TTIP authorizes the Tribal Government to expend TTP funds for the projects and activities shown in the TTIP.

In Oklahoma, Tribal Governments, BIA, FHWA, State and MPOs keep an open channel of communication and are partners in the transportation planning and decision-making process. Tribal Transportation Improvement Programs may be accessed at the following link. <u>Oklahoma TTIP</u>

SECTION 10: COUNTY IMPROVEMENTS FOR ROADS AND BRIDGES PROGRAM

House Bill 1176, 2006 legislation, created the County Improvements for Roads and Bridges (CIRB) program which provides a long-term state funding increase for the sole purpose of construction or reconstruction of county roads or bridges on the county highway system that are of the highest priority.

The Department and Counties have prepared a five-year construction work plan comprised of improvements to the county system that advance the safety and mobility benefits realized by the traveling public and commerce. The Work Plan may be accessed at the following link. <u>2024-2028 CIRB</u>

SECTION 11: FEDERAL LANDS HIGHWAY PROGRAM

The Federal Lands Highway Program provides funding for use by the Federal Land Management Agencies (FLMAs) and Federal Highway Administration for the planning, design, construction or reconstruction of designated public roads that provide access to, through or within Federal or Tribal lands. The Central Federal Lands (CFL) Highway Division and the FLMAs such as, the National Park Service (NPS), USDA Forest Service (Forest Service), U.S. Fish and Wildlife Service (USFWS), Bureau of Indian Affairs (BIA) and Tribal Governments, Bureau of Land Management (BLM), Department of Defense (DOD), U.S. Army Corps of Engineers (USACE), and the Bureau of Reclamation (BOR), jointly develop transportation projects based on the need and availability of funds.

All Federal Lands Highway Program project applications are included in the STIP without modification.

Oklahoma Projects in 2024-2027 CFL TIP

Project Name	Award Year	State	County	FLMA Unit	Project Description	Type of Work	Primary Fund Source	Program Amount	Funds From Title	Delivered By	Phase	Congressional District	FLMA Region
OK FW SQH T501(1) Rehab Riverbank & Sandtown Woods Tr	2025	ОК			This project is for additional non-ERFO eligible work to accompany the OK ERFO SEQU T500(1) HORTON SLOUGH TRAIL project. Scope of work includes, but not limited to additional riprap and bank stabilization work in the area running from Deck 1 to the old Deck 4 location.		FLTP - FWS	\$2,298,000	Title 23	CFL	In design	ОК-2	FWS-2-SW
OK FLAP ALF CR210(1) GARVIN ROAD	2026	ОК		Salt Plains NWR	Rehabilitate Garvin Road	4R	FLAP - CFL	\$5,140,000	Title 23	CFL	In design	ОК-3	FWS-6- MtPr
OK FTFW WIMO 14(1) MEERS ROAD (SH115)	2027	ОК	Comanche	Wichita Mountains NWR	4.0 mi. rehab/repave bike trail and shoulder along Meers Rd. (Route #100 SH115).	ЗR	FLTP - FWS	\$4,620,000	Title 23	CFL	In design	ОК-4	FWS-2-SW
KAW LAKE, OK SARGE CREEK	2024	ОК	Osage	Kaw Lake	2 mi road with parking lot with parking, campground, day use area	3R	FLTP - USACE	\$1,750,000	Title 23	USACE	Construction		USACE- NW

SECTION 12: THE PUBLIC INVOLVEMENT PROCESS

The State of Oklahoma, FHWA, Tribal Governments and MPOs partner in the transportation planning process and are proactive in fostering and assuring a full and open access public involvement process when developing the STIP and TIPs. Timely, accurate and complete information about transportation issues, processes and documents are made available to the public through various methods. The public is provided access by use of the ODOT web site, publishing Notices of Availability and press releases. Citizens are provided the opportunity and are encouraged to review and comment during the initial development phase and on major revisions.

The State has a <u>documented process</u> for cooperating with nonmetropolitan local officials that is separate and discrete from the public involvement process and provides an opportunity for their participation in the development of the STIP (<u>23 CFR 450.210(b)</u>). Outside of the metropolitan planning areas, transportation projects are selected by the State in consultation with affected nonmetropolitan local officials.

The following section includes public comments, Certification and the adopted STIP and TIP Development/Amendment Process. This process, agreed to by the State, FHWA, FTA and MPOs, is designed to ensure consistency and cooperation in developing Oklahoma's transportation system.



CERTIFICATION STATEWIDE TRANSPORTATION IMPROVEMENT PROGRAM FFY 2024 -2027

The Oklahoma Department of Transportation hereby certifies that the transportation planning process is being carried out in accordance with all applicable requirements of:

- 23 U.S.C. 134 and 135, 49 U.S.C. 5303 and 5304, and this part;
- Title VI of the Civil Rights Act of 1964, as amended (42 U.S.C. 2000d-1) and 49 CFR part 21;
- 49 U.S.C. 5332, prohibiting discrimination on the basis of race, color, creed, national origin, sex, or age in employment or business opportunity;
- Section 1101(b) of the MAP-21 (Pub. L. 112-141) and 49 CRF part 26 regarding the involvement of disadvantaged business enterprises in USDOT funded projects;
- 23 CFR part 230, regarding implementation of an equal employment opportunity program on Federal and Federal-aid highway construction contracts;
- The provisions of the Americans with Disabilities Act of 1990 (42 U.S.C. 12101 *et seq.*) and 49 CFR parts 27,37, and 38;
- In States containing nonattainment and maintenance areas, sections 174 and 176(c) and (d) of the Clean Air Act, as amended (42 U.S.C. 7504, 7506 (c) and (d)) and 40 CFR part 93;
- The Older Americans Act, as amended (42 U.S.C. 6101), prohibiting discrimination on the basis of age in programs or activities receiving Federal financial assistance;
- Section 324 of title 23 U.S.C., regarding the prohibition of discrimination based on gender; and
- Section 504 of the Rehabilitation Act of 1973 (29 U.S.C. 794) and 49 CFR part 27 regarding discrimination against individuals with disabilities.

In addition, the Oklahoma Department of Transportation ensures:

- Public involvement was provided for in the development of the FFY 2024-2027 STIP as required by 23 CFR part 450;
- The Transportation Improvement Programs for the Metropolitan Planning areas are included without modification and have been approved by the Governor or his designee;
- The STIP only contains projects which are consistent with the Oklahoma Statewide Long Range Transportation Plan.

Tim Gatz Executive Director

"The mission of the Oklahoma Department of Transportation is to provide a safe, economical, and effective transportation network for the people, commerce and communities of Oklahoma."

PROCEDURES FOR DEVELOPING THE TIP AND STIP

PROCEDURES FOR DEVELOPING THE OKLAHOMA METROPOLITAN PLANNING ORGANIZATIONS (MPO) TRANSPORTATION IMPROVEMENT PROGRAM (TIP) and THE OKLAHOMA STATEWIDE TRANSPORTATION IMPROVEMENT PROGRAM (STIP)

Title 23 USC 135(g)(1) requires each State to develop a Statewide Transportation Improvement Program (STIP) for all areas of the State to cover a period of 4 years and be updated every 4 years or more frequently if the Governor elects to update more frequently. In addition, Title 23 USC 134(j)(1) requires Metropolitan Planning Organizations (MPO) designated for each metropolitan area to develop a Transportation Improvement Program(TIP) in the area for which the MPO is designated, in cooperation with the State and affected public transportation operators. In accordance with these requirements, the Oklahoma Department of Transportation (ODOT) in cooperation with the Association of Central Oklahoma Governments (ACOG), the Indian Nations Council of Governments (INCOG), the Lawton Metropolitan Planning Organization (LMPO), the Frontier Metropolitan Planning Organization (FTA), have developed the following procedures and deadlines for coordinating and approving the TIP's.

TIP DEVELOPMENT PROCEDURES AND DEADLINES

PROCEDURE	DEADLINE
The MPOs will begin the preparation of a 4 year TIP biennially (2 years after the initial approval) or more frequently. All projects within the boundaries of a metropolitan study area requiring Federal participation, excluding projects undertaken on the National Highway System (NHS), and pursuant to the National Highway Performance Program (NHPP), will be selected by the MPOs designated for such area in consultation with the State and in conformance with the approved Metropolitan Transportation Plan for such area. Projects undertaken on the NHS or pursuant to the NHPP will be selected by the State in cooperation with the MPOs. In areas of the state not covered by an MPO, all projects in the STIP will be selected by ODOT in cooperation with the affected local officials.	January
ODOT will request the FHWA to provide a list of Indian Reservation Roads (IRR) to be included in the TIPs.	January
ODOT will provide the TMAs (ACOG, INCOG) with a written estimate of anticipated apportionments and obligation authority to be used for preparing their TIPs.	January
MPO's, through ODOT Transit Division will provide a list of all Transit Programs and Funds to be included in each fiscal year of the TIPs.	February

ODOT will provide the MPOs a list of all Federal Funded Forest Highway, Public Transit, Public Lands, Railroad, County Roads, City Streets, City Bridges, State Highway projects and FTA Section 5303 funds available to be included in the TIPs for ACOG, INCOG and LMPO.	March
Each MPO will provide ODOT a copy of its preliminary TIP for review and comment concurrent with its release for public review and comment, in accordance with Title 23 USC 134(j)(1)(B). A minimum of thirty (30) days from the date of first publication will be provided for public review and comment.	Мау
ODOT will provide written responses to the MPOs indicating if any specific problem(s) exist and the action necessary to correct the Preliminary TIPs.	June
A copy of the Final TIPs will be provided to ODOT for review and approval.	July
ODOT will provide the MPOs written notification approving the Final TIPs.	August
Final MPO TIPs will be amended to the current STIP without modification.	September

STIP DEVELOPMENT PROCEDURES

PROCEDURE	DEADLINE
ODOT shall develop a 4 year STIP biennially. Development of the STIP shall be directly related to the currently approved 8 Year Construction Work Plan. Thereafter, the STIP will be revised as necessary through a series of amendments, administrative modifications and annual inclusion of the MPO TIPs without modification.	January
Development of the STIP will begin with a request to the FHWA for the current Indian Reservation Roads (IRR) TIP.	January
MPO's, through ODOT Transit Division will provide a list of all Transit Programs and Funds to be included in each fiscal year of the STIP.	February
The Preliminary STIP will be distributed to Federal, State and Local Government agencies, Indian Tribal Governments, the MPOs, public transportation operators and the public for review and comments for a minimum period of twenty-one (21) calendar days.	September
All substantive written comments received on the Preliminary STIP will be addressed and included in the Final STIP. The Final STIP, including the MPO TIPs, will be forwarded to FHWA and FTA for formal approval prior to implementation.	October

STIP AND TIP AMENDMENT PROCEDURES

Projects in any year of the STIP and TIP may be advanced in place of another project in the STIP and TIP, subject to the project selection requirements of 23 CFR 450.222 and 450.332. In addition, the STIP and TIP may be revised at any time under procedures agreed to by ODOT, MPO(s), and public transportation operator(s) consistent with the STIP and TIP development procedures established by 23 CFR 450.218, 450.326. Changes that affect fiscal constraint must take place by amending the STIP, 23 CFR 450.218(p)

(1)	When the MPO approves an amendment to the TIP, a copy of the amendment will be forwarded to ODOT for approval, as the Governor's Designee, and subsequently added to the STIP. ODOT will forward notification of the amendment to FHWA and FTA for review and comment. The MPO will be responsible for advertising the amendment and providing an opportunity for public review and comment in accordance with Title 23 USC $134(j)(1)(B)^1$. The MPO will provide ODOT with the publication date, any written substantive comments and appropriate responses.
	In case of conflicts with MPO amendment request, ODOT will provide a written response within 15 calendar days of receipt of request, indicating the problem and the action necessary to correct the problem. Once the conflict has been resolved, ODOT will provide the MPO written approval of the amendment and amend the STIP.
(2)	If ODOT approves an amendment to the STIP within the ACOG, INCOG, LMPO metropolitan study area or the Frontier metropolitan study area, ODOT will forward notification of the amendment to FHWA and FTA for formal action. ODOT will then make a written request to the MPO to amend the TIP. ODOT is responsible for advertising the amendment and providing an opportunity for public review and comment in accordance with Title 23 USC 135(g)(3). ODOT will provide the MPO any written substantive comments and appropriate responses. In case of conflict with ODOT amendment request, the MPO will provide a written response within 15 calendar days of receipt of request, indicating the problem and the action necessary to correct the problem. Once the conflict has been resolved, the MPO will amend their TIP and provide ODOT with written approval of the amendment.
(3)	 When the Oklahoma Transportation Commission approves a Federally funded project on the State Highway System and adds it to a currently approved STIP, ODOT will forward notification of the amendment to FHWA and FTA for formal action. ODOT is responsible for advertising the project for public review in accordance with Title 23 USC 135(g)(3). If the Oklahoma Transportation Commission approves a County Road County Bridge, City Street, City Bridge or other local government entity sponsored project, the sponsoring local governmental entity will be responsible for advertising the project as an addition to the STIP.

¹ The public notice for all amendments to the STIP and MPO TIPs shall allow a minimum of 14 calendar days from first date of publication for public review and comment.

NOTE	The FHWA Oklahoma Division will take formal action on all proposed highway amendments to the STIP. Similarly, the FTA Region VI will take formal action on all proposed transit amendments to the STIP. This formal action will be provided in an electronic form-letter with signature and date block. ODOT will prepare said standard form-letter for requesting approval of highway amendments to the STIP. FHWA will review the request and if there are no issues of concern; send a response via email as soon as possible. Transit amendments will be forwarded to FTA and FHWA, respectively for review and approval. Subsequently, after consultation with FTA Region VI, the FHWA will sign the standard form letter and transmit back to ODOT within 5 business days of receipt of the email.
------	---

DEFINITIONS

UPDATE - An update is defined as making current a statewide long-range transportation plan (LRTP), metropolitan transportation plan (MTP), Transportation Improvement Program (TIP) or Statewide Transportation Improvement Program (STIP) through a comprehensive review. States and MPOs may choose to "update" their transportation plans and programs well in advance of prescribed update cycles.

ADMINISTRATIVE MODIFICATIONS - Minor revisions not requiring public review and comment, demonstration of fiscal constraint, or a conformity determination.

- A) Examples of administrative modifications include, but are not limited to:
 - 1. Revision to a project description without changes to the project scope or conflict with the environmental document.
 - 2. Changes to the source of funds.
 - 3. Changes to project lead agency.
 - 4. Splits or combines of individually listed projects; as long as cost, schedule and scope remain unchanged or conforms to Section B below.
 - 5. Adding or deleting projects from grouped project (Line Item) listings as long as the funding amounts stay within the guidelines of Section B.
- **B)** ODOT will notify FHWA when the federal share of the project cost listed in the STIP increases or decreases by \$1 million or more.
 - 1. Changes that fall below the threshold outlined in B will not require action from FHWA and instead will be modified in the STIP by the ODOT STIP coordinator.
 - 2. The ODOT STIP Coordinator will document and track these self-modified changes and report monthly to the FHWA OK Division. This monthly report will include the fiscal and financial constraint spreadsheet that was included during the trial period.
- **C)** All other revisions/changes not identified as administrative modifications would be classified as amendments to the TIP and STIP, subject to public review and comment, demonstration of fiscal constraint and conformity determination in nonattainment and/or maintenance areas.

AMENDMENTS - Major revisions which require public review and comment, demonstration of fiscal constraint (except for statewide LRTPs) and a conformity determination (for MTPs and TIPs in non-attainment or maintenance areas).

A) ODOT will notify FHWA when the federal share of the project cost listed in the STIP increases or decreases by 50 percent AND the federal share of the project cost is greater than \$4 million. In addition, ODOT will also provide justification for the project cost increase or decrease. In time sensitive circumstances, ODOT may request FHWA review a project to determine if an amendment OR administrative modification is necessary.

STATEWIDE LINE ITEM- Refers to small scale, statewide projects, with similar scope that occur frequently but not defined by specific location or cost.

APPROVAL OF PROCEDURES FOR THE STIP AND TIP

In order to develop the TIP for the four MPOS's and the STIP for ODOT, these procedures have been prepared by ODOT in cooperation with the ACOG, INCOG, LMPO, Frontier, the FHWA, and FTA. Each MPO will be responsible for completing their TIP in accordance with these procedures. ODOT will then be responsible for developing the STIP and coordinating these efforts with the FHWA and FTA. Any changes to specific items presented in this procedural guide will require formal approval of the undersigned agencies and MPOs.

We, the undersigned, approve these procedures for developing the STIP and TIP. These revised procedures will become effective_____.

DATE SIGNED

AGENCY APPROVAL

Timp forty	03/02/2022
Tim Gatz, Executive D Department of Transpo	
BASHARAT SIDD	Digitally signed by BASHARAT SIDDIQI Date: 2022.04.06 15:47:02 -05'00'
Basharat Siddiqi, Divis Federal Highway Adm	
GAIL C LYSS	Digitally signed by GAIL C LYSSY Date: 2022.04.06 13:13:23 -05'00'
Gail Lyssy, Regional A Federal Transit Admini	
Mark W. Sweeney Mark W Sweeney (Feb 1, 2022 12/15 CST)	02/01/2022
Mark Sweeney, Execu Association of Central	tive Director Oklahoma Governments
Rich Brierre Rich Brierre (Feb 1, 2022 15:55 CST)	02/01/2022
Rich Brierre, Executive Indian Nations Counci	
Jane Smith (Feb 9, 2022 08:33 CST)	02/09/2022
Janet Smith, Director Lawton Metropolitan P	lanning Organization
Sasha Grist (Feb 2, 2022 07:30 CST)	02/02/2022
	Department of Transpor BASHARAT SIDD Basharat Siddiqi, Divis Federal Highway Adm GAIL C LYSS Gail Lyssy, Regional A Federal Transit Admini Mark W. Sweeney Mark W. Sweeney Mark Sweeney, Execut Association of Central Rich Brierre Rich Brierre Rich Brierre, Executive Indian Nations Council Janet Smith, Director Lawton Metropolitan P

Sasha Grist, Director Frontier Metropolitan Planning Organization

RESOLUTION

A RESOLUTION OF THE CHISHOLM TRAIL METROPOLITAN PLANNING ORGANIZATION ADOPTING THE TRANSPORTATION IMPROVEMENT PROGRAM'S DEVELOPMENT PROCEDURES AND DEADLINES AND THE OKLAHOMA STATEWIDE TRANSPORTATION IMPROVEMENT PROGRAMS DEVELOPMENT PROCEDURES AND DEADLINES.

WHEREAS, pursuant to 23 U.S.C. § 135 (a)(1) requires each state to develop a Statewide Transportation Improvement Program (STIP) in all areas of the State to cover a period of four years;


WHEREAS, pursuant to 23 U.S.C. § 134 (j)(1) requires each Metropolitan Planning Organization (MPO) to develop a Transportation Improvement Plan (TIP) in the area of the MPO in cooperation with the State;

WHEREAS, the Oklahoma Department of Transportation (ODOT) has developed procedures and deadlines for the development, coordination, and approvals of the TIP's;

WHEREAS, the Chisholm Trail MPO has been recently approved pursuant to a Designation Agreement that became effective December 29, 2023;

NOW THEREFORE, **BE IT RESOLVED** by the Chisholm Trail Metropolitan Planning Organization, through its Transportation Policy Board:

That the Chisholm Trail MPO has approved and will follow the procedures and meet the deadlines set forth in the Oklahoma STIP and TIP Procedures, approved by ODOT on March 2, 2022, and attached to this resolution.



ATTEST:

Summer Anderson, MPO Policy Board Secretary

The Oklahoma Department of Transportation (ODOT) ensures that no person or groups of persons shall, on the grounds of race, color, sex, religion, national origin, age, disability, retaliation or genetic information, be excluded from participation in, be denied the benefits of, or be otherwise subjected to discrimination under any and all programs, services, or activities administered by ODOT, its recipients, sub-recipients, and contractors. To request an accommodation please contact the ADA Coordinator at 405-521-4140 or the Oklahoma Relay Service at 1-800-722-0353. If you have any ADA or Title VI questions email <u>ODOT-ada-titlevi@odot.org</u>.